


Pope Estate, main house (3). view from northeast US Forest Service, Tahoe Basin Management Unit South Lake Tahoe, California James Hildinger and Tom D'Louhy October, 1978




Pope Estate, main house entrance hall (9), view 15 degrees (magnetic) US Forest Service, Tahoe Basin Management Unit South Lake Tahoe, California James Hildonger and Tom D'Louhy October, 1978




Pope Estate, kitchen building and covered walkway as seen from second story of main house (28), view 225 degrees (magnetic) US Forest Service, Tahoe Basin Management Unit South Lake Tahoe, California James Hildinger and Tom D' Louhy October, 1978



Pope Estate, help cabin (43) view 175 degrees (magnetic US Forest Service, Tahoe Basin Management Unit South Lake Tahoe, California James Hildinger and Tom D'Louhy



Pope Estate, laundry house (49), view 260 degrees (magnetic) US Forest Service, Tahoe Basin Managment Unit South Lake Tahoe, California James Hildinger and Tom D'Louhy October, 1978



Pope Estate, caretaker house (53), view 80 degrees (magnetic) US Forest Service, Tahoe Basin Managment Unit South Lake Tahoe, California James Hildinger and Tom D'Louhy October, 1978



Pope Estate, north side of caretaker house (54), view 195 degrees (magnetic) US Forest Service, Tahoe Basin Management Unit South Lake Tahoe, California James Hildinger and Tom D'Louhy October, 1978



Pope House, quest cabin (57), view 115 degrees (magnetic) US Forest Service, Tahoe Basin Management Unit James Hildinger and Tom



Pope Estate, quest cabin (59) view 170 degrees (magnetic) US Forest Service, Tahoe Basin Management Unit South Lake Tahoe, California James Hildinger and Tom D'. Louhy October, 1978



Pope Estate, gazebo and concrete bridge (65), view 195 degrees (magnetic) US Forest Service, Tahoe Basin Management Unit South Lake Tahoe, California James Hildinger and Tom D' Louhy October, 1978




Pope Estate, boat house (69). view 150 degrees (magnetic) US Forest Service, Tahoe Basin Management Unit South Lake Tahoe, California James Hildinger and Tom D'Louhy October, 1978



Pope Estate, barn (75), view 325 degrees (magnetic) US Forest Service, Tahoe Basin Management Unit South Lake Tahoe, California James Hildinger and Tom D'Louhy October, 1978



Pope Estate, gate in fence between McGonagle and Pope Estates (81), view 195 degrees (magnetic) US Forest Service, Tahoe Basin Management Unit South Lake Tahoe, California James Hildinger and Tom D'Louhy October, 1978



Pope Estate, octagon house (74), view 215 degrees (magnetic) US Forest Service, Tahoe Basin Management Unit South Lake Tahoe, California James Hildinger and Tom D'Louhy October, 1978