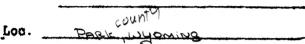
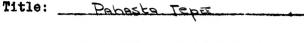


from south ind AND back CND






NPS Number 3/20/73



NPS Number 3/20/73 Title: Pabasta Tepie Loc. \_\_\_\_\_ Pack, by oming Looking from east to west 5 PROPERTY OF THE NATIONAL REGISTER



	UNITED STATES DEPARTMENT OF THE INTERIOR NATIONAL PARK SERVICE NATIONAL REGISTER OF HISTORIC PLACES PROPERTY PHOTOGRAPH FORM (Type all entries - attach to or enclose with photograph)			STATE Wyoming county Park FOR NPS USE ONLY		
S				ENTRY NUMBER	DATE	
z	1. NAME				<u> </u>	
0	COMMON:	Pahaska Tepee		11	41	
-	AND/OR HISTORIC:	Pahaska Tepee				
F	2. LOCATION					
U	STREET AND NUMBER	STREET AND NUMBER:				
		50 miles west of Cody on U.S. Highway 14-16-20				
R	CITY OR TOWN:	- 1		NATIO		
	STATE:	Cody		CO REGIS		
S	STATE:	Wyoming 56		X	1028	
	3. PHOTO REFERENCE	170m2mB	<u> </u>	101	L	
<b>Z</b>	PHOTO CREDIT:	Jack Richard				
	DATE OF PHOTO:	1972				
ш	NEGATIVE FILED AT	NEGATIVE FILED AT:				
ш	Jack	Jack Richard Studio - Box 976 - 915 Rumsey Ave - Cody, Wyo. 82414				
S	4 IDENTIFICATION					
	DESCRIBE VIEW, D	DESCRIBE VIEW, DIRECTION, ETC.				
	The view is In the foreg	The photo is of a painting done by R. Farrington Elwell. The view is of Pahaska Tepee, looking west In the foreground is a hunting party led by Buffalo Bill, who is himself standing just to the right of center.				