United States Department of the Interior Heritage Conservation and Recreation Service

National Register of Historic Places Inventory—Nomination Form

See instructions in *How to Complete National Register Forms* Type all entries—complete applicable sections

1. Name

__ object

historic Chapin Park Historic District

and/or common Park Avenue Neighborhood

St Joseph River, Main, Maderon, Reit, Lindson, and Roughly poundal by 2. Location land and Hartage Ares Area bounded approximately by the St. Joseph River on the North; by Main Street on the east; by Madison St. on the south; not for publication and by Leland Avenue, Rex St, Portage Ave., Lindsey St. and street & number William Street on the west vicinity of congressional district city, town Third (3rd) South Bend Indiana 018 county St. Joseph 141 state code code Classification 3. **Ownership** Category Status **Present Use** __X_ district ____ public __X_ occupied __ agriculture ___ museum ____ building(s) __ private _ unoccupied ______ commercial ~ _____park 👘 _ structure ____X_ educational / _x_ private residence ____X_ both _x_ work in progress _ site **Public Acquisition** Accessible ____ religious

_ government

_ industrial

military

_ yes: restricted

_____yes: unrestricted


_ no

4. Owner of Property

_ in process

being considered

name Multiple		· · · · · · · · · · · · · · · · · · ·			
street & number					
city, town	vicinity of		state		
5. Location of L	egal Descriptior	1			
courthouse, registry of deeds, etc.	County-City Building			· · · · · · · · · · · · · · · · · · ·	
street & number	227 W. Jefferson Blvd.				
city, town	South Bend		state	Indiana	
6. Representati	on in Existing Su	irveys			
title Indiana Historic Site and Structures Surve		ty been deteri	nined el	egible? yes	_X_ no
date 1977-80		federal	_X stat	te county _	local
depository for survey records Ind	iana Department of Natural	Resources			
city, town Indianapolis			state	Indiana	



___ scientific

____ transportation

_**x_other**: (Medical)

7. Description

L

Condition excellent deteriorated good ruins fair unexposed	Check one unaitered aitered	Check one x_ original site x_ moved date	
--	-----------------------------------	--	--

Describe the present and original (if known) physical appearance

The Chapin Park Historic District derives its name from Horatio Chapin, a prominent South Bend banker, who purchased this tract of land in the 1850s. First used exclusively by Chapin as his private estate, the property was divided by his son and daughter, Edward and Mary, at the time of his death in 1871.

Edward platted the western half of the estate and laid out Park Avenue in 1890. Mary platted the area east of Park Avenue shortly afterwards. In 1891, Christopher Fassnacht bought and platted the southern portion of Edward's property which contained the Chapin House. Soon the demands of growing South Bend made the area an investor's dream and houses were built until about 1910, by which time it achieved the general appearance we have today.

The St. Joseph River flows along the northern edge of the district with high bluffs overlooking the river and Leeper Park to the north and east. The land gradually slopes away to the south then levels off at Navarre Street. Prior to 1905 Lamonte Creek followed the route of what is now Lamonte Terrace.

Most of the structures, with the exception of those along the western, southern and eastern boundaries, are residences. The nonresidential buildings include a medical complex, houses of worship, a small firehouse now used as a theatre, and small private businesses. Each block is intersected by narrow alleys giving access to the rear of each property. Houses are uniformly spaced with small, wooded lawns.

The buildings in the district exhibit a continuous evolution in architectural styles from the Gothic Revival of the 1850's to the Second Empire, Shingle, Queen Anne and Neo-Jacobean styles of the last three decades of the nineteenth century. In the first decade of the twentieth century the Prairie Style and the Classic Box were added to complete the district's architectural timeline.

With the exception of a few houses that face a court or alley, the structures face the street of their address. Most of the houses have garages or sheds which open onto their respective alleys.

Many of these out-buildings are in deteriorated condition. Rex, Navarre, Forest and Manitou Streets and North Lafayette Boulevard are straight east-west or north-south, but the main arteries of east-west Lamonte Terrace and north-south Park Avenue have conformed to the caprices of the landscape. Respectively, they descend the old streambed of Lamonte Creek and gently slope with the hills of Park Avenue. These meandering streets play an important part in the appearance of the streetscapes allowing for interesting architectural and graphic vistas. Other features are the brick-paved streets of the 1890s and the original lamp-post lighting along Park Avenue which lends a soft light to the street-scape at night. Trees, some of which remain from Horatio Chapin's time, are in abundance throughout the district.

8. Significance

Period	Areas of Significance—C	heck and justify below		
1400–1499 1500–1599 1600–1699 1700–1799 1800–1899	 archeology-prehistoric archeology-historic agriculture architecture art commerce communications 	conservation economics education engineering exploration/settlemen industry	Iandscape architectur Iaw Iterature	 science sculpture social/ humanitarian theater transportation

Specific dates

Builder/Architect

Statement of Significance (in one paragraph)

According to the City of South Bend Historic Sites and Structures Survey conducted by the architectural firm of Crumlish/Sporleder & Associates, the proposed Chapin Park Historic District contains the highest concentration of architecturally significant structures to be found in the city. This is not surprising since many of the city's most prominent business, civic and professional leaders resided there at the end of the 19th century and well into the 20th.

With most of its housing stock still intact, the district is notable for the integrity of the building styles to be found within its boundaries; for the quality of workmanship and architectural detail; for the integrity of use and scale; and for the quality of its distinctive "street furniture," red-brick streets, Victorian lamp-posts, and lushly wooded lawns, some of which are enclosed with wrought iron fences.

The diversity of architectural styles to be found within the district range from the Gothic Revival of the 1850s to the Second Empire, Shingle, Queen Anne and Neo-Jacobean styles of the last three decades of the 19th century. With the advent of the 20th century, Prairie Style houses and the Classic Box made their appearance. The interaction of these styles gives the Chapin Park Historic District a look and feel today that is not found elsewhere in the city, and accounts for the enormous popularity of the Park Avenue Neighborhood Association's house tours, candlelight walks, and other activities that highlight the distinctive architectural character of the neighborhood.

The person who started it all was Horatio Chapin, who purchased this forty acre tract of land just north of the city limits in 1855 from the State Bank of Indiana. The boundaries of his property establish the general boundaries of the proposed district. Chapin at that time was the manager of the State Bank in addition to being an area religious leader and a real estate investor. Shortly after his land purchase in 1855, Chapin and his wife Martha built a Gothic Revival house on Navarre Street. They surrounded the house with an extensive orchard and called the area Chapin Park. Their Gothic Revival house was the only structure in the area for nearly two decades until Chapin's death in 1871. At that time his daughter, Mrs. Mary Anderson, wife of Judge Andrew Anderson, built a house at what is now 710 Park Avenue. It was built facing Lamont Creek and was later turned to face Park Avenue when the creek was put underground.

It was not until 1890 that Mary and Chapin's son Edward platted the area and laid out Park Avenue. In 1891 Christorpher Fassnacht, owner of the South Bend Lumber Company, bought the property which contained the Chapin House and moved the house a block south and east. He soon began developing the area into a residential neighborhood appealing to the wealthier citizens of South Bend.


Prominent residents in addition to Fassnacht who were influential in the growth of South Bend were: George and Fannie Hillier Hodson, lumber manufacturer and builder

	bliographica			
1) Anderson and Co Bend Tribune Pr	oley, comps. <u>South E</u> inting Co., 1901	end and the Me	n Who Have Mad	le_It, South
2) Brown, Edyth J.	, The Story of South	<u>Bend</u> , South Be	end Vocationa	School Press, 1
3) Peat, Wilbur D. Historical Soci	Indjana Houses of			
10. Geogra	phical Data	see contin ua	ion sheeters	
Acreage of nominated prop Quadrangle name <u>South</u> UMT References	erty <u>Approx. 87 ac</u> Bend West, Indiana	res UTM NOT		نغينيَّ le scale1:240
A 1.6 5 6 1 7 1.0 Zone Easting	4_6_1_5_3_4_0 Northing	B 1 6 Zone	5 6 2 3 2 0 Easting	4 6 1 5 0 5 0 Northing
c 1 ₁ 6 562320	4,61,48,50	D 1 6	562280	4_6 1_4 3_6_0
E 1,6 56,20,00	4,61,43,50	F [1,6]	5611500	4_6]1_5[0_8_0]
G				
Verbal boundary descrip		· · · · ·		<u>, († 1</u>
on the east. Then	er on the north from ce south along the w rb to the alley east ties for properties over	est curb of Lat of Main Street	ayette to Par 	k Lane. Thence th on the alley
state	code	county		code
state	code	county		code -
11. Form Pr	epared By		·	
Park Aver	nue Neighborhood His Conley, Chairman	toric District	Committee,	
organization Park Aver	nue Neighborhood Ass	ociation da	te April 3, 1	980
street & number 310 West	t Navarre Street	tel	ephone (219)	287-0853
city or town South E	3end	sta	ite Indiana	46616
	istoric Prese	ervation (Officer C	ertificatio
12. State H				
12. State H	of this property within the s	tate is:		
The evaluated significance	state X	local		
The evaluated significance national As the designated State His 665), I hereby nominate this	toric Preservation Officer for property for inclusion in the	ucal or the National Historie National Register a	and certify that it h	as been evaluated
The evaluated significance national As the designated State His 665), I hereby nominate this according to the criteria and	storic Preservation Officer for property for inclusion in the procedures set forth by the	ucal or the National Historie National Register a	and certify that it h	as been evaluated
The evaluated significance national As the designated State His 665), I hereby nominate this according to the criteria and State Historic Preservation	state X storic Preservation Officer for property for inclusion in the d procedures set forth by the Officer signature	local or the National Historia National Register a Heritage Conserva	and certify that it h tion and Recreatio	as been evaluated n Service.
The evaluated significance national As the designated State His 665), I hereby nominate this according to the criteria and State Historic Preservation title Indiana State His For HCRS use only	state X storic Preservation Officer for property for inclusion in the d procedures set forth by the Officer signature	local or the National Histor e National Register a e Heritage Conserva	date	as been evaluated
The evaluated significance national As the designated State His 665), I hereby nominate this according to the criteria and State Historic Preservation title Indiana State His For HCRS use only	state X storic Preservation Officer for property for inclusion in the d procedures set forth by the Officer signature storic Preservation his property is included in the yyuu gister	Iocal or the National Historie National Register a Heritage Conserva Officer	and certify that it h tion and Recreatio outcome date date date	as been evaluated n Service.

4

United States Department of the Interior Heritage Conservation and Recreation Service

National Register of Historic Places Inventory—Nomination Form



The district's basic boundaries were determined by the land tract which Chapin purchased from his bank in 1855, measuring forty acres. These boundaries were roughly what is now Navarre Street on the south, originally the city's northern boundary; Lafayette Boulevard on the east; the first alley west of Forest on the west; and the river on the north. The natural boundaries of the district today are the St. Joseph River on the north; Portage Avenue on the west (a mixed commercial-residential street and a principle traffic artery leading to the northwest suburbs); Main Street on the east; and Madison Street on the south.

Item number

7

A man-made wall of encroaching commercialism and semi-professional enterprises about and at times cross these boundaries. These structures include Memorial Hospital and the South Bend Medical Foundation on the east and commercial buildings along Portage Avenue on the west. Downtown South Bend begins south of Madison Street. The bulk of Leeper Park has been omitted because it continues for some distance east of the district. There are approximately 270 buildings in the district. The general condition of the structures ranges from excellent to good; none are in great disrepair; nearly all are structurally sound and only a few have been altered significantly. There has been a resurgence of interest in the area since the mid-60s with many of the houses being restored to their original app earance. A partial list of the principle buildings in the district includes: (Buildings numbers are also photograph numbers.)

 407 West Navarre Street - Chapin House- Original home of Horatio Chapin built in 1857. Moved from original site near Lamonte Terrace in 1891. Beautiful example of the Gothic Revival Style with vertical board and batten and shingle siding. Entry porch across front; glass carport. Five firblaces with marble mantels, oak flooring and sycamore woodwork, two secret passageways. The interior is in excellent condition. The exterior is undergoing careful restoration in order to return it to its original appearance.

2) 710 Park Avenue - Two-story Second Empire Style home with clapboard siding and a three and one-half story tower encasing a circular staircase. This is the second dwelling built in the Chapin Park estate; built by Chapin's son-in-law, Judge Andrew Anderson, about 1875. Moved 150 feet north in 1905 to make way for the new Lamonte Terrace at which time the porch and three rooms on the rear were added. Well-main-tained with several stained-glass windows.


3) 723 Park Avenue - Hodson's Castle - Two and one-half story Queen Anne, modified. Somewhat cramped on its property. Extremely elaborate crossplan.pitched roof with dormers, tower and bays; mansard roof wraps around the rear. Wooden double doors glazed and panelled with stained glass transom. Built in 1888 by George T. Hodson, a prominent South Bend lumber manufacturer. The original porch was removed in the 1920s.

4) 720 Park Avenue Classically detailed house built in 1878 with spindle porch trim. Two story gallery porch wraps around the side on the first floor only. Built by James DuShane, co-founder of South Bend Electric Co. and the Public Library.

5) 730 Park Avenue - Noted South Bend architect Ernest W. Young won a national architectural award for this house, which has a central plan and which is whiteshingled and colonial in style. It was built in 1911. This is one of the few houses that has been well-maintained since the time it was built.

United States Department of the Interior Heritage Conservation and Recreation Service

National Register of Historic Places Inventory—Nomination Form



6) 518 North Lafayette Boulevard - Built in 1893, one of the best examples of the Neo-Classical Style in South Bend. Elaborate, colonaded balcony and carport with paired Ionic columns, grand staircases and ornate windows. Country estate in rural setting with a large two-story barn to the rear of the property. It will be moved within the year to make way for growth of the South Bend Medical Foundation.

7) 308 Lamonte Terrace - An excellent example of the Prairie Style, built in 1912 by the well-known South Bend architectual partnership of E.R. Austin and N. Roy Shambleau. Two stories, wood-frame and hipped roof.

Item number

7

8) 321 Lamonte Terrace - Multi-family dwelling built in 1907. The first of its kind in South Bend. Prairie Style with stucco exterior walls, boxed, projecting windows on first floor, wood string course and trim. George Selby and Ernest Young were the architects.

9) 801 Park Avenue - Two story classically detailed house built in 1885, one of the older houses in the district, with an attractive V-shaped front lawn. Low hip roof entry porch wraps around south and east, dentilled frieze board.

10) 725 Park Avenue - Two story Shingle Style with gambrel roof. Dormers and gables, generally simple facia boards but several areas of bracketting, glazed single leaf wood panel door with cut glass, glazed sidelights. Front porch wraps around the west and north with a distinctive, round corner. Built in 1900.

11) 916 Riverside Drive - Two and one-half story Tudor Revival overlooking St. Joseph River, with a circular drive. Walls of brick and stucco with timber decor. Built in 1906 with irregular placement for its open timbering, typical features of this style. The first owner was a prominent outdoor lighting manufacturer of South Bend, George Cutten.

12) 417 West Navarre Street - Three story shingle Style built in 1890. On a pieshaped lot with houses of similar proportion all around. Two-story, curved wall, south-west corner with "engaged-tower". Clapboard except wood shingled in peaks and second story. Fine woodwork and exterior in good condition.

13) 708 North Lafayette Boulevard - Good example of the early Prairie Style, designed by Ernest Young. Two-story rectangular brick, tall chimneys, cement wash and projecting clay-tile flues, built in 1916. Owned by Alexis Coquillard, nephew of the founding father of South Bend. Mrs. Coquillard still lives in the house.

14) 821 Forest Avenue - Typical of many houses on Forest Avenue, in the Vernacular, Neo-Jacobean Style. Spindle porch, shed roof and pedimented entry bay with spindle frieze and turned wood colums.

15) 902 Riverside Drive - Colonial Style, two and one-half stories on prominent site overlooking St. Joseph River. Constructed in 1906 of wood clapboarding with pedimented entry porch, Palladian, tripart window on south gable and one external brick chimney. In excellent condition.

United States Department of the Interior Heritage Conservation and Recreation Service

National Register of Historic Places Inventory—Nomination Form



Chapin Park Historic District Item number 7

Page 3

16) 701 Portage Avenue - South Bend Civic Theatre - Rectangular hipped-roof firehouse built in 1898 on the site of Camp Rose, a Civil War camp, with historic marker on site. Main brick facade has a garage door for fire trucks. Structurally sound. Renovation in progress. Important western anchor of the district.

17) 802 North Lafayette Street - YMCA - Built as a YMCA in 1928, it is the highest and most massive building in the area apart from the hospital complex. Neo-Classical Style. Four stories with a flat roof, stonecapped parapet and stone cornice. Red garden wall brick used as the building material.

18) 207 West Madison - Christian Science Church - Classic Revival built in 1916. The church is built of steel-trussed construction, faced with Indiana Bedford limestone. The interior houses a second floor auditorium topped by a 25 foot dome. Leon E. Stanhope of Chicago was the architect. In original condition.

Inclusive Street Address Numbers of the Chapin Park Historic District

207-507 (odd nos. only), 802-840 Main Street 404-506, 515-631 (odd nos. only), 633-804 Lafayette Boulevard 607-955 Park Avenue 704-865 Forest Avenue 278-822, 826-1010 (even nos. only) Leland Avenue 805-835 Ashland Avenue 703 & 716 Portage Court 370, 605-720, 720-836 (even nos. only) Portage Avenue 410-426 (even nos. only) William Street 848-984 Riverside Drive 608-710 (even nos. only) Rex Street 406-424 Manitou Place 306-435 Lamonte Terrace 304-417, 421 & 425 Navarre Street 211-328 Marion Street 207-329 (odd nos. only) Madison Street 115-201 (odd nos. only), 218 Bartlett Street 116 & 130 Park Lane

.

Ŧ

United States Department of the Interior Heritage Conservation and Recreation Service


National Register of Historic Places Inventory—Nomination Form



Item number	7	Page 4
CHAPIN PAR	K HISTORIC DI	STRICT
boundaries are	as follows:	
	327 W. M	larion Street
#23)	514 N. W	/illiam Street
3)	514 N. W	Milliam Street
's Funeral	Avenue a (Funeral	t corner of Portage nd Navarre Street home is not located listrict.)
oto #24)	626 Port	age Avenue
Photo #24)	630 Port	age Avenue
#24)	632 Port	age Avenue
	824-838	Portage Avenue (even numbers only)
g lot		
ion		
Kan Karate	117 Bart	lett Street
poration	515 N. L	afayette Boulevard
	Lafayett	e St. at Park Lane
	CHAPIN PAR	CHAPIN PARK HISTORIC DI boundaries are as follows: 327 W. M #23) 514 N. W 3) 514 N. W 's Funeral Southeas Avenue a (Funeral within d oto #24) 626 Port #24) 630 Port #24) 632 Port 824-838 g lot ion 117 Bart poration 515 N. L

United States Department of the Interior Heritage Conservation and Recreation Service

National Register of Historic Places Inventory—Nomination Form



of many houses in the neighborhood including their own at 723 Park Avenue; A.P. Sibley
and his wife Ester Stone Sibley, and George and Kate Ware, of Sibley and Ware Foundry,
who built houses on Lamonte Terrace; lawyer and accountant George E. Clarke, who
lived with his first wife, Mamie Giddings, a musician, and later with his second wife,
Mary Vander hoof, on Lamonte Terrace. Their daughter, Mary Clarke Coquillard, still
lives in her Prairie Style house at 708 North Lafayette.

Item number

8

In 1895, land unused by the Waterworks Department bordering the northeast corner of the district was donated for the development of a park. It was named after David Leeper, State Senator, Representative, Mayor, and life-long resident of South Bend.

With the onset of World War II, every effort was made to accommodate the local labor force engaged in wartime production. As a result, many of the large houses were remodeled for multiple-family use. Later, the area was zoned for commercial use. In an effort to reduce maintenance costs, trim and architectural detail were stripped or covered up. Memorial Hospital and the South Bend Medical Foundation expanded along the district's eastern edge. Several houses were destroyed to accommodate the hospital's need for additional parking. Others are being moved to enable the foundation to expand.

In order to preserve the residential and architectural character of the district the Park Avenue Neighborhood Association petitioned to have the district re-zoned to single-family, residential use. This effort succeeded in 1976. The neighborhood renaissance that began in the 1960s is prevailing. Houses and grounds are well-maintained. Many have been, or are in the process of being restored to their original appearance-not just the architecturally significant ones, but the contributing structures as well. The design amenities one finds in Chapin Park, such as consistency in building setbacks, heights and spacing, a mature landscape, and a variety of building styles, contribute to the district's architectural cohesion and to the neighborhood's sense of identity. FHR-8-300 (11-78)

United States Department of the Interior Heritage Conservation and Recreation Service

National Register of Historic Places Inventory—Nomination Form



CHAPIN PARK HISTORIC DISTRIC

9

Continuation sheet

Item number

Page

6

- 4) South Bend Public Library verticle file.
- 5) South Bend Times 1853-1870.
- 6) South Bend Tribune. Weekly and daily, 1872-1979.
- 7) Young, C.E., ed. South Bend, World Famed, South Bend: Handelsman & Young, 1922.

United States Department of the Interior Heritage Conservation and Recreation Service

National Register of Historic Places Inventory—Nomination Form

7

CHAPIN PARK HISTORIC DISTRICT

Item number 10

Page

to Bartlett Street. Thence west along the north curb of Bartlett to the alley east of Lafayette. Thence south 200 feet along the alley to the east-west alley leading to Lafayette. Thence west along that alley to Lafayette Street. Thence south along the west curb of Lafayette to a point 75 feet south of the east-west alley between Lafayette and Main Street that has been vacated to permit the South Bend Medical Foundation to expand. Thence east on that line to Main Street. Thence south on the west curb on Main to Madison Street. Thence west on Madison along the north curb to William Street. Thence northwest on the east curb of William to Navarre Street (at this point William becomes Portage Avenue, a major thoroughfare, mixed residential and commercial use, leading to the northwest suburbs). Thence west along the north curb of Navarre to the alley west of Portage. Thence northwest on the alley to Lindsey Avenue. Thence west on Lindsey along the north curb to Leland Avenue. Thence north on Leland along the east curb to Portage Avenue. (This jog incorporates the old firehouse, now the South Bend Civic Theater.) Thence northwest along the east curb of Portage to Rex Street. Thence east along the south curb of Rex to Leland Avenue. Thence north along the east curb of Leland to the St. Joseph River.

NOTE: Memorial Hospital and the South Bend Medical Foundation of the east account for the eastern boundary's lack of symmetry.



Symbols for use designation



residence



two family residence



multi-family residence

commercial structure



auxilliary building



school



religious building



industrial

other point of interest

indication of rating



outstanding and significant (12 & 13)

•



contributing (11)



. contributing (10)



contributing (9)