

Fair Haven Green Historic District Fair Haven, Vermont Credit: William N. Hosley Date: December, 1977 Rulland Cd. Negative Filed at Vermont Division for Historic Preservation Description: Fair Haven Green with Buildings#42, 1 and 2 in background looking north Photograph 1

SEP 2 4 1980

NOV 24 ...

Q0-#-170



Fair Haven Green Historic District Fair Haven, Vermont Rulland Co. Credit: William N. Hosley Date: December, 1977 Negative Filed at Vermont Division for Historic Preservation Description: Fair Haven Green, north side, Buildings #1, 2 and 3 Photograph 2 SEP 2 4 1980

80-17-170



80-4-170

. .

#### SEP 2 4 1980

## NOV 2 4 1980

Fair Haven Green Historic District Fair Haven, Vermont Ruttenates. Credit: William N. Hosley Date: December, 1977 Negative Filed at Vermont Division for Historic Preservation Description: Fair Haven Green with buildings along northeast corner of the Green in background Photograph 3



80-17-170

### SEP 2 4 1980

# NOV 2 4 1980

Fair Haven Green Historic District Fair Haven, Vermont Ruther Credit: Carson A. Anderson Cor-Date: July, 1980 Description: Fair Haven Green, Map #'s 9 - 16, looking east Negative Filed at Vermont Division for Historic Preservation Photograph 4



Fair Haven Green Historic District Fair Haven, Vermont Credit: Carson A. Anderson Date: July, 1980 Ruttand Co. Negative Filed at Vermont Division for Historic Preservation Description: South Park Place and South Main Street, Building #'s 12b, 13, 14, 16-19, looking northeast Photograph 52 4 1980 SEP 2 4 1980



Fair Haven Green Historic District Fair Haven, Vermont Credit: Carson A. Anderson Ruthend Co. Date: July, 1980 Negative Filed at Vermont Division for Historic Preservation Description: Commercial Buildings (#'s 13, 14, 16-21) along South Main Street looking east Photograph 6NOV 24 1980 SEP 24 1980

80-FI-170



Fair Haven Green Historic DistrictFair Haven, VermontSEP 2 4 1980Credit: Carson A. AndersonPutland CO.Date: July, 1980Putland CO.Negative Filed at Vermont Division forHistoric PreservationDescription: Fair Haven Green with buildingsalong south side of Green in backgroundPhotograph 7

80-77-170



Fair Haven Green Historic District Fair Haven, Vermont Credit: Maximilian L. Ferro Date: Sept., 1979 Negative filed at Vermont Division for Historic Preservation Description: Municipal Building (Old Fair Haven High School) with camera pointing north from North Park Place

Photograph No. 18



Fair Haven Green Historic District Fair Haven, Vermont Credit: Maximilian L. Ferro **SEP 2 4 1980** Date: Sept., 1979 Rutland Co. Negative filed at Vermont Division for Historic Preservation Description: First Congregational Church with camera pointing north from North Park Place

Photograph No. **29** NOV 24 1900



Fair Haven Green Historic District Fair Haven, Vermont Rutland CO. Credit: Maximilian L. Ferro SEP 2 4 1980 Date: Sept., 1979 Negative filed at Vermont Division for Historic Preservation Description: Norton Pickett House, with camera pointing north from North Park Place

Photograph No. \$ 10



Fair Haven Green Historic District Fair Haven, Vermont Rutland Corr Credit: Maximilian L. Ferro SEP 24 1980 Date: Septl, 1979 Negative filed at Vermont Division for Historic Preservation Description: Fair Haven Grade School with camera pointing east from N. Main Street

Photograph No. \$ 11



#### SEP 2 4 1980 Fair Haven Green Historic District Fair Haven, Vermont Credit: Maximilian L. Ferro Date: Sept., 1979 Negative filed at Vermont Division for Historic Preservation Description: Grand Union Supermarket with camera pointing east from East Park Place (Main Street)

Photograph No. \$ 12



Ruttand co. SEP 2 4 1980

Fair Haven Green Historic District
Fair Haven, Vermont
Credit: Maximilian L. Ferro
Date: Sept., 1979
Negative filed at Vermont Division for
Historic Preservation
Description: Fair Haven Public Library
with camera pointing east from East
Park Place (Main Street)

Photograph No. \$ 13

NOV 2 4 1980



SEP 2 4 1981 Fair Haven Green Historic District Fair Haven, Vermont Rutlandco. Credit: Maximilian L. Ferro Date: Sept., 1979 Negative filed at Vermont Division for Historic Preservation Description: Sutliff-Parkhurst House with camera pointing east from East Park Place (Main Street)

Photograph No. 114



SEP 2 4 1980 Fair Haven Green Historic District Fair Haven, Vermont Credit: Maximilian L. Ferro Date: Setp., 1979 Negative filed at Vermont Division for Historic Preservation Description: First National Bank with camera pointing east from East Park Place (Main Street)

Photograph No. 915

NOV 2 4 1960\*




SEP 2 4 1980 Fair Haven Green Historic District Fair Haven, Vermont Credit: Maximilian L. Ferro Rutland Co. Date: Sept., 1979 Negative filed at Vermont Division for Historic Preservation Description: Turner's Bakery/ Delicatessen with camera pointing east from East Park Place (Main Street)

NOV 2 4 1980

Photograph No. 12/6

.



Fair Haven Green Historic District Fair Haven, Vermont Credit: Maximilian L. Ferro Date: Sept., 1979 Negative filed at Vermont Division for Historic Preservation Description: Westward Bound Saloon with camera pointing east from East Park Place (Main Street)

Photograph No. 17



SEP 2 4 1980 Fair Haven Green Historic District Fair Haven, Vermont Credit: Maximilian L. Ferro Ruttund CO Date: Sept., 1979 Negative filed at Vermont Division for Historic Preservation Description: Green Brothers Block, western facade, with camera pointing east from East Park Place (Main Street)

Photograph No. 12A 18




SEP 24 1980 Fair Haven Green Historic District Fair Haven, Vermont Credit: Maximilian L. Ferro Ruttand CO. Date: Sept., 1979 Negative filed at Vermont Division for Historic Preservation Description: Green Brothers Block, southern facade with camera pointing north from South Park Place (Main Street)

Photograph No. 🗺 19



Fair Haven Green Historic District Fair Haven, Vermont Credit: Maximilian L. Ferro Date: Sept. 1979 Negative filed at Vermont Division for Historic Preservation Description: Vermont National Bank with camera pointing north from South Park Place (Main Street)

Photograph No. \$20



SEP 241980 Fair Haven Green Historic Districto Fair Haven, Vermont Credit: Maximilian L. Ferro Date: Sept., 1979 Negative filed at Vermont Division for Historic Preservation Description: Kandi's Korner & Calvis Real Estate with camera pointing north from Main Street


Photograph No. 第2/



Fair Haven Green Historic District Fair Haven, Vermont Credit: Maximilian L. Ferro Rultund Co., Date: Sept., 1979 Negative filed at Vermont Division for Historic Preservation Description: Calvi-Mallory Block with camera pointing east from Main Street

١

Photograph No. 35 22



Fair Haven Green Historic District Fair Haven, Vermont Ritland co-Credit: Maximilian L. Ferro Date: Sept., 1979 Negative filed at Vermont Division for Historic Preservation Description: Cleanarama Building with camera pointing east from Main Street

Photograph No. \$23



# NOV 2 4 1000

SEP 2 4 1980

Fair Haven Green Historic District Fair Haven, Vermont Rutland CO-Credit: Maximilian L. Ferro Date: Sept., 1979 Negative filed at Værmont Division for Historic Preservation Description: H. Jacobs/ Donovan's Pharmacy with camera pointing east from Main Street

Photograph No. 😹 24



# NOV 2 4 1980

SEP 2 4 1980

Fair Haven Green Historic District Fair Haven, Vermont Credit: Maximilian L. Ferro Date: Sept., 1979 Negative filed at Vermont Division for Historic Preservation Description: Jane Lloyd's Block/ Aubuchon with camera pointing east from Main Street

Photograph No. 1225



SEP 2 4 1980 Fair Haven Green Historic District Fair Haven, Vermont Credit: Maximilian L. Ferro Date: Sept., 1979 Negative filed at Vermont Division for Historic Preservation Description: Lloyd Block/Robert J. Ellis with camera pointing east from Main Street

Photograph No. 2024



## NOV 2 4 1980

8

SEP & 4 1980

Ruttand Co Fair Haven Green Historic District Fair Haven, Vermont Credit: Maximilian L. Ferro Date: Sept., 1979 Negative filed at Vermont Division for Historic Preservation Description: American Legion Block with camera ointing east from Main Street

Photograph No. 월 27



NUX LA ..

Fair Haven Green Historic District Fair Haven, Vermont Credit: Maximilian L. Ferro *Rullanded* Date: Sept., 1979 Negative filed at Vermont Division for Historic Preservation Description: O.A. Peck Block with camera pointing west from Main Street

Photograph No. 🞏 28



## NOV 2 4 1980

Fair Haven Green Historic District Fair Haven, Vermont Credit: Maximilian L. Ferro Ruthand Co-Date: Sept., 1979 Negative filed at Vermont Division for Historic Preservation Description: BP Service Station with camera pointing south west from the corner of East Park Place and South Park Place

Photograph No. 🕱 29



## NOV 24 1500

SEP 2 4 1980

Fair Haven Green Historic District Fair Haven, Vermont Credit: Maximilian L. Ferro Date: Sept., 1979 Negative filed at Vermont Division for Historic Preservation Description: Allen-Sager House with camera pointing south from South Park Place

Photograph No. 🖽 30



NOV 2 4 1980

Fair Haven Green Historic District Fair Haven, Vermont Credit: Maximilian L. Ferro Ruthumbth. Date: Sept., 1979

Negative filed at Vermont Division for Historic Preservation

Description: E.S. Mallory House with camera pointing south from South Park Place

Photograph No. 🗱 31



SEP 2 4 1980 Fair Haven Green Historic District Credit: Maximilian L. Ferro Rutland Co. Date: Sept., 1979 Negative filed at Vermont Division for Historic Preservation Description: First Baptist Church of Fair Haven with camera pointing south from South Park Place

Photograph No. 25 32



NOV 24 1980 .

Fair Haven Green Historic District Fair Haven, Vermont Rutland Co., Credit: Maximilian L. Ferro Date: Sept., 1979 Negative filed with Vermont Division for Historic Preservation Description: Adams-Stannard House with camera pointing south west from South Park Place

23

Photograph No. # 33



77-7-541

Fair Haven Green Historic District Fair Haven, Vermont Credit: William N. Hosley Date: December, 1977 Negative Filed at Vermont Division for Historic Preservation Description: Fair Haven Inn with camera pointing southwest from Adams Street Photograph 3934



SEP 2 4 1980

Fair Haven Green Historic District Fair Haven, Vermont Credit: Maximilian L. Ferro Rutland Co Date: Sept., 1979 Negative filed at Vermont Division for Historic Preservation Description: Sherman Allen's Rented House with camera pointing south from South Park Place

35

Photograph No. 🐲

NOV 2 4 1980



Fair Haven Green Historic District Fair Haven, Vermont Credit: Maximilian L. Ferro Date: Sept., 1979 Negative filed at Vermont Division for Historic Preservation Description: Allen House with camera pointing west from West Park Place

Photograph No. 7 36

NOV 2 4 1980



NOV 24 100

Fair Haven Green Historic District Fair Haven, Vermont Credit: Maximilian L. Ferro Rutland Co. Date: Sept., 1979 Negative filed at Vermont Division for Historic Preservation Description: Cutler-Allen House with camera pointing west from West Park Place

Photograph No. 33 37



SEP 2 4 1980 Fair Haven Green Historic District Credit: Maximilian L. Ferro Rutland co. Date: Sept., 1979 Negative filed at Vermont Division for Historic Preservation Description: Allen-Castle House with camera pointing west from West Park Place Photograph No. 34 38 NOV 2 4 1980



NOV 2 4 1980

Fair Haven Green Historic District Fair Haven, Vermont Credit: Maximilian L. Ferro Rutland CA. Date: Sept., 1979 Negative filed at Vermont Division for Historic Preservation Description: Wescott-Allen house with camera pointing west from West Park Place

Photograph No. 23



Fair Haven Green Historic District Fair Haven, Vermont Credit: Maximilian L. Ferro Date: Sept., 1979 Negative filed at Vermont Division for Historic Preservation Description: Methodist Parsonage with camera pointing west from West Park Place Photograph No. 28 39 40 NOV 2 4 1980



Fair Haven Green Historic District Fair Haven, Vermont Credit: Maximilian L. Ferro Ruttund co. Date: Sept., 1979 Negative filed at Vermont Division for Historic Preservation Description: Methodist Church with camera pointing west from West Park Place

Photograph No. <del>40</del> 41 Building #41

NOV 2 4 1980

SEP 2 4 1980