


Form No. 10-301a (Rev. 10-74)

UNITED STATES DEPARTMENT OF THE INTERIOR
NATIONAL PARK SERVICE

NATIONAL REGISTER OF HISTORIC PLACES PROPERTY PHOTOGRAPH FORM



SEE INSTRUCTIONS IN HOW TO COMPLETE NATIONAL REGISTER FORMS

TYPE ALL ENTRIES -- ENCLOSE WITH PHOTOGRAPH

1 NAME

HISTORIC

Expedition Island

AND/OR COMMON

Expedition Island

2 LOCATION

CITY, TOWN

__VICINITY OF

COUNTY

STATE

Green River

Sweetwater

Wyoming

3 PHOTO REFERENCE

PHOTO CREDIT Stephen Lissandrello

DATE OF PHOTO August 1975

NEGATIVE FILED AT


Historic Sites Survey, NPS 1100 L Street, NW., Washington, D.C. 20240

4 IDENTIFICATION

DESCRIBE VIEW, DIRECTION, ETC. IF DISTRICT, GIVE BUILDING NAME & STREET

PHOTO NO.

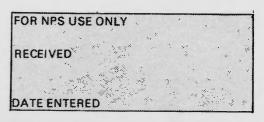
Facing northwest across Green River to northern section, Expedition Island



Form No. 10-301a (Rev. 10-74)

UNITED STATES DEPARTMENT OF THE INTERIOR NATIONAL PARK SERVICE

NATIONAL REGISTER OF HISTORIC PLACES PROPERTY PHOTOGRAPH FORM



SEE INSTRUCTIONS IN HOW TO COMPLETE NATIONAL REGISTER FORMS

TYPE ALL ENTRIES -- ENCLOSE WITH PHOTOGRAPH

1' NAME

HISTORIC

Expedition Island

AND/OR COMMON

Expedition Island

2 LOCATION

CITY, TOWN

Green River

VICINITY OF

COUNTY

Sweetwater

STATE Wyoming

3 PHOTO REFERENCE

PHOTO CREDIT Stephen Lissandrello

DATE OF PHOTO

August 1975

NEGATIVE FILED AT

Historic Sites Survey, NPS

1100 L Street, NW., Washington, D.C. 20240

4 IDENTIFICATION

DESCRIBE VIEW, DIRECTION, ETC. IF DISTRICT, GIVE BUILDING NAME & STREET

PHOTO NO.

Facing east across Green River to southern end of Expedition Island



Form No. 10-301a (Rev 10-74)

> UNITED STATES DEPARTMENT OF THE INTERIOR NATIONAL PARK SERVICE

NATIONAL REGISTER OF HISTORIC PLACES PROPERTY PHOTOGRAPH FORM

FOR NPS USE ONLY RECEIVED DATE ENTERED

SEE INSTRUCTIONS IN HOW TO COMPLETE NATIONAL REGISTER FORMS TYPE ALL ENTRIES -- ENCLOSE WITH PHOTOGRAPH

NAME

HISTORIC

Expedition Island

AND/OR COMMON

Expedition Island

LOCATION

CITY, TOWN

VICINITY OF

COUNTY .

STATE Wyoming

Green River

Sweetwater

PHOTO REFERENCE

PHOTO CREDIT

Stephen Lissandrello

DATE OF PHOTO

August 1975

NEGATIVE FILED AT Historic Sites Survey, NPS

1100 L Street, NW., Washington, D.C. 20240

IDENTIFICATION

DESCRIBE VIEW, DIRECTION, ETC. IF DISTRICT, GIVE BUILDING NAME & STREET PHOTO NO. Facing northeast across Green River to central section, Expedition Island and town of Green River.



Form No. 10-301a (Rev. 10-74)

UNITED STATES DEPARTMENT OF THE INTERIOR
NATIONAL PARK SERVICE

NATIONAL REGISTER OF HISTORIC PLACES PROPERTY PHOTOGRAPH FORM

FOR NPS USE ONLY

RECEIVED

DATE ENTERED

SEE INSTRUCTIONS IN HOW TO COMPLETE NATIONAL REGISTER FORMS

TYPE ALL ENTRIES -- ENCLOSE WITH PHOTOGRAPH

1 NAME

HISTORIC

Expedition Island

AND/OR COMMON Expedition Island

2 LOCATION

CITY, TOWN

Green River

____VICINITY OF

COUNTY

STATE

Sweetwater

Wyoming

3 PHOTO REFERENCE

PHOTO CREDIT Stephen Lissandrello

DATE OF PHOTO

August 1975

NEGATIVE FILED AT

Historic Sites Survey, NPS 1100 L Street, NW., Washington, D.C. 20240

4 IDENTIFICATION

DESCRIBE VIEW, DIRECTION, ETC. IF DISTRICT, GIVE BUILDING NAME & STREET

PHOTO NO.

Facing southwest from north end of Expedition Island to Powell Monument (left) and new development (on bluffs).



| UNITED STATE | S DEPARTMENT | OF THE INTERIOR | | |
|-----------------------|--------------|-----------------|--|--|
| NATIONAL PARK SERVICE | | | | |

NATIONAL REGISTER OF HISTORIC PLACES

PROPERTY PHOTOGRAPH FORM

(Type all entries - attach to or enclosing photograph)

| STATE | | | | |
|------------------|------|--|--|--|
| Wyoming | | | | |
| COUNTY | | | | |
| Sweetwater | | | | |
| FOR NPS USE ONLY | | | | |
| ENTRY NUMBER | DATE | | | |
| NI HI | 4 | | | |

| (1 ype all entires - attach to of encrease) | arda photograph) | NHL 1909 |
|---|-----------------------|--|
| 1. NAME | Wille. | Note that |
| common: Powell - Colorado River Expe | editor Historic Site | REGISTS / |
| AND/OR HISTORIC: Expedition Island | Mo. | 10/ |
| 2. LOCATION | 4075 | |
| SE ½ - NW½, Section 22, T. 18 N., | R. 107 W., | PI I I |
| CITY OR TOWN: | | 4. |
| Green River | 4 | Ala. |
| STATE: | CODE COUNTY: | UMA, CODE |
| Wyoming | 49 Sweetwater | (AD) 037 |
| 3. PHOTO REFERENCE | | 100 |
| рното сверит: Wyoming State Archives a | and Historical Depart | ment |
| DATE OF PHOTO: Circa: 1900 | | |
| Wyoming State Archives and Histori | .cal Department, Chev | venne. Wyoming |
| 4. IDENTIFICATION | | VIII I I I I I I I I I I I I I I I I I |
| DESCRIBE VIEW, DIRECTION, ETC. | | |

ESCRIBE VIEW, DIRECTION, ETC.

Z

2

Z

SEE

Expedition Island, Panorama of Green River City, Wyoming. View from the east.