

> UNITED STATES DEPARTMENT OF THE INTERIOR NATIONAL PARK SERVICE

NATIONAL REGISTER OF HISTORIC PLACES PROPERTY PHOTOGRAPH FORM

FOR NPS USE	ONLY
RECEIVED A	PR 7 1975
	JUN 2 7 1975
DATE ENTERE	001 2 1 1978 0

SEE INSTRUCTIONS IN HOW TO COMPLETE NATIONAL REGISTER FORMS TYPE ALL ENTRIES ENCLOSE WITH PHOTOGRAPH

NAME


HISTORIC Mitchell Historic Commercial District

CITY, TOWN Mitchell		COUNTY Davison	STATE SO. Dak.
PHOTO REFERENCE PHOTO CREDIT Edith French		DATE OF PHOTO March	1974
	ervation Center, Ve		1974



> UNITED STATES DEPARTMENT OF THE INTERIOR NATIONAL PARK SERVICE

NATIONAL REGISTER OF HISTORIC PLACES PROPERTY PHOTOGRAPH FORM



SEE INSTRUCTIONS IN HOW TO COMPLETE NATIONAL REGISTER FORMS TYPE ALL ENTRIES ENCLOSE WITH PHOTOGRAPH


HISTORIC Mitchell Historic Commercial District

LOCATION		VICINITY OF	COUNTY Davison	STATE SO .	. Dak.
PHOTO RE	•		DATE OF PHOTO	March 1974	
PHOTO CREDIT Ed	ith French Historical	Preservation Center, V		March 1974	



> UNITED STATES DEPARTMENT OF THE INTERIOR NATIONAL PARK SERVICE

NATIONAL REGISTER OF HISTORIC PLACES PROPERTY PHOTOGRAPH FORM



STATE SO. Dak.

SEE INSTRUCTIONS IN HOW TO COMPLETE NATIONAL REGISTER FORMS TYPE ALL ENTRIES ENCLOSE WITH PHOTOGRAPH

1 NAME

HISTORIC Mitchell Historic Commercial District

AND/OR COMMON

2	LO	CA	ΤI	ON	J
4	LO	UA		U	V

CITY, TOWN Mitchell

PHOTO REFERENCE

PHOTO CREDIT Edith French

DATE OF PHOTO March 1974

COUNTY Davison

NEGATIVE FILED AT Historical Preservation Center, Vermillion, SD

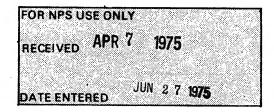
IDENTIFICATION 300 North Main DESCRIBE VIEW, DIRECTION, ETC. IF DISTRICT, GIVE BUILDING NAME & STREET view from southwest PHOTO NO. 3

__VICINITY OF



> UNITED STATES DEPARTMENT OF THE INTERIOR NATIONAL PARK SERVICE

NATIONAL REGISTER OF HISTORIC PLACES PROPERTY PHOTOGRAPH FORM



SEE INSTRUCTIONS IN HOW TO COMPLETE NATIONAL REGISTER FORMS TYPE ALL ENTRIES ENCLOSE WITH PHOTOGRAPH

1 NAME


HISTORIC Mitchell Historic Commercial District

LOCATION CITY, TOWN Mitchell	_{COUNTY} Davison	STATE SO. Da
PHOTO REFERENCE PHOTO CREDIT Edith French	date of photo March	1974
NEGATIVE FILED AT Historical Preservation Center, Vo	ermillion, SD	
NEGATIVE FILED AT Historical Preservation Center, Ve IDENTIFICATION DESCRIBE VIEW, DIRECTION, ETC. IF DISTRICT, GIVE BUILDING NAME & STREET	ermillion, SD Old US Post Office 117 East 4th Avenue view from northeast	рното по. 4



> UNITED STATES DEPARTMENT OF THE INTERIOR NATIONAL PARK SERVICE

NATIONAL REGISTER OF HISTORIC PLACES PROPERTY PHOTOGRAPH FORM



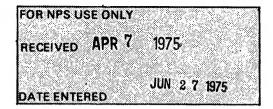
SEE INSTRUCTIONS IN HOW TO COMPLETE NATIONAL REGISTER FORMS TYPE ALL ENTRIES ENCLOSE WITH PHOTOGRAPH

1 NAME HISTORIC Mitchell Histo	oric Commercial District	;	
AND/OR COMMON		-	
2 LOCATION CITY TOWN Mitchell	VICINITY OF	COUNTYDavison	_{state} So. Dak.
3 PHOTO REFERENCE PHOTO CREDIT Edith Frence NEGATIVE FILED AT Historic		DATE OF PHOTO Marc	h 1974
4 IDENTIFICATION	DISTRICT, GIVE BUILDING NAME & STRE	403 North Lawler	t _{PHOTO NO.} 5



> UNITED STATES DEPARTMENT OF THE INTERIOR NATIONAL PARK SERVICE

NATIONAL REGISTER OF HISTORIC PLACES **PROPERTY PHOTOGRAPH FORM**



SEE INSTRUCTIONS IN HOW TO COMPLETE NATIONAL REGISTER FORMS TYPE ALL ENTRIES __ ENCLOSE WITH PHOTOGRAPH

NAME

HISTORIC Mitchell Historic Commercial District

/))

2 LOCATION CITY, TOWN MitchellVICINITY OF	COUNTY Davison	_{state} So. Dak.
3 PHOTO REFERENCE PHOTO CREDIT Edith French NEGATIVE FILED AT Historical Preservation Center, N	DATE OF PHOTO /ermillion, SD	March 1974
4 IDENTIFICATION DESCRIBE VIEW, DIRECTION, ETC. IF DISTRICT, GIVE BUILDING NAME & STREET	217 North Main view from east	рното NO. б



> UNITED STATES DEPARTMENT OF THE INTERIOR NATIONAL PARK SERVICE

NATIONAL REGISTER OF HISTORIC PLACES PROPERTY PHOTOGRAPH FORM

ICOD NDC	USE ONL		899 999 - S. M.S.	allering half
I ON IN O	OOL OINE	.	5 (M S M N N N S	
244 20 and 16 1910	97 M CAR (M 1780)	999-14 (Maria) 1997 - Maria Maria Maria (Maria) 1997 - Maria Maria (Maria)	12 - DA BARA	SA MARIA
12.55 2.58 A. C. C.	***************		de la Malter	Stere and the
	Ann	M	~~~~~~~~~~~~~~~~~~~~~~~~~~~~~~~~~~~~~~~	the second
RECEIVE	APR	7 197		a dhalan dala
IRECEIVE	D D I I I			446 - AM
111		Chan and the second		1996 - Martin Martin
1 - 5 3 - 8 2 3 - 5 3 - 4 - 5	8		46 - Maril 197	8-9-). N.M.
	8 M.	90 M. M. M. M.		1993 (NY 1997) 1993 (NY 1997)
		on an	SAN SAN SA	STAND AND
1993 - Sectores - Sect	XM 26 (X A 40 % 3		2000 M (M (
South State &			and an	
		IIIN O B	1 1 1 1 1 1 1 1 1 1 1 1 1 1 1 1 1 1 1	
In a men man	***	JUN 27	TU75	9967 - CAR
DATEEN	IENED		141 3	
	And the second of the second of			

SEE INSTRUCTIONS IN HOW TO COMPLETE NATIONAL REGISTER FORMS TYPE ALL ENTRIES ENCLOSE WITH PHOTOGRAPH

1 NAME

HISTORIC Mitchell Historic Commercial District

١

LOCATION CITY. TOWN Mitchell	VICINITY OF	COUNTY Davis	on stateSo.Dak.
PHOTO CREDIT Edith Fren NEGATIVE FILED AT Histori		DATE OF PHOTO r, Vermillion, SD	March 1974
IDENTIFICATION		123 North Main	east PHOTO NO. 7
DESCRIBE VIEW, DIRECTION, ETC. IF	DISTRICT, GIVE BUILDING NAME & STI	REET view from north	edsi Photono. 7



> UNITED STATES DEPARTMENT OF THE INTERIOR NATIONAL PARK SERVICE

NATIONAL REGISTER OF HISTORIC PLACES **PROPERTY PHOTOGRAPH FORM**

FOR NPS	USE ON	ILY		
RECEIVE	APR	27	1975	
NEVE: YE				
DATE EN	reaed		0.77 .	

SEE INSTRUCTIONS IN HOW TO COMPLETE NATIONAL REGISTER FORMS TYPE ALL ENTRIES ENCLOSE WITH PHOTOGRAPH

NAME

HISTORIC Mitchell Historic Commercial District

D'

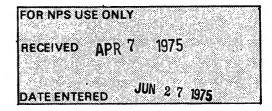
2	LOCATIC	DN 1itchell	VICINITY OF	^{COUNTY} Davison	^{STATE} So. Dak.
1	PHOTO CREDIT	REFERENCE Edith French Historical	Preservation Center,		March 1974
4			NCT. GIVE BUILDING NAME & STREET	110 East 2nd Avenu Branson Bank Bldg view from southeas	рното №. 8



1 NAME

UNITED STATES DEPARTMENT OF THE INTERIOR NATIONAL PARK SERVICE

NATIONAL REGISTER OF HISTORIC PLACES PROPERTY PHOTOGRAPH FORM



SEE INSTRUCTIONS IN HOW TO COMPLETE NATIONAL REGISTER FORMS TYPE ALL ENTRIES ENCLOSE WITH PHOTOGRAPH

	HISTORIC Mitchell Historic Commercial District
	AND/OR COMMON
2	LOCATION CITY, TOWN MitchellVICINITY OF COUNTY Davison STATE So. Dak.
3	PHOTO REFERENCE PHOTO CREDIT Edith French DATE OF PHOTO March 1974 NEGATIVE FILED AT Historical Preservation Center, Vermillion, SD
4	IDENTIFICATION East 5th Avenue DESCRIBE VIEW, DIRECTION, ETC. IF DISTRICT, GIVE BUILDING NAME & STREET Looking west PHOTO NO. 9



UNITED STATES DEPARTMENT OF THE INTERIOR NATIONAL PARK SERVICE

NATIONAL REGISTER OF HISTORIC PLACES PROPERTY PHOTOGRAPH FORM

FOR NPS USE ONL	Y
RECEIVEDAPR 0	1 1975
DATE ENTERED	JUN 2 7 1975

SEE INSTRUCTIONS IN HOW TO COMPLETE NATIONAL REGISTER FORMS TYPE ALL ENTRIES -- ENCLOSE WITH PHOTOGRAPH

1	NAME					
	HISTORIC	Mitchell Histor	ric Commercial Distric	t		
	AND/OR COMM	ION				
2	LOCAT	ION	· · · ·			
	CITY, TOWN	Mitchell	VICINITY OF	COUNTY Davison	STATE So. Dak.	
3	PHOTO REFERENCE					
	PHOTO CREDIT Edith French			DATE OF PHOTO March 1974		
	NEGATIVE FILE	^{DAT} Historical	Preservation Center,	Vermillion, SD		
4	IDENTI	FICATION		Draisey Realty Compan		
	DESCRIBE VIEW	W, DIRECTION, ETC. IF DISTR	RICT, GIVE BUILDING NAME & STREET	220 East 5th Avenue facing northwest	рното NO.] ()	
	#	100/1	-			



UNITED STATES DEPARTMENT OF THE INTERIOR NATIONAL PARK SERVICE

NATIONAL REGISTER OF HISTORIC PLACES PROPERTY PHOTOGRAPH FORM

FOR NPS USE OI	NLY
RECEIVEDAPR	01 1975
DATE ENTERED	JUN 2 7 1975

SEE INSTRUCTIONS IN HOW TO COMPLETE NATIONAL REGISTER FORMS TYPE ALL ENTRIES -- ENCLOSE WITH PHOTOGRAPH

NAME HISTORIC Mitchell Historic Commercial District				
AND/OR COMMON				
2 LOCATION CITY, TOWN MitchellVICINITY OF	_{county} Davison	_{state} So. Dak.		
3 PHOTO REFERENCE PHOTO CREDIT Edith French NEGATIVE FILED AT Historical Preservation Center, W		ch 1974		
4 IDENTIFICATION DESCRIBE VIEW, DIRECTION, ETC. IF DISTRICT, GIVE BUILDING NAME & STREET	Corn Palace 604 North Main facing northeast	рното но. 11		
# 11 07 11				