


UNITED STATES DEPARTMENT OF THE INTERIOR NATIONAL PARK SERVICE

NATIONAL REGISTER OF HISTORIC PLACES PROPERTY PHOTOGRAPH FORM

(Type all entries - attach to or enclose with photograph)

	771	
1. NAME		
COMMON	Winnfield Cottage;	NUMERIC CODE (Assigned by NPS)
Piatt's Landing	Crutchfield Estate	JUL 1 8 1974
2. LOCATION		
STATE	COUNTY	TOWN
Centucky	Boone	Burlington
STREET AND NUMBER	RECEIVED	
East Bend Bottoms	JUL 1 1 1974	ab .
3. PHOTO REFERENCE	NATIONAL	
PHOTO CREDIT	DATE REGISTER	Boone County Courthouse
Thomas L. Brossart	May, 1974	Burlington, Kentucky
4. IDENTIFICATION	(81117)	
DESCRIBE VIEW, DIRECTION, ETC.		

Photograph showing front of residence which faces southwest toward the Ohio River.



FORM 10-301 A (6/72)

UNITED STATES DEPARTMENT OF THE INTERIOR NATIONAL PARK SERVICE

NATIONAL REGISTER OF HISTORIC PLACES PROPERTY PHOTOGRAPH FORM

(Type all entries - attach to or enclose with photograph)

(+)	Po 41. 01.01.01	9 1 /
1. NAME		
COMMON	AND/OR HISTORIC	NUMERIC CODE (Assigned by NPS)
Piatt's Landing	Winnfield Cottage;	JUL 1 8 1974
	Crutchfield Estate	19/4
2. LOCATION	(11115)	
STATE	COUNTY	TOWN
Kentucky	Boone RECEIVED	Burlington
STREET AND NUMBER	JUL 1 1 1974	
East Bend Bottoms	NATIONAL	
3. PHOTO REFERENCE	REGISTER	
PHOTO CREDIT	DATE	Boone County Courthouse
Thomas L. Brossart	May, 1974	Burlington, Kentucky
4 10 51 51 51 51 51 51		

4. IDENTIFICATION

DESCRIBE VIEW, DIRECTION, ETC.

Photograph showing northwest side elevation and gambrelled roof. Ohio River to right of photograph.



UNITED STATES DEPARTMENT OF THE INTERIOR NATIONAL PARK SERVICE


PROPERTY PHOTOGRAPH FORM

(Type all entries - attach to or enclose with photograph)

1. NAME		
COMMON	AND/OR HISTORIC	NUMERIC CODE (Assigned by NPS)
	Winnfield Cottage	JUL 1 8 1974
Piatt's Landing	Crutchfield Estate	
2. LOCATION		
STATE	COUNTY	TOWN
Kentucky	Boone	Burlington
STREET AND NUMBER	RECEIVED	
East Bend Bottoms	JUL 1 1 1974	
3. PHOTO REFERENCE	N.A. Surry	
PHOTO CREDIT	PATE REGISTER	Boone County Courthouse
Thomas L. Brossart	May, 1974	Burlington, Kentucky
4. IDENTIFICATION	(81172)	
DESCRIPE WEW DIRECTION FIG	The same Assessed to the same and the same a	

DESCRIBE VIEW, DIRECTION, ETC.

Photograph showing northwest side and northeast rear elevations of residence.



UNITED STATES DEPARTMENT OF THE INTERIOR NATIONAL PARK SERVICE

NATIONAL REGISTER OF HISTORIC PLACES PROPERTY PHOTOGRAPH FORM

(Type all entries - attach to or enclose with photograph)

1. NAME		
Piatt's Landing	Winnfield Cottage; Crutchfield Estate	NUMERIC CODE (Assigned by NPS) JUL 1 8 1974
2. LOCATION		
STATE	COUNTY	TOWN
Kentucky	Boone	Burlington
East Bend Bottoms	RECEIVED	
3. PHOTO REFERENCE	JUL 1 1 1974	120
Thomas L. Brossart	May 19 AEGIST	Boone County Courthouse Burlington, Kentucky
4. IDENTIFICATION	6%	Vince the second
DESCRIBE VIEW, DIRECTION, ETC.	VALUE	

Photograph showing small courtyard at southeast end of residence. Note location of well.



DESCRIBE VIEW, DIRECTION, ETC.

UNITED STATES DEPARTMENT OF THE INTERIOR NATIONAL PARK SERVICE

PROPERTY PHOTOGRAPH FORM

(Type all entries - attach to or enclose with photograph)

1. NAME		
Piatt's Landing	Winnfield Cottage; Crutchfield Estate	NUMERIC CODE (Assigned by NPS) JUL 1 8 1974
2. LOCATION		
STATE	COUNTY	TOWN
Kentucky	Boone	Burlington
STREET AND NUMBER	Y WELFIVED	
East Bend Bottoms	JUL 1 1 1974	
3. PHOTO REFERENCE	Q NATIONAL	
PHOTO CREDIT	DATE REGISTER	Boone County Courthouse
	(0)	Burlington, Kentucky
Thomas L. Brossart	May, 1974	
4. IDENTIFICATION		

Photograph showing view of Ohio River from front of residence. Photograph taken facing directly south, looking at Indiana bank of river.



FORM 10-301 A (6/72)


UNITED STATES DEPARTMENT OF THE INTERIOR NATIONAL PARK SERVICE

NATIONAL REGISTER OF HISTORIC PLACES PROPERTY PHOTOGRAPH FORM

(Type all entries - attach to or enclose with photograph)

1. NAME		
COMMON	Winnfield Cottage;	NUMERIC CODE (Assigned by NPS) JUL 1 8 1974
Piatt's Landing	Crutchfield Estate	10 13/4
2. LOCATION		
STATE	COUNTY	TOWN
Kentucky	Boone	Burlington
STREET AND NUMBER	RECEIVED	
East Bend Bottoms		
3. PHOTO REFERENCE		
PHOTO CREDIT	MAY 1974	Boone County Courthouse
Thomas L. Brossart	May, 1974	Burlington, Kentucky
4. IDENTIFICATION	Merrin	
DESCRIBE VIEW, DIRECTION, ETC.		

Interior photograph showing large "four over four" window of portico facing Ohio River



DESCRIBE VIEW, DIRECTION, ETC.

UNITED STATES DEPARTMENT OF THE INTERIOR NATIONAL PARK SERVICE

PROPERTY PHOTOGRAPH FORM

(Type all entries - attach to or enclose with photograph)

1. NAME		
COMMON	AND/OR HISTORIC	NUMERIC CODE (Assigned by NPS)
Piatt's Landing	Winnfield Cottage Crutchfield Estate	
2. LOCATION		
STATE	COUNTY	TOWN
Vontuoky	Boone	Burlington
Kentucky street and number	RECEIVE	
East Bend Bottoms	many IIII 1 1	1974
3. PHOTO REFERENCE		
PHOTO CREDIT	PATE NATION REGIST	Doone Souncy Courthouse
Thomas L. Brossart	May, 1974	Burlington, Kentucky
4. IDENTIFICATION	VISIT	

Interior photograph showing woodwork detail of double panelled doors with "eared" door frames. Note holes cut for doorknob and lock.




UNITED STATES DEPARTMENT OF THE INTERIOR NATIONAL PARK SERVICE

NATIONAL REGISTER OF HISTORIC PLACES PROPERTY PHOTOGRAPH FORM

(Type all entries - attach to or enclose with photograph)

1. NAME		
COMMON	Winnfield Cottage;	NUMERIC CODE (Assigned by NPS)
Piatt's Landing	Crutchfield Estate	JUL 1 8 1974
2. LOCATION		
STATE	COUNTY	TOWN
Kentucky	Boone	Burlington
STREET AND NUMBER	RECEIVED	
East Bend Bottoms	JUL 1 1 1974	
3. PHOTO REFERENCE	NATIONAL P	1.
PHOTO CREDIT	DATE REGISTER	Boone County Courthouse
Thomas L. Brossart	May, 1974	Burlington, Kentucky
4. IDENTIFICATION	181	
DESCRIBE VIEW, DIRECTION, ETC.		

Interior photograph showing detail of original simple wooden mantel and a later cast iron fireplace front.



UNITED STATES DEPARTMENT OF THE INTERIOR NATIONAL PARK SERVICE

NATIONAL REGISTER OF HISTORIC PLACES

PROPERTY PHOTOGRAPH FORM

(Type all entries - attach to or enclose with photograph)

1. NAME		
COMMON	AND/OR HISTORIC	NUMERIC CODE (Assigned by NPS)
Piatt's Landing	Winnfield Cottage; Crutchfield Estate	1 8 1974
2. LOCATION		
Kentucky	Boone	Burlington
STREET AND NUMBER	10 10	
East Bend Bottoms	RECEIVED	
3. PHOTO REFERENCE	JUL 1 1 1974	
PHOTO CREDIT	NATIONAL G	Boone County Courthouse
Chomas L. Brossart	May, 1974 GISTER	Burlington, Kentucky
4. IDENTIFICATION	9/12 _ < 9/	
DESCRIBE VIEW, DIRECTION, ETC.	(81)	

Interior photograph showing detail of original wooden mantel.