


Form No. 10-301a (Pev. 10-7 +)

> UNITED STATES DEPARTMENT OF THE INTERIOR NATIONAL PARK SERVICE

NATIONAL REGISTER OF HISTORIC PLACES PROPERTY PHOTOGRAPH FORM



1 NAME		
HISTORIC		
Thomas Veblen Farmhouse		
AND/OR COMMON		
Thorstein Veblen House		
2 LOCATION	2	
CITY. TOWN Wheeling Township <u>x</u> VICINITY OF Nerstrand	COUNTY Rice STATEMinnesota	
PHOTO REFERENCE		
PHOTO CREDIT Loren C. Johnson	DATE OF PHOTO 1971	
NEGATIVE FILED AT Minnesota Historical Society 690 Cedar Street St.Paul,Minn.		
IDENTIFICATION		
DESCRIBE VIEW, DIRECTION, ETC. IF DISTRICT, GIVE BUILDING NAME & STREET	рното NO. 0280	
View of the farmhouse from the southeas	Frame #6	



Form No. 10-301a (Pev. 10-7'+)

UNITED STATES DEPARTMENT OF THE INTERIOR NATIONAL PARK SERVICE

NATIONAL REGISTER OF HISTORIC PLACES PROPERTY PHOTOGRAPH FORM

3026

FOR NPS	USE ONLY		A
		a a 1075	di di
RECEIVE	D APR	2 8 1975	
DATEEN	JUN	3 0 1975	
DATEEN	TERED		


1 NAME		
HISTORIC Thomas Veblen Homestead		
AND/OR COMMON Thorstein Veblen House		-
2 LOCATION CITY. TOWN Wheeling Township <u>x</u> VICINITY OF Nerstrand	COUNTY Rice	STATE Minnesota
3 PHOTO REFERENCE PHOTO CREDIT LOTEN C. Johnson	DATE OF PHOTO	1971
NEGATIVE FILED AT Minnesota Historical Society 690 Cedar Street St.Paul,Minn.		
4 IDENTIFICATION DESCRIBE VIEW, DIRECTION, ETC. IF DISTRICT, GIVE BUILDING NAME & STREET East (front) elevation of the farmhouse		рното NO. 0280 Frame #2




Form No. 10-301a (Pev. 10-7 +)

> UNITED STATES DEPARTMENT OF THE INTERIOR NATIONAL PARK SERVICE

NATIONAL REGISTER OF HISTORIC PLACES PROPERTY PHOTOGRAPH FORM




1 NAME		
HISTORIC Thomas Veblen Farmstead		
AND/OR COMMON Thorstein Veblen House		
2 LOCATION		
CITY, TOWN Wheeling Township	COUNTY Rice	STATE Minnesota
3 PHOTO REFERENCE		
PHOTO CREDIT LOREN C. Johnson	DATE OF PHOTO	1971
NEGATIVE FILED ATMinnesota Historical Society		
690 Cedar Street St.Paul,Minn.		
4 IDENTIFICATION		
DESCRIBE VIEW, DIRECTION, ETC. IF DISTRICT, GIVE BUILDING NAME & STREET		PHOTO NO.
View from the southeast of the granary		0280 Frame #5



Form No. 10-301a (Pev. 10-7+)

> UNITED STATES DEPARTMENT OF THE INTERIOR NATIONAL PARK SERVICE

NATIONAL REGISTER OF HISTORIC PLACES PROPERTY PHOTOGRAPH FORM



1	NAME	-	-			
	HISTORIC	Thomas Veblen	Farmhouse			
	AND/OR COMMON	Thorstein Vebl	en House			
2	LOCATION		1 - E Dogtanh	0		
	CITY, TOWN Whee	ling Township	<u></u>	COUNTY Rice	STATE	Minnesota
3	PHOTO REP	FERENCE		-		
	PHOTO CREDIT RU	thmary Penick		DATE OF PHOTO	1975	
	NEGATIVE FILED AT Ca	arleton C o llege	Northfield, Minn.			
4	IDENTIFICA	ATION				-
	DESCRIBE VIEW, DIRECTION, ETC. IF DISTRICT, GIVE BUILDING NAME & STREET				PHOTO NO. Unknown	
	Detail o	f the pegged jo	inery in the barn			
	# 62	6		2		