

Economy National Historic Landmark Allegheny County PD: 1984 PC: Christina Schmidlapp U.S. City Corp., Pittsburgh, PA NL: Entrance, Feast Hall, Old Economy Village PV: #1



# Economy National Historic Landmark Allegheny County

- PD: 1984
- PC: Christina Schmidlapp
- NL: U.S. City Corp., Pittsburgh, PA
- PV: Feast Hall, 14th & Church Streets, Old Economy Village





- Economy National Historic Landmark Allegheny County PD: 1984
- PC: Christina Schmidlapp
- NL: U.S. City Corp., Pittsburgh, PA
- PV: Looking west on 14th Street, Old Economy Village





- Economy National Historic Landmark Allegheny County
- PD: 1984
- PC: Christina Schmidlapp
- NL: U.S. City Corp., Pittsburgh, PA
- PV: Granary, Old Economy Village
- #4



#### Economy National Historic Landmark Allegheny County PD: 1984 PC: Christina Schmidlapp NL: U.S. City Corp., Pittsburgh, PA Store, 14th Street, Old Economy Village PV: #5



### Economy National Historic Landmark Allegheny County PD: 1984 PC: Christina Schmidlapp NL: U.S. City Corp., Pittsburgh, PA Great House, Church Street, Old Economy PV: Village





Economy National Historic Landmark Allegheny County PD: 1984 Christina Schmidlapp PC: U.S. City Corp., Pittsburgh, PA NL: West door, Feast Hall, Old Economy PV: Village





- Economy National Historic Landmark
- Allegheny County
- PD: 1984
- PC: Christina Schmidlapp
- NL: U.S. City Corp., Pittsburgh, PA
- PV: Garden Pavilion, Old Economy Village





#### Economy National Historic Landmark Allegheny County PD: 1984 PC: Christina Schmidlapp U.S. City Corp., Pittsburgh, PA NL: St. John's Lutheran Church of Economy PV:

(Former Harmonist Church) Church St.





#### Economy National Historic Landmark Allegheny County PD: 1984 PC: Christina Schmidlapp U.S. City Corp., Pittsburgh, PA NL: 186 12th Street PV: #10



Economy National Historic Landmark Allegheny County PD: 1984 PC: Christina Schmidlapp

- NL: U.S. City Corp., Pittsburgh, PA
- PV: 283 12th Street
- #11



- Economy National Historic Landmark Allegheny County
- PD: 1984
- PC: Christina Schmidlapp
- NL: U.S. City Corp., Pittsburgh, PA
- PV: 1198 Merchant Street
- #12



Economy National Historic Landmark Allegheny County PD: 1984

PC: Christina Schmidlapp

NL: U.S. City Corp., Pittsburgh, PA

PV: Small frame building east of 1216 Church Street

#13



Economy National Historic Landmark Allegheny County PD: 1984 PC: Christina Schmidlapp U.S. City Corp., Pittsburgh, PA NL: 260 13th Street PV: #15



- Economy National Historic Landmark
- Allegheny County
- PD: 1984

#16

- PC: Christina Schmidlapp
- NL: U.S. City Corp., Pittsburgh, PA
- PV: 260 13th Street, detail, east elevation



## Economy National Historic Landmark Allegheny County PD: 1984

- PC: Christina Schmidlapp
- NL: U.S. City Corp., Pittsburgh, PA
- PV: 284 13th Street
- #17



## Economy National Historic Landmark

### Allegheny County

- PD: 1984
- PC: Christina Schmidlapp
- NL: U.S. City Corp., Pittsburgh, PA
- PV: 308 13th Street
- #18



Economy National Historic Landmark Allegheny County PD: 1984 PC: Christina Schmidlapp U.S. City Corp., Pittsburgh, PA NL: PV: Inscription in attic, 14th and Church Streets, northeast corner





#### Economy National Historic Landmark Allegheny County PD: 1984 PC: Christina Schmidlapp NL: U.S. City Corp., Pittsburgh, PA Numbered framing members, 1398 Church St. PV: #20



Economy National Historic Landmark Allegheny County PD: 1984

- PC: Christina Schmidlapp
- NL: U.S. City Corp., Pittsburgh, PA
- PV: 267 14th Street
- #21



- Economy National Historic Landmark Allegheny County PD: 1984
- PC: Christina Schmidlapp
- NL: U.S. City Corp., Pittsburgh, PA
- PV: 277 14th Street
- #22



#### Economy National Historic Landmark

- Allegheny County
- PD: 1984
- PC: Christina Schmidlapp
- NL: U.S. City Corp., Pittsburgh, PA
- PV: 274 & 280 14th Street
- #23



Economy National Historic Landmark Allegheny County PD: 1984 PC: Christina Schmidlapp NL: U.S. City Corp., Pittsburgh, PA PV: Croatian Club, 14th & Merchant Streets, northeast corner





- Economy National Historic Landmark Allegheny County PD: 1984
- PC: Christina Schmidlapp
- NL: U.S. City Corp., Pittsburgh, PA
- PV: 1501 Church Street
- #25



Economy National Historic Landmark Allegheny County PD: 1984 PC: Christina Schmidlapp

- NL: U.S. City Corp., Pittsburgh, PA
- PV: 270 15th Street
- #26



Economy National Historic Landmark Allegheny County PD: 1984 PC: Christina Schmidlapp U.S. City Corp., Pittsburgh, PA NL: 270 15th Street, foundation detail PV: #27



Economy National Historic Landmark Allegheny County PD: 1984 PC: Christina Schmidlapp NL: U.S. City Corp., Pittsburgh, PA PV: 1514 Church Street, steps detail #28



# Economy National Historic Landmark Allegheny County

- PD: 1984
- PC: Christina Schmidlapp
- NL: U.S. City Corp., Pittsburgh, PA
- PV: 1500 Merchant Street #29




Economy National Historic Landmark Allegheny County PD: 1984 PC: Christina Schmidlapp NL: U.S. City Corp., Pittsburgh, PA PV: Looking west on 16th Street, at Church Street

#30



> UNITED STATES DEPARTMENT OF THE INTERIOR NATIONAL PARK SERVICE

### NATIONAL REGISTER OF HISTORIC PLACES PROPERTY PHOTOGRAPH FORM



#### SEE INSTRUCTIONS IN HOW TO COMPLETE NATIONAL REGISTER FORMS TYPE ALL ENTRIES -- ENCLOSE WITH PHOTOGRAPH

NAME			
HISTORIC	Old Economy Village		
AND/OR COMMON	Old Economy		
LOCATION			
CITY, TOWN	VICINITY OF Ambridge	COUNTY Beaver	state Pennsylvania
PHOTO REF	ERENCE		
PHOTO CREDIT	Joseph S. Mendinghall	DATE OF PHOT	o Jan. 1975
NEGATIVE FILED AT	Historic Sites Survey, Nation Washington, D.C. 20240	nal Park Service	, 1100 L Street NW.,
IDENTIFICA	Washington, D.C. 20240		, 1100 b Street A
DESCRIBE VIEW, DIRECT	ION, ETC. IF DISTRICT, GIVE BUILDING NAME & STREET	r ·	ΡΗΟΤΟ ΝΟ

View of 14th Street including the Tailor's Shop, the Store, and the Baker House, looking west.



> UNITED STATES DEPARTMENT OF THE INTERIOR NATIONAL PARK SERVICE

### NATIONAL REGISTER OF HISTORIC PLACES PROPERTY PHOTOGRAPH FORM

FOR NPS USE ONLY	
RECEIVED	
DATE ENTERED	

SEE I	NSTRUCTIONS IN HOW TO COMPLET TYPE ALL ENTRIES ENCL	E NATIONAL REGIST OSE WITH PHOTOGE	<i>TER FORMS</i> RAPH			
1 NAME						
HISTORIC	Old Economy Village					
AND/OR COMMON	Old Economy					
2 LOCATION						
CITY, TOWN	Ambridge	county Beaver	state Pennsylvania			
<b>3 PHOTO REF</b>	ERENCE					
PHOTO CREDIT	Joseph S. Mendinghall	DATE OF PHOTO	Jan. 1975			
NEGATIVE FILED AT	Historic Sites Survey, Nation Washington, D.C. 20240	al Park Service,	1100 L Street NW.,			
4 IDENTIFICA	TION					

DESCRIBE VIEW, DIRECTION, ETC. IF DISTRICT, GIVE BUILDING NAME & STREET


PHOTO NO

The Carriage House and potting shed, looking south.



> UNITED STATES DEPARTMENT OF THE INTERIOR NATIONAL PARK SERVICE

### NATIONAL REGISTER OF HISTORIC PLACES PROPERTY PHOTOGRAPH FORM



#### SEE INSTRUCTIONS IN HOW TO COMPLETE NATIONAL REGISTER FORMS TYPE ALL ENTRIES -- ENCLOSE WITH PHOTOGRAPH

1 NAME			
HISTORIC	Old Economy Village		
AND/OR COMMON	Old Economy		
LOCATION			
CITY, TOWN	Ambridge	county Beaver	state Pennsylvania
PHOTO REFI	ERENCE		
PHOTO CREDIT	Joseph S. Mendinghall	DATE OF PHOTO	Jan. 1975
NEGATIVE FILED AT	Historic Sites Survey, Natio Washington, D.C. 20240	onal Park Service,	, 1100 L Street NW.,
IDENTIFICA	TION		

DESCRIBE VIEW, DIRECTION, ETC. IF DISTRICT, GIVE BUILDING NAME & STREET

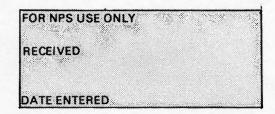
PHOTO NO

The firehouse and the Granary looking west.



> UNITED STATES DEPARTMENT OF THE INTERIOR NATIONAL PARK SERVICE

# NATIONAL REGISTER OF HISTORIC PLACES PROPERTY PHOTOGRAPH FORM



	SEE INS	STRUCTIONS IN HOW TO TYPE ALL ENTRI		ATIONAL REGIS		
1	NAME HISTORIC	Old Economy Village				A DO STOLE
	AND/OR COMMON	Old Economy				
2	LOCATION					
	CITY, TOWN	Ambridge	TY OF	county Beaver	state Pennsylvania	
3	PHOTO REFE	RENCE				-
	PHOTO CREDIT	Joseph S. Mendinghal	.1	DATE OF PHOTO	Jan. 1975	
	NEGATIVE FILED AT	Historic Sites Surve	ey, National	Park Service,	1100 L Street NW.	, ,

Washington, D.C. 20240

**IDENTIFICATION** 

DESCRIBE VIEW, DIRECTION, ETC. IF DISTRICT, GIVE BUILDING NAME & STREET


PHOTO NO

View along the north boundary showing the firehouse, Granary and typical Harmonite house in the distance looking west.



> UNITED STATES DEPARTMENT OF THE INTERIOR NATIONAL PARK SERVICE

#### NATIONAL REGISTER OF HISTORIC PLACES PROPERTY PHOTOGRAPH FORM



#### SEE INSTRUCTIONS IN HOW TO COMPLETE NATIONAL REGISTER FORMS TYPE ALL ENTRIES -- ENCLOSE WITH PHOTOGRAPH

1	NAME			
	HISTORIC	Old Economy Village		
	AND/OR COMMON	01d Economy		
2	LOCATION			
	CITY, TOWN	Ambridge	county Beaver	state Pennsylvania
3	<b>PHOTO REFE</b>	RENCE		
	PHOTO CREDIT	Beaver County Tourist	DATE OF PHOTO	unknown; verified Jan. 1975
	NEGATIVE FILED AT	Courthouse, Beaver, Pennsylvania		

# **IDENTIFICATION**

DESCRIBE VIEW, DIRECTION, ETC: IF DISTRICT, GIVE BUILDING NAME & STREET


PHOTO NO

North elevation, Rapp House, looking east.



> UNITED STATES DEPARTMENT OF THE INTERIOR NATIONAL PARK SERVICE

#### NATIONAL REGISTER OF HISTORIC PLACES PROPERTY PHOTOGRAPH FORM



#### SEE INSTRUCTIONS IN HOW TO COMPLETE NATIONAL REGISTER FORMS TYPE ALL ENTRIES -- ENCLOSE WITH PHOTOGRAPH

2.4	NAME
2	

HISTORIC

Old Economy Village

AND/OR COMMON

	AND/OR COMMON	01d Economy		
2	LOCATION			
	CITY, TOWN	Ambridge	county Beaver	STATE Pennsylvania
3	<b>PHOTO REF</b>	ERENCE		
	PHOTO CREDIT	Beaver County Tourist	DATE OF PHOTO	unknown, verified Jan. 1975
		<b>a</b> .1 <b>b b</b>		

NEGATIVE FILED AT Courthouse, Beaver, Pennsylvania

**IDENTIFICATION** 

DESCRIBE VIEW, DIRECTION, ETC. IF DISTRICT, GIVE BUILDING NAME & STREET


PHOTO NO

Panoramic view of 14th Street, looking northwest from the Rapp House.



> UNITED STATES DEPARTMENT OF THE INTERIOR NATIONAL PARK SERVICE

### NATIONAL REGISTER OF HISTORIC PLACES PROPERTY PHOTOGRAPH FORM



	SEE INSTRUCTIONS IN HOW TO COMPLETE NATIONAL REGISTER FORMS TYPE ALL ENTRIES ENCLOSE WITH PHOTOGRAPH					
1	NAME					
	HISTORIC	01d Economy	Village			
	AND/OR COMMON	01d Economy				
2	LOCATION					
	CITY, TOWN	Ambridge	VICINITY OF	county Beaver	state Pennsylvania	
3	<b>PHOTO REFE</b>	RENCE				
	PHOTO CREDIT	Beaver Coun	ty Tourist	DATE OF PHOTO	unknown, verified Jan. 1975	
	NEGATIVE FILED AT	Courthouse,	Beaver, Pennsylvania		Jan. 1373	

# **IDENTIFICATION**

DESCRIBE VIEW, DIRECTION, ETC. IF DISTRICT, GIVE BUILDING NAME & STREET


PHOTO NO

South elevation, Rapp House, looking east.



> UNITED STATES DEPARTMENT OF THE INTERIOR NATIONAL PARK SERVICE

### NATIONAL REGISTER OF HISTORIC PLACES PROPERTY PHOTOGRAPH FORM



SEE INSTRUCTIONS IN HOW TO COMPLETE NATIONAL REGISTER FORMS TYPE ALL ENTRIES ENCLOSE WITH PHOTOGRAPH					
1	NAME				
	HISTORIC	01d Economy	y Village		
-	AND/OR COMMON				
		01d Economy	Y		
2	LOCATION				
	CITY, TOWN		VICINITY OF	COUNTY	STATE
		Ambridge		Beaver	Pennsylvani
3	PHOTO REFI	ERENCE			
	PHOTO CREDIT	National Pa	ark Service	DATE OF PHOTO	n.d., verified Jan. 1975
		Uictomia Ci	too Cumuon National	Deals Commisse	

NEGATIVE FILED AT Historic Sites Survey, National Park Service, 1100 L Street NW., Washington, D.C. 20240

# **IDENTIFICATION**

DESCRIBE VIEW, DIRECTION, ETC. IF DISTRICT, GIVE BUILDING NAME & STREET

PHOTO NO

View of the Grotto, looking west.



- Economy National Historic Landmark Allegheny County PD: 1984 PC: Christina Schmidlapp NL: U.S. City Corp., Pittsburgh, PA PV: Economy Shoe Service, 1221 Merchant St.
- #14