


UNITED STATES DEPARTMENT OF THE INTERIOR NATIONAL PARK SERVICE

NATIONAL REGISTER OF HISTORIC PLACES **PROPERTY PHOTOGRAPH FORM**



GPO 892-454

SEE INSTRUCTIONS IN HOW TO COMPLETE NATIONAL REGISTER FORMS **TYPE ALL ENTRIES -- ENCLOSE WITH PHOTOGRAPH**

Todd-Montgomery Houses ("Beaten Biscuit Row") AND/OR COMMON Same		
2 LOCATION		····
CITY, TOWNVICINITY OF Danville	state Kentucky	COUNTY Boyle
B PHOTO REFERENCE PHOTO CREDIT Mary Cronan	DATE OF PHOTO	September 1975
NEGATIVE FILED AT Public Information, Frankfort,	Ку.	

PHOTO NO. 1 MLIG DESCRIBE VIEW, DIRECTION, ETC. IF DISTRICT, GIVE BUILDING NAME & STREET View of the Todd-Cheek House taken from the east, showing original Greek Revival entrance, Georgian Revival porch, and Tudor Revival railing above porch (perhaps from another house).



> UNITED STATES DEPARTMENT OF THE INTERIOR NATIONAL PARK SERVICE

NATIONAL REGISTER OF HISTORIC PLACES PROPERTY PHOTOGRAPH FORM

FOR NPS USE ON	LY		·		
RECEIVED NOV	2 8 197	75			
DATE ENTERED	BRAD	9	6	1976	

SEE INSTRUCTIONS IN HOW TO COMPLETE NATIONAL REGISTER FORMS TYPE ALL ENTRIES ENCLOSE WITH PHOTOGRAPH

1	NAME
1	NAME

HISTORIC

Todd- Montgomery Houses ("Beaten Biscuit Row")

AND/OR COMMON

Same



CITY, TOWN	VICINITY OF	COUNTY	STATE	
Danville		Boyle	Kentucky	



PHOTO CREDIT Mary Cronan

DATE OF PHOTO September 1975

NEGATIVE FILED AT Public Information, Frankfort, Ky.

IDENTIFICATION

DESCRIBE VIEW, DIRECTION, ETC. IF DISTRICT, GIVE BUILDING NAME & STREET

View of the Todd-Cheek House porch taken from the northeast.

PHOTO NO. 2 while



UNITED STATES DEPARTMENT OF THE INTERIOR NATIONAL PARK SERVICE

NATIONAL REGISTER OF HISTORIC PLACES PROPERTY PHOTOGRAPH FORM

FOR NPS L	JSE ONLY			
RECEIVED	NOV 2	8 1975		
			07C	
DATE ENT	RED M	AR 2 (6 1910	

SEE INSTRUCTIONS IN HOW TO COMPLETE NATIONAL REGISTER FORMS TYPE ALL ENTRIES ENCLOSE WITH PHOTOGRAPH

1 NAME

HISTORIC

Todd- Montgomery Houses ("Beaten Biscuit Row")

AND/OR COMMON

Same



CITY, TOWN	VICINITY OF	COUNTY	STATE
Danville		Boyle	Kentucky

PHOTO REFERENCE

рното сверіMary Cronan


DATE OF PHOTO September 1975

NEGATIVE FILED AT Public Information, Frankfort, Ky.

4

IDENTIFICATION

DESCRIBE VIEW, DIRECTION, ETC. IF DISTRICT, GIVE BUILDING NAME & STREET Detail of the Todd-Cheek front entrance (east elevation).



UNITED STATES DEPARTMENT OF THE INTERIOR NATIONAL PARK SERVICE

NATIONAL REGISTER OF HISTORIC PLACES **PROPERTY PHOTOGRAPH FORM**

FOR NP	SUSE ONLY	
RECEIVI	D	•
	0 6 1076	
DATE EN	TERED MAR 2 6 1976	

SEE INSTRUCTIONS IN HOW TO COMPLETE NATIONAL REGISTER FORMS TYPE ALL ENTRIES ENCLOSE WITH PHOTOGRAPH

1 NAME	ł
--------	---

HISTORIC

Todd-Montgomery Houses ("Beaten Biscuit Row")

AND/OR COMMON

Same



Ave.			
CITY, TOWN Danville	VICINITY OF	COUNTY Boyle	state Kentucky
		the second se	

	L	1	٠,
	E.		
	F V		
	~		
			16

PHOTO REFERENCE

PHOTO CREDIT MaryCronan

DATE OF PHOTO September 1975

NEGATIVE FILED AT Public Information, Frankfort, Ky.

IDENTIFICATION

DESCRIBE VIEW, DIRECTION, ETC. IF DISTRICT, GIVE BUILDING NAME & STREET

View of the rear ell of the Todd-Cheek House taken from the northwest.

PHOTO NO. 4 0/16



UNITED STATES DEPARTMENT OF THE INTERIOR NATIONAL PARK SERVICE

NATIONAL REGISTER OF HISTORIC PLACES PROPERTY PHOTOGRAPH FORM

FOR NPS USE ONLY	
RECEIVED NOV 2 8	1975
DATE ENTERED	IR 2 6 1976

SEE INSTRUCTIONS IN HOW TO COMPLETE NATIONAL REGISTER FORMS TYPE ALL ENTRIES ENCLOSE WITH PHOTOGRAPH

1 NAME HISTORIC Todd-Montgomery Houses ("Beaten Biscuit Row") AND/OR COMMON Same		
2 LOCATION CITY, TOWNVICINITY OF Danville	county Boyle	state Kentucky
PHOTO REFERENCE PHOTO CREDIT Mary Cronan NEGATIVE FILED AT Public Information, Frankfort, Ky.	DATE OF PHOTO	September 1975
IDENTIFICATION		PHOTO NO. 5 of 10

View taken from the southeast of the smokehouse located north of the Todd-Cheek house.



UNITED STATES DEPARTMENT OF THE INTERIOR NATIONAL PARK SERVICE

NATIONAL REGISTER OF HISTORIC PLACES PROPERTY PHOTOGRAPH FORM

FOR NP	S USE O	NLY			
RECEIV	ed NO	128	1975		
DATE EI	NTERED	MAR	26	1976	•

SEE INSTRUCTIONS IN HOW TO COMPLETE NATIONAL REGISTER FORMS TYPE ALL ENTRIES ENCLOSE WITH PHOTOGRAPH _____

1 NAME

HISTORIC

Todd-Montgomery Houses ("Beaten Biscuit Row")

AND/OR COMMON

Same



· may change				
CITY, TOWN	VICINITY OF	COUNTY	STATE	
Danville		Boyle	Kentucky	
				-



PHOTO REFERENCE

PHOTO CREDIT Mary Cronan

DATE OF PHOTO September 1975

NEGATIVE FILED AT Public Information

IDENTIFICATION

DESCRIBE VIEW, DIRECTION, ETC. IF DISTRICT, GIVE BUILDING NAME & STREET


View of the Proctor-Rowland House from the southeast.

PHOTO NO. 6 M/16



> UNITED STATES DEPARTMENT OF THE INTERIOR NATIONAL PARK SERVICE

NATIONAL REGISTER OF HISTORIC PLACES **PROPERTY PHOTOGRAPH FORM**



SEE INSTRUCTIONS IN HOW TO COMPLETE NATIONAL REGISTER FORMS TYPE ALL ENTRIES ENCLOSE WITH PHOTOGRAPH

NAME

HISTORIC Todd-Montgomery Houses ("Beaten Biscuit Row")

AND/OR COMMON

Same



2 LOCATION			
CITY, TOWN Danville	VICINITY OF	COUNTY Boyle	state Kentucky

PHOTO REFERENCE

Mary Cronan PHOTO CREDIT

September 1975 DATE OF PHOTO

Public Information, Frankfort, Ky. NEGATIVE FILED AT


IDENTIFICATION

PHOTO NO. 7 04 16 DESCRIBE VIEW. DIRECTION, ETC. IF DISTRICT, GIVE BUILDING NAME & STREET Detail of the porch and front entrance of the Proctor-Rowland house from the east.



> UNITED STATES DEPARTMENT OF THE INTERIOR NATIONAL PARK SERVICE

NATIONAL REGISTER OF HISTORIC PLACES PROPERTY PHOTOGRAPH FORM



SEE INSTRUCTIONS IN HOW TO COMPLETE NATIONAL REGISTER FORMS TYPE ALL ENTRIES -- ENCLOSE WITH PHOTOGRAPH

1	NAME
1	NAME

HISTORIC Todd-Montgomery Houses ("Beaten Biscuit Row")

AND/OR COMMON Same

2 LOCATION

city, town Danville	VICINITY OF	COUNTY Boyle	Kentucky	
2 PHOTO REFERENCE				

DATE OF PHOTO September 1975

NEGATIVE FILED AT Public Information, Frankfort, Ky.

IDENTIFICATION

PHOTO CREDIT Mary Cronan

DESCRIBE VIEW, DIRECTION, ETC. IF DISTRICT, GIVE BUILDING NAME & STREET Photo of the rear ell of the Proctor-Rowland House from the northwest. PHOTO NO.

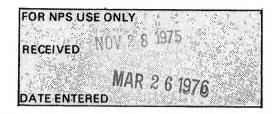
8 up 14

INT: 2983-75



> UNITED STATES DEPARTMENT OF THE INTERIOR NATIONAL PARK SERVICE

NATIONAL REGISTER OF HISTORIC PLACES PROPERTY PHOTOGRAPH FORM



SEE INSTRUCTIONS IN HOW TO COMPLETE NATIONAL REGISTER FORMS TYPE ALL ENTRIES -- ENCLOSE WITH PHOTOGRAPH

1 NAME

HISTORIC Todd-Montgomery Houses ("Beaten Biscuit Row")

AND/OR COMMON Same

2 LOCATION

CITY, TOWN Danville	COUNTY Boyle	state Kentucky	
3 PHOTO REFERENCE			
PHOTO CREDIT Mary Cronan	DATE OF PHOTO	September 1975	

NEGATIVE FILED AT Public Information, Frankfort, Ky.

IDENTIFICATION

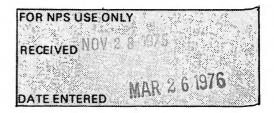
DESCRIBE VIEW, DIRECTION, ETC. IF DISTRICT, GIVE BUILDING NAME & STREET View of the Bowman-Anderson House taken from the southeast. PHOTO NO. 9 al 16

INT: 2983-75



> UNITED STATES DEPARTMENT OF THE INTERIOR NATIONAL PARK SERVICE

NATIONAL REGISTER OF HISTORIC PLACES PROPERTY PHOTOGRAPH FORM



SEE INSTRUCTIONS IN HOW TO COMPLETE NATIONAL REGISTER FORMS TYPE ALL ENTRIES -- ENCLOSE WITH PHOTOGRAPH

HISTORIC

Todd-Montgomery Houses ("Beaten Biscuit Row")

AND/OR COMMON Same

2 LOCATION

CITY, TOWN	VICINITY OF	COUNTY	STATE
Danville		Boyle	Kentucky

3 PHOTO REFERENCE

PHOTO CREDIT Mary Cronan

DATE OF PHOTO September 1975

NEGATIVE FILED AT Public Information, Frankfort, Ky.

IDENTIFICATION


Describe view, direction, etc. if district, give building NAME & STREET P Detail of the front entrance of the Bowman-Anderson house (east elevation).

PHOTO NO.



> UNITED STATES DEPARTMENT OF THE INTERIOR NATIONAL PARK SERVICE

NATIONAL REGISTER OF HISTORIC PLACES PROPERTY PHOTOGRAPH FORM



SEE INSTRUCTIONS IN HOW TO COMPLETE NATIONAL REGISTER FORMS TYPE ALL ENTRIES -- ENCLOSE WITH PHOTOGRAPH

1	NAME
4	A GI KAVALI

HISTORIC Todd-Montgomery Houses ("Beaten Biscuit Row")

AND/OR COMMON Same

Same				
2 LOCATION				
CITY, TOWN Danville	VICINITY OF	соилтү Boyle	state Kentucky	
3 PHOTO REFERENCE PHOTO CREDIT Mary Cronan		DATE OF PHOTO	September 1975	

NEGATIVE FILED AT Public Information, Frankfort, Ky.

IDENTIFICATION

DESCRIBE VIEW, DIRECTION, ETC. IF DISTRICT. GIVE BUILDING NAME & STREET PHOTO NO. 11 4/16 Photo taken from the northeast showing the relationship of the houses. The Bowman-Anderson house is in the foreground, the Proctor-Rowland house in the middle, and the Todd-Cheek house beyond.

INT: 2983-75



> UNITED STATES DEPARTMENT OF THE INTERIOR NATIONAL PARK SERVICE

NATIONAL REGISTER OF HISTORIC PLACES **PROPERTY PHOTOGRAPH FORM**

FOR NPS USE ONLY	
RECEIVED 01 2 8 1975	
	1076
DATE ENTERED MAR 26	1910

SEE INSTRUCTIONS IN HOW TO COMPLETE NATIONAL REGISTER FORMS TYPE ALL ENTRIES -- IENCLOSE WITH PHOTOGRAPH

NAME

HISTORIC

Todd-Montgomery Houses ("Beaten Biscuit Row")

AND/OR COMMON	
---------------	--

Same

LOCATION

CITY, TOWN Danville

VICINITY	OF
----------	----

COUNTY Boyle

DATE OF PHOTO

STATE Kentucky

13 ap16

September 1975

PHOTO REFERENCE

PHOTO CREDIT Mary Cronan

NEGATIVE FILED AT Public Information

Frankfort, Kentucky

IDENTIFICATION


DESCRIBE VIEW, DIRECTION, ETC. IF DISTRICT, GIVE BUILDING NAME & STREET PHOTO NO.

Detail of the portico and front entrance of the Montgomery-Rodes House taken from the east.



> UNITED STATES DEPARTMENT OF THE INTERIOR NATIONAL PARK SERVICE

NATIONAL REGISTER OF HISTORIC PLACES PROPERTY PHOTOGRAPH FORM



SEE INSTRUCTIONS IN HOW TO COMPLETE NATIONAL REGISTER FORMS TYPE ALL ENTRIES -- ENCLOSE WITH PHOTOGRAPH

Todd-Montgomery Houses	6 ("Deaten Discuit	NOW ¹)	
Same			
LOCATION			
CITY, TOWN Danville	VICINITY OF	соилтү Boyle	state Kentucky
PHOTO REFERENCE			
PHOTO CREDIT Enos Swain		DATE OF PHOTO	1970
NEGATIVE FILED AT Danville, Kentucky			

DESCRIBE VIEW, DIRECTION, ETC. IF DISTRICT. GIVE BUILDING NAME & STREET Photo taken from the east, showing the facade of the Montgomery - Rodes House.


PHOTO NO.

12 m



> UNITED STATES DEPARTMENT OF THE INTERIOR NATIONAL PARK SERVICE

NATIONAL REGISTER OF HISTORIC PLACES PROPERTY PHOTOGRAPH FORM



COUNTY Boyle

DATE OF PHOTO

SEE INSTRUCTIONS IN HOW TO COMPLETE NATIONAL REGISTER FORMS TYPE ALL ENTRIES -- IENCLOSE WITH PHOTOGRAPH

1 NAME

S

HISTORIC

Todd-Montgomery Houses ("Beaten Biscuit Row")

VICINITY OF

AND/OR COMMON

Same

CITY, TOWN Dan

Danvil	lle	

PHOTO REFEREN	CE
----------------------	----

PHOTO CREDIT			
° M	ary Cronan		
NEGATIVE FILED AT	Public Inform	mation	
	Frankfort,	Kentucky	

IDENTIFICATION

DESCRIBE VIEW, DIRECTION, ETC. IF DISTRICT, GIVE BUILDING NAME & STREET

РНОТО NO. 14

September 1975

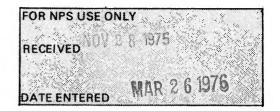
STATE Kentucky

Photo of the Montgomery-Rodes House taken from the north. The east main block of the house is on the left; the center wing with the original double gallery (now closed in) is pictured in the foreground. The back wing is on the right.



> UNITED STATES DEPARTMENT OF THE INTERIOR NATIONAL PARK SERVICE

NATIONAL REGISTER OF HISTORIC PLACES PROPERTY PHOTOGRAPH FORM



SEE INSTRUCTIONS IN HOW TO COMPLETE NATIONAL REGISTER FORMS TYPE ALL ENTRIES -- ENCLOSE WITH PHOTOGRAPH

PHOTO REFERENCE PHOTO CREDIT Mary Cronan		DATE OF PHOTO	September 1975
CITY, TOWN Danville		соимтү Boyle	STATE Kentucky
LOCATION			
AND/OR COMMON Same			
HISTORIC Todd-Montgomery Houses (''	Beaten Biscuit Row")		
NAME			

NEGATIVE FILED AT Public Information, Frankfort, Ky.

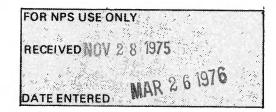
IDENTIFICATION

DESCRIBE VIEW, DIRECTION, ETC. IF DISTRICT, GIVE BUILDING NAME & STREET Rear wing of the Montgomery-Rodes house from the southwest. PHOTO NO. 15 0416



> UNITED STATES DEPARTMENT OF THE INTERIOR NATIONAL PARK SERVICE

NATIONAL REGISTER OF HISTORIC PLACES PROPERTY PHOTOGRAPH FORM



SEE INSTRUCTIONS IN HOW TO COMPLETE NATIONAL REGISTER FORMS TYPE ALL ENTRIES -- ENCLOSE WITH PHOTOGRAPH

NAME

Todd-Montgomery Houses ("Beaten Biscuit Row")

AND/OR COMMON

Same

2 LOCATION

	CITY, TOWN Danville	VICINITY OF	COUNTY Boyle	state Kentudky
3	PHOTO REFERENCE			1999
	PHOTO CREDIT Mary Cronan		DATE OF PHOTO	September 1975
	NEGATIVE FILED AT Public Info	rmation, Frankfort, Kei	ntucky	
4	IDENTIFICATION			
	DESCRIBE VIEW, DIRECTION, ETC. IF DISTRIC	T. GIVE BUILDING NAME & STREET		рното NO. 16 416
	Photo taken from	the northeast showing	the relationship	of the house The

Photo taken from the northeast showing the relationship of the houses. The Montgomery-Rodes House is in the foreground; the Bowman-Anderson, Procter-Rowland, and Todd-Cheek Houses are across Lexington