

Warner Park Historic District Warner Park, Nashville, Davidson County, +
Tennessee Tennessee Photo by: Deb Beazley Date: June, 1983 Neg: Warner Park Nature Center, Nashville Facing SSW View looking up alle' at front entrance 1 of 81



Warner Park Historic District Warner Park, Nashville, Davidson & Williamson Co.TN Photo by: Deb Beazley Date: June, 1983

Neg: Warner Park Nature Center, Nashville

facing SSW Closer view looking up alle' at front entrance

2 of 81



Warner Park Historic District Warner Park, Nashville, Davidson County, +
Tennessee
Williamson County Photo by: Deb Beazley Date: June, 1983 Neg: Warner Park Nature Center, Nashville Facing ESE View of front entrance alle' from lower side3 of 81



Warner Park Historic District Warner Park, Nashville, Davidson & Williamson Co.TN Photo by: Deb Beazley Date: June, 1983 Neg: Warner Park Nature Center, Nashville

Facing ESE Close—up of stonework at front entrance

4 of 81



Davidson & Williamson Co.TN Photo by: Deb Beazley

Warner Park Historic District

Warner Park, Nashville,

Date: June, 1983

Neg: Warner Park Nature Center, Nashville

Facing WNW
View of stonework at front
entrance frommiddle of alle'
looking to the side of the
bottom 5 of 81



Warner Park Historic District
Warner Park, Nashville,
Davidson & Williamson Co.TN
Photo by: Deb Beazley

Date: June, 1983

Neg: Warner Park Nature Center, Nashville

Facing SSW
Drain stonework at front
entrance
6 of 81



Warner Park, Nashville,
Davidson & Williamson Co.TN
Photo by: Deb Beazley

Warner Park Historic District

Date: June, 1983
Neg: Warner Park Nature
Center, Nashville

Facing SSW
Stonework at lower side of front entrance
7 of 81



Warner Park, Nashville
Davidsor & Williamson Co.TN
Photo by: Deb Beaszley

Date: June, 198

Warner Park Historic District

Neg: Warner Park Nature Center, Nashville

Facing ESE
Stone steps at front entrance
8 of 81



Warner Park, Nashville,
Davidson & Williamson Co.TN
Photo by: Deb Beazley

Date: June, 1983
Neg: Warner Park Nature

Warner Park Historic District

Center, Nashville

Facing SW Circular pattern in stonework at front entrance 9 of 18



Warner Park, Nashville,
Davidson & Williamson Co.TN
Photo by: Deb Beazley

Warner Park Historic District

Date: July, 1983
Neg: Warner Park Nature
Center, Nashville

Facing WNW
Looking down steps at lower
section of front entrance
on the side

10 of 81



Warner Park Historic District Warner Park, Nashville, Davidson County, +
Tennessee

Williamson County Tennessee Photo by: Deb Beazley Date: July, 1982 Neg: Warner Park Nature Center, Nashville Facing NE Looking down alle' at front entrance from the top 11 of 81



Warner Park, Nashville,
Davidsor & Williamson Co.TN
Photo by: Deb Beazley

Warner Park Historic District

Neg: Warner Park Nature Center, Nashville

Date: July, 1983

Facing W
Sandstone front entrance gates with alle' in background
12 of 81



Warner Park, Nashville,
Davidsor & Williamson Co.TN
Photo by: Deb Beazley

Warner Park Historic District

Neg: Warner Park Nature Center. Nashville

Date: July, 1983

Facing SSW
Sandstone entrance gates
13 of 81



Warner Park Historic District Warner Park, Nashville, Davidson County. + Williamson County Tennessee Photo by: Deb Beazlev Date: July, 1983 Neg: Warner Park Nature Center, Nashville Facing SSW Sandstone entrance gates 14 of 81



Warner Park Historic District Warner Park, Nashville, Davidson County, +
Tennessee

Williamson County Photo by: Deb Beazley Date: July, 1983 Neg: Warner Park Nature Center, Nashville Facing SSW Looking down Belle Meade Blvd. toward sandstone front entrance of park



Warner Park Historic District Warner Park, Nashville, Davidson County, +
Tennessee

Williamson County Photo by: Deb Beazley Date: July, 1983 Neg: Warner Park Nature Center, Nashville Facing SSW Standstone entrance gates and start of alle' 16 of 81



Warner Park, Nashville,
Davidsor & Williamson Co.TN
Photo by: Deb Beazley

Warner Park Historic District

Neg: Warner Park Nature Center, Nashville

Date: June, 1983

Facing S W.P.A. stone entrance at Deep Well Picnic Area 17 of 81



Warner Park, Nashville, Davidson & Williamson Co.TN Photo by: Deb Beazley

Warner Park Historic District

June, 1983 Warner Park Nature Neg: Center, Nashville

Date:

Facing S Closer view of WPA, stone entrance to Deep Well 18 of 81



Warner Park, Nashville, Davidsor & Williamson Co.TN Photo by: Deb Beazley

Warner Park Historic District

June, 1983 Warner Park Nature Neg: Center, Nashville

Date:

19 of 18

Facing NNW Mortared limestone entrance gate and wall to park maintenance area--predates park.



Warner Park, Nashville,
Davidson & Williamson Co.TN
Photo by: Deb Beazley

Warner Park Nature

Date: June 1983

predates park

Meg:

Warner Park Historic District

Center, Nashville

Facing E

View of other side of drive

of mortared limestone wall to park maintenance area—

20 of 81


Warner Park Historic District Warner Park, Nashville, Davidson County, +
Tennessee williamson County Photo by: Deb Beazley Date: July, 1983 Neg: Warner Park Nature Center, Nashville Facing WSW Woolwine entrance to park 21 of 81



Warner Park, Nashville, Davidson & Williamson Co.TN Photo by: Deb Beazley Date: July, 1983 Neg: Warner Park Nature Center, Nashville

Warner Park Historic District

Facing W
Close-up of Woolwine entrance
west side of road
22 of 81



Warner Park Historic District Warner Park, Nashville Davidson & Williamson Co.TN Photo by: Deb Baszley June, 1983 Date: Warner Park Nature Neg: Center, Nashville Facing E Close-up of chain at Woolwine entrance 23 of 81



Warner Park Historic District Warner Park, Nashville, Davidson County, +
Tennessee

Williamson County Photo by: Deb Beazley Date: June, 1983 Neg: Warner Park Nature Center, Nashville FAcing W Close-up of chains and posts at Woolwine entrance 24 of 81



Warner Park, Nashville, Davidsor & Williamson Co. TN Photo by: Deb Beazley Date: June, 1983 Neg: Warner Park Nature Center, Nashville facing SW W.P.A. mortared limestone entrance off Chickering Rd.

25 of 81

Warner Park Historic District



Warner Park Historic District Warner Park, Nashville, Davidso & Williamson Co.TN Photo by: Deb Beazley Date: June, 1983 Neg: Warner Park Nature Center, Nashville facing WSW W.P.A. mortared limestone entrance off Chickering Rd.

26 of 81



Harner Park Historic District Warner Park, Nashville. Davidso & Williamson Co.TN Photo by: Deb Beazley Date: June, 1983 Neg: Warner Park Nature Center, Nashville facing NW WPA mortared limestone gates on Old Hickory Blvd. with

wall, posts, & pillars



Warner Park Historic District Jarner Park, Nashville. Davidson & Williamson Co TN Photo by: Deb Beazley Date: June, 1983 Warner Park Nature Veg: Center, Nashville

facing N view of steeplechase course with spectator hill 28 of 81



Warner Park Historic District
Warner Park. Nashville,
Davidson & Williamson Co TN
Photo by: Deb Beazley

Date: June 1983
Neg: Warner Park Nature

Neg: Warner Park Nature Center, Nashville

facing SE steeplechase stables at maintenance complex 29 of 81



Warner Park Historic District Warner Park, Nashville, Davidson County, + Tennessee Photo by: Deb Beazlev Date: June, 1983 Neg: Warner Park Nature Center, Nashville Facing SW WPA stone bridge 30 of 81



Warner Park Historic District Warner Park, Nashville, Davidson County, +
Tennessee Williamson County Photo by: Deb Beazley Date: June, 1983 Neg: Warner Park Nature Center, Nashville Facing ENE WPA stone walls beside main road 31 of 81



Warner Park Historic District Warner Park, Nashville, Davidson County, + Photo by: Deb Beazley Date: June, 1983 Neg: Warner Park Nature Center, Nashville Close-up WPA stone wall 32 of 81



Warner Park. Nashville.
Davidson & Williamson Co.TN
Photo by: Deb Beazley

June, 1983

Date:

Neg:

all)

Warner Park Historic District

Center, Nashville

facing NW
WPA stone pillars lining Old

Hickory Blvd. (65 pillars in

33 of 81

Warner Park Nature



Warner Park Historic District Warner Park, Nashville, Davidson County, +
Tennessee Williamson County Photo by: Deb Beazlev Date: June, 1983 Neg: Warner Park Nature Center, Nashville Facing WSW Main drive of park lined with WPA rock wall



Warner Park, Nashville,
Davidson & Williamson Co. N
Photo by: Deb Beazley

Warner Park Historic District

Neg: Warner Park Naturé Center, Nashville

Date: June, 1983

facing S Scenic overlook above Beech Grove picnic area 35 of 81




Warner Park, Nashville,
Davidson | & Williamson Co.TN
Photo by: Deb Beazley

Warner Park Historic District

Neg: Warner Park Nature Center, Nashville

Date: June, 1983

facing NE
View of Lea's Summit of downtown Nashville
36 of 81



Warner Park Historic District Warner Park, Nashville, Davidson County, & Tennessee Photo by: Deb Beazley Date: June, 1983 Neg: Warner Park Nature Center, Nashville Facing NE Horse trail in park 37 of 81



```
Warner Park Historic District
Warner Park, Nashville,
Davidson & Williamson Co.TN
Photo by: Deb Beazley
        June 1983
Date:
yeg:
        Warner Park Nature
```

Center, Nashville



facing SSW WPA hiking trail 38 of 81



Warner Park Historic District Warner Park, Nashville, Davidson & Williamson Co.TN Photo by: Deb Beazley June, 1983 Date:

Warner Park Nature Neg: Center, Nashville

Woods scene in park

39 of 81

facing WSW



Warner Park Historic District Warner Park, Nashville, Davidson County, +
Tennessee Williamson County Photo by: Deb Beazley Date: June, 1983 Neg: Warner Park Nature Center, Nashville Facing NNW Mowed field in park 40 of 81



Warner Park Hist ric District Warner Park, Nashville Davidson & Williamson Co.TN Photo by: Deb Beaszlev June, 1983 Date: Warner Park Nature Neg: Center, Nashville

facing N

41 of 81

Field of wildflowers



Davidson | & Williamson Co.TN
Photo by: Deb Beazley

Warner Park Historic District

Warner Park, Nashville,

Date: June, 1983

Neg: Warner Park Nature Center, Nashville

facing WSW Little Harpeth River on boundary of park 42 of 81



Warner Park Historic District Warner Park, Nashville, Davidson County, +
Tennessee Williamson County Photo by: Deb Beazley Date: June, 1983 Neg: Warner Park Nature Center, Nashville Facing SW Dripping springs — interior of park 43 of 81



Warner Park, Nashville,
Davidson & Williamson Co.TN
Photo by: Deb Beazley

Date: June, 1983
Neg: Warner Park Nature

Center, Nashville

Warner Park Historic District

facinf SSE Clubhouse on Percy Warner Gol

Course: WPA 44 of 81



Warner Park, Nashville
Davidson & Williamson Co.TN
Photo by: Deb Beaszley

Warner Park Historic District

Neg: Warner Park Nature Center, Nashville

June, 1983

Date:

facing SE
Maintenance building on Percy
Warner Golf Course
45 of 81



Warner Park Historic District
Warner Park, Nashville,
Davidson & Williamson Co.TN
Photo by: Deb Beazley

Date: June, 1983
Neg: Warner Park Nature

facing E View of Percy Warner Golf

Course 46 of 81

Center, Nashville



Warner Park Historic District
Warner Park, Nactiville,
Davidson & Williamson Co.TN
Photo by: Deb Beazley

Date: June, 1983
Neg: Warner Park Nature

Center, Nashville

facing W Clubhouse on Harpeth Hills Golf Course 47 of 81



Warner Park Historic District Warner Park, Nashville, Davidson & Williamson Co.TN Photo by: Deb Beazley Date: June, 1983 Neg: Warner Park Nature Center, Nashville

facing NW
Residence at Harpeth Hills
Colf Course

48 of 81



Varner Park Historic District Varner Park, Nashville, Davidson & Williamson Co.TN Photo by: Deb Beazley

Neg: Warner Park Nature Center, Nashville

Date: June, 1983

facing S Maintenance barn at Harpeth Hills Golf Course 49 of 81



Warner Park, Nashville,
Davidson & Williamson Co.TN
Photo by: Deb Beazley
Date: June, 1983

Warner Park Historic District

Center, Nashville

Warner Park Nature

Veg:

facing NNW View of Harpeth Hills Golf Course 50 of 81



Warner Park, Nashville,
Davidson | & Williamson Co.TN
Photo by: Deb Beazley
Date: June 1983

Namer Park Historic District

Neg: Warner Park Nature Center, Nashville

facing SSW view of nursery 51 of 81



Warner Park Historic District Warner Park, Nashville,
Davidson & Williamson Co.TM Photo by: Deb Beazley Date: June, 1983 Neg: Warner Park Nature Center, Nashville

facing N WPA girl scout cabin in park 52 of 81



Warner Park, Nashville,
Davidson | & Williamson Co.TN
Photo by: Deb Beazley

Warner Park Historic District

Neg: Warner Park Nature Center, Nashville

Date: June, 1983

Chimmey left from WPA scoucabin near Deep Well picnic area
53 of 81



Warner Park, Nashville,
Davidson & Williamson Co.TN
Photo by: Deb Beazley

Date: June 1983
Neg: Warner Park Nature

Center, Nashville

Warner Park Historic District

facing SSE

Public restroom

54 of 81



Warner Park Historic District
Warner Park, Nashville,
Davidson & Williamson Co.TN
Photo by: Deb Beazley

Date: June, 1983
Neg: Warner Park Nature

Center, Nashville

55 of 81

facing NNW
Baseball field by Old Hickory
Blvd.



Warner Park Historic District Warner Park, Nashville, Davidson & Williamson Co.TN Photo by: Deb Beazley June, 1983 Date: Warner Park Nature Neg: Center, Nashville

facing NNW Model airplane field

56 of 81



Warner Park Historic District Warner Park, Nashville, Davidson & Williamson Co.TN Photo by: Deb Beazley June, 1983 Date: Warner Park Nature Neg: Center, Nashville facing ENE 57 of 81 View of Nature Center Complex

showing museum to left (old Glaspie place) and office to right (old Paschall farmhouse



Warner Park, Nashville
Davidson & Williamson Co.TN
Photo by: Deb Beaszley

Warner Park Historic District

Center, Nashville

Warner Park Nature

June, 1983

Date:

Neg:

facing NNW C.E.Farrell Museum of Natural History (old Glaspie residence 58 of 81



Warner Park, Nashville,
Davidson | & Williamson Co.TN
Photo by: Deb Beazley

Date: June, 1983
Neg: Warner Park Nature

Warner Park Historic District

facing E View of office (old Paschall

farmhouse) 59 of 81

Center, Nashville



Warner Park, Nashville,
Davidson & Williamson Co.TN
Photo by: Deb Beazley

Date: June, 1983

Warner Park Historic District

Neg: Warner Park Nature Center, Nashville

facing NE View of park maintenance com plex on Old Hickory Blvd. 60 of 81



Warner Park Historic District Warner Park, Nashville, Davidson | & Williamson Co.TN Photo by: Deb Beazley Date: June, 1983 Neg: Warner Park Nature Center, Nashville facing N Old Vaughn's residence (now park maintenance supervisor's house) 61 of 81



Warner Park, Nashville,
Davidson & Williamson Co.TN
Photo by: Deb Beazley

Date: June, 1983

Warner Park Historic District

Neg: Warner Park Nature Center, Nashville

facing WNW WPA residence on Vaughn's Rd



Varner Park Historic District Warner Park, Nashville, Davidson & Williamson Co.TN Photo by: Deb Beazley Date: July, 1983 Neg: Warner Park Nature Center, Nashville facing NE Ream's farmhosue

63 of 81



Varner Park, Nashville.
Davidson & Williamson Co.TN
Photo by: Deb Beazley

Warner Park Historic District

Weg: Warner Park Nature Center, Nashville

June, 1983

Date:

facing NNW
Greenskeeper house on Harpetl
Hills Golf Course (old Sawyer
residence)
64 of 81



Warner Park, Nashville,
Davidson & Williamson Co,TN
Photo by: Deb Beazley

Varner Park Historic District

Neg: Warner Park Nature Center, Nashville

Date: July, 1983

facing E Fishing lake on Highway 100 65 of 81



Warner Park Historic District Warner Park, Nashville, Davidson & Williamson Co.TN Photo by: Deb Beazley June, 1983 Date: Warner Park Nature Neg: Center, Nashville facing W View of polo field next to Nature Center Complex 66 of 81



Warner Park Historic District Warner Park, Nashville, Davidson County, +
Tennessee Williamson County Photo by: Deb Beazley Date: June, 1983 Neg: Warner Park Nature Center, Nashville Facing SW WPA picnic shelter at Indian Springs 67 of 81



Warner Park Historic District Warner Park, Nashville. Davidson & Williamson Co.TN Photo by: Deb Beazley Date: June, 1983 Neg: Warner Park Nature Center, Nashville facing S WPA picnic shelter at Indian Springs (style #1) 68 of 81



Warner Park Historic District Warner Park, Nashville, Davidson & Williamson Co.TN Photo by: Deb Beazley June, 1983

Warner Park Nature Neg: Center, Nashville

Date:

69 of 81

facing SE WPA round picnic shelter by river (style #2)



Warner Park Historic District Warner Park, Nashville, Davidson County, +
Tennessee Williamson County Tennessee Photo by: Deb Beazley Date: June, 1983 Neg: Warner Park Nature Center, Nashville Facing E. WPA split-lot picnic shelter (style #3) 70 of 81



Warner Park, Nashville, Davidson & Williamson Co.TN Photo by: Deb Beazley June 1983 Date: Warner Park Nature Neg: Center, Nashville

Warner Park Historic District

```
facing E
WPA open picnic shelter
(style #4)
71 of 81
```



Warner Park Historic District
Warner Park, Nashville,
Davidson & Williamson Co.TN
Photo by: Deb Reazley
Date: June, 1983

Neg: Warner Park Nature Center, Nashville

facing ENE
New opne-sided picnic shelte



Warner Park Historic District Warner Park, Nashville, Davidson & Williamson Co.TN Photo by: Deb Beazley June, 1983 Date: Warner Park Nature Neg: Center, Nashville facing NW One of the family cemeteries in park (Noerthern family)



Warner Park, Nashville
Davidson & Williamson Co.TN
Photo by: Deb Beaszley

Warner Park Historic District

Neg: Warner Park Nature Center, Nashville

June, 1983

Date:

facing W
Remaining rock wall of slave
cemetery
74 of 81



Warner Park Historic District Warner Park, Nashville, Davidson County, +
Tennessee Williamson County Photo by: Deb Beazley Date: June, 1983 Neg: Warner Park Nature Center, Nashville Facing NW View of the Natchez Trace 75 of 81



Davidson & Williamson Co.TN Photo by: Deb Beazley

Date: June, 1983

Warner Park Historic District

Warner Park, Nashville,

Neg: Warner Park Nature Center, Nashville

facing NE
Veiw of rock quarry in park
76 of 81



Warner Park Historic District Warner Park, Nashville, Davidson & Williamson Co.TN' Photo by: Deb Beazley Date: June, 1983 Neg: Warner P. k Nature Center, shville racing W Devon Farm

77 of 81



Warner Park Historic District Warner Park, Nashville Davidson & Williamson Co.TN Photo by: Deb Beaszley Date: June, 1983 Warner Park Nature Neg: Center, Nashville facing W Cheekwood Mansion

78 of 81



Warner Park, Nashville,
Davidson & Williamson Co. TN
Photo by: Deb Beazley

Warner Park Historic District

Neg: Warner Park Nature Center, Nashville

Date: June, 1983

facing SE
Examples of homes in Belle
Meade area bordering park
79 of 81



Davidson & Williamson Co. TN
Photo by: Deb Reazley


Date: June, 1983

Neg: Warner Park Nature
Center, Nashville

Warner Park Historic District

Warner Park, Nashville,

facing SE
Examples of homes in new subdivision Devonshire—bordering park
80 of 81



Warner Park Historic District Warner Park, Nashville, Davidson & Williamson Co.TN Photo by: Deb Beazley Date: June, 1983 Neg: Warner Park Nature Center, Nashville

facing SSW
New subdivison under construction bordering park
81 of 81

