

Overview of northeast corner of district, looking southeast from City-County Building; E. 4th St. in foreground; Greenup St. (and Licking Riverside Residential District) upper left.

X-3

Downtown Commercial District Covington, Kenton Co., Kentucky Charles F. Fink City of Covington February 1983

Photo 1



Overview of northwest corner of district, looking southwest from City-County Building; Masonic Building at southwest corner of 4th and Scott at lower left; Odd Fellows' Building on northeast corner of 5th and Madison in center; with Mother of God Church in distance.

Downtown Commercial District Covington, Kenton Co., Kentucky Charles F. Fink City of Covington February 1983



West side of Greenup St. looking SW from near E. 4th; Fire Station No. 2, 419-21 Greenup at right; First United Methodist Church (in Licking Riverside Residential District) in distance.

Downtown Commercial District Covington, Kenton Co., Kentucky Charles F. Fink City of Covington February 1983



Photo 4 XI-7

437-39 Greenup Street NW corner of E. 5th St., H. K. Lindsay House; 431-33 Greenup at right.

Downtown Commercial District Covington, Kenton Co., Kentucky Charles F. Fink City of Covington February 1983



Photo 5 VII-7A

West side of Madison Avenue looking NW from near 5th St.; 4th St. in distance at right; Kentucky Post Building (421-23), now intrusion, at left.



West side of Madison Avenue looking NW from alley (W. Clinton Court) between W. 5th (in distance) and W. 6th Streets; 517-19 Madison at left on NW corner of alley.



Photo 7 VII-19A

West side of Madison Avenue looking NW from 6th St.; First National Bank Building (535-39) at left on NW corner.



Photo 8 VI-25

East side of Madison Avenue looking NE from center of 500 block; Old Odd Fellows' Building on NE corner of Madison and 5th (432-40 Madison) at left; 514 Madison at right.



East side of Madison Avenue looking SE from E. 5th St.; Pieck Building (501-503) at left; Marx Furniture Co. Building (516-22) in center.



Covington Trust Building, 540-42 Madison Avenue, looking NE from Madison and E. 6th St.; intrusive setback Life Federal Building (534) at left.



Photo 11 V-24A

West side of Madison Avenue looking SW from E. 6th St. (right); Walker Building (601-603) at right; Industrial Club Building at SW corner of Pike and Madison in distance.



Looking SW along W. 6th St. past Madison Avenue; Walker Building (601-603 Madison) at left; Mother of God Church (not in district) in distance.



Photo 13 VII-19A

605 Madison Avenue (right); 607 (center); 609-611 (left).



Photo 14\_ VII-23A

Old German National Bank Building, 609-611 Madison.



West side of 600 block of Madison Avenue looking NW from Pike St.; Motch Jewelry Store, 613-15 Madison, at left, with street-clock, at right.



West side of Madison Avenue looking NW from 7th St.; Industrial Club Building, 619-21 Madison, in center, with entrance to upper floors labelled Mutual Fire Insurance Co. at left end; intersection of Pike and Madison at right.



View NE toward Eilerman Building, 610-12 Madison Avenue; Pike St. at right; E. 6th St. at left, showing one-story Peoples' Liberty Bank Building, 600-608 Madison.



Photo 18 VI-17

East side of Madison Avenue looking SE from Pike St.; Citizens' National Bank Building (614-16; now intrusion) at left; Y.M.C.A. Building, 618-28 Madison, in center; Coppin Building is high-rise building on NE corner of Madison and 7th in distance.



700 block of Madison Avenue looking SW from 7th St.



West side of Madison Avenue looking NW from 8th St. (700 block); former Montgomery Ward Building, 721-31 Madison, at left.



Linneman & Moore Undertaking and Livery Stable Building, 717-19 Madison.



East side of Madison Avenue (700 block) looking NE from near 9th St.; Coppin Building on NE corner of 7th and Madison at far left; former Madison Theatre, 730-32, at right. Note several now-intrusive small facades flanking theater.



West side of Madison Avenue looking SW from W. 8th St. (800 block); intrusive restaurant at right; note Italianate residence at rear of later facade of 805 Madison (behind Frisch's).



831-35 Madison, looking NW from 9th St. (at left).



East side of 800 block of Madison Avenue, looking SE from 8th St.; Berman Apartments (800-804) at left.



East side of 800 block of Madison Avenue looking NE from 9th St.; 830-32 at right; 824 and 826-28 with oriels in center.



West side of (short) 900 block of Madison Avenue looking NW from 10th St.; 909-13 at right; 915-17 in foreground, showing residence behind intrusive storefront.



East side of Madison Avenue from south of 10th St. (at right); 1004 at far right; on SE corner of 10th St.; Eichler (now Anneken) Pharmacy Building, 916-918 Madison, on NE corner of 10th St. (with balconies). Note Coppin Building in far distance.



Photo 29 X-3

Southwest corner of Madison Avenue and W. 10th St., looking SW; 1001 Madison (intrusion) in foreground; Radel Funeral Home, 1007 Madison, in center.

Downtown Commercial District Covington, Kenton Co., Kentucky Charles F. Fink City of Covington February 1983



West side of Madison Avenue looking NW from south of Robbins St.; Lena Grant House (now Allison and Rose Funeral Home), 1021 Madison, on SW corner of Madison and Robbins, at left; 1017-19 Madison, on NW corner of Robbins, in center.



West side of Madison Avenue looking SW from Robbins St. (right); 1021 Madison at right; 1037 Madison at left, marking end of district; parking lot between is site of former Madison Avenue Presbyterian Church; part of Wadsworth Electric Co. plant (not in district) at far left.



East side of Madison Avenue looking SE from 10th St.; 1002 Madison at left; one-story grocery store in distance is on SE corner of Madison and Robbins, outside the district; Cathedral Basilica of the Assumption is at far right.




Madison Avenue Baptist Church, 1018 Madison Avenue, looking NE along Robbins St.



South side of Park Place between Court Avenue (left) and Scott Boulevard (right); "Our Nectar" Lager Beer Bottling Works Building, 113 Park Place, at left.

Downtown Commercial District Covington, Kenton Co., Kentucky Charles F. Fink City of Covington February 1983



Dibowski Building, 6 Pike St. (4 Pike right, 8 left).

Downtown Commercial District Covington, Kenton Co., Kentucky Charles F. Fink City of Covington February 1983



Northeast corner of Pike St. (at right) and Washington St. (left), looking NE; Grubbs Building, 40-46 Pike, in center; 618-20 Washington behind tree; 614-16 Washington farther left (with sign).



South side of Pike St. looking SW from Madison toward Washington; Industrial Club Building (619-29 Madison) at left. Note treatment of Old Town Plaza.



The "New Shinkle Row", 11-17 Pike St., looking SE.



South side of Pike St. looking SE from Washington St. (at right) toward Madison Avenue (in distance); 37-41 Pike, the Hamilton Building, is three-story building at right. Note Old Town Plaza treatment.



Photo 40 VIII-4A

100 block of Pike St., looking W from Washington St.; Central House Hotel Building, 102-106 Pike, at right.



North side of 100 block of Pike St. looking NW from intersection of Pike, W. 7th, and Washington Streets; part of Central House Hotel at far right; 108-110 adjacent; 116-118 Pike is burnt structure at left.



North side of 100 block of Pike St., looking NW; 116-18 far right; Gus W. Menninger Building, 120-12 Pike, right.



100 block of Pike St., looking E along N side toward Washington and, in distance, Madison Avenue; Germania Hall, 138-42 Pike, at left.



Northeast corner of Pike (right) and Russell St.; Germania Hall, 138-42 Pike, at right; building in distance is in Mutter Gottes Historic District; part of Elliston House Hotel, 637-39 Russell, at far left.



Photo 45 V-35A

South side of 100 block of Pike St., looking SW from alley W of Washington St.; office section of New England Distilling Co., 115 Pike, at left.



New England Distilling Co. complex (behind 115 Pike St.), looking NW along alley W of Washington toward Pike St.



South side of 100 block of Pike St. looking Set from Russell St.; Wieck Livery Stables Building, 139 Pike, at right; three-story Hartke & Sons Carriage Factory Building, 125 Pike, in center.



Photo 48 X-35A

Former C. & O. Railroad Passenger Depot, Russell St. between Pike (left) and Harvey (right) Streets, looking NW.



Photo 49 XII-2A

West side of Russell St., looking SW from near Athey St.; C. & O. Railroad Depot glimpsed at left in distance; 631 Russell in foreground; Elliston House Hotel, 635-37 Russell, left center.



Photo 50 XI-16A

Scott Boulevard looking SE from Park Place; Greer/Bradford Block (326-36 Scott) at left; Boone Block beyond E. 4th St.



Photo 51 IX-8

West side of 400 Block of Scott Blvd. looking SW from E. 4th St.; Old Masonic Building (401-403) at right.



Old Masonic Building (401-403 Scott Blvd.) looking SW; E. 4th St. at right.



Former <u>Kentucky Times Star</u> Building, 421 Scott Blvd., looking NW along alley between 4th and 5th Streets.




View SW across intrusive auto facility on NW corner of Scott Blvd and E. 5th St.; 33-35 E. 5th in left center; rear of Marx Furniture Store (516-22 Madison) in center distance.



East side of 400 block of Scott Blvd. looking SE toward E. 5th St.; E. 4th St. and Boone Block (406-422 Scott) at left.

Downtown Commercial District Covington, Kenton Co., Kentucky Charles F. Fink City of Covington February 1983



Caldwell Fruit Storage Building, 424-26 Scott Blvd., looking east.

XI-12

Downtown Commercial District Covington, Kenton Co., Kentucky Charles F. Fink City of Covington February 1983

Photo 56



Photo 57 XI-10

Northeast corner of Scott Blvd and E. 5th St., looking SE; 434 Scott (intrusion) at left; 438-40 Scott at right.

Downtown Commercial District Covington, Kenton Co., Kentucky Charles F. Fink City of Covington February 1983



Glasgow Flats Building, 503-509 Scott, looking SW at Scott and E. 5th Streets (new wing of Public School No. 1, not in district, at left).



100 block of E. 4th St. looking SW from Greenup St.; Vincent Shinkle House, 119-21 E. 4th, left; former First Presbyterian/Fourth St. Christian Church, 117 E. 4th, in center; former South Exchange, Citizens' Telephone Co., 113, right of former church. The parking lot in the left and foreground are not in the district, but the three-story brick building at the far left rear is the former tobacco warehouse behind 117 E. 4th St.



North side of E. 5th St. looking NE from Madison; Odd Fellows' Building at left, with entrance to upper halls labelled "Income Tax"; old Post Office Building on NE corner of Scott Blvd. in distance; at E end of 5th St. is the Jonathan D. Hearne House on Garrard St., within the Licking Riverside Residential District.



North side of E. 5th St. looking NW from alley right toward Madison AVenue (at left); 20-22 is at right.



South of E. 5th St. from near Greenup looking SW toward Madison (at far right); 21 E. 5th St is in foreground, but 19 behind it has been demolished since photograph was taken; beyond second parking lot is "The Whitney", 11 E. 5th St.



View north on Tobacco Alley from E. 5th St. toward former tobacco factory behind 117 E. 4th St.; one unit of 116-22 E. 5th is at left.



W. 6th St. looking NW from Madison; part of First National Bank Building at 535-39 Madison at right; building with circular window is 26 W. 6th; Fire Station No. 1 is in distance; part of Mutter Gottes Residential District beyond.



View N along Washington Avenue past Grubbs Building on NE corner of Pike St. at right, to W. 6th St., showing Hugenberg & Anderson Funeral Home, 40-44 W. 6th (with half-timbered dormers); Fire Station No. 1; parking lot at left is not in district; house beyond at left is in Mutter Gottes District.



Photo 66 VI-1A

Former Fire Station No. 1, 102 W. 6th St.



Photo 67 X-12A

Board of Education Administration Building, 23-25 E. 7th St., looking S.

Downtown Commercial District Covington, Kenton Co., Kentucky Charles F. Fink City of Covington February 1983



North side of W. 7th St. looking NW from Madison Avenue toward the 100 block of Pike St.; 18 W. 6th is first three-story building at right (others to left run through from Pike St.); site of former 7th St. Market is in foreground.



North side of W. 7th St. looking NE from Washington St.; 41-45 Pike is at left; other buildings run through from Pike St. (glimpsed at left); Coppin Building in background is on NE corner of Madison and E. 7th.



Photo 70 I-25
View N. across parking lots (not in district) from E. 9th to E. 8th St.;
Salvation Army Building, 14 E. 8th St., is in center distance; side of Coppin Building beyond.



View NW along W. 8th St. from Madison Avenue toward elevated tracks of Seaboard Systems Railway in left distance; 721-31 Madison is at right; parking lots and intermediary structures are not in district; but tall brick buildings in background are part of New England Distilling Co. complex behind 115 Pike St., included in district.



9th St. Methodist (originally Second Presbyterian) Church, 14 E. 9th., and rectory, 16 E. 9th., right, looking NW toward Madison Avenue; 831-35 Madison in distance.




W. 9th St. looking NW from Madison Avenue; 831-35 Madison at right; area on N side of 9th beyond not included in district; area on S side, including 13-17 W. 9th and intrusive auto service area on SW corner, are included in district.



North side of W. 10th St., looking NW from Madison Avenue toward railway tracks beyond Washington St., left; 10-12 W. 10th at right.



View N along Washington St. through area not included in district, to Pike St. in distance, with towers of Mother of God Church beyond; elevated railway tracks at left; part of New England Distilling Co. compellx beyond to left.



## Photo 76

View NE from Seaboard Systems elevated railway tracks toward rear of former New England Distilling Co./ Consumers' Ice Co. industrial complex.

Downtown Commercial District Covington, Kenton Co., Kentucky Charles F. Fink City of Covington February 1983