


Form No. 10-301a (Rev. 10-74)

UNITED STATES DEPARTMENT OF THE INTERIOR NATIONAL PARK SERVICE

NATIONAL REGISTER OF HISTORIC PLACES PROPERTY PHOTOGRAPH FORM



SEE INSTRUCTIONS IN HOW TO COMPLETE NATIONAL REGISTER FORMS TYPE ALL ENTRIES ENCLOSE WITH PHOTOGRAPH

1 NAME

HISTORIC Waterbury Brass Mill Archaeological Site

AND/OR COMMON

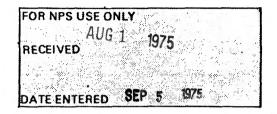
ITY, TOWN	Waterbury	VICINITY OF	COUNTY New Haven	STATE Connecticut
рното	REFERENCE			
	S.J. Raiche		DATE OF PHOTO	Feb. 20, 1975
NEGATIVE FILED		mmission, 59 S. Pro	spect St., Hartfor	d, Conn.
IDENTI	FICATION			
DESCRIBE VIEW	, DIRECTION, ETC. IF DISTRIC	T, GIVE BUILDING NAME & STRE	ET	РНОТО НО. 1
		wed through protect		



Form No. 10-301a (Rev. 10-74)

> UNITED STATES DEPARTMENT OF THE INTERIOR NATIONAL PARK SERVICE

NATIONAL REGISTER OF HISTORIC PLACES PROPERTY PHOTOGRAPH FORM

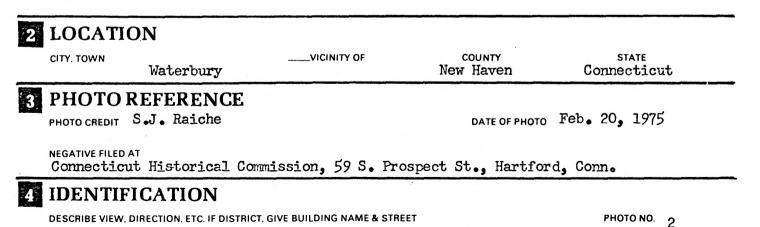


SEE INSTRUCTIONS IN HOW TO COMPLETE NATIONAL REGISTER FORMS TYPE ALL ENTRIES ENCLOSE WITH PHOTOGRAPH

1 NAME

HISTORIC Waterbury Brass Mill Archaeological Site

AND/OR COMMON




stone mill race for rolling mill, city erected protective fence about 1925, after demolition of the rolling mill building, view east.



Form No. 10-301a (Rev. 10-74)

UNITED STATES DEPARTMENT OF THE INTERIOR NATIONAL PARK SERVICE

NATIONAL REGISTER OF HISTORIC PLACES PROPERTY PHOTOGRAPH FORM

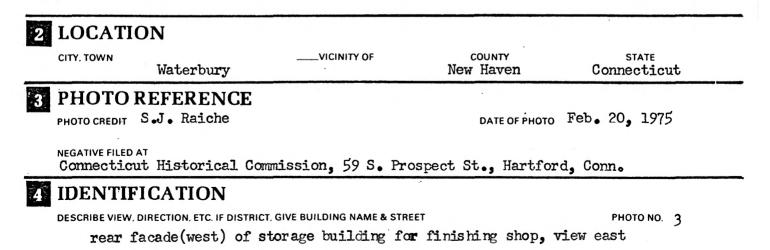


SEE INSTRUCTIONS IN HOW TO COMPLETE NATIONAL REGISTER FORMS TYPE ALL ENTRIES ENCLOSE WITH PHOTOGRAPH _____

1 NAME

HISTORIC Waterbury Brass Mill Archaeological Site

AND/OR COMMON

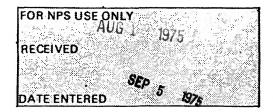




Form No. 10-301a (Rev. 10-74)

UNITED STATES DEPARTMENT OF THE INTERIOR NATIONAL PARK SERVICE

NATIONAL REGISTER OF HISTORIC PLACES PROPERTY PHOTOGRAPH FORM




SEE INSTRUCTIONS IN HOW TO COMPLETE NATIONAL REGISTER FORMS TYPE ALL ENTRIES ENCLOSE WITH PHOTOGRAPH

1	NAME

HISTORIC Waterbury Brass Mill Archaeological Site

AND/OR COMMON

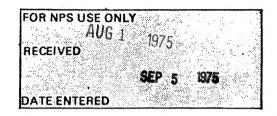
CITY. TOWN Watert	VICINITY OF	county New Haven	state Connecticut
PHOTO REFERI	ENCE		<u></u>
PHOTO CREDIT S.J. Rai		DATE OF PHOTO	Feb. 20, 1975
NEGATIVE FILED AT	rical Commission, 59 S. Pros	spect St., Hartfor	d. Corre
Connecticut Histor	TOUT CONNECCEDEDING // B. IICK	spece bees nareron	. u. 9 001118
IDENTIFICATIO		speed boog har erer	



Form No. 10-301a (Rev. 10-74)

UNITED STATES DEPARTMENT OF THE INTERIOR NATIONAL PARK SERVICE

NATIONAL REGISTER OF HISTORIC PLACES PROPERTY PHOTOGRAPH FORM

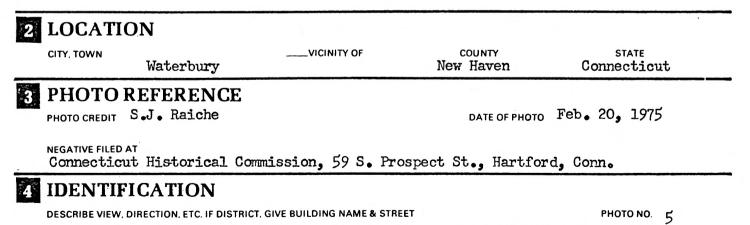


SEE INSTRUCTIONS IN HOW TO COMPLETE NATIONAL REGISTER FORMS TYPE ALL ENTRIES ENCLOSE WITH PHOTOGRAPH

1 NAME

HISTORIC Waterbury Brass Mill Archaeological Site

AND/OR COMMON




cast iron turbine hub, remaining in original location in relation to dam in background. Mill race ran under present location of hub. View northeast.



Form No. 10-301a (Rev. 10-74)

UNITED STATES DEPARTMENT OF THE INTERIOR NATIONAL PARK SERVICE

NATIONAL REGISTER OF HISTORIC PLACES PROPERTY PHOTOGRAPH FORM

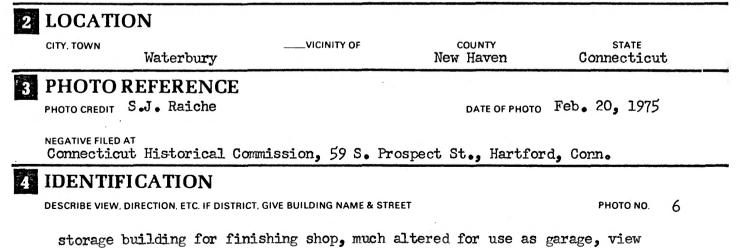


SEE INSTRUCTIONS IN HOW TO COMPLETE NATIONAL REGISTER FORMS TYPE ALL ENTRIES __ENCLOSE WITH PHOTOGRAPH ____

1	NAME
---	------

HISTORIC Waterbury Brass Mill Archaeological Site

AND/OR COMMON



southwest