


> UNITED STATES DEPARTMENT OF THE INTERIOR NATIONAL PARK SERVICE

NATIONAL REGISTER OF HISTORIC PLACES **PROPERTY PHOTOGRAPH FORM**



SEE INSTRUCTIONS IN HOW TO COMPLETE NATIONAL REGISTER FORMS TYPE ALL ENTRIES -- IENCLOSE WITH PHOTOGRAPH

NAME

HISTORIC

University of Louisville, Belknap Campus

AND/OR COMMON

LOCATION

| CITY, TOWN Louisville | VICINITY OF | COUNTY Jefferson | state Kentucky | |
|--------------------------|-------------|---------------------|-------------------|--|
| PHOTO REFERENCE | | | | |

PHOTO CREDIT Douglas L. Stern

April 1975 DATE OF PHOTO

NEGATIVE FILED AT 2111 Eastern Parkway #3

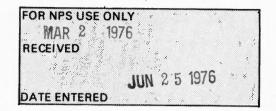
IDENTIFICATION

DESCRIBE VIEW, DIRECTION, ETC. IF DISTRICT, GIVE BUILDING NAME & STREET PHOTO NO Gardiner Hall in foreground, Social Sciences Building in distance, from the northwest. Note original fenestration of Gardiner Hall on north facade.



> UNITED STATES DEPARTMENT OF THE INTERIOR NATIONAL PARK SERVICE

NATIONAL REGISTER OF HISTORIC PLACES PROPERTY PHOTOGRAPH FORM



SEE INSTRUCTIONS IN HOW TO COMPLETE NATIONAL REGISTER FORMS TYPE ALL ENTRIES -- ENCLOSE WITH PHOTOGRAPH

1 NAME

HISTORIC

University of Louisville Belknap Campus

AND/OR COMMON

| 2 LOCATION | | |
|--|---------------------|-------------------|
| CITY, TOWNVICINITY OFVICINITY OF | COUNTY Jefferson | STATE Kentucky |
| 3 PHOTO REFERENCE PHOTO CREDIT Douglas L. Stern | DATE OF PHOTO | March 1975 |

NEGATIVE FILED AT 2111 Eastern Parkway #3

IDENTIFICATION

DESCRIBE VIEW, DIRECTION, ETC. IF DISTRICT, GIVE BUILDING NAME & STREET

Gardiner Hall looking south.

PHOTO NO. 607 31



> UNITED STATES DEPARTMENT OF THE INTERIOR NATIONAL PARK SERVICE

NATIONAL REGISTER OF HISTORIC PLACES PROPERTY PHOTOGRAPH FORM

| FOR NPS USE O MAR 2 197 | nly 6 | | | | |
|----------------------------|----------|---|---|------|--|
| RECEIVED | | | | | |
| DATE ENTERED | JUN | 2 | 5 | 1976 | |

SEE INSTRUCTIONS IN HOW TO COMPLETE NATIONAL REGISTER FORMS TYPE ALL ENTRIES -- ENCLOSE WITH PHOTOGRAPH

1 NAME

HISTORIC

University of Louisville Belknap Campus

AND/OR COMMON

| LOCATION | | | |
|-----------------------------|-------------|---------------------|-------------------|
| CITY. TOWN Louisville | VICINITY OF | COUNTY Jefferson | state Kentucky |
| PHOTO REFERENCI | Ξ | | |
| PHOTO CREDIT Douglas L. Sta | ern | DATE OF PHOTO | Tarch 1975 |

NEGATIVE FILED AT 2111 Eastern Parkway #3

IDENTIFICATION

DESCRIBE VIEW. DIRECTION. ETC. IF DISTRICT. GIVE BUILDING NAME & STREET Gardiner Hall at left; Dean's Building (demolished 1975) in center; dome of Social Sciences Building beyond; view from southwest.



UNITED STATES DEPARTMENT OF THE INTERIOR NATIONAL PARK SERVICE

NATIONAL REGISTER OF HISTORIC PLACES PROPERTY PHOTOGRAPH FORM

| FOR NPS USE ON MAR 2 1974 RECEIVED | | | | |
|--|-----|---|---|------|
| DATE ENTERED | JUN | 2 | 5 | 1976 |

SEE INSTRUCTIONS IN HOW TO COMPLETE NATIONAL REGISTER FORMS TYPE ALL ENTRIES -- ENCLOSE WITH PHOTOGRAPH

1 NAME

HISTORIC

University of Louisville Belknap Campus

AND/OR COMMON

| LOCATION | | | |
|-----------------------------|-------------|---------------------|-------------------|
| CITY, TOWN Louisville | VICINITY OF | COUNTY Jefferson | state Kentucky |
| PHOTO REFERENCE | | | |
| PHOTO CREDIT Douglas L. Ste | ern | DATE OF PHOTO | November 1974 |

NEGATIVE FILED AT 2111 Eastern Parkway #3

IDENTIFICATION

DESCRIBE VIEW, DIRECTION, ETC. IF DISTRICT, GIVE BUILDING NAME & STREET Belknap Playhouse looking northeast; the roof of the original House of Refuge Chapel can be seen in the center (behind the tree).



> UNITED STATES DEPARTMENT OF THE INTERIOR NATIONAL PARK SERVICE

NATIONAL REGISTER OF HISTORIC PLACES PROPERTY PHOTOGRAPH FORM

| FOR NPS USE ONLY MAR 2 1976 RECEIVED | | | |
|--|----|------|--|
| JUN | 25 | 1976 | |

SEE INSTRUCTIONS IN HOW TO COMPLETE NATIONAL REGISTER FORMS TYPE ALL ENTRIES -- ENCLOSE WITH PHOTOGRAPH

1 NAME

HISTORIC

University of Louisville, Belknap Campus

AND/OR COMMON

2 LOCATION

| CITY. TOWN | VICINITY OF | county | state |
|-----------------|-------------|-----------|----------|
| Louisville | | Jefferson | Kentucky |
| PHOTO PEFERENCE | | | |

PHOTO REFERENCE

PHOTO CREDIT Douglas L. Stern

DATE OF PHOTO February 1975

NEGATIVE FILED AT 2111 Eastern Parkway #3

IDENTIFICATION

DESCRIBE VIEW, DIRECTION, ETC. IF DISTRICT, GIVE BUILDING NAME & STREET

Jouett Hall looking northeast.

PHOTO NO. 10 07-37



> UNITED STATES DEPARTMENT OF THE INTERIOR NATIONAL PARK SERVICE

NATIONAL REGISTER OF HISTORIC PLACES PROPERTY PHOTOGRAPH FORM

| FOR NPS USE OF MAR 2 1971 RECEIVED | NLY 6 |
|--|--------------|
| DATE ENTERED | JUN 2 5 1976 |

SEE INSTRUCTIONS IN HOW TO COMPLETE NATIONAL REGISTER FORMS TYPE ALL ENTRIES -- ENCLOSE WITH PHOTOGRAPH

1 NAME

HISTORIC

University of Louisville Belknap Campus

AND/OR COMMON

| 2 LOCATION | | | |
|------------|-------------|-----------|----------|
| CITY. TOWN | VICINITY OF | COUNTY | state |
| Louisville | | Jefferson | Kentucky |

3 PHOTO REFERENCE

PHOTO CREDIT Carl Maupin

DATE OF PHOTO January 1975

NEGATIVE FILED AT Department of Public Information, University of Louisville

IDENTIFICATION

DESCRIBE VIEW, DIRECTION, ETC. IF DISTRICT, GIVE BUILDING NAME & STREET

Law School Annex (1889) from the southwest.

PHOTO NO. 11 of 5



> UNITED STATES DEPARTMENT OF THE INTERIOR NATIONAL PARK SERVICE

NATIONAL REGISTER OF HISTORIC PLACES PROPERTY PHOTOGRAPH FORM

| FOR NPS USE ON MAR 2 1976 RECEIVED | LY | | |
|--|-----|-----|------|
| DATE ENTERED | JUN | 2 5 | 1976 |

SEE INSTRUCTIONS IN HOW TO COMPLETE NATIONAL REGISTER FORMS TYPE ALL ENTRIES -- ENCLOSE WITH PHOTOGRAPH

1 NAME

HISTORIC

University of Louisville, Belknap Campus

AND/OR COMMON

NEGATIVE FILED AT 2111 Eastern Parkway #3

IDENTIFICATION

DESCRIBE VIEW, DIRECTION, ETC. IF DISTRICT. GIVE BUILDING NAME & STREET

PHOTO NO. 12 02 37

Art Studio looking northwest from Belknap Playhouse.



UNITED STATES DEPARTMENT OF THE INTERIOR NATIONAL PARK SERVICE

NATIONAL REGISTER OF HISTORIC PLACES PROPERTY PHOTOGRAPH FORM

| 76 |
|--------------|
| |
| JUN 2 5 1976 |
| |

SEE INSTRUCTIONS IN HOW TO COMPLETE NATIONAL REGISTER FORMS TYPE ALL ENTRIES -- ENCLOSE WITH PHOTOGRAPH

1 NAME

HISTORIC

University of Louisville Belknap Campus

AND/OR COMMON

| LOCATION | | | |
|--------------------------|-------------|--------|-------------------|
| CITY. TOWN Louisville | VICINITY OF | COUNTY | state Kentucky |

3

PHOTO REFERENCE

PHOTO CREDIT Douglas L. Stern

DATE OF PHOTO March 1975

NEGATIVE FILED AT 2111 Eastern Parkway #3

IDENTIFICATION

DESCRIBE VIEW, DIRECTION, ETC. IF DISTRICT, GIVE BUILDING NAME & STREET

Art Studio looking southeast.

PHOTO NO. 13 0 37



UNITED STATES DEPARTMENT OF THE INTERIOR NATIONAL PARK SERVICE

NATIONAL REGISTER OF HISTORIC PLACES **PROPERTY PHOTOGRAPH FORM**

| FOR NPS USE O | NLY | | | - |
|------------------------|-----|-----|------|---|
| MAR 2 1976 RECEIVED | ; | | | |
| DATE ENTERED | JUN | 2 5 | 1976 | |

SEE INSTRUCTIONS IN HOW TO COMPLETE NATIONAL REGISTER FORMS TYPE ALL ENTRIES -- ENCLOSE WITH PHOTOGRAPH

NAME

HISTORIC

University of Louisville, Belknap Campus

AND/OR COMMON

| 2 LOCATION CITY. TOWN Louisville | VICINITY OF | COUNTY Jefferson | state Kentucky |
|--|-------------|---------------------|-------------------|
| 3 PHOTO REFERENCE PHOTO CREDIT Douglas L. Stern | | DATE OF PHOTO | March 1975 |

NEGATIVE FILED AT 2111 Eastern Parkway #3

IDENTIFICATION

DESCRIBE VIEW, DIRECTION, ETC. IF DISTRICT, GIVE BUILDING NAME & STREET Social Sciences Building looking southeast.

PHOTO NO.



UNITED STATES DEPARTMENT OF THE INTERIOR NATIONAL PARK SERVICE

NATIONAL REGISTER OF HISTORIC PLACES PROPERTY PHOTOGRAPH FORM

| FOR NPS USE OF | NLY | | | |
|----------------|------|---|---|------|
| RECEIVED 197 | 6 | | | |
| | JUN | 2 | 5 | 19/0 |
| DATE ENTERED | -UII | - | ~ | |

SEE INSTRUCTIONS IN HOW TO COMPLETE NATIONAL REGISTER FORMS TYPE ALL ENTRIES -- ENCLOSE WITH PHOTOGRAPH

1 NAME

HISTORIC

University of Louisville Belknap Campus

AND/OR COMMON

| 2 LOCATION | | | |
|-------------------------------|-------------|---------------------|-------------------|
| CITY. TOWN Louis ville | VICINITY OF | COUNTY Jefferson | STATE Kentucky |
| 3 PHOTO REFERENCE | ٠ | | |
| PHOTO CREDIT Douglas L. Stern | | DATE OF PHOTO | November 1974 |

NEGATIVE FILED AT 2111 Eastern Parkway #3

IDENTIFICATION

DESCRIBE VIEW, DIRECTION, ETC. IF DISTRICT, GIVE BUILDING NAME & STREET


Brigman Hall looking southeast.

PHOTO NO. 15 of 37



> UNITED STATES DEPARTMENT OF THE INTERIOR NATIONAL PARK SERVICE

NATIONAL REGISTER OF HISTORIC PLACES PROPERTY PHOTOGRAPH FORM



SEE INSTRUCTIONS IN HOW TO COMPLETE NATIONAL REGISTER FORMS TYPE ALL ENTRIES --IENCLOSE WITH PHOTOGRAPH

1 NAME

HISTORIC

University of Louisville, Belknap Campus

AND/OR COMMON

2 LOCATION CITY, TOWN ____VICINITY OF COUNTY STATE Louisville Jefferson Kentucky

PHOTO REFERENCE

PHOTO CREDIT Carl Maupin

DATE OF PHOTO January 1975

NEGATIVE FILED AT Department of Public Information, University of Louisville

IDENTIFICATION

DESCRIBE VIEW, DIRECTION, ETC. IF DISTRICT, GIVE BUILDING NAME & STREET


Patterson Hall (1898) from the southwest.

PHOTO NO. 17 0 31



> UNITED STATES DEPARTMENT OF THE INTERIOR NATIONAL PARK SERVICE

NATIONAL REGISTER OF HISTORIC PLACES PROPERTY PHOTOGRAPH FORM



SEE INSTRUCTIONS IN HOW TO COMPLETE NATIONAL REGISTER FORMS TYPE ALL ENTRIES -- IENCLOSE WITH PHOTOGRAPH

1 NAME

HISTORIC

University of Louisville Belknap Campus

AND/OR COMMON

2 LOCATION

| CITY, TOWN | VICINITY OF | county | state |
|------------|-------------|-----------|----------|
| Louisville | | Jefferson | Kentucky |

| 1 | - |
|---|-----|
| | 5 1 |
| | - |

PHOTO REFERENCE

PHOTO CREDIT Carl Maupin

DATE OF PHOTO January 1975

NEGATIVE FILED AT Department of Public Information, University of Louisville

IDENTIFICATION

DESCRIBE VIEW, DIRECTION, ETC. IF DISTRICT, GIVE BUILDING NAME & STREET

Patterson Hall (1898) from the northeast showing recent addition at left.

PHOTO NO. 18 0 37



UNITED STATES DEPARTMENT OF THE INTERIOR NATIONAL PARK SERVICE

NATIONAL REGISTER OF HISTORIC PLACES PROPERTY PHOTOGRAPH FORM

| FOR NPS USE O | NLY |
|----------------------|--------------|
| MAR 2 19 | 76 |
| MAR 2 19 RECEIVED | |
| | |
| DATE ENTERED | JUN 2 5 1976 |

SEE INSTRUCTIONS IN HOW TO COMPLETE NATIONAL REGISTER FORMS TYPE ALL ENTRIES -- ENCLOSE WITH PHOTOGRAPH

1 NAME

HISTORIC

University of Louisville, Belknap Campus

AND/OR COMMON

| 2 LOCATION | | | |
|-------------------------------|-------------|---------------|-------------------|
| CITY, TOWN Louisville | VICINITY OF | COUNTY | state Kentucky |
| 3 PHOTO REFERENCE | | | |
| PHOTO CREDIT Douglas L. Stern | | DATE OF PHOTO | April 1975 |

NEGATIVE FILED AT 2111 Eastern Parkway #3

IDENTIFICATION

DESCRIBE VIEW, DIRECTION, ETC. IF DISTRICT, GIVE BUILDING NAME & STREET Home Economics Building looking southwest (Jouett Hall is shown at the right rear).



UNITED STATES DEPARTMENT OF THE INTERIOR NATIONAL PARK SERVICE

NATIONAL REGISTER OF HISTORIC PLACES PROPERTY PHOTOGRAPH FORM

| FOR NP | S USE | ONLY | | | |
|--------|-------|-------|----|------|--|
| MAR | 2 1 | 976 | | | |
| RECEIV | ED | | | | |
| | | | | | |
| DATE E | NTERE | D JUI | 25 | 1976 | |

SEE INSTRUCTIONS IN HOW TO COMPLETE NATIONAL REGISTER FORMS TYPE ALL ENTRIES -- ENCLOSE WITH PHOTOGRAPH

1 NAME

HISTORIC

University of Louisville, Belknap Campus

AND/OR COMMON


| | | and the second |
|---|---------------------|--|
| 2 LOCATION | | |
| CITY. TOWN Louisville | county Jefferson | state Kentucky |
| 3 PHOTO REFERENCE PHOTO CREDIT Douglas L. Ster NEGATIVE FILED AT 2111 Eastern F | DATE OF PHOTO | November 1974 |
| 4 IDENTIFICATION DESCRIBE VIEW, DIRECTION, ETC. IF DISTRIC | | PHOTO NO. 21 07 37 |

Education Building looking northeast from Third Street.



UNITED STATES DEPARTMENT OF THE INTERIOR NATIONAL PARK SERVICE

NATIONAL REGISTER OF HISTORIC PLACES PROPERTY PHOTOGRAPH FORM



SEE INSTRUCTIONS IN HOW TO COMPLETE NATIONAL REGISTER FORMS TYPE ALL ENTRIES --IENCLOSE WITH PHOTOGRAPH

1 NAME

HISTORIC

University of Louisville Belknap Campus

AND/OR COMMON

| OCATION TY, TOWN Louisville | VICINITY OF | COUNTY Jefferson | STATE Kentucky |
|-----------------------------------|-------------|---------------------|-------------------|
|-----------------------------------|-------------|---------------------|-------------------|

PHOTO CREDIT Carl Maupin

DATE OF PHOTO January 1975

NEGATIVE FILED AT Department of Public Information, University of Louisville

IDENTIFICATION

DESCRIBE VIEW, DIRECTION, ETC. IF DISTRICT. GIVE BUILDING NAME & STREET

Administration Building (1929) seen across the oval from the southwest through the Belknap Gates (ca. 1930).

РНОТО NO. 23 0 37



UNITED STATES DEPARTMENT OF THE INTERIOR NATIONAL PARK SERVICE

NATIONAL REGISTER OF HISTORIC PLACES PROPERTY PHOTOGRAPH FORM

| FOR NPS USE ONLY | · | |
|------------------|------|---|
| MAR 2 1976 | | |
| RECEIVED | | |
| | | N |
| JUN 2 5 | 1976 | |
| DATE ENTERED | | |

SEE INSTRUCTIONS IN HOW TO COMPLETE NATIONAL REGISTER FORMS TYPE ALL ENTRIES -- ENCLOSE WITH PHOTOGRAPH

1 NAME

HISTORIC

University of Louisville, Belknap Campus

AND/OR COMMON

2 LOCATION

| CITY, TOWN Louisville | VICINITY OF | COUNTY Jefferson | STATE Kentucky | |
|--|-------------|---------------------|-------------------|--|
| 3 PHOTO REFERENCE PHOTO CREDIT Douglas L. Stern | | DATE OF PHOTO | October 1975 | |

NEGATIVE FILED AT



DESCRIBE VIEW, DIRECTION, ETC. IF DISTRICT, GIVE BUILDING NAME & STREET

PHOTO NO. 24 0737

University Administration Building looking east from main entrance of campus on Third Street.



UNITED STATES DEPARTMENT OF THE INTERIOR NATIONAL PARK SERVICE

NATIONAL REGISTER OF HISTORIC PLACES PROPERTY PHOTOGRAPH FORM

| N 2 5 19/6 | |
|------------|------------|
| ł | N 2 2 19/0 |

SEE INSTRUCTIONS IN HOW TO COMPLETE NATIONAL REGISTER FORMS TYPE ALL ENTRIES -- ENCLOSE WITH PHOTOGRAPH

1 NAME

HISTORIC

University of Louisville Belknap Campus

AND/OR COMMON

| 2 LOCATION | | | |
|--------------------------------|-------------|---------------------|-------------------|
| CITY. TOWN Louisville | VICINITY OF | COUNTY Jefferson | STATE Kentucky |
| 3 PHOTO REFERENCE | | | |
| PHOTO CREDIT Douglas L. Ste | ern | DATE OF PHOTO | November 1974 |
| NEGATIVE FILED AT 2111 Eastern | Parkway #3 | | |

IDENTIFICATION

DESCRIBE VIEW. DIRECTION. ETC. IF DISTRICT. GIVE BUILDING NAME & STREET Administration Building, looking northeast. Note early bronze cast of Rodin's "The Thinker" at foot of steps.



UNITED STATES DEPARTMENT OF THE INTERIOR NATIONAL PARK SERVICE

NATIONAL REGISTER OF HISTORIC PLACES **PROPERTY PHOTOGRAPH FORM**

| MAR 2 1976 | 5 | | | |
|--------------|-----|---|---|------|
| DATE ENTERED | JUN | 2 | 5 | 1976 |

SEE INSTRUCTIONS IN HOW TO COMPLETE NATIONAL REGISTER FORMS TYPE ALL ENTRIES -- ENCLOSE WITH PHOTOGRAPH

NAME

HISTORIC

University of Louisville Belknap Campus

AND/OR COMMON

LOCATION COUNTY STATE VICINITY OF CITY, TOWN Jefferson Kentucky Louisville **PHOTO REFERENCE** DATE OF PHOTO November 1974 PHOTO CREDIT Douglas L. Stern

NEGATIVE FILED AT 2111 Eastern Parkway #3

IDENTIFICATION

DESCRIBE VIEW, DIRECTION, ETC. IF DISTRICT, GIVE BUILDING NAME & STREET

Administration Building,

looking northwest.

PHOTO NO: 26 07 37



> UNITED STATES DEPARTMENT OF THE INTERIOR NATIONAL PARK SERVICE

NATIONAL REGISTER OF HISTORIC PLACES **PROPERTY PHOTOGRAPH FORM**

| FOR NPS USE OF MAR 2 197 RECEIVED | | | | |
|---|-----|----|------|--|
| DATE ENTERED | JUN | 25 | 1976 | |

SEE INSTRUCTIONS IN HOW TO COMPLETE NATIONAL REGISTER FORMS TYPE ALL ENTRIES -- IENCLOSE WITH PHOTOGRAPH

NAME

HISTORIC

University of Louisville Belknap Campus

AND/OR COMMON



CITY, TOWN Louisville VICINITY OF

COUNTY Jefferson

STATE Kentucky

PHOTO REFERENCE

PHOTO CREDIT Carl Maupin

January 1975 DATE OF PHOTO

Department of Public Information, University of Louisville NEGATIVE FILED AT



DESCRIBE VIEW, DIRECTION, ETC. IF DISTRICT, GIVE BUILDING NAME & STREET

Law School Building (1939) from south with 1973 addition at left.

PHOTO NO.



UNITED STATES DEPARTMENT OF THE INTERIOR NATIONAL PARK SERVICE

NATIONAL REGISTER OF HISTORIC PLACES PROPERTY PHOTOGRAPH FORM

| FOR NPS USE OF MAR 2 197 RECEIVED | VLY 16 | | |
|---|-----------|----|------|
| DATE ENTERED | JUN | 25 | 1910 |

SEE INSTRUCTIONS IN HOW TO COMPLETE NATIONAL REGISTER FORMS TYPE ALL ENTRIES -- ENCLOSE WITH PHOTOGRAPH

1 NAME

HISTORIC

University of Louisville Belknap Campus

AND/OR COMMON

2 LOCATION

| CITY. TOWN | VICINITY OF | COUNTY | state |
|------------|-------------|-----------|----------|
| Louisville | | Jefferson | Kentucky |
| | | | |

3 PHOTO REFERENCE

PHOTO CREDIT Carl Maupin

DATE OF PHOTO January 1975

NEGATIVE FILED AT Department of Public Information, University of Louisville


IDENTIFICATION

DESCRIBE VIEW. DIRECTION. ETC. IF DISTRICT. GIVE BUILDING NAME & STREET PHOTO NO. 28 % Speed Scientific School main building (1940-42) from the northwest across Eastern Parkway.



UNITED STATES DEPARTMENT OF THE INTERIOR NATIONAL PARK SERVICE

NATIONAL REGISTER OF HISTORIC PLACES PROPERTY PHOTOGRAPH FORM



SEE INSTRUCTIONS IN HOW TO COMPLETE NATIONAL REGISTER FORMS TYPE ALL ENTRIES -- ENCLOSE WITH PHOTOGRAPH

1 NAME

HISTORIC

University of Louisville Belknap Campus

AND/OR COMMON

| LOCATION | | | |
|---|-------------|---------------------|-------------------|
| CITY, TOWN Louisville | VICINITY OF | COUNTY Jefferson | state Kentucky |
| PHOTO REFERENCE PHOTO CREDIT Carl Maupin | | дате оf рното Ј | anuary 1975 |

NEGATIVE FILED AT Department of Public Information, University of Louisville

IDENTIFICATION

DESCRIBE VIEW, DIRECTION, ETC. IF DISTRICT, GIVE BUILDING NAME & STREET


PHOTO NO. 29 01 37

Civil and Electrical Engineering Wing, Speed Scientific School (19) from the west.



> UNITED STATES DEPARTMENT OF THE INTERIOR NATIONAL PARK SERVICE

NATIONAL REGISTER OF HISTORIC PLACES PROPERTY PHOTOGRAPH FORM



SEE INSTRUCTIONS IN HOW TO COMPLETE NATIONAL REGISTER FORMS TYPE ALL ENTRIES -- ENCLOSE WITH PHOTOGRAPH

1 NAME

HISTORIC

University of Louisville Belknap Campus

AND/OR COMMON

| LOCATION | | | |
|--------------------------|-------------|---------------------|-------------------|
| CITY, TOWN Louisville | VICINITY OF | COUNTY Jefferson | state Kentucky |
| PHOTO REFERENC | E | | |

PHOTO CREDIT Carl Maupin

DATE OF PHOTO January 1975

NEGATIVE FILED AT Department of Public Information, University of Louisville

IDENTIFICATION

DESCRIBE VIEW, DIRECTION, ETC. IF DISTRICT, GIVE BUILDING NAME & STREET


Naval Science Building (19) from the south across Eastern Parkway.

PHOTO NO.



> UNITED STATES DEPARTMENT OF THE INTERIOR NATIONAL PARK SERVICE

NATIONAL REGISTER OF HISTORIC PLACES PROPERTY PHOTOGRAPH FORM



SEE INSTRUCTIONS IN HOW TO COMPLETE NATIONAL REGISTER FORMS TYPE ALL ENTRIES -- ENCLOSE WITH PHOTOGRAPH

1 NAME

HISTORIC

University of Louisville, Belknap Campus

AND/OR COMMON

| LOCATION | | | | |
|--------------------------|-------------|---------------------|-------------------|---|
| CITY, TOWN Louisville | VICINITY OF | COUNTY Jefferson | state Kentucky | • |



PHOTO CREDIT Carl Maupin

DATE OF PHOTO January 1975

NEGATIVE FILED AT Department of Public Information, University of Louisville

IDENTIFICATION

DESCRIBE VIEW, DIRECTION, ETC. IF DISTRICT, GIVE BUILDING NAME & STREET


The Life Sciences Building (1966) from the south across quadrangle.

РНОТО NO. 31



UNITED STATES DEPARTMENT OF THE INTERIOR NATIONAL PARK SERVICE

NATIONAL REGISTER OF HISTORIC PLACES PROPERTY PHOTOGRAPH FORM



SEE INSTRUCTIONS IN HOW TO COMPLETE NATIONAL REGISTER FORMS TYPE ALL ENTRIES -- ENCLOSE WITH PHOTOGRAPH

1 NAME

HISTORIC

University of Louisville Belknap Campus

AND/OR COMMON

| 2 LOCATION | | | | |
|--------------------------|-------------|---------------------|-------------------|--|
| CITY, TOWN Louisville | VICINITY OF | COUNTY Jefferson | state Kentucky | |



PHOTO REFERENCE

PHOTO CREDIT Carl Maupin

DATE OF PHOTO January 1975

NEGATIVE FILED AT Department of Public Information, University of Louisville

IDENTIFICATION

DESCRIBE VIEW, DIRECTION, ETC. IF DISTRICT, GIVE BUILDING NAME & STREET

Humanities Building (1974) from the northwest across quadrangle.

PHOTO NO.



UNITED STATES DEPARTMENT OF THE INTERIOR NATIONAL PARK SERVICE

NATIONAL REGISTER OF HISTORIC PLACES **PROPERTY PHOTOGRAPH FORM**

| FOR NPS USE O | 6 | | | | |
|---------------|-----|---|---|------|--|
| DATE ENTERED | JUN | 2 | 5 | 1976 | |

SEE INSTRUCTIONS IN HOW TO COMPLETE NATIONAL REGISTER FORMS TYPE ALL ENTRIES -- ENCLOSE WITH PHOTOGRAPH

NAME

HISTORIC

University of Louisville Belknap Campus

AND/OR COMMON

| 2 | LOCATION |
|---|----------|
|---|----------|

CITY, TOWN Louisville VICINITY OF

COUNTY Jefferson

STATE Kentucky

PHOTO REFERENCE

PHOTO CREDIT Carl Maupin

DATE OF PHOTO January 1975

NEGATIVE FILED AT Department of Public Information, University of Louisville

IDENTIFICATION

DESCRIBE VIEW, DIRECTION, ETC. IF DISTRICT, GIVE BUILDING NAME & STREET


Old Art Gallery Building (1870s?) from the northwest.

33 PHOTO NO.



> UNITED STATES DEPARTMENT OF THE INTERIOR NATIONAL PARK SERVICE

NATIONAL REGISTER OF HISTORIC PLACES PROPERTY PHOTOGRAPH FORM



SEE INSTRUCTIONS IN HOW TO COMPLETE NATIONAL REGISTER FORMS TYPE ALL ENTRIES -- IENCLOSE WITH PHOTOGRAPH

| | 1 | NAME |
|--|---|------|
|--|---|------|

HISTORIC

University of Louisville Belknap Campus

AND/OR COMMON

| 2 | LOCATION |
|---|----------|
|---|----------|

CITY, TOWN Louisville ----

_VICINITY OF

COUNTY Jefferson state Kentucky

3

PHOTO REFERENCE

PHOTO CREDIT Carl Maupin

DATE OF PHOTO January 1975

NEGATIVE FILED AT Department of Public Information, University of Louisville

IDENTIFICATION

DESCRIBE VIEW, DIRECTION, ETC. IF DISTRICT, GIVE BUILDING NAME & STREET


Confederate Place from the south (note high-rise dormitory at rear).

PHOTO NO.



> UNITED STATES DEPARTMENT OF THE INTERIOR NATIONAL PARK SERVICE

NATIONAL REGISTER OF HISTORIC PLACES PROPERTY PHOTOGRAPH FORM



SEE INSTRUCTIONS IN HOW TO COMPLETE NATIONAL REGISTER FORMS TYPE ALL ENTRIES -- ENCLOSE WITH PHOTOGRAPH

| 1 NAMI | E |
|--------|---|
|--------|---|

HISTORIC

University of Louisville, Belknap Campus

AND/OR COMMON

| LOCATION | | | |
|--------------------------|-------------|---------------------|-------------------|
| CITY. TOWN Louisville | VICINITY OF | COUNTY Jefferson | state Kentucky |
| PHOTO REFERENCE | 1 | •. | |

PHOTO CREDIT Carl Maupin

DATE OF PHOTO January 1975


NEGATIVE FILED AT Department of Public Information, University of Louisville

IDENTIFICATION

DESCRIBE VIEW, DIRECTION, ETC. IF DISTRICT, GIVE BUILDING NAME & STREET

РНОТО NO. 35

The Confederate Monument (1895) from the north with Confederate Place beyond.



UNITED STATES DEPARTMENT OF THE INTERIOR NATIONAL PARK SERVICE

NATIONAL REGISTER OF HISTORIC PLACES PROPERTY PHOTOGRAPH FORM

| FOR NPS USE ON MAR 2 197 RECEIVED | 1LY 76 | | |
|---|-----------|----|------|
| DATE ENTERED | JUN | 25 | 1976 |

SEE INSTRUCTIONS IN HOW TO COMPLETE NATIONAL REGISTER FORMS TYPE ALL ENTRIES -- ENCLOSE WITH PHOTOGRAPH

1 NAME

HISTORIC

University of Louisville Belknap Campus

AND/OR COMMON

| 2 | LOCATION |
|---|----------|
|---|----------|

| CITY, TOWN | VICINITY OF | COUNTY | STATE | |
|------------|-------------|-----------|----------|--|
| Louisville | | Jefferson | Kentucky | |
| | | | | |



PHOTO REFERENCE

PHOTO CREDIT Carl Maupin

DATE OF PHOTO January 1975

NEGATIVE FILED AT Department of Public Information, University of Louisville

IDENTIFICATION

DESCRIBE VIEW, DIRECTION, ETC. IF DISTRICT, GIVE BUILDING NAME & STREET


PHOTO NO.

The J. B. Speed Art Museum (1927) from the north; the later additions are at left.



> UNITED STATES DEPARTMENT OF THE INTERIOR NATIONAL PARK SERVICE

NATIONAL REGISTER OF HISTORIC PLACES PROPERTY PHOTOGRAPH FORM



SEE INSTRUCTIONS IN HOW TO COMPLETE NATIONAL REGISTER FORMS TYPE ALL ENTRIES -- ENCLOSE WITH PHOTOGRAPH

1 NAME

HISTORIC

University of Louisville Belknap Campus

AND/OR COMMON

Louisville

_VICINITY OF

DF

COUNTY Jefferson state Kentucky

PHOTO REFERENCE

PHOTO CREDIT Carl Maupin

DATE OF PHOTO January 1975

NEGATIVE FILED AT Department of Public Information, University of Louisville

IDENTIFICATION

DESCRIBE VIEW, DIRECTION, ETC. IF DISTRICT, GIVE BUILDING NAME & STREET

Recent addition (1974) to the J. B. Speed Art Museum from the west (original building at right).

рното NO. 37 07 37