

#### Old Crescent, The SEP 8 1980 59-56 0861 2 I NOT Monrole Cd.

Aerial view of Indiana University Bloomington campus from west-southwest, showing proposed historic district outlined in red, with Buildings 1 through 7 extending clockwise from lower left to upper right. Building 8 (Rose Well House) obscured by trees in upper left,

and Building 9 (Kirkwood Observatory) lower center. B. Cowherd, Photographer. March 1, 1959. Neg.-I.U.Photo Lab.



old Crescent She SEP 8 1800

manrae co.

Aerial view of Indiana University Bloomington campus from south-southwest, showing proposed historic district outlined in red, with Buildings 1 through 7 extending clockwise from upper left to lower right, with Building 8 (Rose Well House) obscured by trees, and Building 9 (Kirkwood Observatory) lower left. Kevin Byrne, Photographer. Feb. 1977. Neg.-I.U. Photo Lab. #2 of 21



Old Crescent, The Monroe CO. Building 1 (University Library 8 now Student Services Building), the Old Crescent District, Bloomington, Indiana. Photographer: George Ringer, April 10, 1978. Negative located at Indiana Geo-

logical Survey, 611 N. Walnut Grove, Bloomington. View of south facade, with camera pointing northwestward. PHOTOGRAPH NUMBER 1A.


JUN 17 1980 #3 of 21



Old Crescent, The Monroe Co-Building 1 (University Library, now Student Services Building), the Old Crescent District, Bloomington, Indiana. Photographer: George Ringer, April 10, 1978. Negative located at Indiana Geological Survey, 611 N. Walnut, Bloomington. View of west facade, with camera pointing southeastward. JUN 1 7 1980

PHOTOGRAPH NUMBER 1B. JUN 1 7 1980

SEP 8 1986 #4 of 21



Ald Crescent, The monroe Ca.
Building 2 (Student Building, now I.U.

Museum), the Old Crescent District, Bloomington, Indiana. Photographer: George Ringer, April 4, 1977. Negative located at Indiana Geological Survey,

611 N. Walnut, Bloomington. View of south facade, with camera pointing northeastward.

PHOTOGRAPH NUMBER 2A.

PHOTOGRAPH NUMBER 2A.

SEE 8 1980




Old Crescent, The monse Co. Building 2 (Student Building, now I.U.

Museum), the Old Crescent District, Bloomington, Indiana. Photographer: George Ringer, April 10, 1978. Negative located at Indiana Geological Survey, 611 N. Walnut, Bloomington. View of

east and north facades, with camera pointing southwestward. JUN 1 7 1980 PHOTOGRAPH NUMBER 2B.

1000 #6 of 21



Old Crescent The Monsoe CO.
Building 3 (Maxwell Hall), the Old

Crescent District, Bloomington, Ind.
Photographer: George Ringer, April 4,
1977. Negative located at Indiana
Geological Survey, 611 N. Walnut,
Bloomington. View of south facade, with
camera pointing north-northwestward.

PHOTOGRAPH NUMBER 3.

SIP 8 1980 JUN 1 7 1980

of 2



# Ald Crescent The Monroe Co.

Building 4 (Owen Hall), the Old Crescent District, Bloomington, Indiana. Photographer: George Ringer, April 4, 1977. Negative located at Indiana Geological Survey, 611 N. Walnut, Bloomington.

View of West and South facades, with camera pointing northeastward. PHOTOGRAPH NUMBER 4A.

JUN 17 1980 #8 0F21



Ald Crescent The Monroe Co. Building 4 (Owen Hall), the Old Crescent District, Bloomington, Indiana. Photographer: George Ringer, April 10, 1978.

Negative located at Indiana Geological Survey, 611 N. Walnut, Bloomington. View of north and west facades, with camera pointing southeastward. PHOTOGRAPH' NUMBER 4C. JUN 17 1980 #9 of 21



Old Crescent, The Monroe Co.
Building 4 (Owen Hall), the Old Crescent
District, Bloomington, Indiana. Photo-

grapher: George Ringer, April 10, 1978.

Negative located at Indiana Geological
Survey, 611 N. Walnut, Bloomington.

View of south and east facades, with

camera pointing northwestward.
PHOTOGRAPH NUMBER 4B.

JUN 17 page 8 1980

# 10 of 21



Old Crescent The Monroe Ca.
Building 5 (Wylie Hall), the Old Crescent

District, Bloomington, Indiana. Photographer: George Ringer, April 4, 1977. Negative located at Indiana Geological Survey, 611 N. Walnut, Bloomington.

View of West and south facades, with camera pointing northeastward.

PHOTOGRAPH NUMBER 5A: SEP 8 1980

#11 of 21




#### Old Crescent, The Monroe Ca-Building 5 (Wylie Hall), the Old Crescent

District, Bloomington, Indiana. Photographer: George Ringer, April 10, 1978. Negative located at Indiana Geological Survey, 611 N. Walnut, Bloomington.

View of south and east facades, with camera pointing northwestward. PHOTOGRAPH NUMBER 5B.

JUN 1 7 1980

#12 of 21



Old Crescent, The Monroe co. Building 6 (Kirkwood Hall), the Old Crescent District, Bloomington, Indiana. Photographer: George Ringer, April 4, 1977. Negative located at Indiana Geological Survey, 611 N. Walnut Bloomington. View of west and south facades, camera pointing northeastward. PHOTOGRAPH NUMBER 6A. JUN 1 7 1980



Old Cresient, The Monroe Co. Building 6 (Kirkwood Hall), the Old Crescent District, Bloomington, Indiana. Photographer: George Ringer, April 10, 1978. Negative located at Indiana Geological Survey, 611 N. Walnut,

Bloomington. View of east and north facades, with camera pointing southwest-ward. PHOTOGRAPH NUMBER (B) 8 1980

JUN 17 1980 #14 of Z



### Old Crescent, The Monroe CO.

Building 7 (Science, now Lindley, Hall), the Old Crescent District, Bloomington, Ind. Photographer: George Ringer, April 4, 1977. Negative located at Indiana Geological Survey, 611 N. Walnut,

Bloomington. View of west facade, with camera pointing east-northeast.
PHOTOGRAPHY NUMBER 7A. CED Q 1980

JUN 17 1980 #15 of ZI




Old Crescent, The Monrae Cd.
Building 7 (Science, now Lindley Hall),

the Old Crescent District, Bloomington, Indiana. Photographer: George Ringer, April 10, 1978. Negative located at Indiana Geological Survey, 611 N. Walnut,

Bloomington. View of east facade, with camera pointing northwestward. PHOTOGRAPH NUMBER 7B. 8 1980

10 #16 of Z



### Old Crescent The Marroe Co.

Building 7 (Science, now Lindley, Hall), the Old Crescent District, Bloomington, Indiana. Photographer: George Ringer, April 10, 1978. Negative located at

Indiana Geological Survey, 611 N. Walnut,

Bloomington. View of south and east facades, with camera pointing north-northwestward.

PHOTOGRAPH NUMBER 7C.



Ald cresunt The Moneco Ca. Building 8 (Rose Well House), from southeast, the Old Crescent District, Bloomington, Indiana. Photographer: George Ringer, April 10, 1978. Negative

located at Indiana Geological Survey.

SEP -0-1000 JUN 1.7 1980

PHOTOGRAPH NUMBER 8A. #18 of 21



```
Old Cres Cent The Montree co. Building 8 (Rose Well House), from West,
the Old Crescent District, Bloomington,
Indiana. Photographer: George Ringer,
April 10, 1978. Negative located at
Indiana Geological Survey, Bloomington.
 SED 8 1990
                   JUN 1 7 1980
```

PHOTOGRAPH NUMBER 8B. #19 of 21



## Old Crescent, The Monroe Co.

Building 9 (Kirkwood Observatory), the Old Crescent District, Bloomington, Indiana. Photographer: George Ringer, April 4, 1977 Negative located at Indiana Geological Survey, 611 N. Walnut, Bloomington.

View of west facade, with camera pointing

View of west facade, with camera pointing east.

PHOTOGRAPH NUMBER 9A. JUN 1 7 1980

SEP 8 1980 # 20 of 21



#### Old Creasent, The Monroe Co.

Building 9 (Kirkwood Observatory), the Old Crescent District, Bloomington, Indiana. Photographer: George Ringer, April 10, 1978. Negative located at Indiana Geological Survey, 611 N. Walnut, Bloomington. View of south and east

Bloomington. View of south and east facades, with camera pointing northwestward. PHOTOGRAPH NUMBER 9BSEP 8 1980

JUN 1 7 1980

#21 of 21