



UNITED STATES DEPARTMENT NATIONAL PARK SE NATIONAL REGISTER OF H PROPERTY PHOTOGRAP (Type all entries - attach to or end	RVICE ISTORIC PLACES PH FORM	STATE COUNTY New London FOR NPS USE ON ENTRY NUMBER JUN 2 8 1972	
COMMON: Yantic Falls Area	the man show the	·····	
2. LOCATION	· · · · · · · · · · · · · · · · · · ·		<u>.</u>
STREET AND NUMBER:			
Yantic Street			
CITY OR TOWN:			
Norwich			
STATE:	CODE COUNTY:		co
Connecticut	09 New	London	0
3. PHOTO REFERENCE	I MA INEW		
PHOTO CREDIT: Herbert C. Darb	ee		
DATE OF PHOTO: October, 1971			
NEGATIVE FILED AT:		ž – 1	-
Connecticut Historical Comm	ission. 54 Pratt S	treet, Hartford, Ct	
4 IDENTIFICATION	·		
DESCRIBE VIEW, DIRECTION, ETC.			
Taken from the south side on north, including some of the			tly



NATIONAL PARK SERVICE NATIONAL REGISTER OF HISTORIC PLACES PROPERTY PHOTOGRAPH FORM						ndon R NPS USE O	
(Ty	e all entries - attacl	h to or enclose	with photogr	aph)	JUN 2	NUMBER	DAT
. NAME		<u>,</u>			2011 2	0 1372	I
COMMON:	Yantic Falls	Area	<u></u>				
AND/OR HIST	DRIC:						
. LOCATION							
STREET AND	UMBER:						
Yant.	ic Street	· · · ·					
CITY OR TOW							
	:	:	· · · · · · · · · · · · · · · · · · ·				
CITY OR TOW	:	; .	CODE	UN TY:			co
CITY OR TOWN NOTW STATE: Conn	i <u>ch</u> ecticut	:	CODE CO	New Lor	don		
CITY OR TOWN NOTW STATE: Conn . PHOTO REFE	i <u>ch</u> ecticut RENCE	;			don		
CITY OR TOWN NOTW STATE: Conn	i: i <u>ch</u> ecticut RENCE T: Herbert C.				don		
CITY OR TOWN NOTW STATE: CONN PHOTO REFE PHOTO CREDI DATE OF PHO	i: ich ecticut RENCE T: Herbert C. To: October,				don		
CITY OR TOWN NOTW STATE: CONN PHOTO REFE PHOTO CREDI DATE OF PHO NEGATIVE FIL	:: ich ecticut RENCE T: Herbert C. To: October, .ED AT:	1971	09	New Lor			
CITY OR TOWN NOTW STATE: CONN PHOTO REFE PHOTO CREDI DATE OF PHO NEGATIVE FIL CONN	ich ecticut RENCE T: Herbert C. To: October, LED AT: ecticut: Histor	1971	09	New Lor		artford,	
CITY OR TOWN NOTW STATE: Conn PHOTO REFE PHOTO CREDI DATE OF PHO NEGATIVE FIL Conn IDENTIFICAT	i: ich ecticut RENCE T: Herbert C. To: October, .ed AT: ecticut: Histor ION	1971 ical Commis	09	New Lor		artford,	
CITY OR TOWN Norw STATE: Conn PHOTO REFE PHOTO CREDI DATE OF PHO NEGATIVE FIL Conn IDENTIFICAT DESCRIBE V	ich ecticut RENCE T: Herbert C. To: October, ecticuto Histor ION HEW, DIRECTION, ETG	1971 ical Commis	5100. 54	New Lor	<u>reet, H</u>		CT.
CITY OR TOWN Norw STATE: Conn PHOTO REFE PHOTO CREDI DATE OF PHO NEGATIVE FIL Conn I DENTIFICAT DESCRIBE V View fa	i: ich ecticut RENCE T: Herbert C. To: October, .ed AT: ecticut: Histor ION	1971 ical Commis c. taken from	sion, 54	<u>New Lor</u> Pratt Se pedestr	<u>reet, H</u>		CT.
CITY OR TOWN Norw STATE: Conn PHOTO REFE PHOTO CREDI DATE OF PHO NEGATIVE FIL Conn I DENTIFICAT DESCRIBE V View fa	ich ecticut RENCE T: Herbert C. To: October, ED AT: ecticut: Histor ION IEW, DIRECTION, ETC cing southeast,	1971 ical Commis c. taken from	sion, 54	<u>New Lor</u> Pratt Se pedestr	<u>reet, H</u>		CT•



	11111111111111111
UNITED STATES DEPARTMENT OF THE INTERIOR NATIONAL PARK SERVICE Connecticut	
NATIONAL REGISTER OF HISTORIC PLACES	
NATIONAL REGISTER OF HISTORIC PLACES	
PROPERTY PHOTOGRAPH FORM FOR NPS US	E ONLY
ENTRY NUMBER	
(Type all entries - attach to or enclose with photograph)	
1. NAME	I
COMMON: Yantic Falls Area	
AND/OR HISTORIC:	
2. LOCATION	
STREET AND NUMBER:	
Yantic Street	
CITY OR TOWN:	
Norwich	
STATE: CODE COUNTY:	co
	0
Connecticut 09 New London	
Herbert C. Darbee	
DATE OF PHOTO: October, 1971	
Connecticut Historical Commission, 54 Pratt Street, Hartford,	C+
	0.0.
4. IDENTIFICATION DESCRIBE VIEW, DIRECTION, ETC.	
4 IDENTIFICATION	on ls.



UNITED STATES DEPARTMENT OF THE INTERIOR NATIONAL PARK SERVICE	Connecticut county		
NATIONAL REGISTER OF HISTORIC PLACES	New London		
PROPERTY PHOTOGRAPH FORM	FOR NPS USE ONLY		
(Type all entries - attach to or enclose with photograph)	IUN 2 8 1972	DATE	
NAME			
COMMON: Yantic Falls Area			
AND/OR HISTORIC:			
STREET AND NUMBER:			
Yantic Street			
CITY OR TOWN:			
Norwich			
STATE: CODE COUNTY:		CODE	
	London	011	
1			
PHOTO CREDIT: Susan Babbitt			
Connecticut Historical Commission, 54 Pratt	Street, Hartford, Ct.		
•			
Lower brick housing, opposite stone mill building	ng₊		
	NATIONAL PARK SERVICE NATIONAL REGISTER OF HISTORIC PLACES PROPERTY PHOTOGRAPH FORM (Type all entries - attach to or enclose with photograph) NAME COMMON: Yantic Falls Area AND/OR HISTORIC: LOCATION STREET AND NUMBER: Yantic Street COUNTY: CONNECTION STREET AND NUMBER: Yantic Street COUNTY: CONNECTION Street COUNTY: Morwich Street CONNECTION PHOTO CREDIT: Susan Babbitt DATE OF PHOTO: April, 1972 NEGATIVE FILED AT: CONNECTION. ETC.	OWNTED STATES DEPARTMENT OF THE INTERIOR NATIONAL PARK SERVICE Comme cticut NATIONAL REGISTER OF HISTORIC PLACES PROPERTY PHOTOGRAPH FORM (Type all entries - attach to or enclose with photograph) ENTRY NUMBER (Type all entries - attach to or enclose with photograph) NAME COMMON: Yantic Falls Area AND/OR HISTORIC: LOCATION STREET AND NUMBER: Yantic Street CODE CONNTY: Morwich STATE: Connecticut PHOTO CREDIT: Susan Babbitt DATE OF PHOTO: April, 1972 NEGATIVE FILED AT: Connecticut. Historical Commission, 51 Pratt Street, Hartford, Ct. PENTIFICATION	



N	UNITED STATES DEPARTMENT OF THE INTERIOR NATIONAL PARK SERVICE NATIONAL REGISTER OF HISTORIC PLACES			Connecticut County New Dondon		
	PROPERTY PHOTOGRAP	H FORM		FOR NPS USE OF		
				ENTRY NUMBER		
(Ty)	pe all entries - attach to or enc	lose with photo	ograph)	UN 28 1972	-	
. NAME				JUN ~ 0 13/2		
COMMON:	Yantic Falls Area					
AND/OR HIST	ORIC:	1.1.1	1ª pro			
LOCATION						
STREET AND	NUMBER:					
Yant	ic Street	A set of the set of the set	chille			
CITY OR TOW	N:	13				
Norw	i c h					
STATE:		CODE	COUN TY:		· _	
	ecticut	09	New	London		
. PHOTO REFE	RENCE					
PHOTO CRED	T: Susan Babbitt					
DATE OF PHO	April, 1972					
NEGATIVE FI						
Conne	ecticut Historical Comm	ission, 54	Pratt S	treet, Hartford, C	<u>t.</u>	
DENTIFICAT						
DESCRIBE V	IEW, DIRECTION, ETC.					
	r mill housing, just we n from sou thwest to nor		bridge	crossing Yantic Ri	ver.	



UNITED STATES DEPARTMENT OF THE INTERIOR NATIONAL PARK SERVICE NATIONAL REGISTER OF HISTORIC PLACES PROPERTY PHOTOGRAPH FORM (Type all entries - attach to or enclose with photograph)				STATE Connecticut County New London FOR NPS USE ONLY ENTRYONUMBER JUN & O 1972		
NAME		<u>.</u>				
COMMON: Yantic F	alls Area					
AND/OR HISTORIC:						
LOCATION			<u> </u>			
STREET AND NUMBER:						
Yantic Street						
CITY OR TOWN:	1					
Norwich					<u> </u>	
STATE:	C	DDE COUN			CO	
Connecticut PHOTO REFERENCE	I	<u>09 </u>	New Londor	າ	<u> </u>	
	n Babbitt					
	and the second secon	Ŕ		······································	_	
NEGATIVE FILED AT:						
Connecticut Histor	ical Commission, 5) Pratt	Street. H	lartford, Ct.		
IDENTIFICATION	LVGI COMMEDUATION	a	3			
DESCRIBE VIEW, DIRECTION	, ETC.					
Brick mill building	en bolew falls of	laken fr	om north .	to south.		
	52° DETOM TATTO®AT					
	go, Derow Tarroou					
	R2, DETOM TATT2.01					



	NATIONAL PARI	Connecticut COUNTY New London FOR NPS USE ON ENTRY NUMBER		
	ype all entries - attach to or	enclose with photograph)	JUN 2 8 1972	
. NAME				
COMMON:	Yantic Falls Ar	ea		
AND/OR HIS	TORIC:			
STREET AN	D NIMBER.			
	tic Street			
Mom	rich			
NOTW STATE:	rich	CODE COUNTY:		cc
STATE:		CODE	London	
STATE:	ecticut	CODE	London	
STATE: Conn	ecticut ERENCE	09 New	London	
STATE: Conn PHOTO REF	ecticut ERENCE DIT: Susan Babbit:	09 New	London	0]
STATE: Conn PHOTO REP PHOTO CRE	ecticut ERENCE DIT: Susan Babbit HOTO: April, 1972	09 New	London	
STATE: Comm PHOTO REF PHOTO CRE DATE OF PH NEGATIVE F	ecticut ERENCE DIT: Susan Babbit HOTO: April, 1972 FILED AT:	09 New		
STATE: Comm PHOTO REF PHOTO CRE DATE OF PH NEGATIVE F Connect 4 IDENTIFICA	ecticut ERENCE DIT: Susan Babbit HOTO: April, 1972 FILED AT: Sticut Historical Comm	09 New		
STATE: Conn PHOTO REF PHOTO CRE DATE OF PH NEGATIVE F Connec 4 IDENTIFICA DESCRIBE	ecticut ERENCE DIT: Susan Babbit HOTO: April, 1972 FILED AT: Sticut Historical Comp VIEW, DIRECTION, ETC.	t nission, 51 Pratt Str	eet, Hartford, Ct.	
STATE: Conn PHOTO REF PHOTO CRE DATE OF PH NEGATIVE F Connec 4 IDENTIFICA DESCRIBE	ecticut ERENCE DIT: Susan Babbit HOTO: April, 1972 FILED AT: Sticut Historical Comp VIEW, DIRECTION, ETC.	t nission, 51 Pratt Str	eet, Hartford, Ct.	01
STATE: Conn PHOTO REF PHOTO CRE DATE OF PH NEGATIVE F Connec 4 IDENTIFICA DESCRIBE	ecticut ERENCE DIT: Susan Babbit HOTO: April, 1972 FILED AT: Sticut Historical Comp VIEW, DIRECTION, ETC.	09 New	eet, Hartford, Ct.	
STATE: Conn PHOTO REF PHOTO CRE DATE OF PH NEGATIVE F Connec 4 IDENTIFICA DESCRIBE	ecticut ERENCE DIT: Susan Babbit HOTO: April, 1972 FILED AT: Sticut Historical Comp VIEW, DIRECTION, ETC.	t nission, 51 Pratt Str	eet, Hartford, Ct.	




UNITED STATES DEPARTMENT OF THE INTERIOR NATIONAL PARK SERVICE

NATIONAL REGISTER OF HISTORIC PLACES PROPERTY PHOTOGRAPH FORM

FOR NPS U	0	
RECIEVED	JAN 1 3	1976
		· · · · · · · ·

		SEE INSTRUCTIO	ONS IN <i>HOW TO</i> LL ENTRIES E					RMS	
Ð	NAME	Yantic Fa	alls Historic	Distric	:t				
	AND/OR COMM	10N							-
2	LOCAT	ION							
	CITY. TOWN	Norwich	VICINIT	Y OF		STATE Conne	cticut	COUNTY NO	w London
3	рното	REFERENCI	2						
1000	PHOTO CREDIT	Stephen J. Ra	liche			DATE OF PHOTO	Novemb	er 28,]	1975
	NEGATIVE FILE	DAT ticut Historica	1 Commission,	59 S.	Prospect	t St., Hart	ford, (Conn. 061	106
4	IDENTI	FICATION			3				
	DESCRIBE VIEV	V, DIRECTION, ETC. IF DIST	RICT, GIVE BUILDING N	AME & STR	EET			рното NO .	1
The	Falls of	the Yantic Riv	er, as viewed	from pe	edestria	n footbridg	e. The	falls fo	orm a

distinct visual boundary to the area, and are therefore used as a boundary to the GPO 892-454 National Register district. View east-southeast.



UNITED STATES DEPARTMENT OF THE INTERIOR NATIONAL PARK SERVICE

NATIONAL REGISTER OF HISTORIC PLACES PROPERTY PHOTOGRAPH FORM

FOR NPS USE	ONLY
RECIEVED	IN 1 3 1976
DATE ENTERE	D June 28, 1972

SEE INSTRUCTIONS IN HOW TO COMPLETE NATIONAL REGISTER FORMS TYPE ALL ENTRIES -- ENCLOSE WITH PHOTOGRAPH

1	N	A	N	11

HISTORIC

Yantic Falls Historic District

AND/OR COMMON

2	LOCATI	ON		
	CITY, TOWN	Norwich	VICINITY OF	STATE Connecticut COUNTY New London
3	рното	REFERENCE		
	PHOTO CREDIT	Stephen J. Raic	he	DATE OF PHOTO November 28, 1975
	NEGATIVE FILED	AT ticut Historical	Commission, 59 S.	Prospect St., Hartford, Conn. 06106
4	IDENTI	FICATION		
	DESCRIBE VIEW.	DIRECTION, ETC. IF DISTRIC	r, GIVE BUILDING NAME & STR	ет РНОТО NO. 2
				Mill buildings and Yantic River to

right(south), related mill housing to left(north). Steep hill behind(horth) of housing forms distinct visual boundary to district, as does hill in background of 892.454 view. View east



Form No. 10-301a (Rev. 10-74)	
UNITED STATES DEPARTMENT OF THE INTERIOR NATIONAL PARK SERVICE	FOR NPS USE ONLY
NATIONAL REGISTER OF HISTORIC PLACES PROPERTY PHOTOGRAPH FORM	RECIEVED JAN 1 3 1976 DATE ENTERED June 28, 1972
SEE INSTRUCTIONS IN HOW TO COMPLETE NATI TYPE ALL ENTRIES ENCLOSE WITH P	
NAME HISTORIC Yantic Falls Historic District	
CITY, TOWN NorwichVICINITY OF	STATE Connecticut COUNTY New London
BERTOREFERENCE PHOTO CREDIT Stephen J. Raiche	DATE OF PHOTO November 28, 1975
NEGATIVE FILED AT Connecticut Historical Commission, 59 S. Prospec	t St., Hartford, Conn. 06106
IDENTIFICATION	
DESCRIBE VIEW, DIRECTION, ETC. IF DISTRICT, GIVE BUILDING NAME & STREET Streetscape view: buildings on west side Yantic Street be	PHOTO NO. 3 tween Sachem Street and
the falls. These structures were possibly constructed by which occupied the mills. All are circa-1850 constructed.	one of the operating companies

showing buildings #236-238; #240-242; #244-246 Yantic Street.



> UNITED STATES DEPARTMENT OF THE INTERIOR NATIONAL PARK SERVICE

NATIONAL REGISTER OF HISTORIC PLACES PROPERTY PHOTOGRAPH FORM

FOR NPS US	
RECIEVED	JAN 1 3 1976
DATE ENTER	ED Que 23, 1972

SEE INSTRUCTIONS IN HOW TO COMPLETE NATIONAL REGISTER FORMS TYPE ALL ENTRIES -- ENCLOSE WITH PHOTOGRAPH

1 NAME

HISTORIC

Yantic Falls Historic District

AND/OR COMMON



LOCATION

CITY. TOWN Norwich

____VICINITY OF

STATE Connecticut COUNTY New Londor

3 PHOTO REFERENCE

PHOTO CREDIT Stephen J. Raiche


DATE OF PHOTO November 28, 1975

NEGATIVE FILED AT

Connecticut Historical Commission, 59 S. Prospect St., Hartford, Conn. 06106

4 IDENTIFICATION

DESCRIBE VIEW, DIRECTION. ETC. IF DISTRICT. GIVE BUILDING NAME & STREET mill building, south side Yantic Street. Presently occupied by light industrial use. View southwest.



UNITED STATES DEPARTMENT OF THE INTERIOR NATIONAL PARK SERVICE

NATIONAL REGISTER OF HISTORIC PLACES PROPERTY PHOTOGRAPH FORM

Presently occupied by light industrial use. View southwest.

FOR NPS US	SEONLY
RECIEVED	JAN 1 3 1976
ATE ENTE	RED June 28, 1973

SEE INSTRUCTIONS IN HOW TO COMPLETE NATIONAL REGISTER FORMS TYPE ALL ENTRIES -- ENCLOSE WITH PHOTOGRAPH

1	NAME			
	HISTORIC	Yantic F	alls Historic District	
<u> </u>	AND/OR COMM	ON		
2	LOCATI	ON		
	CITY. TOWN	Norwich	VICINITY OF	STATE Connecticut COUNTY New Londor
3	РНОТО	REFERENC	Е	
	PHOTO CREDIT	Stephen J. R	aiche	DATE OF PHOTO November 28, 1975
	NEGATIVE FILED	ticut Historic	al Commission, 59 S. Pro	ospect St., Hartford, Conn. 06106
4	IDENTI	FICATION	· · · · · · · · · · · · · · · · · · ·	
-12 ¹	DESCRIBE VIEW	DIRECTION, ETC. IF DIS	TRICT, GIVE BUILDING NAME & STREET	рното NO . 5
st	one mill b	nilding, south	side Yantic Street. ad:	jacent en west te mill in photo #4.



:


UNITED STATES DEPARTMENT OF THE INTERIOR NATIONAL PARK SERVICE

NATIONAL REGISTER OF HISTORIC PLACES PROPERTY PHOTOGRAPH FORM

RECIEVED	JAN 1 3 1976
	D June 28, 1972

SEE INSTRUCTIONS IN HOW TO COMPLETE NATIONAL REGISTER FORMS TYPE ALL ENTRIES -- ENCLOSE WITH PHOTOGRAPH

1	NAME			
	HISTORIC	Yentic Fa	lls Historic District	
	AND/OR COMM	ON		· · · · · ·
2	LOCATI	ION		
	CITY, TOWN	Norwich	VICINITY OF	STATE Connecticut COUNTY New London
3	рното	REFERENCE		
	PHOTO CREDIT	Stephen J. Ra	iche	DATE OF PHOTO November 28, 1975
	NEGATIVE FILED	ticut Historica	1 Commission, 59 S. Pro	ospect St., Hartford, Conn. 06106
4	IDENTI	FICATION		
	DESCRIBE VIEW	, DIRECTION, ETC. IF DIST	RICT, GIVE BUILDING NAME & STREET	РНОТО NO. 6
F	edestrian ridge Comp	footbridge acro	ss Y _a ntic River at fal 1.).Falls are to left (e	ls. Bridge built 1904 by Berlin ast)in this view. View south.
	· ·	•		GP0 892-45



Form No. 10-301a (Rev. 10-74) UNITED STATES DEPARTMENT OF THE INTERIOR FOR NPS USE ONLY NATIONAL PARK SERVICE RECIEVED JAN 1 3 1976 NATIONAL REGISTER OF HISTORIC PLACES **PROPERTY PHOTOGRAPH FORM** DATE ENTERED June 2 SEE INSTRUCTIONS IN HOW TO COMPLETE NATIONAL REGISTER FORMS **TYPE ALL ENTRIES -- ENCLOSE WITH PHOTOGRAPH** NAME Yantic Falls Historic District HISTORIC AND/OR COMMON **LOCATION** STATE Connecticut COUNTY New Londo Norwich VICINITY OF CITY, TOWN **PHOTO REFERENCE** DATE OF PHOTO November 28, 1975 Stephen J. Raiche PHOTO CREDIT NEGATIVE FILED AT Connecticut Historical Commission, 59 S. Prospect St., Hartford, Conn. 06106 **IDENTIFICATION** DESCRIBE VIEW, DIRECTION, ETC. IF DISTRICT, GIVE BUILDING NAME & STREET PHOTO NO. Bridge carrying main line of Central Vermont Railroad across Yantic River, immediately west of falls and pedestrian footbridge. Latter bridge shows in foreground of view.

GPO 892.4!

View north.



Form	No. 10-301a
(Rev.	10-74)

UNITED STATES DEPARTMENT OF THE INTERIOR NATIONAL PARK SERVICE

NATIONAL REGISTER OF HISTORIC PLACES PROPERTY PHOTOGRAPH FORM

FOR NPS I	JSE ONLY			
RECIEVED	JAN 1	3 1976		
DATE ENT	ERED One	~28	1972	

SEE INSTRUCTIONS IN HOW TO COMPLETE NATIONAL REGISTER FORMS TYPE ALL ENTRIES -- ENCLOSE WITH PHOTOGRAPH

81 	NAME	•
--------	------	---

HISTORIC

Yantic Falls Historic District

AND/OR COMMON



LOCATION

CITY, TOWN

Norwich

____VICINITY OF

STATE Connecticut COUNTY New Londo

PHOTO REFERENCE

PHOTO CREDIT Stephen J. Raiche

DATE OF PHOTO November 28, 1975

NEGATIVE FILED AT

Connecticut Historical Commission, 59 S. Prospect St., Hartford, Conn. 06106



DESCRIBE VIEW. DIRECTION. ETC. IF DISTRICT. GIVE BUILDING NAME & STREET Streetscape view: #5 and #13 Sherman Street, view northwest. Structure at #13(gambrel roof) is possibly the earliest building in district and pre-dates construction of mills and related housing. GP0 892-41



> UNITED STATES DEPARTMENT OF THE INTERIOR NATIONAL PARK SERVICE

NATIONAL REGISTER OF HISTORIC PLACES PROPERTY PHOTOGRAPH FORM

FOR N	SUSE (ONLY			
DECIE	ved J	AN 1 3	3 1976		
RELIE					
DATE	NTERED	Jun	e 28	191	72

SEE INSTRUCTIONS IN HOW TO COMPLETE NATIONAL REGISTER FORMS TYPE ALL ENTRIES -- ENCLOSE WITH PHOTOGRAPH

1	NAME
	HISTORIC

Yantic Falls Historic District

AND/OR COMMON

LOCATION

CITY, TOWN

Norwich

VICINITY OF

STATE Connecticut COUNTY New London



PHOTO REFERENCE

PHOTO CREDIT Stephen J. Raiche

DATE OF PHOTO November 28, 1975

NEGATIVE FILED AT

Connecticut Historical Commission, 59 S. Prospect St., Hartford, Conn. 06106

IDENTIFICATION

DESCRIBE VIEW, DIRECTION, ETC. IF DISTRICT, GIVE BUILDING NAME & STREET

PHOTO NO. 9

#14 and #16 Sherman Street, two companion double houses. Both were identical as constructed but are subsequently altered. Possibly mill related. View northwest. Construction date and builder have not been verified.



UNITED STATES DEPARTMENT OF THE INTERIOR NATIONAL PARK SERVICE

NATIONAL REGISTER OF HISTORIC PLACES PROPERTY PHOTOGRAPH FORM

FOR NPS USI	ONLY		
RECIEVED	AN 1 3 19	76	
DATE ENTERI	D Qune	28,197	2

SEE INSTRUCTIONS IN HOW TO COMPLETE NATIONAL REGISTER FORMS TYPE ALL ENTRIES -- ENCLOSE WITH PHOTOGRAPH

I NAME			
HISTORIC	Yantic Fa	lls Historic	District

AND/OR COMMON

2	LOCATI	ON Norwich	VICINITY OF	STATE Connection	t COUNTY New London
3	PHOTO REFERENCE PHOTO CREDIT Stephen J. Raiche		DATE OF PHOTO NOVE	DATE OF PHOTO November 28, 1975	
	NEGATIVE FILED AT Connecticut Historical Commission, 59 S. Prospect St., Hartford,				, Conn. 06106
4		FICATION	STRICT, GIVE BUILDING NAME & STREET		рното NO. 10

Tantie Street row housing, containing six dwelling write. Constructed in the mid-19th contury, this structure was for use by mill workers. Bate and builder have hot been verified. View east.



> UNITED STATES DEPARTMENT OF THE INTERIOR NATIONAL PARK SERVICE

NATIONAL REGISTER OF HISTORIC PLACES PROPERTY PHOTOGRAPH FORM

FOR NPS USE ONLY RECIEVED JAN 1 3 1976 DATE ENTERED June 28, 1972

SEE INSTRUCTIONS IN HOW TO COMPLETE NATIONAL REGISTER FORMS TYPE ALL ENTRIES -- ENCLOSE WITH PHOTOGRAPH

1 NAME

HISTORIC

Yantic Falls Historic District

AND/OR COMMON

IDENTIFICATION

DESCRIBE VIEW, DIRECTION, ETC. IF DISTRICT, GIVE BUILDING NAME & STREET

PHOTO NO. 11

#225 Yantic Street, unique setting of this structure renders it important to character of the district. It is located at point where Yantic Street makes right-angle turn to east. Structure is visually prominent, especially as placed on high foundations 892.454 View northeast.