


```
Schech's Mill
Vicinity of Sheldon, Minn.
Robert M. Frame III
                      JAN 3 1 1978
1976
Minnesota Historical Society, 690
  Cedar Street, St. Paul, Minn.
Facing Southwest (Building's East
Elevation)
               AUG 29 1977
01719 - 8
               Honston Co
   197
```




Vicinity of Sheldon, Minn. Robert M. Frame III AUG 29 1977 1976 Minnesota Historical Society, 690 Cedar Street, St. Paul, Minn. Interior, First Floor (View of grinding floor and millstones 01718-2


207 Honoton Co.

Schech's Mill

JAN 3 1 1978



Schech's Mill Vicinity of Sheldon, Minn. Robert M. Frame III JAN 3 1 1978 1976 Minnesota Historical Society, 690 Cedar Street, St. Paul, Minn. Interior of Second Floor, View of Purifiers 01718-14 AUG 29 1977 3 of 7 Houston Co.



Schech's Mill vicinity of Sheldon, Minnesota Robert M. Frame III JAN 3 1 1978 1976 Minnesota Historical Society, 690 Cedar Street, St. Paul, Minnesota Hay barn and silo to southeast of mill. Facing east 1/01719 497 Honoton Co.



Schech's Mill vicinity of Sheldon, Minnesota Robert M. Frame III JAN 3 1 1978 1976 Minnesota Historical Society, 690 Cedar Street, St. Paul, Minn.


1896 swine barn complex to west of mill. Facing north. 20A/01718

5 of 7 Joveton Co.



Schech's Mill Vicinity of Sheldon, Minnesota Robert M. Frame III JAN 3 1 1978 1976 Minnesota Historical Society, 690 Cedar Street, St. Paul, Minnesota 1922 concrete dam to southeast of

mill. Facing southeast of 9/01719



Schech's Mill Vicinity of Sheldon, Minn. Robert M. Frame III JAN 3 1 1978 1976 Minnesota Historical Society, 690 Cedar Street, St. Paul, Minn. Facing North (Building's south elevation AUG 29 1977 01718-19 707 Honation Co.