


HIMITED STATES DEPARTMENT OF THE INTERIOR Form No. 10-301-NATIONAL PARK SERVICE Georgia (7/72)COUNTY NATIONAL REGISTER OF HISTORIC PLACES Fult on PROPERTY PHOTOGRAPH FORM FOR NPS LISE ONLY ENTRY NUMBER DATE (Type all entries - attach to or enclose with photograph) S MAY 1 3 1976 z 1. NAME 0 Piedmont Park COMMON: AND/ORHISTORIC: Grounds of Cotton States and International Exposition 2. LOCATION STREET AND NUMBER: Area bounded on the south by Tenth Street; on the east by O the Southern Railway line; north and west by Piedmont Road \rightarrow CITY OR TOWN: œ Atlanta COUNTY: CODE _ STATE: CODE 121 13 Fulton Georgia S PHOTO REFERENCE z David Kaminsky PHOTO CREDIT: DATE OF PHOTO: October 1974 ш NEGATIVE FILED AT: Department of Natural Resources ш IDENTIFICATION S DESCRIBE VIEW, DIRECTION, ETC. Bridge between Piedmont Park and Park Drive

STATE



STATE UNITED STATES DEPARTMENT OF THE INTERIOR Form No. 10-301a Georgia NATIONAL PARK SERVICE (7/72)COUNTY NATIONAL REGISTER OF HISTORIC PLACES Fulton. PROPERTY PHOTOGRAPH FORM FOR NPS USE ONLY ENTRY NUMBER DATE (Type all entries - attach to or enclose with photograph) 5 MAY 1 3 1976 Z INAME Piedmont Park 0 COMMON: AND/OR HISTORIC: Grounds of Cotton States and International Exposition LOCATION Area bounded on the south by Tenth Street; on the east by STREET AND NUMBER: U the Southern Railway line; north and west by Piedmont Road CITY OR TOWN: 2 Atla nta COUNTY: STATE: CODE CODE 12113 Fulton. Georgia PHOTO REFERENCE David Kaminsky PHOTO CREDIT: October 1974 DATE OF PHOTO: ш NEGATIVE FILED AT: Department of Natural Resources ш 4. IDENTIFICATION DESCRIBE VIEW, DIRECTION, ETC. Bandstand



Form No. 10-301a (7/72)

UNITED STATES DEPARTMENT OF THE INTERIOR NATIONAL PARK SERVICE

STATE

Fulton

Georgia COUNTY

NATIONAL REGISTER OF HISTORIC PLACES

PROPERTY PHOTOGRAPH FORM

FOR NPS USE ONLY

(Type all entries - attach to or enclose with photograph)			tooranh)	ENTRY NUMBER	DATE
			ograpii)	MAY 1 3 1976	
I. NAME					
соммом: Piedi	mont Park		,		
AND/OR HISTORIC:	Grounds of Cotton Sta	tes and	Internatio	nal Exposition	
2. LOCATION				1. 88.1.1.2.2.2	
STREET AND NUMB	er: Area bounded on th	e soutl	hy Tenth	Street: on the o	act be
the Souther	rn Railway line; north	and was	t by lenen i	orreer, ou the e	ast by
CITY OR TOWN:	• • • • • • • • • • • • • • • • • • •	am. we	- Dy FIGUIII	ont koad	
Atlanta				51119	0
STATE:		CODE	COUNTY:	Janka de la companya dela companya dela companya dela companya de la companya dela companya de la companya dela companya de la companya dela companya de la companya dela companya de la companya dela co	(60)
Georgia		13	Fulton		4
3. PHOTO REFERENC	CE ,			RECEIVED	
PHOTO CREDIT:	David Kaminsky			RECE	44
DATE OF PHOTO:	October 1974			- 45	1912
NEGATIVE FILED A	T:			DECI	
	Department of Natural	Resour	ces	710	NAL
4. IDENTIFICATION				DEC 13	15%
DESCRIBE VIEW.	DIRECTION, ETC.			RE	-

View north across the lake



Form No. 10-301a (7/72)

S

UNITED STATES DEPARTMENT OF THE INTERIOR NATIONAL PARK SERVICE

NATIONAL REGISTER OF HISTORIC PLACES

PROPERTY PHOTOGRAPH FORM

(Type all entries - attach to or enclose with photograph)

Georgia

COUNTY
Fulton

FOR NPS USE ONLY
ENTRY NUMBER DATE

			MAI 1 35 10/0	
NAME				
COMMON:	Piedmont Park			
AND/OR HISTOR	ic: Grounds of Cotton	States and Interna	tional Expedition	
LOCATION			erount naposition	
STREET AND NU	Area bounded on		Street; on the east h and west by Piedmo	
CITY OR TOWN:			and west by Fledike	mt Ka.
	Atlanta			
STATE:		CODE COUNTY:		CODE
	Georgia	1.3	Fulton	101
PHOTO REFERI	ENCE		733	
PHOTO CREDIT:	Atlanta Urban Desi	ian Commission		V3
DATE OF PHOTO		- 944 MANAGEMENT 1111 1111	137 118	A
DATE OF PHOTO	o: 1969		OF CLIVE 19	A T
	D: 1969	esign Commission	RECEIVED 197	A


#4 48

Stone urns and steps from Cotton States Exposition



Prédmont Park Dazelo

NPS Nu	ber	· ·
Title:	Gredmont for	4
	Juston Co, La	
Loa.	Hazelo	-
-		_



STATE Form No. 10-301a UNITED STATES DEPARTMENT OF THE INTERIOR NATIONAL PARK SERVICE (7/72)Georgia COUNTY NATIONAL REGISTER OF HISTORIC PLACES Fult on PROPERTY PHOTOGRAPH FORM FOR NPS USE ONLY ENTRY NUMBER DATE (Type all entries - attach to or enclose with photograph) S MAY 1 3 1976 Z NAME 0 Piedmont Park COMMON: Grounds of Cotton States and International Exposition AND/OR HISTORIC: 2. LOCATION STREET AND NUMBER: Area bounded on the south by Tenth Street; on the east by C the Southern Railway line; north and west by Piedmont Road \Rightarrow CITY OR TOWN: 2 Atlanta -STATE: COUNTY: CODE CODE RECEIVED Georgia Fulton 13 S PHOTO REFERENCE z DEC 16 1974 David Kaminsky PHOTO CREDIT: October 1974 DATE OF PHOTO: NATIONAL ш NEGATIVE FILED AT: REGISTER Department of Natural Resources ш 4. IDENTIFICATION S DESCRIBE VIEW, DIRECTION, ETC. Garden



STATE UNITED STATES DEPARTMENT OF THE INTERIOR Form No. 10-301a Georgia NATIONAL PARK SERVICE (7/72)COUNTY NATIONAL REGISTER OF HISTORIC PLACES Fulton PROPERTY PHOTOGRAPH FORM FOR NPS USE ONLY **ENTRY NUMBER** DATE (Type all entries - attach to or enclose with photograph) S MAY 1 3 1976 Z 1. NAME 0 COMMON: Piedmont Park AND/OR HISTORIC: Grounds of Cotton States and International Exposition LOCATION STREET AND NUMBER: Area bounded on the south by Tenth Street; on the east by C the Southern Railway line; north and west by Piedmont Road CITY OR TOWN: 200 Atlanta COUNTY: -STATE: CODE CODE S Georgia 13 Fulton *'a*lo 1 3. PHOTO REFERENCE Z PHOTO CREDIT: Atlanta Urban Design Commission DATE OF PHOTO: 1969 ш NEGATIVE FILED AT: Atlanta Urban Design Commission City Hall, Atlanta ш NATIONAL 4. IDENTIFICATION REGISTIE DESCRIBE VIEW, DIRECTION, ETC. General View



Form No. 10-301a (Rev. 10-74)

UNITED STATES DEPARTMENT OF THE INTERIOR NATIONAL PARK SERVICE

NATIONAL REGISTER OF HISTORIC PLACES PROPERTY PHOTOGRAPH FORM

RECIEVED DEC 1 9 1975

DATE ENTERED MAY 1 3 1976

SEE INSTRUCTIONS IN HOW TO COMPLETE NATIONAL REGISTER FORMS

TYPE ALL ENTRIES -- ENCLOSE WITH PHOTOGRAPH

1 NAME

HISTORIC

Piedmont Park

AND/OR COMMON

2 LOCATION

CITY, TOWN

Atlanta

___VICINITY OF

Georgia STATE

Fulton

3 PHOTO REFERENCE

PHOTO CREDIT David J. Kaminsky

DATE OF PHOTO

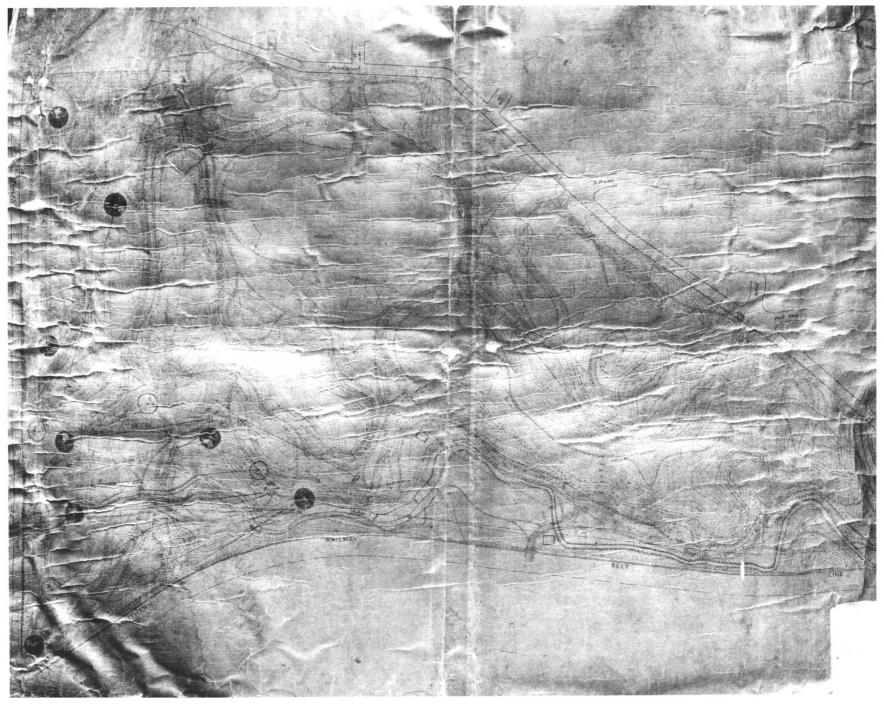
NEGATIVE FILED AT Dept. of Natural Resources

December 1975

4 IDENTIFICATION

DESCRIBE VIEW, DIRECTION, ETC. IF DISTRICT, GIVE BUILDING NAME & STREET

Piedmont Driving Club main building; photographer looking east across Piedmont Road.



Form No. 10-301 (Rev. 10-74)

UNITED STATES DEPARTMENT OF THE INTERIOR
NATIONAL PARK SERVICE

NATIONAL REGISTER OF HISTORIC PLACES PROPERTY MAP FORM FOR NPS USE ONLY

RECEIVED DEC 1 9 1975

DATE ENTERED MAY 1 3 1976

SEE INSTRUCTIONS IN HOW TO COMPLETE NATIONAL REGISTER FORMS

TYPE ALL ENTRIES -- ENCLOSE WITH MAP

1 NAME

HISTORIC Piedmont Park

AND/OR COMMON

2 LOCATION

SCALE

CITY, TOWN ATlanta

VICINITY OF

COUNTY Fulton state Georgia

3 MAP REFERENCE

SOURCE Frederick L. Olmsted

(illegible)

(Photograph taken By D. J. Kaminsky, 12-15-75)

DATE 1900 or 1910

(illegible)

4 REQUIREMENTS

TO BE INCLUDED ON ALL MAPS

- 1. PROPERTY BOUNDARIES
 2. NORTH ARROW
- 3. UTM REFERENCES

INT:2427-74