
United States Department of the Interior

National Park Service

National Register of Historic Places Registration Form



This form is for use in nominating or requesting determinations for individual properties and districts. See instructions in How to Complete the National Register of Historic Places Registration Form (National Register Bulletin 16A). Complete each item by marking "x" in the appropriate box or by entering the information requested. If any item does not apply to the property being documented, enter "N/A" for "not applicable." For functions, architectural classification, materials, and areas of significance, enter only categories and subcategories from the instructions. Place additional entries and narrative items on continuation sheets (NPS Form 10-900a). Use a typewriter, word processor, or computer, to complete all items. 1. Name of Property Hershey, Peter L. & Emma, Homestead Historic name Other names/site number Hershey Homestead, Hershey Ranch 2. Location 33514 Mount Tahoma Canyon Road street & number not for publication

Ashford city or town vicinity Washington WA county Pierce 053 code zip code State code 3. State/Federal Agency Certification As the designated authority under the National Historic Preservation Act of 1986, as amended, I hereby certify that this X nomination ___ request for determination of eligibility meets the documentation standards for registering properties in the National Register of Historic Places and meets the procedural and professional requirements set forth in 36 CFR Part 60. In my opinion, the property X meets does not meet the National Register criteria. I recommend that this property be considered significant ___ nationally ___ statewide **X** locally. (__ See continuation sheet for additional comments.) 6.27.07 Signature of certifying official/Title WASHINGTON STATE HISTORIC PRESERVATION OFFICE State or Federal agency and bureau In my opinion, the property meets does not meet the National Register criteria. (See continuation sheet for additional comments.) Signature of certifying official/Title State or Federal agency and bureau 4. National Park Service Certification Date of Action I, hereby certify that this property is: entered in the National Register. See continuation sheet determined eligible for the National Register. See continuation sheet determined not eligible for the National Register. removed from the National Register. other (explain:) _

Ownership of Property (Check as many boxes as apply) x private	Category of Property (Check only one box X building(s)	(De		eviously listed	ithin Prope I resources in entributing	
public-local	district		1		Ū	buildings
public-State	site					sites
public-Federal	structure			/· /···		structure:
	object					objects
			1		0	Total
Name of related multiple property lis (Enter "N/A" if property is not part of a mi	ting: ultiple property listing.)			ibuting resc onal Registe	ources prev er	iously
N/A			None			
6. Functions or Use						
Historic Functions (Enter categories from instructions)			nt Functior categories from	is om instruction	ıs)	
DOMESTIC: Single dwelling		VAC	ANT/NC	T IN USE		
7. Description			***************************************			
Architectural Classification (Enter categories from instructions)		Materi (Enter d		om instruction	ns)	
OTHER: Log Cabin		founda	ation <u>Co</u>	oncrete		
		walls	WOOD:	Log		
		roof	METAI	: Aluminu		
		other				
		0.1101				

PIERCE COUNTY, WA

Page 2 of 4

(Describe the historic and current condition of the property.)

PETER L. & EMMA HERSHEY HOMESTEAD

SEE CONTINUATION SHEET

PETE	R L. & EMMA HERSHEY HOMESTEAD	PIERCE COUNTY, WA	Page 3 of 4
. State	ement of Significance		
	able National Register Criteria	Areas of Significance	
(Mark ") property	x" in one or more boxes for the criteria qualifying the	(Enter categories from instruct	tions)
	onal Register listing.)	ARCHITECTURE	
Α	Property is associated with events that have		
	made a significant contribution to the broad patterns		
	of our history.		
В	Property is associated with the lives of persons		
	significant in our past.	-	
хс	Property embodies the distinctive characteristics		
	of a type, period, or method of construction or	Period of Significance	
	represents the work of a master, or possesses high artistic values, or represents a significant	-	
	and distinguishable entity whose components lack	1886 - 1924	
	individual distinction.		•
D	Property has yielded, or is likely to yield,		
	information important in prehistory or history.		
	a Considerations	Significant Dates	
(Mark "x	" in all the boxes that apply.)	1886	
Propert	ty is:		
		White public and the second of	and the second s
A	owed by a religious institution or used for religious purposes.		
	rengious purposes.	Significant Person	
В	removed from its original location.	(Complete if Criterion B is mar	ked above)
c	a birthplace or grave.		
	2 2P. 200 0. 3. 200 .	Cultural Affiliation	
D	a cemetery.		
=	a reconstructed building, object, or structure.		
	a 1000/100 doi:00 ballating, object, or structure.		
F	a commemorative property.	Architect/Builder	
G	less than 50 years old or achieving significance		
	within the past 50 years.	Hershey, Peter L. (build	er)
	mami dio paot oo jouro.		
	ve Statement of Significance		
	the significance of the property.) SEE CONTINUA	ATION SHEET	
	or Bibliographical References		
Bibliog (Cite the	graphy books, articles, and other sources used in preparing this forr	m.) SEE CONTINUATION SHEET	
•			
	us documentation on file (NPS):	Primary location of addit	
	preliminary determination of individual listing	State Historic Prese	
	(36 CFR 67) has been requested previously listed in the National Register	Other State agency Federal agency	1
	previously determined eligible by the National	X Local government	
	Register	University	
	designated a National Historic Landmark	Other	
	#	Name of repository:	
	recorded by Historic American Engineering		

l0. Geographical	Data
Acreage of Prope	rty Less than One Acre
JTM References Place additional UTI 1 10 5 Zone Eas Zone Eas	4 4 1 4 1 1 1 1 1 1
/erbal Boundary	Description
Describe the boundar	See continuation sheet.
Boundary Justific	
Explain why the boun	daries were selected.) See continuation sheet.
11. Form Prepared	d By
name/title	Deborah Clark Crosetto, General Manager
organization	Elk Haven Management Company date 12/07/06 (revised 1/07 - DAHP)
treet & number	33514 Mount Tahoma Canyon Road telephone 360-569-2897
ity or town	Ashford state WA zip code 98304
Additional Docum	nentation ems with the completed form:
Continuation She	ets
A USGS m	nap (7.5 or 15 minute series) indicating the property's location. map for historic districts and properties having large acreage or numerous resources.
A USGS m	
A USGS m A Sketch r Photographs	
A USGS m A Sketch i Photographs Representa	map for historic districts and properties having large acreage or numerous resources.
A Sketch in Photographs Representa Additional items Check with the SHPC	map for historic districts and properties having large acreage or numerous resources. ative black and white photographs of the property.
A USGS m A Sketch i Photographs Represente Additional items Check with the SHPC	map for historic districts and properties having large acreage or numerous resources. ative black and white photographs of the property. O or FPO for any additional items.)
A USGS m A Sketch i Photographs Representa Additional items Check with the SHPC	map for historic districts and properties having large acreage or numerous resources. ative black and white photographs of the property. O or FPO for any additional items.) (Complete this item at the request of the SHPO or FPO.)

Page 4 of 4

PETER L. & EMMA HERSHEY HOMESTEAD PIERCE COUNTY, WA

National Register of Historic Places Continuation Sheet - PET

PETER L. & EMMA HERSHEY HOMESTEAD PIERCE COUNTY, WASHINGTON

Section number	7	Page 1 of 3
----------------	---	-------------

Narrative Description

Located in the Succotash Valley, in Pierce County, Washington near the base of Mt. Rainer, the Peter L. Hershey Homestead is a $1\frac{1}{2}$ -story hewn log house. Constructed c.1886 the house is located on the outskirts of the community of Ashford. The log home sits adjacent to Mount Tahoma Canyon Road facing north.

The formal "hall-and-parlor" style house has a side facing gable roof, with exposed round log rafter tails. The roof is sheathed in aluminum and covers the original cedar shakes. The 31'6'' X 19'6'' log house rest directly on the ground and appears not to have any foundation stumps or stones. As a result the sill logs are rotten causing the dwelling to slump.

The exterior walls are constructed of round logs, hewn on the inside elevations. The logs are approximately 12" in diameter and are chinked with small wooden strips and concrete. The cabin corners are boxed (no overhang) and the logs are hewn and square notched. The gable ends are covered with rows of coursed cedar shingles.

The main façade has symmetrical fenestration. Centered is an ornate ½ light entry door. Reportedly hand crafted, the upper glass portion is divided into twelve panes. Above is a small square window at the second floor level. Flanking the door on each side, is a pair of wood, two-over-two double hung windows. At the second floor level, are rectangular windows matching the width of the 1st story windows. The openings have two-pane sliding wood sashes.

On the east and west facades are matching windows. Centered on the facades, at the first floor level are two-over-two double hung wood windows. Above at the second floor level is a small rectangular window with fixed three-pane sash. The rear/south façade is asymmetrical. To the west on the first floor is a pair of wood double hung two-over-two windows. Adjacent to this on the east side is a small fixed pen window. The east portion of the façade has a simple rectangular opening, originally access to a rear wing. Currently a simple board & batten style door covers the opening. At the second floor level are two small rectangular multi-pane wood sashes. All windows and doors have simple unadorned wooden surrounds.

National Register of Historic Places Continuation Sheet - PFT

PETER L. & EMMA HERSHEY HOMESTEAD PIERCE COUNTY, WASHINGTON

Section number	 Page 2 of 3		

Per historic images a covered porch extended the fill length of the main façade and around the west side. To the rear northwest corner was a one story gable roof ell, most likely housing kitchen and storage facilities. It is not know when the rear ell, and/or porch were removed.

Inside a traditional hall and parlor floor plan is found. Via the main entry door, a central staircase divides the two rooms on the first floor. To the west was the formal parlor, as evidenced by a slightly more ornate window and door surrounds which utilized smooth faced patera blocks in the upper corners of the millwork. Centered in the room is a small chimney to accommodate the wood stove. The chimney pierces the open ceiling/floor joists and rests on 2"x12" studs. Per evidence in the ceiling (of a round hole), the chimney serves as a replacement for an early chimney.

To the east was the hall, which served as an informal family space. Today evidence of a later conversion to a kitchen space is found with a pantry area under the stairs, a wall mounted sink and a bead board cabinet in the main room. Exposed electrical wires are visible running along the ceiling. Via the main entry door, the stairwell rises straight to the second floor. The stairs are simple in design and have a rectangular wooden banisters. Walls of the enclosed stairwell are single panel 1"x12" boards laid edge to edge.

Upstairs are four bedrooms, two rooms on each side of the staircase. Each room has low floor level windows and pitched/slopped walls that follow the roof line. The rooms are divided by single panel 1"x12" boards laid edge to edge. No doors are found on the bedroom openings.

All rooms have full 8' ceilings except the pantry. Downstairs the floors are finished fir 3 ½" tongue and groove boards in the parlor, and 6 ¾" boards covered with linoleum in the hall. Inside the cabin, the logs are hewn to a flat surface to allow for formal wall finishes. Today a variety of coverings are found in each of the rooms. The kitchen/dining room walls are paneled with floor to ceiling length cedar shakes for insulation and papered to keep out drafts. The formal parlor walls have remains of remains of decorative wallpaper and lack the cedar shakes for added insulation.

National Register of Historic Places Continuation Sheet - PFT

PETER L. & EMMA HERSHEY HOMESTEAD PIERCE COUNTY, WASHINGTON

Section number	 Page 3 of 3		

Surrounding the home are the remaining original fruit trees that still produce three kinds of apple, two kinds of pear, and crabapples. The landscape is a large open field with views of the mountains beyond, for the most part unchanged from the time of the Hershey's. The Mount Tahoma Canyon Road that passes by the house, originally named the P.L. Hershey Road. It was the first county wagon road built in the valley due to Hershey's efforts. A newer home lies just south of the homestead off the southwest corner of the house.

NPS Form 10-900a (Rev. 8-86)

United States Department of the InteriorNational Park Service

National Register of Historic Places Continuation Sheet - PET

PETER & EMMA HERSHEY HOMESTEAD PIERCE COUNTY, WASHINGTON

Statement of Significance

The Peter and Emma Hershey Homestead is historically significant under criterion C as a property that embodies the distinctive characteristics of its type, period and method of construction. Constructed circa 1886, the hewn log cabin is the only remaining pioneer log cabin in the Nisqually Valley. The period of significance for the homestead begins in 1886, the date of construction, and ends in 1924, the date Peter Hershey passed away. Peter L. Hershey and his family were one of the many pioneers that participated in the great western migration to settle the American West.

The Hershey family traces its roots to Switzerland. Peter's third great grandfather, a member of the Swiss Mennonite sect, had emigrated from Switzerland to a Pennsylvania Colony in the early 1700's to escape religious persecution. Eventually, his great grandfather moved to Ontario, Canada to obtain land. Peter was born in Canada on October 28, 1835 (some records indicate 1836). As was the custom, when it came time for Peter to marry, he found his bride in a Mennonite community. Peter, then age 26, meet and married Emma Amelia Wiltsey of New York on October 11, 1861. Emma was ten years his junior.

The newly married couple traveled by covered wagon to Michigan where they first settled. Unhappy with Michigan, they resettled to Nebraska. However, Nebraska's harsh climate proved difficult for the young family, who by now had grown to five children, four girls and one boys. Like many, the promise of fertile land on the west coast was too hard to turn down for enterprising men, and Peter Hershey turned his attention to the Washington Territory.

By then, Peter was reaching the age of 50. The communities of Seattle, Tacoma, and Spokane, along with hundreds of other small towns had been firmly established. By 1880 the population of the future state had reached 75,000. In the next decade, aided by the completion of the Northern Pacific Railroad in 1883, the population swelled to 350,000.

At the time the railroad companies had launched a massive advertising campaign designed to ignite an exodus from the East and invent markets out of vacant soil and big sky. The railroad companies had much to gain. Not only would the newly

National Register of Historic Places Continuation Sheet - PET

PETER & EMMA HERSHEY HOMESTEAD PIERCE COUNTY, WASHINGTON

established businesses use the railroad lines for shipping and transportation, the railroads were allowed to sell the thousands of acres of property that they had acquired free of charge on either side of its right-of-way. This was done in order for the railroad companies to raise money to finance construction by selling these tracts of land to settlers and timber companies.

After first coming to Tacoma, in 1884 Peter Hershey purchased 80-acres from the Northern Pacific Railroad Company. At the time Peter was age 49. He traveled to the site with his wife and five of his six children (Zina E. - born 1868, age 16; Bertha Mae - born 1871, age 13; Nettie Violet - born 1874, age 10; Max Hamilton -born 1876, age 8; and John Rainer - born 1884) ranging in age from 16 to a newborn.

Hershey and another settler, James Kernahan, were the earliest known settlers to homestead the Nisqually Valley then known then as the Succotash Valley. The Kernahan family was a nearby neighbor of the Hershey's, with their property located just west of the Hershey homestead. The area they settled was much talked about by investors and land conservationists. As early as 1870 hiking and backpacking activities had begun on Mt. Rainier and preliminary discussions had begun with the idea to turn the area into some type of park.

James Longmire, who discovered the mineral springs in what is now Mount Rainier National Park in 1883, established the first resort (Longmire Mineral Springs Resort) in the area in 1890. Kernahan and Native American guide called "Indian Henry" provided tourist accommodations as rest stops for the Longmire Pack Train on its way to the resort.

With his Mennonite roots, Hershey still considered himself a subsistence farmer. At first Hershey built a simple log structure (just south of the nominated property). A new larger house soon followed circa 1886. The one-and-a-half story hewn log cabin featured a wrap-around porch and a one-story rear wing. To the west of the house Hershey built a large barn. Also established was a fruit orchard, today 19 trees survive.

In time the Hershey homestead became a community gathering place. In the fall neighbors and friends helped gather apples from the orchard which were pressed into cider. There are still 19 fruit trees living and producing fruit at the homestead.

National Register of Historic Places Continuation Sheet - PET

PETER & EMMA HERSHEY HOMESTEAD PIERCE COUNTY, WASHINGTON

Section number	7	Page 3 of 5		

Reportedly Cora Janette (1865 - 1933), the Hershey's eldest daughter then age 19, stayed in Tacoma when the family migrated west from Nebraska. She became a school teacher. While there she met and married businessman Walter A. Ashford. Eventually the newly married couple decided to join Cora's parents to the Nisqually Valley. In 1888 they purchased land from the Northern Pacific Railroad and started a lumber and shingle mill. Knowing that development of the valley was coming, they platted the townsite of Ashford in 1904. That same year the Tacoma Eastern Railroad used Ashford as the terminus for their passage line, hoping that it would become the gateway to the newly established Mt. Rainier National Park.

Over the next few years, Peter and his son-in-law Walter, would make local prospecting trips together and came upon several lakes that Peter named for his daughters, Cora and Bertha Mae. Today Cora Lake and the Bertha Mae Lake are popular fishing lakes in the Gifford Pinchot National Forest.

Further stimulating growth in the area, in 1891 Peter Hershey led a small group of eleven people to petitioned Pierce County to build a county wagon road (no. 274) from the Nisqually River Bridge at Elbe to Peter's homestead. The Petition read, "...a wagon road along or near the above proposed route is absolutely necessary to that development of that section of the County, that the country along and on each side of said route is fertile and rich in resources and that it is settled with hard working people who suffer great hardships and inconveniences by reason of having no road over which they can get to and from their houses with wagons and teams." The county obliged and after construction the road was named in honor of Peter L. Hershey. Later it was renamed Mount Tahoma Canyon Road.

As one of the first settlers of the valley, the Hershey family had a long and varied impact of the valley. Beside the aforementioned connection with their oldest daughter, the Hershey's youngest son, John Rainier married the daughter of another homesteader, Nelle French. Nelle became one of the community's first teachers and taught first grade for 35 years. Hershey's grandson-in-law, Walter Harry Hewitt, who was married to Hershey's grand daughter Emma Ashford, is credited with the invention of the modern day snowblower.

National Register of Historic Places Continuation Sheet - PFT

PETER & EMMA HERSHEY HOMESTEAD PIERCE COUNTY, WASHINGTON

Section number	 Page 4 of 5		

Hershey's granddaughter, Zina Ashford, married W.S. VanDyke who became a famous MGM movie director (directed *Marie Antoinette, Trader Horn,* and the Jeanette McDonald/Nelson Eddy films). Peter's cousin and contemporary, Milton S. Hershey, inventor of Hershey milk chocolate and creator of the Hershey Chocolate Company.

Peter L. Hershey died on June 24, 1924. The nominated property remained in the family until the mid 1930s.

The Peter and Emma Hershey Homestead embodies the distinctive characteristics of a settlers cabins from the 1880s. The hewn log house is an exceptionally rare surviving example of a late 19th century vernacular dwelling. Despite the common use of modern-day platform frame house construction at the time, hewn log construction in the 1880s was still typical for many rural areas, particularly those with substantial trees. Since trees had to be felled before a farm could be established, log construction was a logical and efficient method of building.

Utilizing a technology that dates back to prehistory, the Hershey Homestead is a good example of a large and hewn structure. While stories persist that Peter built the home himself, since he was 50 years old and his children were all quite young, it is most likely that Hershey was assisted by a skilled log builder.

The Hershey Homestead cabin has a basic double-pen form, with an upper loft for sleeping. Often called a "hall and parlor" plan this arrangement is one of the most common designs found among log construction. In order to expand the plan, often a rear "ell" or wing was constructed. Based on photographic and structural evidence, the Hershey house boasted such a wing off the southeast corner.

Past designs and methods of log house construction can be often associated with certain ethnic groups which immigrated to the American colonies. However, the colonial setting facilitated rapid sharing and borrowing of architectural traditions among different groups, so that this ethnic association rapidly weakened over the course of the eighteenth century. By the time development reaches the Pacific Northwest, such distinctions are difficult, if not impossible to find. Further complicating such efforts, in the case of the Hershey Homestead, is the late construction date of the nominated property.

National Register of Historic Places Continuation Sheet - PET

PETER & EMMA HERSHEY HOMESTEAD PIERCE COUNTY, WASHINGTON

Section number	 Page 5 of 5		

Regardless, the Peter & Emma Hershey Homestead conveys a clear association to pioneer settlement patterns, building technology, and early living conditions in the late 19th century in the Nisqually Valley. The homestead symbolizes the history of the initial development of the valley, when the popularity of hewn log cabin construction was coming to its end.

National Register of Historic Places Continuation Sheet - PFT

PETER L. & EMMA HERSHEY HOMESTEAD PIERCE COUNTY, WASHINGTON

Section number	9	Page 1 of 3		

Bibliography:

- Beech, James L. The Ashford Story. Recollections. Primary Source.
- Bonney, William P. *History of Pierce County, Washington.* Volumes 1-3 (Chicago: Pioneer Historical Publishing Company, 1927), vol. 1, 552.
- Danforth, Helen and Drew Oliver Thompson. "Ashford, the Alexander mansion and The Meslers". Historical notes. Bicentennial Commission (1976)
- Carpenter, Cecelia Svinth. Fort Nisqually, A Documented History of Indian and British Interaction. (Tacoma, Wash.: Tahoma Research Service, 1986)
- D'Antonio, Michael. Hershey, Milton S. Hershey's Extraordinary Life of Wealth, Empire, And Utopian Dreams. (New York: Simon & Schuster, 2006)
- Engel, Mrs. Pearl, and Jeanetter Hlavin. *History of Tacoma Eastern Area*, Volumes I & II(locally published, 1954. Pierce County Historical Society) vol. II, 184-189
- Gordon, Susan, "Landmark Status Sought for Homestead" *The News Tribune* (Tacoma, Washington) Monday, December 2, 1996. Section B-1, B-4
- Hannibal, Zina. History of Peter and Emma Hershey and Their Family, Early Settlers to the Nisqually Valley of Mount Rainier. Recollections. Primary Source.
- Hershey Family Line. "Descendents of Christian Hersche (Hershey)". http://www.myancestralfile.com/hershey/index.htm (July 29, 2004).
- Hershey, Milton S. Family Tree. Chart.
- Hershey, Peter L. Family Tree. Chart.

National Register of Historic Places Continuation Sheet - PFT

PETER L. & EMMA HERSHEY HOMESTEAD PIERCE COUNTY, WASHINGTON

Section number	9	Page 2 of 3
Occion number	9	1 446 2 01 3

Hershey Title Documents.

Hewitt Family Tree. Chart.

June 4, 1880 Census - Tablerock, Nebraska. National Archives.

June 14, 1900 Census – Nisqually Precinct. National Archives.

May 5, 1910 Census – Nisqually, Ashford Precinct. National Archives.

January 5, 1920 Census – Ashford Precinct. National Archives.

Liddle, Janet. "Archaeological Reconnaissance Report for USDI/NPS, Mount Rainier National Park". Tahoma Woods Administrative and Employee Housing, 1987.

Liddle, Janet. "Past Human Uses of the Upper Nisqually River Watershed".

Archaeological Report

McRaven, Charles. The Classic Hewn-Log House: A Step by Step Guide to

Construction and Restoration. (Storey Publishing, North Adams, MA, 2005)

Mount Rainier National Park: Wonderland: An Administrative History (Chapter 5). "V. Rudiments of Administration".

National Park Service. "Transportation History Timeline 1840s-1899".

Patent Certificate, "Snow Plows", Walter Hewitt, No. 2055794

P.L. Hershey County Road (County Road No. 274). Historic Property Inventory Form. Field Site No. 15NE-25/01, 11/7/1998.

Sparrow, John. "Ashford Mansion Still Shines". *The Dispatch* (Eatonville, Washington) Wednesday, April 28, 2004. cols. 1-2.

National Register of Historic Places Continuation Sheet - PFT

PETER L. & EMMA HERSHEY HOMESTEAD PIERCE COUNTY, WASHINGTON

Stratton, Joanna L. *Pioneer Women, Voices from the Kansas Frontier.* (New York: Simon & Schuster, 1981)

Tacoma Pierce County Genealogical Society. History of Southeastern Pierce County.

(Tacoma Pierce County Genealogical Society, first printing 1954, second printing 1989), 198.

Wackerle, Louise. Hershey "Homestead". Recollections. Primary Source.

United States Department of the Interior

National Park Service

National Register of Historic Places Continuation Sheet - PET

PETER L. & EMMA HERSHEY HOMESTEAD PIERCE COUNTY, WASHINGTON

Section number 10 Page 1 of 1

Verbal Boundary Description

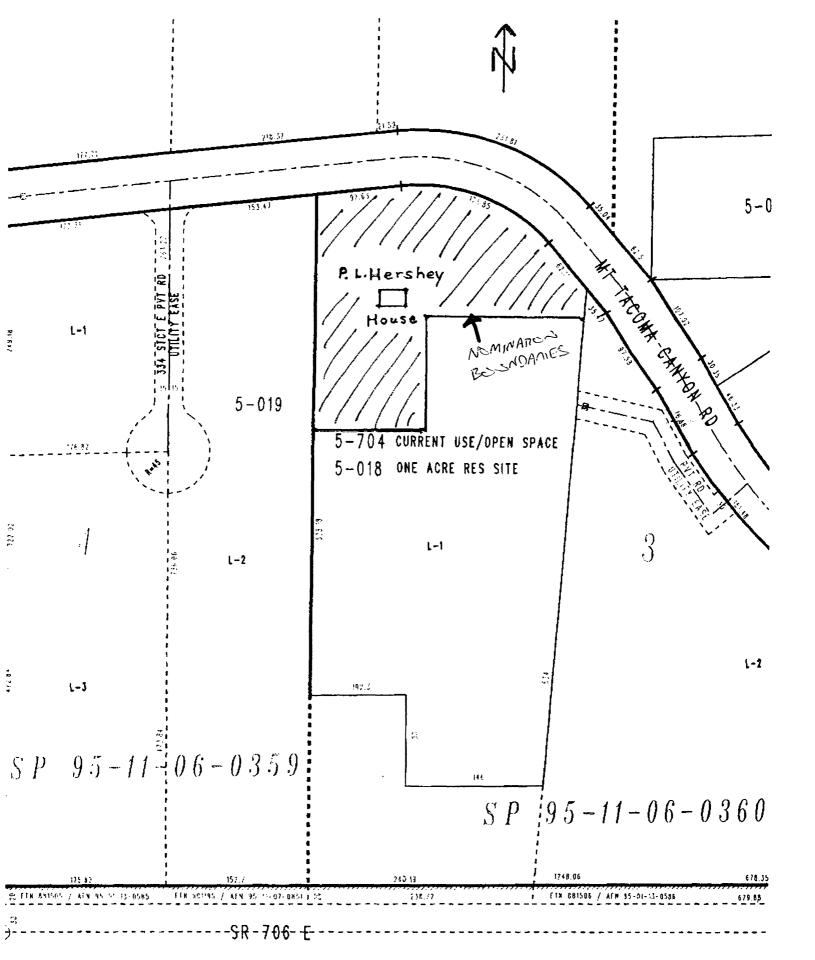
The nominated property is located at 33514 Mount Tahoma Canyon Road, Ashford, WA 98304. It is located on Township 15N, Range 6E in section 25 of the Willamette meridian in Pierce County, Washington. It is legally described as part of Lot 1 of Short Plat 95-11-06-0360. It is otherwise identified as Tax Parcel 2099003960.

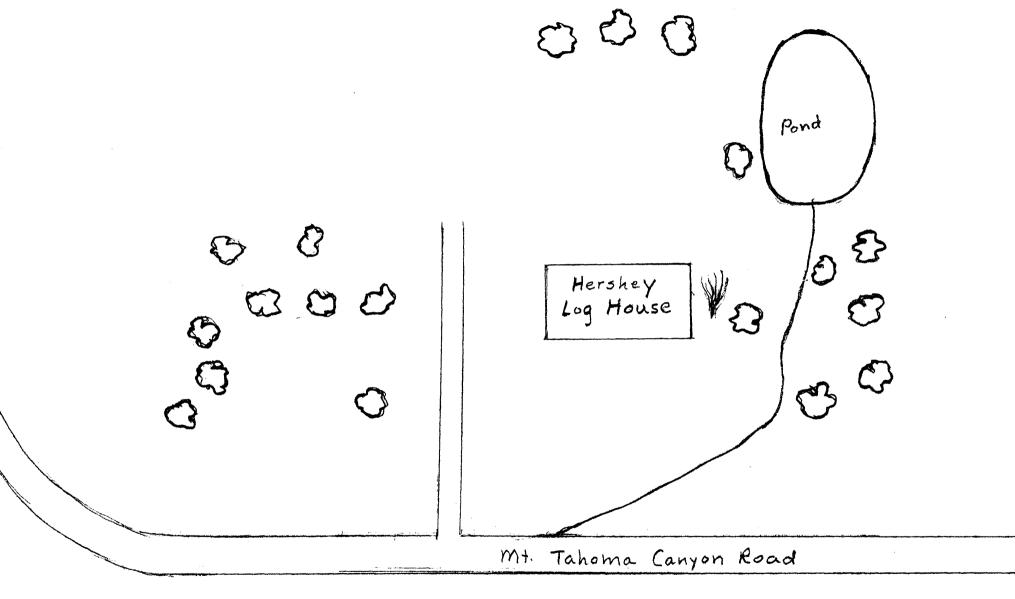
The nominated area includes the north portion of the lot beginning at the northeast corner of the lot, going south approximately 32 ft. along the east property boundary to a point, then west approximately 176 ft, then south approximately 132 ft, then west 120 ft more or less to the boundary of lot 1, the north to the Mount Tahoma Canyon Rd right-of-way, then easterly along the road to the beginning point.

Boundary Justification

The nominated property encompasses a portion of urban tax lot that is occupied by the Peter L. & Emma Hershey Homestead. It includes the home, and associated fruit trees.

PETER L. & EMMA HERSHEY HOMESTEAD: Ashford, WA UTM 10 577124E 5178893N (NAD83/WGS84) – Mount Wow, WA USGS Quad

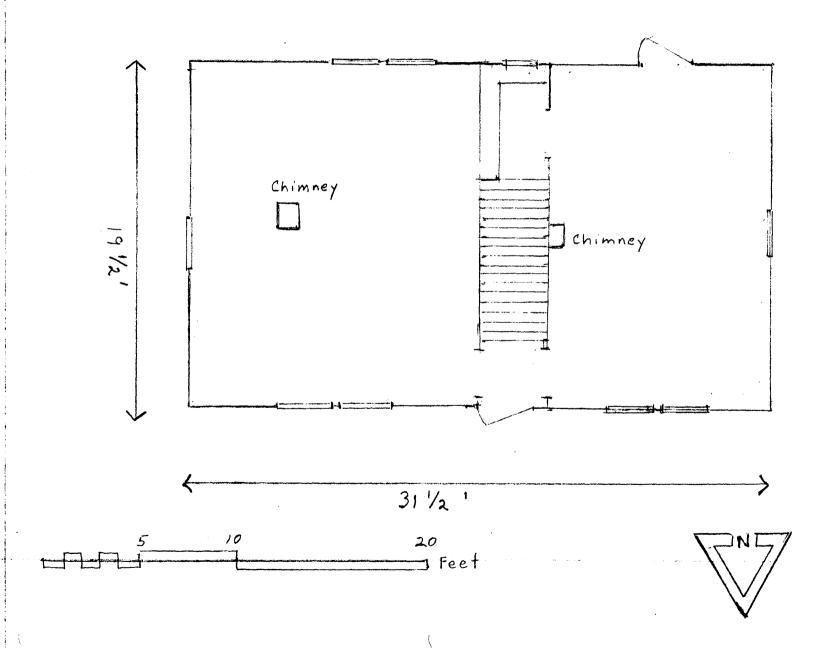


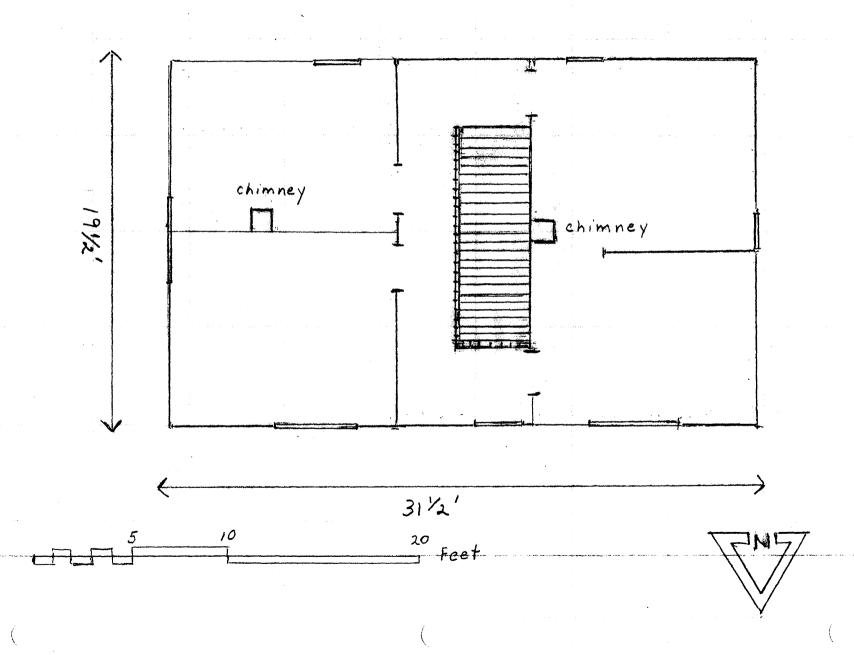


Fruit trees

Sketch Map Peter L. Hershey Log House 33514 Mt. Tahoma Canyon Road Ashford, Washington










L to R: Standing - Emma Applord Haviti, Corne Chailed and Lewist Modern flowing.

Seated row 2 - Water Applord, corne Resident, Applorate flowing.

Seated row 2 - Water Apploration, corne Resident, Some Resident, Some Resident, Poter L. Herology

Seated Front - Resident Haviti, Water Harakey, Haviti, Maryon Haviti, American Haviti, Market Harakey.



Hershey Homestead Peter and Emma Hershey Spring 1924 Photo From Zina Marie (Raymond) Maniba)