

Bellows Falls Downtown Historic District
Bellows Falls, Vermont
Credit: Hugh H. Henry
Date: July, 1980
Negative Filed at Vermont Division for
Historic Preservation
Description: Canal-scape from Bridge Street
Bridge (#44); View looking West
Photograph 1




Bellows Falls Downtown Historic District
Bellows Falls, Vermont
Credit: Hugh H. Henry
Date: May, 1980
Negative Filed at Vermont Division for
Historic Preservation
Description: The Square (#32 on L, #15 on R);
View looking North
Photograph 2



80-HSY

Bellows Falls Downtown Historic District
Bellows Falls, Vermont
Credit: Hugh H. Henry
Date: May, 1980
Negative Filed at Vermont Division for
Historic Preservation
Description: Westminster Street-scape (#28 on
L, #27 on R, falsefront demolished); View
looking North
Photograph 3



80-17-54

Bellows Falls Downtown Historic District
Bellows Falls, Vermont
Credit: Hugh H. Henry
Date: May, 1980
Negative Filed at Vermont Division for
Historic Preservation
Description: Paper mill district (L-R, #22A, 22B, 23); View Northeast
Photograph 4



Bellows Falls, Vermont Credit: Hugh H. Henry Date: October, 1980

Negative Filed at Vermont Division for

Historic Preservation

Description: Railroad junction (L-R #1-3);

View looking East

Photograph 5

80-A-56



80-41-54

Bellows Falls Downtown Historic District
Bellows Falls, Vermont
Crédit: Hugh H. Henry
Date: May, 1980
Negative Filed at Vermont Division for
Historic Preservation
Description: Ex-freight house (#1); View
looking East
Photograph 6



Bellows Falls, Vermont Credit: Hugh H. Henry


Date: July, 1980

Negative Filed at Vermont Division for

Historic Preservation

Description: Ex-Railway Express Agency (#2);

View looking East



80-454

Bellows Falls Downtown Historic District

Bellows Falls, Vermont Credit: Hugh H. Henry

Date: May, 1980

Negative Filed at Vermont Division for

Historic Preservation

Description: Boston and Maine Railroad

Depot (#3); View looking East



80-4-16

Bellows Falls Downtown Historic District

Bellows Falls, Vermont Credit: Hugh H. Henry

Date: May, 1980

Negative Filed at Vermont Division for

Historic Preservation


Description: Houses (L-R #7,6,5,4) along

canal; View looking West




80-7-54

Bellows Falls Downtown Historic District
Bellows Falls, Vermont
Credit: Hugh H. Henry
Date: May, 1980
Negative Filed at Vermont Division for
Historic Preservation
Description: Green Mountain Railroad Bridge
(#47), Exner Block (#10); View North
Photograph 10



Bellows Falls Downtown Historic District
Bellows Falls, Vermont
Credit: Hugh H. Henry
Date: May, 1980
Negative Filed at Vermont Division for
Historic Preservation
Description: Brown Block (#11); View
looking North
Photograph 11

80-H-59



80-FT-54

Bellows Falls Downtown Historic District
Bellows Falls, Vermont
Credit: Hugh H. Henry
Date: May, 1980
Negative Filed at Vermont Division for
Historic Preservation
Descriptions Commercial Blocks (L-R #12-14);
View looking North
Photograph 12



Bellows Falls Downtown Historic District
Bellows Falls, Vermont
Credit: Hugh H. Henry
Date: May, 1980
Negative Filed at Vermont Division for
Historic Preservation
Description: Ex-Hotel Windham (#15); View
looking North
Photograph 13



Bellows Falls, Vermont Credit: Hugh H. Henry

Date: May, 1980

Negative Filed at Vermont Division for


Historic Preservation

Description: Gray Block or Star Hotel (#16);

View looking Northeast

Photograph 14

This building was completely destroyed by fire on 12/29/81, when the nomination form for the District was nearly finished. This photograph and references to the building in the text are retained only to complement the historical record.



Bellows Falls, Vermont Credit: Hugh H. Henry

Date: July, 1980

Negative Filed at Vermont Division for


Historic Preservation

Description: United States Post Office (#18)


View looking Southeast



Bellows Falls Downtown Historic District
Bellows Falls, Vermont
Credit: Hugh H. Henry
Date: July, 1980
Negative Filed at Vermont Division for
Historic Preservation
Description: Howard Block (#19); View
looking Southeast
Photograph 16



Bellows Falls Downtown Historic District
Bellows Falls, Vermont
Credit: Hugh H. Henry
Date: May, 1980
Negative Filed at Vermont Division for
Historic Preservation
Description: Mill Street, Boston and Maine
Railroad Tunnel (#21); View North
Photograph 17



Bellows Falls Downtown Historic District
Bellows Falls, Vermont
Credit: Hugh H. Henry
Date: July, 1980
Negative Filed at Vermont Division for
Historic Preservation
Description: Paper mill (#22A), View
looking East
Photograph 18



Bellows Falls, Vermont Credit: Hugh H. Henry

Date: October, 1980

Negative Filed at Vermont Division for

Historic Preservation

Description: Adams Grist Mill (#23); View

looking East Photograph 19



Bellows Falls Downtown Historic District
Bellows Falls, Vermont
Credit: Hugh H. Henry
Date: July, 1980
Negative Filed at Vermont Division for
Historic Preservation
Description: Ex-Times Block (#20), Gast
Block (#24); View looking Southeast
Photograph 20



Bellows Falls Downtown Historic District
Bellows Falls, Vermont
Credit: Hugh H. Henry
Date: July, 1980
Negative Filed at Vermont Division for
Historic Preservation
Description: Commercial Blocks (L-R #24-26);
View looking North
Photograph 21



Bellows Falls, Vermont Credit: Hugh H. Henry

Date: July, 1980

Negative Filed at Vermont Division for

Historic Preservation

Description: Edward Arms Block (#28); View

looking North Photograph 22



Bellows Falls Downtown Historic District
Bellows Falls, Vermont
Credit: Hugh H. Henry
Date: July, 1980
Negative Filed at Vermont Division for
Historic Preservation
Description: Commercial Blocks (L-R #28-29);
View looking Southwest

Photograph 23



80-H-16

Bellows Falls Downtown Historic District
Bellows Falls, Vermont
Credit: Hugh H. Henry
Date: May, 1980
Negative Filed at Vermont Division for
Historic Preservation
Description: Crayco Block (#30); View
looking Northwest

Photograph 24



Bellows Falls, Vermont Credit: Hugh H. Henry

Date: July, 1980

Negative Filed at Vermont Division for

Historic Preservation

Description: Centennial Block (#32); View

looking West Photograph 25



Bellows Falls Downtown Historic District Bellows Falls, Vermont Credit: Hugh H. Henry Date: July, 1980 Negative Filed at Vermont Division for Historic Preservation Description: Rockingham Town Hall (#34); View looking Southwest

Photograph 26



Bellows Falls, Vermont Credit: Hugh H. Henry

Date: July, 1980

Negative Filed at Vermont Division for

Historic Preservation

Description: Commercial Blocks (L-R #35-36);

View looking West

Photograph 27

80-A-55



80-A-56

Bellows Falls Downtown Historic District

Bellows Falls, Vermont Credit: Hugh H. Henry Date: October, 1980

Negative Filed at Vermont Division for

Historic Preservation


Description: Ex-Rockingham Hotel (#37); View

looking East Photograph 28



80-454

Bellows Falls Downtown Historic District
Bellows Falls, Vermont
Credit: Hugh H. Henry
Date: May, 1980
Negative Filed at Vermont Division for
Historic Preservation
Description: Buildings (L-R #38-40); View
looking North
Photograph 29



Bellows Falls, Vermont Credit: Hugh H. Henry

Date: July, 1980

Negative Filed at Vermont Division for

Historic Preservation

Description: Buildings (L-R #40-42); View

100king North Photograph 30



80-A-16

Bellows Falls Downtown Historic District
Bellows Falls, Vermont
Credit: Hugh H. Henry
Date: May, 1980
Negative Filed at Vermont Division for
Historic Preservation
Description: Commerical Block (#43); View
looking North
Photograph 31



Bellow Falls Historic District Amendment
Proclampham, Windham County, Vermont
Credit: Antoric Resource Consultants
Negatives on Jule at Vermont Division for
Historic Preservation

Pate: December 1984
Description: View of Bridge Street Bridge (44.)

northwest side, looking east.

Photograph 1



Bellows Fulls Historic District Amendment Proclemanam Windham Country Vermont Credit: Aistoric Resource Consultants regatives on file at Vermont Division for Historic Reservation Park: December 1984 Description: View of Depot Street Bridge (46.), east-side, looking northwest.

Photograph Z

84-605