OMB No. 10024-0018

United States Department of the Interior National Park Service

لغنط لاعتساست

National Register of Historic Places Registration Form

FEB 1 8 1913

NATIONAL REGISTER

This form is for use in nominating or requesting determinations for individual properties and districts. See instructions in *How to Complete the National Register of Historic Places Registration Form* (National Register Bulletin 16A). Complete each item by marking "x" in the appropriate box or by entering the information requested. If an item does not apply to the property being documented, enter "N/A" for "not applicable." For functions, architectural classification, materials, and areas of significance, enter only categories and subcategories from the instructions. Place additional entries and narrative items on continuation sheets (NPS Form 10-900a). Use a typewriter, word processor, or computer, to complete all items.

1. Name of Property	
historic name <u>Hill, William, Polygonal Barn</u>	
other names/site number <u>Hill-Mershon Barn</u>	
2. Location	
street & number School Street	N/A not for publication
city or townBloomingdale	N /∄ vicinity
state Indiana code IN county Parke	code <u>121</u> zip code <u>47832</u>
3. State/Federal Agency Certification	
Historic Places and meets the procedural and professional requirements set forth in 36 CFF meets does not meet the National Register criteria. I recommend that this property be nationally statewide locally. (See continuation sheet for additional comments.) Signature of certifying official/Title Date Indiana Department of Natural Resources State of Federal agency and bureau In my opinion, the property meets does not meet the National Register criteria. (See comments.)	pe considered significant
Signature of certifying official/Title Date	-
State or Federal agency and bureau	
4. National Park Service Certification	· · · · · · · · · · · · · · · · · · ·
hereby certify that the property is: I entered in the National Register. I See continuation sheet. I determined eligible for the National Register I See continuation sheet.	Date of Action 4/2/93
determined not eligible for the National Register.	
removed from the National Register.	
Other, (explain:)	

Parke Co., IN County and State

5. Classification				
Ownership of Property (Check as many boxes as apply)	Category of Property (Check only one box)	Number of Res (Do not include pre	sources within Propert viously listed resources in the	t y le count.)
🖾 private	Ď building(s)	Contributing	Noncontributing	
☐ public-local	☐ district	1	0	buildings
☐ public-State☐ public-Federal	☐ site ☐ structure	0	0	sites
_ F G G G G G G G G G G	□ object	0	0	structures
		0		objects
		1	•	Total
Name of related multiple p (Enter "N/A" if property is not part	roperty listing of a multiple property listing.)	Number of cor in the National	ntributing resources pi Register	reviously listed
Round and Polygon	al Barns of Indiana	0		
6. Function or Use				
Historic Functions (Enter categories from instructions)		Current Function (Enter categories from		
AGRICULTURE: anim	al facility	DOMESTIC: s	econdary struc	ture
7. Description				
Architectural Classification (Enter categories from instructions)		Materials (Enter categories from	instructions)	
OTHER: eight-side	ed barn	foundation CONC	·	
			: weatherboard	
			AP-1	
		roofASPH	IALT	
		otherMETA	<u>L</u>	

Narrative Description (Describe the historic and current condition of the property on one or more continuation sheets.)

8. S	atement of Significance	
(Mark	icable National Register Criteria "x" in one or more boxes for the criteria qualifying the property tional Register listing.)	Areas of Significance (Enter categories from instructions) AGRICULTURE
X A	Property is associated with events that have made a significant contribution to the broad patterns of our history.	ARCHITECTURE
□В	Property is associated with the lives of persons significant in our past.	
⊠ C	Property embodies the distinctive characteristics of a type, period, or method of construction or represents the work of a master, or possesses high artistic values, or represents a significant and distinguishable entity whose components lack individual distinction.	Period of Significance c.1905 - 1936
□ D	Property has yielded, or is likely to yield, information important in prehistory or history.	
	ria Considerations "x" in all the boxes that apply.)	Significant Dates c.1905
Prope	erty is:	
□ A	owned by a religious institution or used for religious purposes.	
□В	removed from its original location.	Significant Person (Complete if Criterion B is marked above) NA
□ C	a birthplace or grave.	
□ D	a cemetery.	Cultural Affiliation NA
□ E	a reconstructed building, object, or structure.	
□F	a commemorative property.	
□ G	less than 50 years of age or achieved significance within the past 50 years.	Architect/Builder Hill, William
Narra (Explai	tive Statement of Significance n the significance of the property on one or more continuation sheets.)	
	ajor Bibliographical References	
Bibile (Cite the	ography ne books, articles, and other sources used in preparing this form on one	or more continuation sheets.)
Previ	ous documentation on file (NPS):	Primary location of additional data:
	preliminary determination of individual listing (36 CFR 67) has been requested previously listed in the National Register previously determined eligible by the National Register designated a National Historic Landmark recorded by Historic American Buildings Survey #	☐ State Historic Preservation Office ☐ Other State agency ☐ Federal agency ☐ Local government ☐ University ☒ Other Name of repository: Historic Landmarks Foundation
Ц	recorded by Historic American Engineering Record #	of Indiana

Hill Polygonal Barn	Parke Co., IN
Name of Property	County and State
10. Geographical Data	
Acreage of Property Less than one acre	
UTM References (Place additional UTM references on a continuation sheet.)	
1 1 6 4 7 8 4 8 0 4 4 0 8 6 9 0 Zone Easting Northing 2 1	3 Zone Easting Northing 4 See continuation sheet
Verbal Boundary Description (Describe the boundaries of the property on a continuation sheet.)	See Commission once.
Boundary Justification (Explain why the boundaries were selected on a continuation sheet.)	
11. Form Prepared By	
name/titleJerry McMahan	
organization Historic Landmarks Foundation o	
	telephone317/639-4534
	_ stateIN zip code _46202
Additional Documentation Submit the following items with the completed form:	
Submit the following items with the completed form.	
Continuation Sheets	
Maps	
A USGS map (7.5 or 15 minute series) indicating the pro	operty's location.
A Sketch map for historic districts and properties having	large acreage or numerous resources.
Photographs	
Representative black and white photographs of the pro-	perty.
Additional items (Check with the SHPO or FPO for any additional items)	
Property Owner	
(Complete this item at the request of SHPO or FPO.)	
name_Sue Mershon	
street & numberP.OBox 66	telephone

Paperwork Reduction Act Statement: This information is being collected for applications to the National Register of Historic Places to nominate properties for listing or determine eligibility for listing, to list properties, and to amend existing listings. Response to this request is required to obtain a benefit in accordance with the National Historic Preservation Act, as amended (16 U.S.C. 470 et seq.).

state <u>IN</u>

____ zip code 47832

Bloomingdale

Estimated Burden Statement: Public reporting burden for this form is estimated to average 18.1 hours per response including time for reviewing instructions, gathering and maintaining data, and completing and reviewing the form. Direct comments regarding this burden estimate or any aspect of this form to the Chief, Administrative Services Division, National Park Service, P.O. Box 37127, Washington, DC 20013-7127; and the Office of Management and Budget, Paperwork Reductions Projects (1024-0018), Washington, DC 20503.

National Register of Historic Places Continuation Sheet

Section number $_$	7	Page	1	Hill	Polygo	onal	Barr
		i age		Parke	e Co.,	IN	

Located in the rural community of Bloomingdale in Parke County, Indiana, is the William Hill Polygonal Barn. Reached by a short drive off of School Street, the Hill Polygonal Barn is tucked into the rear of the lot atop a rise, behind a frame house and surrounded by mature trees, a vegetable garden and fields to the north. This simple eight-sided structure retains its integrity in regard to location, design, setting, materials, workmanship, feeling and association, meeting all of the standards set forth in the registration requirements for multiple property nominations.

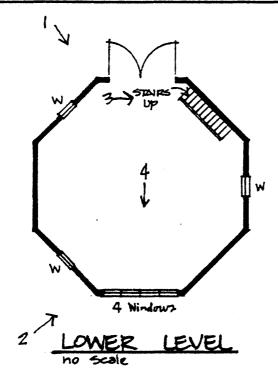
The octagonal two-storied barn, just under 30 feet in width, is capped by a sectional cone roof that is in turn crested by an octagonal cupola with a sectional cone roof. Each face of the cupola is filled by louvered vents that adds ventilation to the upper reaches of the structure. The balloon frame wall and roof construction are anchored by a poured concrete foundation and the lower level's flooring is composed of concrete. Even though the construction technique differs from the Octagonal Era barns (which used post and beam construction), this True-Circular Era barn is representative of the school of thought that prevailed at the time.

The roof surfaces are now covered in asphalt replacement shingles, an alteration that minimally alters the historic significance of the barn. There is a shallow overhang to the eaves and the rafters and roof decking are exposed on the underneath side of the soffit. The wall surfaces are covered in the original horizontal clapboards with cornerboards at the intersection of each of the wall sections.

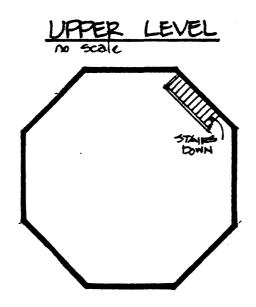
The main or north facade (Photo 1) is composed principally of a large set of outswinging, extra height doors that are made up of vertical boards. Continuing around the barn in a clockwise manner, the next wall is without openings, the third section on the east contains a central four light window and the next side is without openings. The fifth or south side contains a set of four, four light windows with an awning of standing seam metal for shade and protection (Photo 2). The next wall has a central four light window as does the eighth wall section but the one in between, wall section seven, is without windows. There are no upper level windows or openings, except for the louvered vents in the cupola.

National Register of Historic Places Continuation Sheet

Section number 7 Page 2 Hill Polygonal Barn Parke Co., IN



Note: W= Window





HILL (MERSHON)
BARN

C. 1905 OCTAGON
PARKE COUNTY, INDIANA
PENN TOWNSHIP

National Register of Historic Places Continuation Sheet

Section number	7 Pa	ge3	Hill	Polygonal	. Barn
	u	90	Parke	e Co., IN	

The interior of the barn is likewise simple yet functional. Upon entrance through the north doors, there is a staircase to the east or left that ascends to the upper level (Photo 3). This staircase is very narrow yet serves its purpose. The remainder of the interior is left open and unobstructed and is fairly light-filled due to the number of windows present, especially those on the south (Photo 4).

The upper level is one clear space that is broken only by the stairwell on the northeast wall and the small open area to the lower level just inside of the north doors. This open area allows greater access to the upper level through the main doors. The roof structure, totally self-supported by small laminated beams between the roof sections, is broken only at the apex to allow the ventilation and muted light of the cupola's vents to filter in.

This barn, although small in stature at less than thirty feet in width, is an important part of the development of the multisided barn movement in Indiana. Still in excellent condition and fairly well-maintained, the Hill Polygonal Barn should be useful for many more years.

National Register of Historic Places Continuation Sheet

Section number ₋	8	Page 4	Hill Polygonal Barr
occion number -		i ago	Parke Co., IN

The Hill Polygonal Barn, c.1905, is significant for its association with the development of round and polygonal barns in Indiana (see historic context, "Round and Polygonal Barns of Indiana.") The owner and builder of the barn, William Hill, helped to spread the round barn idea to Indiana. The barn is an important and direct link to the agricultural development that occurred in the state from 1850 to 1936 (and beyond) and has changed little since its dedication in the early twentieth century. The period of greatest significance of the barn was from c.1905 to the mid 1930s when round and polygonal barns lost their popularity. By 1936, round and polygonal barns were considered obsolete and the last round structure was built in the state to replace a 1915 round barn that had burned (Grant County, Richland Township, extant).

The original owner of the property was Mr. William Hill, builder of the first circular barn in the Carthage, Indiana, area. Hill was a University of Chicago professor who introduced the concept of circular barns to Isaac and Emery McNamee in 1900, with the McNamee's eventually becoming at least partially responsible for the proliferation of round and polygonal barns in the state. Hill became the director of the Bloomingdale Academy in 1905 and probably then had the structure built on the property.l A small barn that is today used as a garage, the first level was probably intended for the storage of mostly small animals such as chickens or hogs and the upper level was used for storage, possibly of both straw, hay, grain and other miscellaneous items. interesting details on the barn such as the window unit on the south side composed of four, four light windows complete with a canopy and the clapboard siding help the barn to blend into its small town setting.

The ownership of the property has stayed in the Hill family with it eventually passing to Mr. Hill's brother, with the brother eventually deeding ownership to his own daughter and her husband, Mr. & Mrs. Clayton Mershon. In the early 1980s, the Mershons passed the property to their daughter Sue. Ms. Mershon, the great niece of Mr. Hill, owns and maintains the barn, using it today as a storage shed and garage.2

Indiana saw the construction of 33 octagonal barns with thirteen remaining today. Of the 33 octagonal barns, 14 were built in the earlier Octagonal Era of 1850 to 1900 and 19 were

OMB Approval No. 1024-0018

NPS Form 10-900-a (8-86)

United States Department of the InteriorNational Park Service

National Register of Historic Places Continuation Sheet

Section number8	Page5	Hill Polygonal Barn
	. ugo	Parke Co., IN

built in the later True Circular Era of 1889 to 1936. Of the 19 octagonals that were constructed in the True Circular Era (of which this is one), only seven survive today. These barns are located in Kosciusko County (Franklin Township, 1900), Owen County (Harrison Township, 1912), the Hill Polygonal Barn, Pike County (Lockhart Township, 1914), Rush County (Posey Township, 1916), St. Joseph County (Harris Township, 1900), and Tippecanoe County (Fairfield Township, c.1910).

The Hill Polygonal Barn is an unusual and interesting example of a polygonal barn, being one of the thirteen surviving octagonal structures of the 33 that were built in the state. Although octagonal barns were the second most prominent style of the 219 round and polygonal barns built in Indiana, their numbers are dwindling every year. Furthermore, this barn has all of the physical properties that it possessed at the time of its period of significance from c.1905 to the mid 1930s and it is representative of the octagonal style of construction. The Hill Polygonal Barn has aged over time but retains good integrity.

National Register of Historic Places Continuation Sheet

Section number8 Page6	Hill Polygonal Barn Parke Co., IN
-----------------------	--------------------------------------

ENDNOTES

- 1. John Hanou, research compiled on Indiana's round and polygonal barns from 1986 to present. Archived at Historic Landmarks Foundation of Indiana, 340 West Michigan Street, Indianapolis, IN 46220.
- 2. Sue Mershon, owner of the Hill (Mershon) barn, Bloomingdale, Indiana. Interviewed by Jerry McMahan, 25 October 1991.

National Register of Historic Places Continuation Sheet

Section number9	Page	Hill Polygonal Barn
		Parke Co., IN

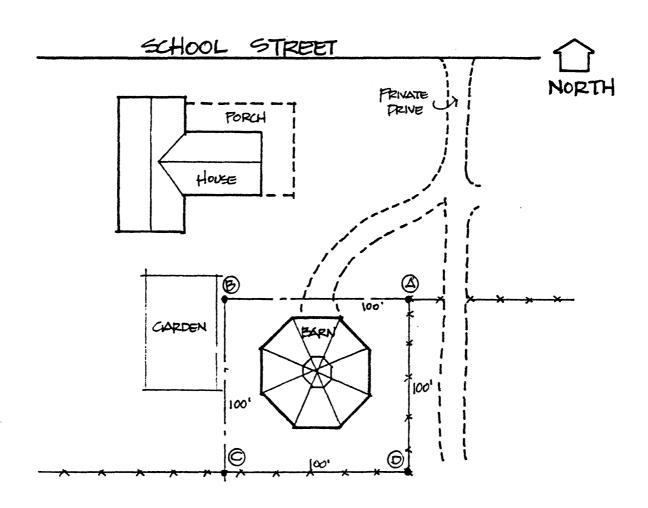
BIBLIOGRAPHY

- Hanou, John. Research compiled on Indiana's round and polygonal barns from 1986 to present. Archived at Historic Landmarks Foundation of Indiana, 340 West Michigan Street, Indianapolis, IN 46202.
- Intensive architectural survey of Indiana's round and polygonal barns.

 Conducted June to August 1991, conducted by Jerry McMahan, areawide survey of round and polygonal architectural and historical resources.
- Mershon, Sue. Owner of the Hill (Mershon) barn, Blcomingdale, Indiana. Interviewed by Jerry McMahan, 25 October 1991.
- Soike, Lowell J. Without Right Angles, The Round Barns of Iowa. Des Moines, IA: Iowa State Historical Department, Office of Historic Preservation, 1983.

National Register of Historic Places Continuation Sheet

Section number 10 Page 8 Hill Polygonal Barn Parke Co., IN



Lanca 2004, 2004 400 124 1244-0018

HILL (MERSHON) BARN

SITE PLAN NO SCALE

C. 1905 OCTAGON PARKE COUNTY FENH TOWNSHIP

National Register of Historic Places Continuation Sheet

Section number 10 Page 9 Hill Polygonal Barn Parke Co., IN

Verbal Boundary Description

The Hill (Mershon) Barn is located in the NWSW of Section 13, T16N-R8W in Penn Township, Parke County, Indiana. Referring to the site plan, beginning at the fence cornerpost on the east (Point A), proceed west 100 feet to Point B. Then turn 90 degrees south for 100 feet to Point C, thence east along the fence for 100 feet to Point D and finally north 90 degrees for 100 feet to the point of beginning (Point A).

Boundary Justification

The immediate area of the barn is a part of a larger acreage. Some of the acreage has been excluded from the nomination and the above boundary includes the property necessary to demonstrate the historic significance of the Hill (Mershon) barn.

National Register of Historic Places Continuation Sheet

Section number Page	
SUPPLEMENTARY LISTING RECORD	
NRIS Reference Number: 93000186 Date Listed: 4/2/93	
<u>William Hill Polygonal Barn</u> Parke IN Property Name: County: State:	
Round and Polygonal Barns of Indiana MPS	
Multiple Name	
This property is listed in the National Register of Historic Places in accordance with the attached nomination documentation subject to the following exceptions, exclusions, or amendments notwithstanding the National Park Service certification including the nomination documentation.	,
$ \begin{array}{cccccccccccccccccccccccccccccccccccc$	

Amended Items in Nomination:

A revised verbal boundary description has been submitted by the Indiana SHPO. The revised boundary description is:

"The boundary of the Hill Polygonal Barn, Parke County, Indiana, consists of a 100 foot square as shown on the previously submitted sketch map, said square parcel being centered on the center point of the Hill Polygonal Barn, said square parcel having sides facing the cardinal points of the compass, said square parcel measuring 100 feet on each side, while the barn measures roughly 30 feet across, leaving roughly 30 feet on each side of the structure which serves to convey its rural setting."

The nomination is officially amended to include this information.

DISTRIBUTION:

National Register property file Nominating Authority (without nomination attachment)

CMB Approval No. 1024-0018

NPS Ferm 10-900-a

United States Department of the Interior National Park Service

National Register of Historic Places Continuation Sheet

Section number	Page9	Hill Polygonal Barn Parke Co., IN

Revised boundary description per NPS review, 4-2-93

The boundary of the Hill Polygonal Barn, Parke County, Indiana, consists of a 100 foot square as shown on the previously submitted sketch map, said square parcel heing centered on the center point of the Hill Polygonal Barn, said square parcel having sides facing the cardinal points of the compass, said square parcel measuring 100 feet on each side, while the barn measures roughly 30 feet across, leaving roughly 30 feet on each side of the structure which serves to convey its rural setting.