


UNITED STATES DEPARTMENT OF THE INTERIOR NATIONAL PARK SERVICE

NATIONAL REGISTER OF HISTORIC PLACES PROPERTY PHOTOGRAPH FORM



SEE INSTRUCTIONS IN HOW TO COMPLETE NATIONAL REGISTER FORMS

TYPE ALL ENTRIES -- ENCLOSE WITH PHOTOGRAPH

1 NAME

HISTORIC

Reed Gold Mine Site

AND/OR COMMON

Reed Gold Mine Site

2 LOCATION

CITY, TOWN

Concord

X VICINITY OF

COUNTY Cabarrus STATE

North Carolina

3 PHOTO REFERENCE

PHOTO CREDIT Polly M. Rettig, Landmark Review Project DATE OF PHOTO February, 1975

NEGATIVE FILED AT

Historic Sites Survey, National Park Service, 1100 L. Street, NW., Washington, D.C.

IDENTIFICATION

DESCRIBE VIEW, DIRECTION, ETC. IF DISTRICT, GIVE BUILDING NAME & STREET


PHOTO NO 1

general view northwest from stamp mill site along Little Meadow Creek.



UNITED STATES DEPARTMENT OF THE INTERIOR
NATIONAL PARK SERVICE

NATIONAL REGISTER OF HISTORIC PLACES PROPERTY PHOTOGRAPH FORM



SEE INSTRUCTIONS IN HOW TO COMPLETE NATIONAL REGISTER FORMS

TYPE ALL ENTRIES -- ENCLOSE WITH PHOTOGRAPH

1 NAME

HISTORIC

Reed Gold Mine Site

AND/OR COMMON

Reed Gold Mine Site

2 LOCATION

CITY, TOWN

X_VICINITY OF

Cabarrus

STATE North Carolina

3 PHOTO REFERENCE

Concord

PHOTO CREDIT Polly M. Rettig, Landmark Review Project DATE OF PHOTO February, 1975

NEGATIVE FILED AT

Historic Sites Survey, National Park Service, 1100 L. Street, NW., Washington, D.C.

4 IDENTIFICATION

DESCRIBE VIEW, DIRECTION, ETC. IF DISTRICT, GIVE BUILDING NAME & STREET view to southwest-top of Morgan Sahft

PHOTO NO

2



UNITED STATES DEPARTMENT OF THE INTERIOR
NATIONAL PARK SERVICE

NATIONAL REGISTER OF HISTORIC PLACES PROPERTY PHOTOGRAPH FORM

FOR NPS USE ONLY
RECEIVED

DATE ENTERED

SEE INSTRUCTIONS IN HOW TO COMPLETE NATIONAL REGISTER FORMS

TYPE ALL ENTRIES -- ENCLOSE WITH PHOTOGRAPH

1 NAME

HISTORIC

Reed Gold Mine Site

AND/OR COMMON

Reed Gold Mine Site

2 LOCATION

CITY, TOWN

Concord

XVICINITY OF

Cabarrus

North Carolina

3 PHOTO REFERENCE

PHOTO CREDIT Polly M. Rettig, Landmark Review Project DATE OF PHOTO February, 1975

NEGATIVE FILED AT

Historic Sites Survey, National Park Service, 1100 L. Street, NW., Washington, D.C.

IDENTIFICATION

DESCRIBE VIEW, DIRECTION, ETC. IF DISTRICT, GIVE BUILDING NAME & STREET


view to northeast-chimney of engine house and "Chilean" mill stones in
foreground-top of Engine House shaft in background.

INT: 2983-75



UNITED STATES DEPARTMENT OF THE INTERIOR NATIONAL PARK SERVICE

NATIONAL REGISTER OF HISTORIC PLACES PROPERTY PHOTOGRAPH FORM



SEE INSTRUCTIONS IN HOW TO COMPLETE NATIONAL REGISTER FORMS

TYPE ALL ENTRIES -- ENCLOSE WITH PHOTOGRAPH

1 NAME

HISTORIC

Reed Gold Mine Site

AND/OR COMMON

Reed Gold Mine Site

2 LOCATION

CITY, TOWN Concord

X__VICINITY OF

Cabarrus

STATE North Carolina

3 PHOTO REFERENCE

PHOTO CREDIT Polly M. Rettig, Landmark Review Project

DATE OF PHOTO

February, 1975

NEGATIVE FILED AT

Historic Sites Survey, National Park Service, 1100 L. Street, NW., Washington, D.C.

4 IDENTIFICATION

DESCRIBE VIEW, DIRECTION, ETC. IF DISTRICT, GIVE BUILDING NAME & STREET PHOTO NO. View to east—19th century stamp mill being assembled on east bank of Little Meadow Creek (mill moved to Reed from another mine site).



Verlier mine shaft Sæld Hill, Cabborrus Cumly Taken about 1961.

