### **United States Department of the Interior** National Park Service

# **National Register of Historic Places Continuation Sheet**


SUPPLEMENTARY L	STING RECORD	
NRIS Reference Number: 95001565	Date Listed	: 1/19/9
Bowman Lake Road	Flathead	MT Stat
Property Name	County	Sta
Glacier National Park MPS Multiple Name		
This property is listed in the National Places in accordance with the attack subject to the following exceptions notwithstanding the National Park Sin the nomination documentation.	hed nomination doc , exclusions, or a	umentat: mendmen
Places in accordance with the attact subject to the following exceptions notwithstanding the National Park S in the nomination documentation.  Signature of the Keeper	hed nomination doc , exclusions, or a	umentat mendmen
Places in accordance with the attact subject to the following exceptions notwithstanding the National Park S in the nomination documentation.	hed nomination doc , exclusions, or a	umentat: mendmen
Places in accordance with the attact subject to the following exceptions notwithstanding the National Park S in the nomination documentation.  Signature of the Keeper	hed nomination doc , exclusions, or a ervice certificati Date of Actions  ance include: Trans	umentati mendmen on inclusion

This information was confirmed with Kathy McKoy of the NPS.

#### **DISTRIBUTION:**

National Register property file Nominating Authority (without nomination attachment) United States Department of the Interior National Park Service

## NATIONAL REGISTER OF HISTORIC PLACES REGISTRATION FORM



	NATIONAL PROPERTY OF STATE
1. Name of Property	31 31
historic name: Bowman Lake Road	
other name/site number: N/A	
2. Location	
street & number: N/A vicinity: North Fork drainage, between Polebridge and Bowm city/town: West Glacier	not for publication: n/a an ranger stations; Glacier National Park (GLAC)
state: Montana code: MT county: Flathead code: 29 zip code: 59	936
3. State/Federal Agency Certification	
As the designated authority under the National Historic Preservation Act of 1988, as amended, I hereby certify the the documentation standards for registering properties in the National Register of Historic Places and meets the prolocally in my opinion, the property X meets does not meet the National Register Criteria. I recommend that this prolocally: See centinuation sheet for additional comments.)  Signature of certifying official/Title  National Park Service  State or Federal agency or bureau	rocedural and professional requirements set forth in 36 CFR Part 60.
In my opinion, the property meets does not meet the National Register criteria.  Signature of commenting or other official  Montana State Historic Preservation Office State or Federal agency and bureau	SEP 2 9 1995
4. National Park Service Certification	
I, hereby certify that this property is:  entered in the National Register  see continuation sheet  determined eligible for the National Register  see continuation sheet  determined not eligible for the National Register  see continuation sheet  removed from the National Register  see continuation sheet  other (explain)	Entered in the Date of Action National Register

Bowman Lake Road		Flathead County, Montana
Name of Property		County and State
5. Classification		
Ownership of Property: Public-Federal	Number of Resource	s within Property
Catagory of Property: Site	Contributing Nencontrib	uting
Number of contributing resources previously listed in the National Register: 5		building(s)
Name of related multiple property listing: Glacier National Park N Property Listing	fultiple <u>1</u>	_ sites
		structures
		objects
	_1	Total
6. Function or Use		
Historic Functions:	Current Function:	
Government/Transportation/ (truck trail; wagon road)	Government, Transportation/	roadway
7. Description		
Architectural Classification:	Materials:	
N/A	foundation: N/A	
	walls: N/A	
	roof: N/A	
	other: gravel road bed	
	<b>6</b> <del></del>	

#### **Narrative Description**

The Bowman Lake Road turns east from the North Fork Road (Glacier Route 7) at a point .2 miles north of the Polebridge Ranger Station, and runs northeast for five miles to its terminus at the Bowman Lake Ranger Station (originally the Skyland Camp) and the Bowman Lake Campground. The road is classified as "light-duty," a grade above "unimproved dirt." The graveled road bed averages 15' wide and incorporates a number of switchbacks, extreme corners, and rolling ascents and descents. The road originally passed through dense second-growth lodgepole. The recent Red Bench Fire area destroyed the tree cover, exposing the rolling topography and providing occasional views of the surrounding mountains (fire visited the North Fork in 1910, 1919, and again in 1929; the burnscape is not inconsistent with the historic landscape).

Although slightly widened and graded with increased regularity, this road remains one of the poorest in the park. It continues to connect the Polebridge Ranger Station, the principal North Fork administrative center, with the Bowman Lake recreation hub and with the the fire-control system radiating from Bowman Lake.

Name of Property

County and State

#### 8. Statement of Significance

Certifying official has considered the significance of this property in relation to other properties:

Applicable National Register Criteria: A Criteria Considerations (Excoptions): N/A

Significant Person(s): N/A

Cultural Affiliation: N/A

Areas of Significance: Government
Period(s) of Significance: 1914-1945

Significant Dates:

Architect/Builder: National Park Service, Branch of Plans and

Design

#### Narrative Statement of Significance

The Bowman Lake Road is eligible for the National Register of Historic Places under criterion A, at the local level, for its association with federal development of the North Fork region (NR areas of significance: Government; Transportation). The site's period of significance extends from construction in 1914, when park officials began concerted efforts to develop the Bowman Lake area as part of its fire-control and recreation-development programs, until the end of the historic period as defined by the National Register (1945). The road is a component of the Circulation Systems property type, as developed in the Glacier National Park Multiple Property Listing.

The NPS constructed the Bowman Lake cutoff in 1914. Although providing improved administrative access to the fire-areas of extreme fire danger, the road did not access accommodation facilities until 1922 when the Culver Military Academy constructed Skyland Camp. The park established administrative facilities in the 1920s and 1930s, with conversion of the Skyland Camp to a Ranger Station, construction of the Bowman Lake snowshoe cabin and boathouse, the Numa Ridge Lookout (accessed by trail branching from the terminus of the Bowman Lake Road), and of a rudimentary phoneline connecting Polebridge, Bowman Lake, and Numa Ridge. These components of the park's "Fire Control Plan" for the "finger lakes" area -- all linked by the Bowman Lake spur raod -- are listed in the National Register of Historic Places.

Morton J. Elrod, in his 1924 guidebook, described the route as "a side road, passable in good weather." Agnes C. Laut, traveling the North Fork Road/Bowman Lake cutoff in 1926, reported that "as you near Bowman Lake...the car begins to grunt and grind. ... you had better sound your horn at every curve and keep sounding it, for I shouldn't like to meet a motor car coming down a telegraph pole when I was going up."

Both the Bowman Lake Cutoff and the North Fork Road received only minimal maintenance through the 1930s. They were essentially truck trails, narrow, stump-filled and so prone to washouts as to be unnavigable by automobiles for much of the season. Proposed modifications to the North Fork transportation system included construction of a new road "touching the lower ends of the principal lakes of the west slope of the park" -- including the foot of Bowman Lake. This plan was never implemented and the Bowman Lake Road thus remained the only automobile access to the "finger lakes" of the North Fork drainage.

Although still graveled, narrow, and steep, the road has been widened and regraded to accommodate automobile traffic. The NPS considered the Bowman Lake cutoff a component of the North Fork Road; it is thus rarely identified as a separate resource in maintenance reports and its evolution from rough wagon road to "light duty" automobile road is difficult to trace. However, the road continues to provide NPS rangers and tourists with narrow, rough, steep, and slow access to the Bowman Lake Ranger Station, Bowman Lake, and associated tourist and fire trails.

Bowman Lake Road				Flathead County, Montana
Name of Property				County and State
9. Major Bibliographic References				
Elrod, Morton J. Elrod's Guide and Book of Infor-	mation o	of Glacier	National Park. Self	Published, Missoula, Mt. c. 1929.
Laut, Agnes C. Enchanted Trails of Glacier Park.	New Y	York: Rob	ert M. McBridge & (	Co., 1926.
Newell, Alan S., David Walter, and James R. Mcl Structures Survey (Vol. I). Denver, Colorado: Na			•	
Previous documentation on file (NPS):			Primary Locatio	n of Additional Data:
preliminary determination of individual listing (36 CFR been requested.	67) has			ric Preservation Office
previously listed in the National Register			Other State	agency
previously determined eligible by the National Register			Federal age	епсу
designated a National Historic Landmark			Local gover	rnment
recorded by Historic American Buildings Survey #_			University	
recorded by Historic American Engineering Record # _			Other Sp	ecify Repository:
10. Geographical Data				
Acreage of Property: approximately 23.5 acres				
UTM References:	Zone	Easting	Northing	
Point A (Bowman Lake)	12	_	5411830	
Point B (Glacier Route 7)	11	699670	5704120	
Verbal Boundary Description	·			
The boundary incorporates the approximately 5-mi	le roadb	ed, at an a	verage width of 15',	, and 10' to either side of each shoulder.
Boundary Justification These boundaries correspond to the area of historic	cal deve	lopment.		
11. Form Prepared By				
andida Ann Hubbar/Historian				
name/title: Ann Hubber/Historian				

date: 6/1995

zip code: 59807-7086

telephone: (406) 721-1958

#### **Property Owner**

city or town: Missoula

name/title: National Park Service

street & number: P.O. Box 7086

organization: Historical Research Associates, Inc.

street & number: Park Headquarters telephone: (406)888-5441 city or town: West Glacier state: MT zip code: 59936

state: MT

### United States Department of the Interior National Park Service

## **National Register of Historic Places Continuation Sheet**

Section number

**Photographs** 

Page 1

Bowman Lake Road, Flathead County, MT.

#### **Photographs**

The following information applies to all photographs listed below:

1 Photographer:

Ann Hubber

2 Date of

Photographs:

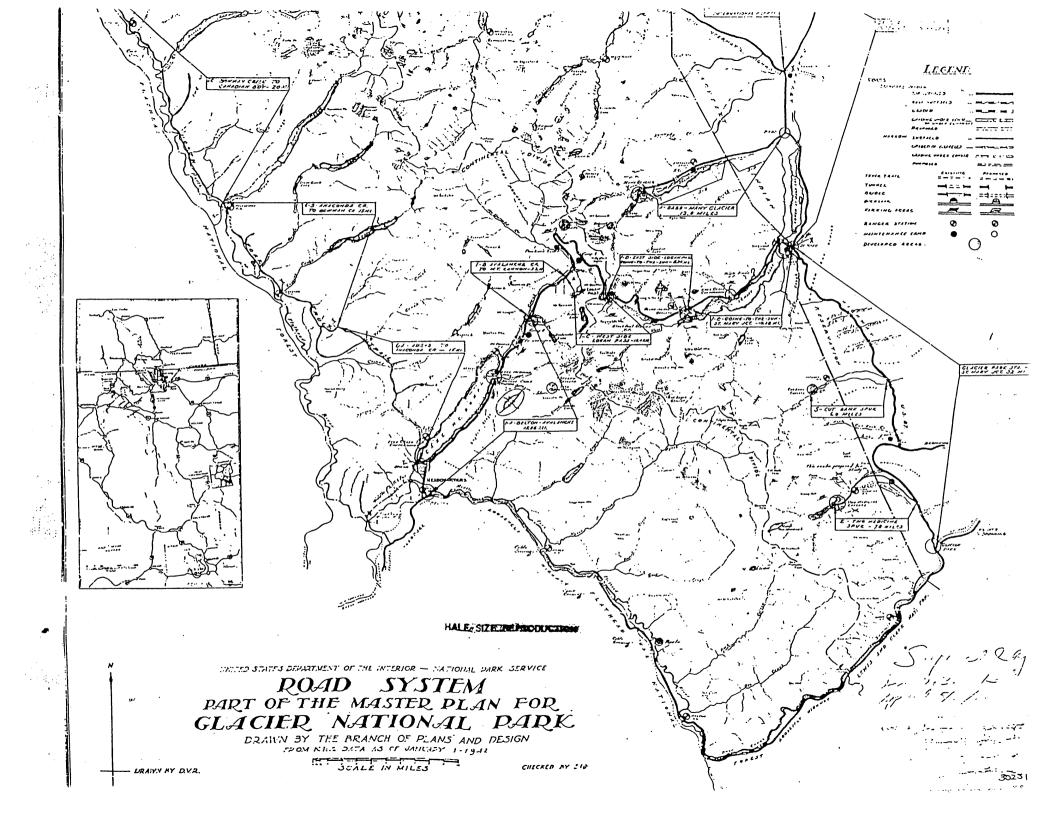
September 1993

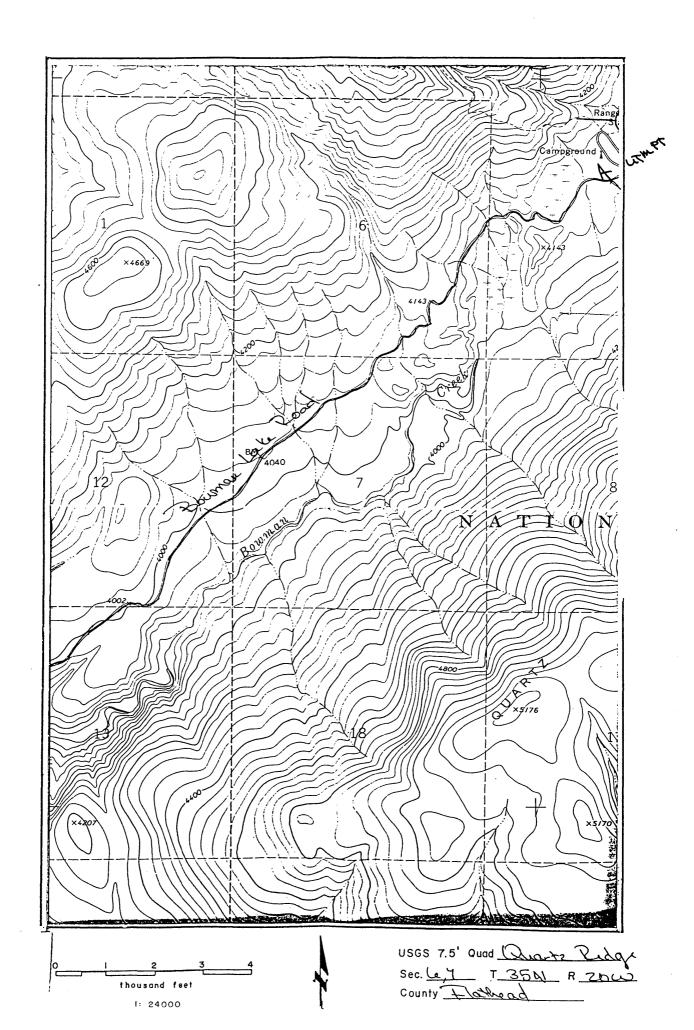
3 Location of

Negatives:

National Park Service, RMR-RC, Denver, CO

PHOTO NUMBER	DESCRIPTION	DIRECTION OF VIEW
10	Bowman Lake Road, near junction with Polebridge Ranger Station	View to N
11	Bowman Lake Road, 1 mile northeast of Polebridge Ranger Station	View to E





 Bowman Lake Road

 UTM References
 Zone
 Easting
 Northing

 (Bowman Lake) A
 12
 705330
 5411830

 (Glacier Route 7) B
 12
 699670
 5704120

