United States Department of the Interior National Park Service

National Register of Historic Places Registration Form



This form is for use in nominating or requesting determinations for individual properties and districts. See instructions in National Register Bulletin, How to Complete the National Register of Historic Places Registration Form. If any item does not apply to the property being documented, enter "N/A" for "not applicable." For functions, architectural classification, materials, and areas of significance, enter only categories and subcategories from the instructions. Place additional certification comments, entries, and narrative items on continuation sheets if needed (NPS Form 10-900a).

1. Name of Property	
historic name Bluemont Youth Cabin	
other names/site number Goodnow Park Cabin; khri # 161-2727	
2. Location	
street & number Northeast of Fifth and Bertrand Streets in Goodnow Par	rk not for publication
city or town Manhattan	× vicinity
state Kansas code KS county Riley	code161 zip code _66502
3. State/Federal Agency Certification	
As the designated authority under the National Historic Preservation Act,	as amended,
I hereby certify that this <u>x</u> nomination <u>request</u> for determination of for registering properties in the National Register of Historic Places and requirements set forth in 36 CFR Part 60.	
In my opinion, the property \underline{x} meets $\underline{\hspace{0.5cm}}$ does not meet the National be considered significant at the following level(s) of significance:	Register Criteria. I recommend that this property
nationalstatewidex_local	11-19-13
Signature of certifying official	Date
Title	State or Federal agency/bureau or Tribal Government
In my opinion, the property meets does not meet the National Register criteria.	
Signature of commenting official	Date
Title	State or Federal agency/bureau or Tribal Government
4. National Park Service Certification	
I, hereby, certify that this property is: entered in the National Register determ	ined eligible for the National Register
determined not eligible for the National Register remove	ed from the National Register
other (explain)	Date of Action

Bluemont Youth Cabin Name of Property		Riley County, KS County and State		
5. Classification				
Ownership of Property (Check as many boxes as apply) private x public - Local public - State public - Federal	Category of Property (Check only one box) x building(s) district site structure object	Number of Res (Do not include prev Contributing 1	ources within Project of the project	s in the count.)
Name of related multiple pro (Enter "N/A" if property is not part of	a multiple property listing)	Number of con listed in the Na		es previously
New Deal-Era Resources in K	ansas	*	0	-
6. Function or Use Historic Functions (Enter categories from instructions) RECREATION AND CULTUR Recreation	E: Outdoor	Current Function (Enter categories from RECREATION A Recreation		Dutdoor
7. Description			(9)	
Architectural Classification (Enter categories from instructions)		Materials (Enter categories fro	om instructions)	
OTHER: New Deal-era Rustic		foundation: S walls: STONE	TONE	
,V		roof: WOOD other:		

Bluemont	Youth	Cabin
Name of Pro	nerty	

Riley County, KS	
County and State	

Narrative Description

Summary

The Bluemont Youth Cabin, also known as the Goodnow Park Cabin, is located in Goodnow Park at the base of Bluemont Hill at the north edge of Manhattan's historic Ward 3 neighborhood in a wooded park setting. The cabin site is distinguished by a series of native limestone retaining walls and steps that access the sloping site and the cabin. The two-story cabin is random-coursed limestone with a side-facing gable roof of wood shingles. A large stone chimney in the center of the east facade corresponds to fireplaces on the east wall of interior rooms on each floor. Paired window openings flank the raised entry in the center of the south/front facade. Six-over-six double-hung window sashes have been removed and the openings shuttered in attempt to discourage vandalism. The interior is generally one large open room on each floor with a large fireplace on the east wall. Perimeter walls retain the original plaster finish with simple squared returns at window openings. A reconstructed wood stairway provides interior access between the two floors. The lower level has exterior access at the south end of the west facade. Constructed in 1938 through the National Youth Administration, a federal New Deal program, the cabin retains a significant level of historic integrity clearly conveying its original New Deal-era rustic design.

Elaboration

Site

The Bluemont Youth Cabin is located in Goodnow Park, nestled at the base of Bluemont Hill. The cabin is sited on the southeast slope of Bluemont Hill, northwest of the city's water treatment plant – a site distinguished as a wooded area with mature coniferous and deciduous trees. A paved drive extends from the historic entrance to Goodnow Park at Fifth and Bertrand Streets, to the water treatment plant. A gravel path provides walking and limited vehicular access to the cabin and Bluemont Hill, off the paved drive.

Goodnow Park was developed at the same time that the cabin was constructed and originally included tennis courts and baseball diamonds and other recreational facilities. Limestone piers inscribed "Goodnow Park" (west) and "1938" (east) frame the entrance to the park at Fifth and Bertrand Streets. The sloping site features a system of native stone retaining walls and concrete steps that provide access around and to the cabin. The lower/southern-most retaining wall extends approximately 100 feet and bisects the first set of steps which are a split configuration. A single leg at the base, the stairs split in a "U" configuration above the retaining wall terminating at the gravel path in front of the cabin.

A second retaining wall frames the site immediately in front of the cabin. The second set of stone steps is a T-shaped configuration, accessed from the east and west, in front of the retaining wall. A center stair extends from the landing to provide access to the front door of the cabin in the center of the south facade. The stairs are framed by stepped stone walls with concrete caps. In the center of the south face of the wall is the cabin's date stone – a granite panel inscribed "Bluemont Youth Cabin, Goodnow Park, Built with Cooperation of N.Y.A. 1938."

The final tier of retaining walls bisects the east and west facades of the cabin, framing a basement entry on the south end of the west facade. The west retaining wall extends from the west facade southwest along the curved drive approximately 25 feet. The wall sections are stepped and feature large triangular and irregular-shaped stones interlaced with randomly-coursed stones creating a nicely articulated pattern in the stone wall. Similarly configured, the east wall extends from the northeast corner of the cabin straight east approximately 15 feet and then turns north into the hill beyond.

The lower portion of the site is a gently-sloping lawn with redbud and other trees along the lower retaining wall and steps. The gravel drive approaches from the southwest along the front of the cabin curving to the northeast as a narrow walking path. The immediate site around the cabin features large mature trees. Bluemont Hill immediately north of the cabin is a heavily wooded area accessed by primitive walking paths.

Bluemont	Youth	Cabin
Name of Pro	perty	

Exterior

The two-story cabin has a rectangular footprint measuring 20 feet by 30 feet with a side-facing gable roof. The wood shingle roof has exposed rafter tails at the eave and is pierced by a large rectangular stone chimney in the center of the east facade. Exterior walls are random-coursed natural-faced limestone with stone sills and steel lintels. The cabin is built into the hillside with the front/south facade being two stories and the rear/north facade being one story. The sloping site allows lower-level exposure with basement windows on the south and east facades and at-grade basement access on the south end of the west facade. The upper level is exposed with windows on the north facade.

The main entrance is raised by terraced steps between the stone retaining wall to a door in the center of the south facade. Symmetrical in composition, the south/front facade is configured around the front entrance in the center of the upper facade. Paired window openings on each floor of the end bays frame the central entrance. The door is a replacement unit constructed of vertical wood siding.

The secondary entrance is located at the south end of the west facade, providing access to the lower level of the cabin. The west facade features a pair of windows centered on the upper floor and a small wood louvered attic vent in the gable end, in addition to the single door on the south end of the lower level. The door is vertical boxcar siding with strap hinges and three window lights.

The rectangular chimney extends above the roofline in the center of the east facade. A small square window opening on each floor of the end bays flank the central chimney. The north/rear facade features two paired window openings matching those on the upper floor of the south facade. Due to persistent vandalism, window frames are extant but sashes have been removed and the openings have been covered by heavy wood shutters. Historic views of the cabin illustrate that original sashes were 6/6 double-hung wood windows.

Interior

The interior of the cabin is relatively intact with only minor alterations. Each floor is generally a large open space with a fireplace on the east end. An open wood stair, recently reconstructed, is located along the west half of the north wall to provide access between the floors.

The upper floor is distinguished by the fireplace in the center of the east facade. The random-coursed stone fireplace has a flat arch with keystone at the opening and a simple wood mantel. Plaster perimeter walls are in fair condition with cracks primarily at openings. The floor is wood and the ceiling is open to the exposed structure. The ceiling follows the roofline sloping on the north and south with a flat plane down the center corresponding to the roof structure. Deteriorated interior finishes including vinyl asbestos floor tile and gypsum board ceiling were formerly removed.

The lower level of the cabin has utilitarian finishes including exposed concrete floor and exposed structure at the ceiling. Perimeter walls are plaster with simple squared returns at the window openings. The lower floor has a restroom, small storage room, and mechanical area in the northwest corner. The fireplace is located in the center of the east wall flanked by a small square window opening on each side. The fireplace is random-coursed stone with a flat arch and keystone.

Integrity

The nominated property includes the cabin and three tiers of retaining walls with associated steps. The two upper retaining walls and steps that are physically connected to the cabin are included as part of the cabin building (not counted as a separate resource). The southern-most retaining wall is included as a separate contributing structure making a total of two resources listed under this nomination. The cabin, retaining walls, and steps retain a high degree of architectural integrity. The primary exterior modifications include installation of a new wood shingle roof, installation of a new front door, removal of the 6/6 double-hung window sashes and installation of wood shutters at all window openings to prevent unauthorized access and discourage vandalism. Interior alterations include removal of former deteriorated floor and ceiling finishes, and replacement of the interior stairway. The modifications and repairs do not significantly impact the cabin's historic character; the cabin clearly portrays its original design and construction.

Period of Significance (justification)

within the past 50 years.

a commemorative property.

a birthplace or grave.

a reconstructed building, object, or structure.

less than 50 years old or achieving significance

a cemetery.

The period of significance for the Bluemont Youth Cabin is 1938 to 1963. This period begins with the building's date of construction and ends with the fifty-year cutoff for periods of significance where historic functions and characteristics continue to have importance and no specific date exists for ending the building's historic or architectural significance.

Architect/Builder

National Youth Administration - Builder

Harold Harper, City Engineer - Designer

Criteria Considerations (justification)

NA

C

D

E

Bluemont	Youth	Cabin
Name of Pro	perty	

Riley County, KS	
County and State	

Narrative Statement of Significance

Summary

The Bluemont Youth Cabin, also known as the Goodnow Park Cabin, is nominated to the National Register of Historic Places under the multiple property submission (MPS), New Deal Era Resources of Kansas as a representative of Social and Recreational facilities constructed with labor and funding through federal New Deal-era programs. The cabin was built in Manhattan, Kansas in 1938 with the cooperation of the National Youth Administration (NYA), a depression-era federal assistance program designed to aid the nation's youth. Over one hundred local youth participated in construction of the cabin through Riley County's NYA program that offered part-time work and valuable construction training.

The cabin is significant under National Register Criterion A in the areas of Entertainment/Recreation and Politics/Government for its association with the New Deal program - The National Youth Administration. Construction of the cabin provided a needed facility for the youth of Manhattan. It was designed for use by the Boy Scouts, members of the NYA, and the boys and girls of Manhattan. The cabin's construction coincided with the establishment of Goodnow Park designed to provide expanded recreational facilities on the city's east side.

Bluemont Youth Cabin is also significant architecturally (Criterion C) as an excellent representative of a rustic park facility characterized by its natural wooded setting and its construction from local building materials. Designed by City Engineer Harold Harper, the cabin was constructed of limestone quarried from Bluemont Hill by local youth guided by a NYA construction superintendent and City of Manhattan stone mason.

Elaboration

Manhattan Kansas in the 1930s and 1940s

The massive public and private investment in roads and cars is often attributed with the economic boom of the 1920s but regional trade centers like Manhattan, also benefitted from the economic well-being of Kansas farmers who profited from record-high grain prices during in World War I. Manhattan also enjoyed a boost from the war-time expansion of neighboring Fort Riley. Rural trading centers, like Manhattan, were particularly hard hit during the early years of the Great Depression. The 1920s had brought a decade of expansion and wealth comparable to the state-wide 1880s boom. Beginning with the stock market crash in October 1929 and worsening with the passing of the Smoot-Hawley Tariff Act, which quadrupled tariff rates on international trade, farm exports including wheat drastically declined causing crop prices to plunge up to 60%. Farmers defaulted on loans, local banks closed their doors, and residents looked for help to feed their families. ¹

Manhattan's population growth slowed from 39% in the 1910s and 27% in the 1920s to 15% in the 1930s. Like the rest of the nation, President Franklin Roosevelt's New Deal programs benefitted the citizens of Manhattan and Riley County and helped the community survive the economic challenges of the Great Depression. The cityscape is dotted with buildings and parks made possible through the work-creation programs of the 1930s. Manhattan saw a more rapid recovery from the Great Depression due in large part of the build-up for World War II. Between 1940 and 1950, the town's population exploded by 63%, an increase not seen since the years between 1900 and 1910. During the war years and those immediately following, Manhattan continued to benefit from its proximity to Fort Riley, an asset that continues to shape the town today.

3 Ibid.

¹ Brenda Spencer and Christy Davis, Downtown Manhattan Historic District National Register Nomination, 2006, 57-59.

² James Shortridge, Cities on the Plains (Lawrence, KS: University Press of Kansas, 2004), 384-385.

Bluemont Youth Cabin	
Name of Property	

The Bluemont Youth Cabin and the National Youth Administration (NYA)

Manhattan City Commissioners approved plans for the youth cabin in April 1937. Bernard J. Conroy, supervisor of the National Youth Administration (NYA) in Riley County presented the plans for the building which was designed to be used by the youth of Manhattan including the Boy Scouts and NYA members. NYA program officials including Anne Laughlin, state director NYA and Horace Santry, Third District Director had approved the project, as had the Manhattan Boy Scout Board. City Commissioners agreed to furnish \$393.61 of the cost of the building. Conroy noted that the Boy Scouts were planning a funding drive and part of the money was to be used for construction of the new building.

Plans for the building were drawn by Harold Harper, City Engineer. Constructed of native limestone with a shingle roof, the 20' x 30' building was to be one-story with a full basement. The basement was designed to house wood working equipment, and other equipment of the scouts and NYA. The main floor was designed to serve as a recreational room with a fireplace located on each floor. NYA labor would be used in construction of the building under the supervision of Sam Caughron. Work on the building's construction was to commence the following week with the City providing equipment for excavation and a stone mason to assist with the project.⁵

Later that summer, Sam Caughron, the foreman in charge of construction, announced that the basement had been completed using PWA funds. Construction of the building was ready to begin and 256 sacks of cement had arrived at the site. Twelve NYA boys were working on the construction project quarrying stone from nearby Bluemont Hill.⁶

The cabin was completed in May 1938. One hundred and fifteen youth of Riley County took part in the construction and landscaping of the Bluemont Youth Cabin, completed in a period of one year.⁷

In addition to work on the cabin, NYA labor was also used for recreational facilities in the park around the cabin. In March 1938, two ball diamonds and horseshoe grounds were ready for use and tennis courts were near completion. In addition to work programs, the local National Youth Association organized summer youth activities. Director B.J. Conroy stated, "The youth of Manhattan are encouraged to take advantage of the NYA swimming, handicraft, softball and other recreational activities this summer."

The NYA was active in Manhattan like most cities across Kansas and the nation during this time. Around the same time that the local NYA was working on the Bluemont Youth Cabin, projects were underway on recreational facilities at Sunset Park. Shortly after the Bluemont Cabin was completed, work began on Bluemont Road/Scenic Drive, a road providing access to the top of Bluemont Hill. No NYA resources in Manhattan are listed on the National Register. Other NYA-constructed resources in Kansas that are listed in the National Register include Antelope Park in Graham County, the Sim Park Golf Course Tee Shelters in Wichita, Sedgwick County, and a commemorative marker at the Dodge City Municipal Building in Ford County

⁴ City Clerk's Scrapbook 1935-1939 "Building Plan Gets Approval, April 28,1937" available at the Riley County Historical Museum. ⁵ Ibid

⁶ City Clerk's Scrapbook 1935-1939, "The Basement is Completed, June 24, 1937."

⁷ In Memory of Early Leader," The Manhattan Mercury, May 19, 1938. The article lists the following names of NYA boys who took part in the cabin's construction: Jack Scott, Wane Coffey, Royal Cavens, Sam E. Nelson, Francis Brunk, Clarence Cross, Roscoe Pitts, Victor Rice, Raymond Stuckey, Edward Jensen, Gerald Kliner, James Piper, Lester Ady, Arthur Condray, John Condray, Gordon Clemmons, Carl D. Martin, Tom Quinn, Jerry Quinn, James Underwood, Phillip McGerty, Thomas F. Lee, Winefred Taylor, Maynard Bresses, Frederick Piper, Raymond Pickett, Gerald Worth, Wilbur Loberg, Howard Macklin, Harry Britt, Paul Henton, Lloyd Severance, Carl E. Carlson, Clarence Diegleman, James E. Jeffdey, Edward Chapman, Barnard Piper, Ross Zerby, Kenneth Martin, William Fields, Charles Padgett, Charles Cain, James W. Drumm, Daniel Taylor, Gerald Dempsey, Lyle Simons, Richard Monshower, Wilbur Britt, Lloyd Pickett, William J. Fields, Lyle Simons, Jack Scott, and Raymond Byrd.

8 Ibid.

⁹ City Clerk's Scrapbook 1935-1939 "NYA Work at Sunset Park, March 31, 1936."

¹⁰ City Clerk's Scrapbook 1939-1941 "Bluemont Road will offer View," "Build Scenic Drive in Icy Cold," January 13, 1940.

Bluemont	Youth Cabin
Name of Pro	nerty

Goodnow Park

In May 1938, City officials announced an expansion of the City's park system. At the time, the City of Manhattan had the city park in the center of town and Sunset Park on the city's west side where the zoo was located. The new park was to be established on the city's east side at the south base of Bluemont Hill near the water plant. The park extended from Thurston to Raton Streets between Fourth and Fifth Streets and included 15 acres on Bluemont Hill. Sam C. Charleson, Finance Commissioner said that the first plots for the park were obtained by the city in the fall of 1930 on delinquent tax deeds. The park was designed to offer a variety of recreational opportunities. In addition to the recently constructed youth cabin, the new park would include tennis courts, baseball diamonds and other recreational facilities that had been constructed by NYA.

The park was named to honor one of Manhattan's early pioneers, Isaac T. Goodnow. Goodnow was elected state superintendent of public instruction in 1862 and became secretary to the Manhattan Town Association in 1863. He was one of three individuals responsible for the establishment of Bluemont College which later became Kansas State Agricultural College. Stone piers inscribed "Goodnow Park" and "1938" were built at the entrance to the park at Fifth and Bertrand Streets.

On May 20, 1938, dedication ceremonies celebrated completion of Manhattan's newest park and the Bluemont Youth Cabin. Two men, Sam Charleson, Finance Commissioner, and Frank Whipple, Commissioner of Utilities, were credited for creation of the park, preserving the area for future generations of Manhattan residents. The dedication program included NYA officials, local City officials, the City Band and the Boy Scouts. Members of the historical society presented a program on Manhattan's early history and Isaac Goodnow's prominent role in the city.

Goodnow Park became the site of the first-known married student housing for Kansas State University in 1946. The City Commission signed an agreement with the Federal Public Housing Authority allowing them to move army barracks to the park for use as housing for married students. Twelve barracks would each house four families for a total capacity of 48 families. Veterans of World War II and their families were housed in these former army barracks while they attended Kansas State University. The barracks remained in the park until 1963. In the early 1970s, the Bluemont Youth Cabin was used for a Teen Center however, the park's and cabin's use was on the decline.

Expansion of the city's water treatment plant in the 1980s greatly reduced the size of Goodnow Park and eliminated original features such as the ball diamonds and tennis courts. Since that time, some improvements have been made to the park and Bluemont Hill. In the late 1990s, park improvements included a new bike path near the playground equipment and new park benches. A hiking trail was constructed extending from Goodnow Park to the top of Bluemont Hill east of the Bluemont Youth Cabin. The park does not retain sufficient historic integrity to be including in the National Register.

Recent History of Cabin

By the 1980s, the Youth Cabin had fallen into disuse and city officials contemplated demolition. The Goodnow Park Cabin Coalition, Inc, a private, non-profit organization was formed in 1991 and leased the cabin from the City of Manhattan for a twenty-year period ending in 2011. The Coalition was formed to prevent demolition of the cabin and adjacent stone walls and steps, and to repair and stabilize the cabin preserving it for future use.

Members of the Association of General Contractors, a KSU campus volunteer construction science organization worked with the Cabin Coalition to repair the cabin, including installation of a new wood shingle

¹¹ City Clerk's Scrapbook 1935-1939 "City Expands Park System, March 17, 1938."

¹² A New Park to be Established, <u>The Manhattan Daily Nationalist</u>, March 17, 1938.

Announcement of the park's establishment March 17, 1938 noted that a lake was to be constructed at the base of Bluemont Hill from water impounded by an overflow dam that was to be attached to the bridge on Fourth Street near the Water plant. There is no documentation that the lake was ever built.

¹⁴ Manhattan News, May 12, 1938.

¹⁵ Contract for Park Housing, The Manhattan Mercury, June 26, 1946.

Bluemont	Youth	Cabin
Name of Pro	perty	

Riley County, KS	
County and State	

roof in 1992.¹⁶ Other repair work included masonry repairs, installation of an operable front door, and installation of wood shutters at the window openings to protect the interior and discourage vandalism. The cabin was placed on the Manhattan/Riley County Preservation Alliance's *Manhattan's 11 Most Endangered* in 2007 in attempt to boost local support of the cabin's preservation.¹⁷

The inaccessibility of the cabin site presents significant challenges for public or City use of the facility. The Coalition accomplished the necessary and immediate repairs to the cabin, protecting the structure from further deterioration. The Coalition is pursuing National Register listing as another step in protecting the cabin's future. Although the interior is not available for public use, the cabin serves well as a place-maker in the park. Bluemont Youth Cabin is a charming community resource that represents one of the lesser-known New Dealera Programs – the National Youth Administration.

New Deal-era Resources in Kansas¹⁸

The National Youth Administration (NYA) was one of the many New Deal programs designed to create jobs contributing to period of great construction activity across the nation. The National Register multiple property document *New Deal-era Resources in Kansas*, developed by Elizabeth Rosin in 2002, provides a summary of the various New Deal programs and their workings in Kansas.

Established by executive order in 1935, the National Youth Administration operated as part of the Works Progress Administration (WPA) until 1939, under the Federal Security Agency until 1942, officially folding in 1943. According to the MPS, the program employed youth generally between the ages of 16 and 24, developed vocational programs, and provided student aid for those attending high school and college. Students were employed in the construction of buildings, roads, recreation and conservation facilities, as well as in projects including research, secretarial, sewing, and youth activities. Like other New Deal programs, the NYA impacted the built environment of America, and Kansas. 20

The Bluemont Youth Cabin was constructed in 1938, one of several NYA projects in Manhattan, Kansas. More than one hundred youth of Riley County took part in the construction and landscaping of the Bluemont Youth Cabin over a one-year period. The NYA project served three primary goals: providing part-time work for the community's youth; valuable training in stone building construction, carpentry, woodworking, painting and house decorating, installation of water and gas, electrical wiring, grading and landscaping; and provision of a needed youth cabin. ²¹

As noted in the MPS, facilities constructed through the relief programs were generally constructed in a manner that was more labor intensive than might otherwise be typical. The MPS also notes that it was common during this era for recreational and parks buildings in particular, to express elements of rustic architecture appropriate to their natural context.²² The Bluemont Youth Cabin and related retaining walls and steps were built of native limestone quarried from Bluemont Hill by the youth workers. The design of the rustic cabin blends perfectly with its natural wooded setting at the base of Bluemont Hill.

Summary

The nominated property includes two resources: the southern-most retaining wall and steps located approximately forty-feet south of the cabin and the Bluemont Youth Cabin with the attached limestone front steps and retaining wall on the south side of the cabin and the upper retaining walls extending from the east and west facades of the cabin.

17 Manhattan's 11 Most Endangered Program, Manhattan/Riley County Preservation Alliance, 2007.

¹⁸ Elizabeth Rosin, New Deal-era Resources in Kansas Multiple Property Nomination to the National Register, 2002.

Rosin, 22-23.
 In Memory of Early Leader, The Manhattan Mercury, May 19, 1938.

²² Rosin, 31-33.

¹⁶ Kansas State Collegian, April 13, 1992.

¹⁹ Records of the National Youth Administration. U.S. National Archives and Records Administration website, accessed 23 May 2013: http://www.archives.gov/reseach/guide-fed-records/groups/119.html



The cabin is an excellent representative of the social and recreational facilities made possible by New Dealera programs. It meets the general registration requirement identified in the MPS that eligible resources must have been constructed with New Deal funds and/or labor and reflects the general characteristics of the property type. The Bluemont Youth Cabin retains the physical features that define the New Deal-era character and clearly portrays its original design. The cabin retains integrity of location, design, materials, workmanship, and association. The integrity of setting has been somewhat compromised by expansion of the adjacent water treatment plant and the alteration of Goodnow Park although the site immediately around the cabin retains its natural wooded setting at the base of Bluemont Hill. Alterations to the cabin itself have been minor and do not significantly diminish historic integrity.

Bluemont Youth Cabin Name of Property	Riley County, KS County and State
9. Major Bibliographical References	
City Clerk's Scrapbook 1935-1939, 1939-1941. Newsp	aper Clippings. Riley County Historical Society files.
Goodnow Park Cabin Coalition newsletters, lease, clipp	pings and other records.
Goodnow Park Dedication Program. Riley County Hist	orical Society files. May 20, 1938.
"In Memory of Early Leader," The Manhattan Mercury,	May 19, 1938.
Kansas State Collegian, April 13, 1992.	
Manhattan/Riley County Preservation Alliance, Manhatt	tan's 11 Most Endangered Program, 2007.
National Youth Association records accessed on-line M	lay 16, 2013 at http://www.archives.gov/reseach/guide-
fed-records/groups/119.html	
"A New Park to be Established," The Manhattan Mercu	<u>ıry</u> , March 17, 1938.
"Old Scout House to become Teen Center," The Manh	attan Mercury, May 31, 1972.
Riley County Historical Society, Photo files.	
Rosin, Elizabeth. New Deal-era Resources in Kansas	Multiple Property Nomination to the National Register,
2002.	
Shortridge, James. Cities on the Plains. Lawrence, KS	S: University Press of Kansas, 2004.
Spencer, Brenda, and Christy Davis. Downtown Manh.	attan Historic District National Register Nomination,
2006.	
Previous documentation on file (NPS):	Primary location of additional data:
preliminary determination of individual listing (36 CFR 67 has been Requested)	x State Historic Preservation Office Other State agency
previously listed in the National Register	Federal agency Local government
previously determined eligible by the National Register designated a National Historic Landmark	Local government
recorded by Historic American Buildings Survey # recorded by Historic American Engineering Record #	x_Other Name of repository: Riley County Historical Museum
Historic Resources Survey Number (if assigned): _N/A	
10. Geographical Data	

(Do not include previously listed resource acreage)

UTM References - NAD 1983

(Place additional UTM references on a continuation sheet)

1	14	710493	4340872	3			
	Zone	Easting	Northing	Zone	Easting	Northing	
2				4			
774	Zone	Easting	Northing	Zone	Easting	Northing	

Verbal Boundary Description (describe the boundaries of the property)

Bluemont Youth Cabin	
Name of Property	

Riley County, KS	
County and State	

The Bluemont Youth Cabin is located on a tract of land in the Southeast Quarter of Section 7, Township 10 South, Range 8 East in the City of Manhattan, Riley County, Kansas, specifically described as follows: Commencing at the intersection of the pavement centerlines of Thurston and 5th Streets in said city; Thence North on an assumed bearing of N0°00'00"E along said 5th Street pavement centerline a distance of 575.0feet; Thence N90°00'00"E a distance of 81.1 feet to the point of beginning, said point being 5.6 feet west of the northwest corner of a chain-link fence; Thence N85°00'00"E a distance of 110.0 feet; Thence N5°00'00"W a distance of 122.0 feet; Thence S85°00'00"W a distance of 110.0 feet; Thence S5°00'00"E a distance of 122.0 feet back to the point of beginning. Sketch of site boundary is provided at the end of the nomination under 'Additional Documentation.'

Boundary Justification (explain why the boundaries were selected)

The cabin is located on a 33 acre tract owned by the City of Manhattan that includes the city's water treatment plant, Goodnow Park, and Bluemont Hill (Parcel id is 081-203-07-2-80-08-001.00-0). Goodnow Park and the larger context around the cabin have changed significantly since the cabin's construction in 1938. The boundary described above reflects the property on which the cabin is located and the site immediately surrounding the cabin with related features including the stone retaining walls and steps – a parcel 122' x 110'. The boundary reflects the parcel on which the cabin is located which was formerly leased by the City of Manhattan to the Goodnow Park Cabin Coalition. The proposed boundary reflects the cabin's immediate site and is the most appropriate boundary definition.

name/title Brenda R. Spencer	
organization Spencer Preservation	date 17 May, 2013
street & number 10150 Onaga Road	telephone 785-456-9857
city or town Wamego	state KS zip code 66547

Additional Documentation

Submit the following items with the completed form:

- Maps: A USGS map (7.5 or 15 minute series) indicating the property's location.
 - A **Sketch map** for historic districts and properties having large acreage or numerous resources. Key all photographs to this map.
- Continuation Sheets
- Additional items: (Check with the SHPO or FPO for any additional items)

Bluemont `		Riley County, KS			
Name of Prop	perty	County and State			
Photograp	ohs:				
		riptive photographs. The size of each image must be 1600x1200 pixels at 300 ppi (pixels per inclographs to the sketch map.	n)		
Name of Property:		Bluemont Youth Cabin			
City or Vicinity:		Manhattan			
		Riley County, KS			
Photographer:		Brenda R. Spencer			
Date of Photos:		04-30-2013			
Description	of Photog	aph(s) and number:			
# <u>De</u>	scription				
		th Cabin as viewed from Thurston Street with Goodnow Park and City of Manhattan Water lity in foreground. Looking N.			
2 His	storic entra	ce to Goodnow Park at Fifth and Bertrand Streets. Paved drive extends to City Water Treatment vel path extending to Bluemont Youth Cabin. Looking NE			
		h Cabin, looking NE.			
		g wall and steps south of cabin, looking NW.			
	Cabin with two tiers of stone retaining walls and steps leading to main entry in center of south/front fac Looking N.				
		vn on lower tier of steps integrated in lower retaining wall south of cabin.			
	per retaini	g wall and steps leading to main cabin entry in center of south facade, looking NW.	n cabin entry in center of south facade, looking NW.		
		front/south of cabin with upper retaining wall curving around cabin to the N and E.			
10 Cabin from NE with east facade with central of		with east facade with central chimney and one-story north/rear facade. Looking SW.			
11 Fast facade with retaining wall extending from		th retaining wall extending from NE corner of cabin.			

One-story north/rear facade, looking SW along rear facade.
 West facade with retaining wall bisecting lower level and door at sout

- West facade with retaining wall bisecting lower level and door at south end providing access to lower level. Looking E.
- 14 Detail of stonework at stepped retaining wall extending from west facade. Looking N
- 15 Front/South facade of cabin with central stairs providing access to main entry on upper level. Looking N.
- Granite panel inscribed "Bluemont Youth Cabin, Goodnow Park, Built with Cooperation of N.Y.A., 1938" set in center of south wall of central stair.
- 17 Main entry in center of upper level, South/front facade, flanked by paired window openings with wood shutters.
- 18 Upper Level room, looking east with fireplace on east wall and stairway on west end of north wall.
- Window openings in SE corner of upper floor. Wood shutters installed at window openings as protective measure to reduce vandalism.
- 20 Lower Level room, looking east with fireplace on east wall and stairway on west half of north wall.

Property Owner:		
(complete this item at the request of the SHPO or FPO)		
Name*** Eddie Eastes, Asst. Director of Parks and Recreation, City of Manhattan		
street & number 1101 Freemont Street	telephone 785-587-2	2757
city or town Manhattan	state KS	Zip 66502

Paperwork Reduction Act Statement: This information is being collected for applications to the National Register of Historic Places to nominate properties for listing or determine eligibility for listing, to list properties, and to amend existing listings. Response to this request is required to obtain a benefit in accordance with the National Historic Preservation Act, as amended (16 U.S.C.460 et seq.).

Estimated Burden Statement: Public reporting burden for this form is estimated to average 18 hours per response including time for reviewing instructions, gathering and maintaining data, and completing and reviewing the form. Direct comments regarding this burden estimate or any aspect of this form to the Office of Planning and Performance Management. U.S. Dept. of the Interior, 1849 C. Street, NW, Washington, DC.

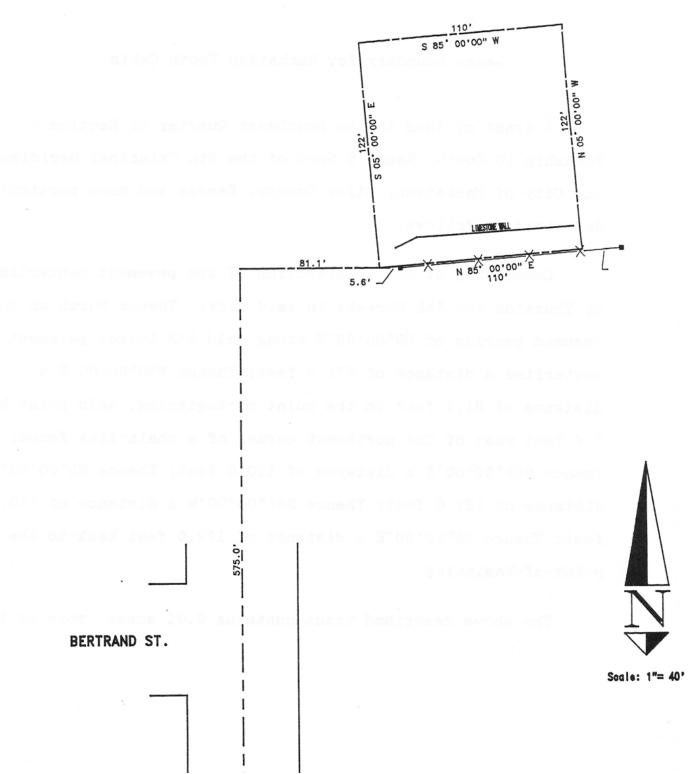
Additional Documentation

Maps/Site



Imagery © 2013 Digital Globe, USDA Farm Service Agency, Map data © 2013 Google. Downloaded at Google Maps 5-20-2013.


Additional Documentation Maps/Site




Designated boundary corresponding to description in nomination illustrated above. Parcel reflects a site approximately 110'x 122', .31 acres encompassing cabin and immediate site including limestone steps and retaining walls.

Historic Views

NOTE-The following historic images are included courtesy of the Riley County Historical Society. The Historical Society maintains the original digital scans. Quality digital copies or photo prints can be obtained directly from: Riley County Historic Society, 2309 Claflin Road, Manhattan, KS 66502.



Bluemont Youth Cabin, Goodnow Park Riley County Historical Society Photo (RCHS 977.17.00 QQQQ Bluemont Youth Cabin, Goodnow Park 640)



Bluemont Youth Cabin, Goodnow Park 1938 Riley County Historical Society Photo (RCHS 988.67.9 Bluemont Youth Cabin, Goodnow Park 1938 640)

A FOLDER DESCRIBING TOPOGRAPHIC MAPS AND SYMBOLS IS AVAILABLE ON REQUEST


ADJOINING 7.5' QUADRANGLE NAMES


DMA 6662 II NE - SERIES V878














































UNITED STATES DEPARTMENT OF THE INTERIOR NATIONAL PARK SERVICE

NATIONAL REGISTER OF HISTORIC PLACES EVALUATION/RETURN SHEET

REQUESTED ACTION: NOMINATION	
PROPERTY Bluemont Youth Cabin NAME:	
MULTIPLE New Deal-Era Resources NAME:	of Kansas MPS
STATE & COUNTY: KANSAS, Riley	
DATE RECEIVED: 11/22/13 DATE OF 16TH DAY: 1/08/14 DATE OF WEEKLY LIST:	DATE OF PENDING LIST: 12/24/13 DATE OF 45TH DAY: 1/08/14
REFERENCE NUMBER: 13001044	
REASONS FOR REVIEW:	
APPEAL: N DATA PROBLEM: N LANDS OTHER: N PDIL: N PERIO REQUEST: N SAMPLE: N SLR D	D: N PROGRAM UNAPPROVED: N
COMMENT WAIVER: N	
ACCEPTRETURNREJECT	T 1.8.14 DATE
ABSTRACT/SUMMARY COMMENTS:	
Enkered in The Rational Register of Historic Piaces	†
RECOM./CRITERIA	
REVIEWERD	DISCIPLINE
TELEPHONED	DATE
DOCUMENTATION see attached comment	s Y/N see attached SLR Y/N
If a nomination is returned to the nomination is no longer under cons	



phone: 785-272-8681 fax: 785-272-8682 cultural_resources@kshs.org

Kansas Historical Society

November 20, 2013

Carol Shull
National Register of Historic Places
National Park Service
1201 Eye Street, N. W.
8th Floor (MS 2280)
Washington, DC 20005



Dear Ms. Shull:

We are pleased to submit for your consideration the following National Register documents:

- University of Kansas East Historic District Douglas County (new nomination)
 - Enclosed: Signed copy of nomination and 2 disks (with nomination, GIS, and photo files)
 - o The enclosed disk #1 contains the true and correct copy of the nomination.
- Clearfield School District #58 Douglas County (new nomination)
 - Enclosed: Signed copy of nomination and 2 disks (with nomination, GIS, and photo files)
 - o The enclosed disk #1 contains the true and correct copy of the nomination.
- Upper Wakarusa River Crossing Douglas County (new nomination)
 - o Enclosed: Signed copy of nomination and 2 disks (with nomination, GIS, and photo files)
 - o The enclosed disk #1 contains the true and correct copy of the nomination.
- Cedar Manor Farm Montgomery County (new nomination)
 - Enclosed: Signed copy of nomination and 2 disks (with nomination, GIS, and photo files)
 - o The enclosed disk #1 contains the true and correct copy of the nomination.
- Bluemont Youth Cabin Riley County (new nomination)
 - Enclosed: Signed copy of nomination, USGS map, and 2 disks (with nomination, GIS, and photo files)
 - The enclosed disk #1 contains the true and correct copy of the nomination.
- Ingraham, Jesse, House Riley County (new nomination)
 - Enclosed signed copy of nomination and 2 disks (with nomination, GIS, and photo files)

- o The enclosed disk #1 contains the true and correct copy of the nomination.
- Trout, George & Virginia, House Pottawatomie County (new nomination)
 - Enclosed: Signed copy of nomination and 2 disks (with nomination, GIS, and photo files)
 - o The enclosed disk #1 contains the true and correct copy of the nomination.
- City Square Park Bandstand Allen County (new nomination)
 - Enclosed: Signed copy of nomination and 2 disks (with nomination, GIS, and photo files)
 - o The enclosed disk #1 contains the true and correct copy of the nomination.
- Simmons Funeral Home Wyandotte County (new nomination)
 - Enclosed: Signed copy of nomination and 2 disks (with nomination, GIS, and photo files)
 - o The enclosed disk #1 contains the true and correct copy of the nomination.
- Oregon and California Trail Pacha Ruts Marshall County (new nomination)
 - Enclosed: Signed copy of nomination and 2 disks (with nomination, GIS, and photo files)
 - o The enclosed disk #1 contains the true and correct copy of the nomination.
- Lake of the Forest Wyandotte County (<u>boundary increase</u>)
 - Enclosed: Signed copy of amendment and 2 disks (with amendment, GIS, and photo files)
 - o The enclosed disk #1 contains the true and correct copy of the amendment.
- Doney-Clark House Kingman County (<u>request for removal</u>)
 - o Enclosed: Signed copy of request for removal
- Clear Creek Trail Segment Nemaha County (request for DOE)
 - Enclosed: Signed copy of nomination and 2 disks (with notarized owner objection, nomination, GIS, and photo files)
 - o The enclosed disk #1 contains the true and correct copy of the nomination.

Please do not hesitate to contact me if you have any questions. I may be reached at 785-272-8681 ext. 216 or smartin@kshs.org.

Sincerely yours,

Sarah J. Martin

National Register Coordinator

Enclosures