

View to the South on Third East Street

Photo by Roger Roper, March 1986 Negative: Utah State Historical Society


photo 1 of 27



View to the West on Hillcrest Street

photo 2 of 27


Photo by Roger Roper, March 1986 Negative: Utah State Historical Society



West Facade Garage between 209 and 211 Third East Street

Photo by Roger Roper, March 1986 Negative: Utah State Historical Society


photo 3 of 27



102 Second East Street (non-contributing)
East Facade

Photo by Debbie Randall, September 1985 Negative: Utah State Historical Society

photo 4 of 27



94 Cyprus Street (non-contributing)
South Facade

photo 5 of 27



Copperton Historic District
Copperton, Salt Lake County, Utah

116 Hillcrest Street

Photo by Debbie Randall, September 1985 Negative: Utah State Historical Society

South Facade

photo 6 of 27



102 Second West Street
East Facade

Photo by Debbie Randall, September 1985 Negative: Utah State Historical Society

photo 7 of 27




102 West Park Street South Facade



111 West Park Street North Facade

Photo by Debbie Randall, September 1985 Negative: Utah State Historical Society

photo 9 of 27



108 West Park Street South Facade




102 First East Street East Facade

photo 11 of 27



219 Third East Street West Facade

photo 12 of 27



106 First East Street East Facade

photo 13 of 27



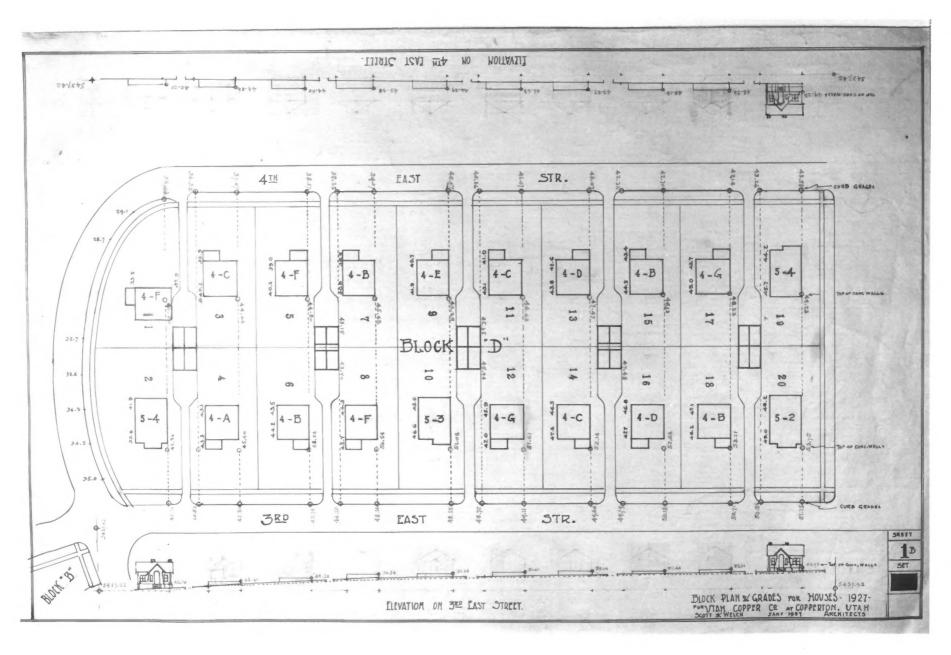
Copperton Historic District
Copperton, Salt Lake County, Utah

209 Fourth East Street

Photo by Debbie Randall, September 1985 Negative: Utah State Historical Society

West Facade

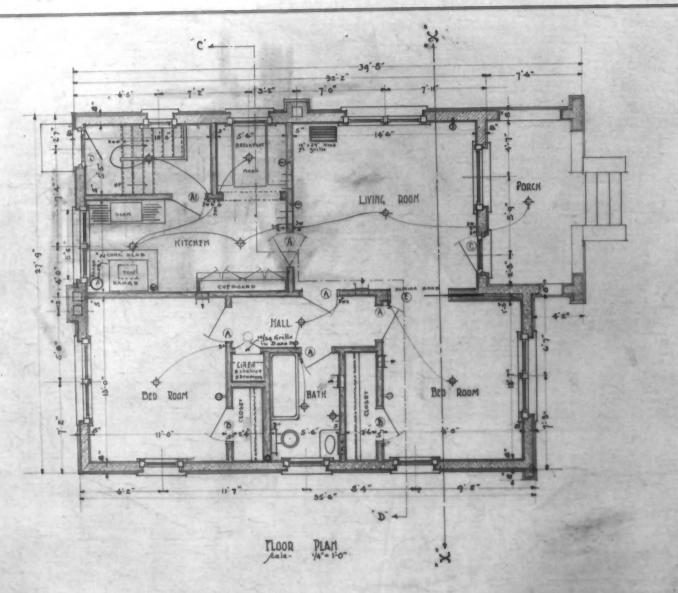
photo 14 of 27



Block Plan, Scott & Welch, Architects (1927)

Negative: Utah State Historical Society

photo 15 of 27



	DOOR	SCHEDULE	
T	25.64,1%	1 PANEL	FIR
ī	28 4 68 A 175"	SASH	do
5	24 4 68 x 1%	IPANEL	do
	28, 68, 134	SASH	
)	20x 60 x 1%"	do	W.P.
ī	46 x 68 x 1%"	IPANEL SLDG. FIR	
ã	25 466 4 1%	BATTEN	W.P.
K	Z × 6 = × 1%	S-X PANELS	FIR

40

FOUR ROOM MOUSE-1927

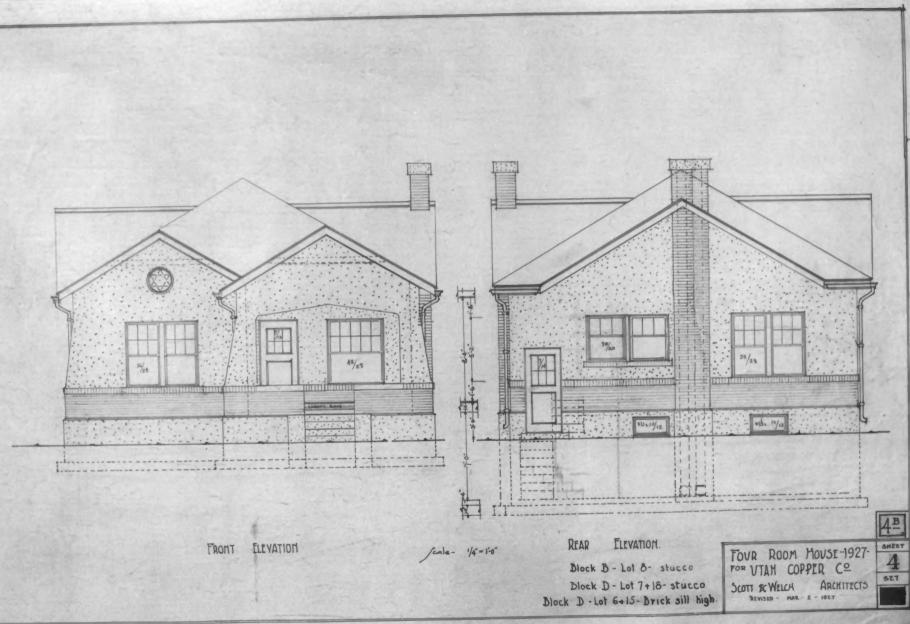
SCOTT & WELCH ARCHITECTS

3

Four Room House Plan (1927) Scott & Welch, Architects

photo 16 of 27

Negative: Utah State Historical Society




State of the state

Elevations of Four Room House (1927) Scott & Welch, Architects

Negative: Utah State Historical Society

photo 17 of 27



205 Third East Street West Facade

photo 18 of 27



201 West Park Street North Facade

photo 19 of 27

Photo by Debbie Randall, September 1985 Negative: Utah State Historical Society



96 West State Highway Old Bingham High School South Facade

Photo by Debbie Randall, September 1985 Negative: Utah State Historical Society photo 20 of 27



102-104 West State Highway Southeast Corner

Photo by Debbie Randall, September 1985 Negative: Utah State Historical Society

photo 21 of 27



behind 96 West State Highway Old Bingham High School Stadium

Camera facing southwest

Photo by Roger Roper, March 1986 Negative: Utah State Historical Society photo 22 of 27



Copperton Community Park View to the west from 300 East Street Photo by Roger Roper, June 1986 Negative: Utah State Historical Society

Photo 23 of 27



Intersection of First East Street and East Park Street Camera facing east

Photo by Roger Roper, March 1986
Negative: Utah State Historical Society

photo 24 of 27



Camera facing east along East Park Street Photo by A.L. Inglesby, c. 1927 Negative: Utah State Historical Society

Photo 25 of 27

Photo Soporton, Utak
Title Copporton, Utak
Not to be used for dubitions.
Tale, For non-profit use only.



Overview of Copperton, Camera facing south Photo by Earl Lyman, 1927 Negative: Utah State Historical Society

Photo 26 of 27

PHOTOGRAPHICATION

Collection of 979,2 PZ

Photo Copperton, Utak

Title Not to be used for duplication or resale, For non-profit use only.



Aerial view of Copperton Camera facing southeast Photo by <u>Salt Lake Tribune</u>, 1955 Negative: Utah State Historical Society

Photo 27 of 27

Photo do 33346

Title

Not to be used for dupication of the sale, For non-profit use only sale.