NPS Form 10-900 (Rev. 8/86) Utah Word Processor Format (02731) (Approved 10/87) OMB No. 1024-0018

United States Department of the Interior National Park Service

DEC 3 0 1988

NATIONAL REGISTER OF HISTORIC PLACES REGISTRATION FORM

NATIONAL REGISTER

This form is for use in nominating or requesting determinations of eligibility for individual properties or districts. See instructions in <u>Guidelines for Completing National Register Forms</u> (National Register Bulletin 16). Complete each item by marking "x" in the appropriate box or by entering the requested information. If an item does not apply to the property being documented, enter "N/A" for "not applicable." For functions, styles, materials, and areas of significance, enter only the categories and subcategories listed in the instructions. For additional space use continuation sheets (Form 10-900a). Type all entries. Use letter quality printer in 12 pitch, using an 85 space line and a 10 space left margin. Use only 25% or greater cotton content bond paper.

1. Name of Property			
historic name W	EBER STAKE RELIEF SOCIETY	BUILDING	
other names/site number	Weber County Daughters	of Utah Pioneer	s Musuem
2. Location			
street & number 2148	Grant Avenue	N/A	not for publication
city, town Ogde	n	N/A	vicinity
state Utah cod	e UT county Weber	<u>code 057</u>	zip code 84401
3. Classification			
Ownership of Property	Category of Property	No. of Resou	rces within Property
X private	<pre>X building(s)</pre>	contributing	noncontributing
public-local	district	_1_	buildings
public-State	site	No. of Contract Contr	sites
public-Federal	structure	M-1000000000000000000000000000000000000	structures
	object	*	objects
		1_	O_ Total
Name of related multiple		No. of contr previously 1	

4. State/Federal Agency Certification		
As the designated authority under the Nati	ional Historic Preservation Act of 1	966,
as amended, I hereby certify that this X		
of eligibility meets the documentation st		
National Register of Historic Places and m	지역 회사님이 있는데 얼마 아이들 마음에 가는 사람들은 아이들 아이들 때문에 가장 아이들 때문에 가장 아이들이 아이들이 되었다. 그는 사람들이 아이들이 아이들이 아이들이 아이들이 아이들이 아이들이 아이들이 아	
requirements set forth in 36 CFR Part 60.		
does not meet the National Register cr	트리 NEW	CS
does not meet the wational Register Ci	riceriasee concinuación sneec.	
and sollet	De- 34 1506)
	Dec 20, 1586 Date	
Signature of certifying official	Date	
UTAH STATE HISTORICAL SOCIETY		
State or Federal agency and bureau		
In my opinion, the propertymeetsdo	oes not meet the National Register	
criteriaSee continuation sheet.		
Signature of commenting or other official	Date	
State or Federal agency and bureau		
but of reactur agency and bureau		
F Wational Bank Commiss Contification		
5. National Park Service Certification		
I, hereby, certify that this property is:		
./		
✓ entered in the National Register.	Druce J. Noble, Ju. 2	113/89
See continuation sheet	pource y. nave, yo	1,0101
	•	
determined eligible for the National		
Register See continuation sheet		
determined not eligible for the		
National Register.		
removed from the National Register.		
other, (explain:)		
0.2	Signature of the Keeper Da	+0
Kor	Signature of the Keeper Da	LE
V		
6. Functions or Use		
Historic Functions	Current Functions	
(enter categories from instructions)	(enter categories from instructions)
Religion: religious structure	Social: meeting hall	

Architectural Classification	Materials
(enter categories from instructions)	(enter categories from instructions)
	foundation stone
Victorian Gothic	walls brick
	stone
	roof asphalt
	other N/A

Describe present and historic physical appearance.

This brick building, constructed in 1902, is a good example of the Victorian Gothic architectural style, a style which was popular in Utah in the years between 1880 and 1910. Gothic features include the prominent, steeply pitched gable roof that spans the main part of the building, and the three pointed arched windows in the principal facade. The center window is the largest, and all three are highlighted by low-relief segmental brick arches. Rusticated stone coping has been used along the raking eaves of the front gable. Further adding to the the rustic appearance of the building are the slate tiles infilling the top of the front gable and the use of a shadow line of low-relief brickwork to approximate a stepped gable along the raking eaves. Also, diamond-paned tracery is found in the transoms of the three front windows.

The rest of the building is plainer and more Victorian in style. Rows of main story and basement windows along each side and rear of the recentangular gabled block have slightly rounded segmental arches. The rear gable is pedimented but devoid of ornamentation. A one story gabled entrance wing is located on the front of the south side, and there is another one story gabled extension to the rear of the main block. Both these sections appear to be original and have rusticated coping along their raking eaves. A smaller addition has been placed at the southeast corner of the rear section which also appears original. The building remains in good historic condition.

8. Statement of Significance							
Certifying official has considered the sother properties:nationally	_		of this tewide		rty in X lo		on to
Applicable National Register Criteria X	A	В	C	D			
Criteria Considerations (Exceptions) <u>X</u>	_A	В	c _	D	E	F	G
Areas of Significance (enter categories from instructions) Religion Social History	Pe	eriod of 1902-19	Signifi 26	cance	Signi 190	ficant 2	Dates
	Cu	ultural N/A	Affiliat	ion			
Significant Person N/A	Aı		/Builder /unknown				

State significance of property, and justify criteria, criteria considerations, and areas and periods of significance noted above.

Constructed in 1902, the Weber Stake Relief Society Building is locally significant as the center of activities for the women's organization of the Church of Jesus Christ of Latter-day Saints (Mormon or LDS Church). During the late nineteenth century, Relief Society women in virtually every Mormon community constructed buildings to accommodate their activities. There were meetinghouses, granaries, stores, and homes of assistance for the needy. These buildings represent the significant role the Relief Society played in promoting the spiritual and temporal welfare of Mormon communities. Relief Society buildings were gradually abandoned during the early twentieth century as new accommodations for the Relief Society were provided within the main church buildings being constructed at that time. Although the building acted as a religious structure, its significance is derived from its representation of the historical theme of Relief Society activity in early Mormon communities.

The Weber Stake Relief Society was organized in 1877 under the direction of Brigham Young and other LDS church officials. It was reportedly the first Relief Society group to be organized by stake rather than ward (a stake comprises several wards or congregations). Like Relief Society groups church—wide, the Weber Stake Relief Society was responsible for providing assistance to the poor, the sick and the needy. It is unknown where the group met during its first 25 years, but in 1902 plans were made for constructing a large brick building on Tabernacle Square in downtown Ogden. Property for the building was donated by the Ogden Third Ward of the LDS church. Work commenced in the spring of 1902 under the supervision of a three—man building committee consisting of D.H. Peery, Barnard White and S.W.

NPS Form 10-900a (Rev. 8-86) Utah Word Processor Format (02741) Approved 10/87

United States Department of the Interior National Park Service

NATIONAL REGISTER OF HISTORIC PLACES CONTINUATION SHEET

Section	number	8	Page	2
			•	

Weber Stake Relief Society Building Ogden, Weber County, Utah

Wade. Funds were obtained by the women through donations and various fund-raising projects. Most of the \$5,000 construction cost was paid by the time the building was dedicated on July, 19, 1902. The dedication was attended by a number of church officials and scores of women who were also celebrating the 25th anniversary of the organization of the Weber Stake Relief Society. The building was used by the Relief Society for a variety of purposes, including meetings, quilt-making, concerts, dances, and other cultural events.

Changes in church organization and policy brought an end to the use of the building by the Relief Society in 1926. The Weber Stake had been divided into three stakes in 1908, and with the growth of those organizations the building was unable to accommodate all the needs of the Relief Society. In addition, the church began constructing new church buildings which included accommodations for the Relief Society and other auxiliary functions. As a result of those developments, the building was no longer needed as a Relief Society facility. In 1926 it was transferred to the Weber County Daughters of Utah Pioneers in 1926 with the stipulations that it be used as a non-profit museum for displaying pioneer relics. If those conditions were not adherred to then the property was to revert back to the church. The Weber County Daughters of Utah Pioneers have maintained a museum in the building to the present.

Notes

1"Relief Society Building," Desertt Evening News, July 19, 1902, p. 2.

2Ibid.

O Waine Dibliance binal Defense			
9. Major Bibliographical References Arrington, Leonard J. The Economic Ro	lo of Bionoon Mormon Homon		
All Higton, Leonard 5. The Economic Ro	ie di Fidheer Mormon Women.		
A Centenary of Relief Society, 1842-19	42. Salt Lake City: General Board of		
Relief Society of the Church of Jesus			
included and the control of cooks	omino, 1542.		
Deseret Weekly News, July 19, 1902			
Previous documentation on file (NPS):preliminary determination of	See continuation sheet		
individual listing (36 CFR 67)			
has been requested			
previously listed in the National	Primary location of additional data:		
Register	State Historic preservation office		
previously determined eligible by	Other State agency		
the National Register	Federal agency		
designated a National Historic	Local government		
Landmark	University		
recorded by Historic American Other			
Buildings Survey #	Specify repository:		
recorded by Historic American			
Engineering Record #			
10 0 11 1 2 1			
10. Geographical Data			
Acreage of property <u>less than one</u>			
HMM Deferences			
UTM References	B / //// //////		
A 1/2 4/1/8/5/2/0 4/5/6/4/3/2/0 Zone Easting Northing	B / / /// / /// Northing		
Zone Easting Northing	Zone Easting Not thing		
C / ///// /////	D / ///// /////		
	See continuation sheet		
Verbal Boundary Description			
a point 280 feet North of the Southwest	Survey, Weber County, Utah. Beginning at corner of said Block and running thence; nce South 50 feet, thence West 132 feet to		
	See continuation sheet		
Boundary Justification			
The boundary covers the current and	historic extent of the property.		
	See continuation sheet		
11. Form Prepared By			
name/title Roger Roper/ Historian			
organization <u>Utah State Historical Soci</u>	ety date August 1988		
street & number 300 Rio Grande	telephone (801) 533-6017		
city or town Salt Lake City	state Utah zip code 84101		

United States Department of the Interior National Park Service

National Register of Historic Places Continuation Sheet

Section	on n	umber Page		
	Mor	rmon Church Buildings in Utah, 18	47 - 1936 MPS - UTA	Н
				Date Listed
	COV	<i>J</i> ER	edoatane.ve 1	2/13/89
	1.	Wellsville Relief Society Meeti	no House	
	2.	Weber Stake Relief Society Buil	ding	,
	3.	Alpine LDS Church Meetinghouse	Entered in the Estional Register	Bruce J. noble, Ju. 2/1.
	4.	Hanksville Meetinghouse-School	Substantive Review	12/18/90
	5.	Torry Log Church-Schoolhouse	intered in the	5/14/93
	6.	Enterprise Meetinghouse	Intered in the	5/14/93
	7.		Entered in the	2/2/14

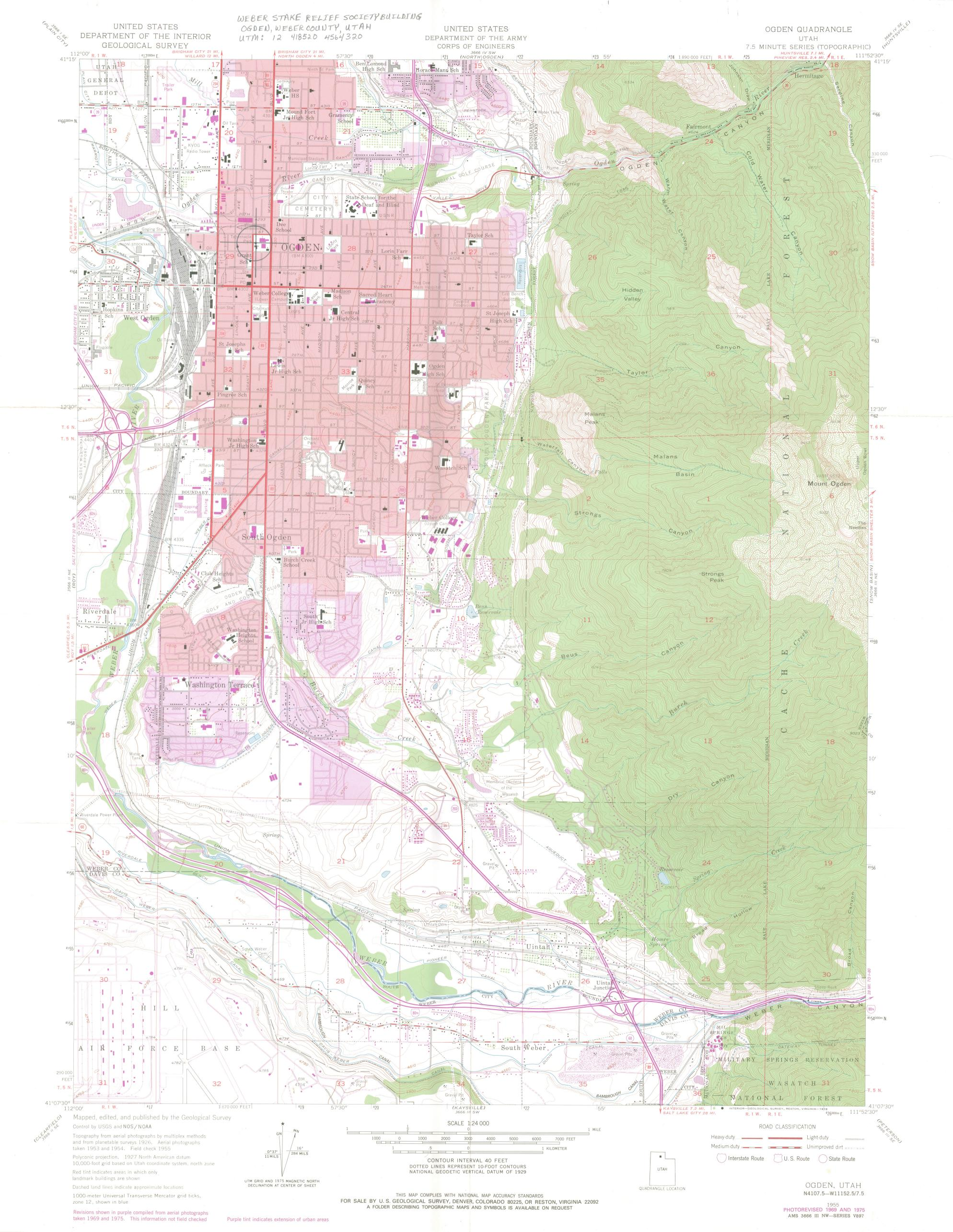
National Register



- 1. Weber Stake Relief Society Building
 2. Ogden, Weber County, Utah
 3. Photographer: Roger Roper
 4. July 1988
 5. Negative: UTAH STATE HISTORICAL SOCIETY
- 6. West Facade of Building
 7. NA



- 1. Weber Stake Relief Society Building 2. Ogden, Weber County, Utah 3. Photographer: Roger Roper
- 4. July 1988
- 5. Negative: UTAH STATE HISTORICAL SOCIETY
- 6. South Facade of Building 7. N/A



National Register of Historic Places

Archivist note to the record

Correspondence associated with proposed move: 2012

UNITED STATES DEPARTMENT OF THE INTERIOR NATIONAL PARK SERVICE

NATIONAL REGISTER OF HISTORIC PLACES EVALUATION/RETURN SHEET

REQUESTED ACTION: PROPOSED MOVE

NAME:	liei so	ciety B	ullo	iring	
MULTIPLE Mormon Church E NAME:	Building	gs in U	tah	MPS	
STATE & COUNTY: UTAH, Web	per				
DATE RECEIVED: 3/02/ DATE OF 16TH DAY: DATE OF WEEKLY LIST:	/12			PENDING LIST: 45TH DAY: 4/18/	12
REFERENCE NUMBER: 8800343	38				
NOMINATOR: STATE					
REASONS FOR REVIEW:					
APPEAL: N DATA PROBLEM: OTHER: N PDIL: REQUEST: Y SAMPLE: COMMENT WAIVER: N	N PER	DSCAPE: IOD: DRAFT:	N N N	LESS THAN 50 YEARS: PROGRAM UNAPPROVED: NATIONAL:	N N N
ACCEPT RETURN	REJ	ECT		DATE	
described, will not adversely af Building was originally listed in significant under National Registrole the Relief Society played in communities in Utah. Over the seen significant redevelopment rarity as resource and the curres building's proposed relocation. not be adversely affected by the proposed new site.	e SHPO do fect those of the National ster Criterion promoting years, the t resulting in ent altered of The buildir	qualities for al Register on A, for illughthe spiriturarea surron a substar setting larging's remain ve. There	which of His estratir al and unding itial los ely mit	ng the important early twentieth co	entury s ding's s will
REVIEWER TAU R LUSIO	10.1	DISCIP	TITNE	E HISTORIAN	
TELEPHONE	572	DATE	4/	12/2012	
DOCUMENTATION see attached	d comme		see	e attached SLR Y/N	
If a nomination is returned nomination is no longer ur	ed to the	he nomi nsidera	nati tior	ing authority, the by the NPS.	

(Expires 5/31/2012)

Name of Property			County and State
11. Form Prepared By			
name/title		101275	
organization		date	
street & number		telephone	
city or town		state	zip code
e-mail			
Additional Documentation			
Submit the following items with the cor	mpleted form:		
• Maps: A USGS map (7.5 or	15 minute series) indicating	the property's location	20
• maps. A 0000 map (7.5 or	13 minute series) indicating	the property's location	/II.
A Sketch map for historic dist	ricts and properties having	arge acreage or num	erous resources. Key all
photographs to this map.		3	
 Continuation Sheets 			
Additional items: (Chack with	th the SUDO or EDO for one	additional itams \	
 Additional items: (Check with 	If the Shro of FPO lot ally	additional items.)	
Photographs:			
Submit clear and descriptive photogra	phs. The size of each imag	e must be 1600x1200	0 pixels at 300 ppi (pixels per inch)
or larger. Key all photographs to the s	ketch map.		
Name of Property: Weber Stake	Relief Society Building		
City or Vicinity: Ogden			
County: Weber	State: Utah		
Photographer: Rod Mortenson			
Date Photographed: November 20	10, January 2011		
Description of Photograph(s) and num	ber:		
1 of 3. View of proposed new site from	n across the street. Camera	a facing East	

2 of 3. View of proposed new site from across the street. Camera facing Southeast.

3 of 3. View of proposed new site from across the street. Camera facing South.

Section number ___

United States Department of the Interior National Park Service

_ Page

National Register of Historic Places Continuation Sheet

Name of Property

County and State

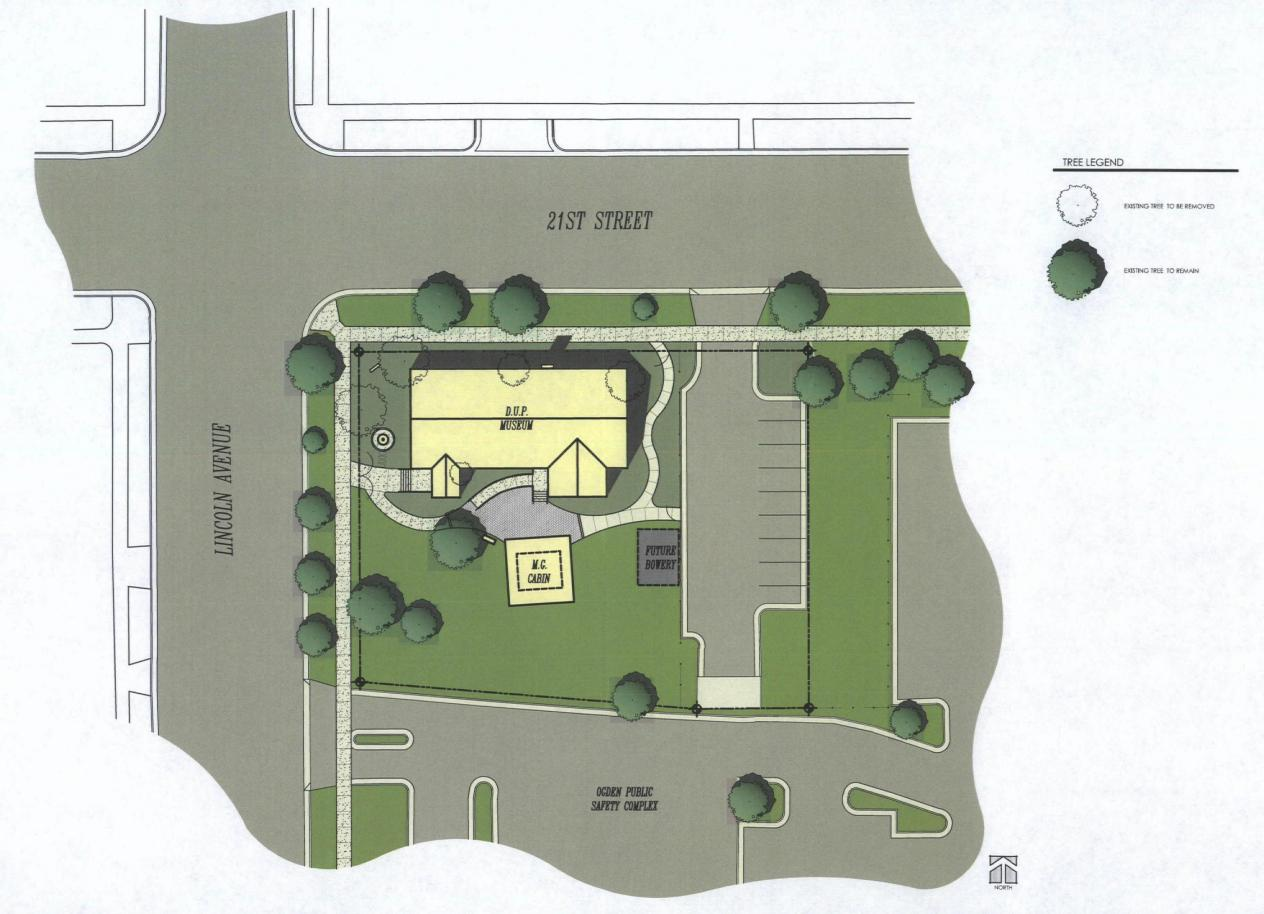
Name of multiple property listing (if applicable)

WEBER STAKE RELIEF SOCIETY BUILDING Weber County UTAH 88003438

PROPOSED MOVE APPROVED

Keeper of the National Register

Date



PROPOSED SITE FOR THE WEBER COUNTY DAUGHTERS OF THE UTAH PIONEERS MUSEUM - OPTION C



Google earth


feet 1000 meters 300

Proposed New Location: Webser Stake Relief Society Blog




1) Proposed site for Weber Stake R.S. Eslag Move











State of Utah

GARY R. HERBERT Governor

GREG BELL Lieutenant Governor

Department of Community and Culture

JULIE FISHER

Executive Director

State History

WILSON G. MARTIN Acting Director

February 17, 2012

CAROL SHULL KEEPER NATIONAL REGISTER OF HISTORIC PLACES 1201 EYE STREET, NW, 8th FLOOR (MS 2280) WASHINGTON, D.C. 20005

Dear Ms. Shull:

According to 36 CFR 60.14 (b), *Relocating properties listed in the National Register*, when a building listed in the register is proposed to be moved it must go through the required review and approval procedures for National Register nominations.

Procedures for Move and New Location

The National Register-listed Weber Stake Relief Society Building (NRIS #88003438) is presently located at 2148 Grant Avenue in the city of Ogden on a large urban city block with two other large buildings and a one-story parking structure that surrounds the building on two sides—all non-historic resources. It currently has an open space to the south of the building which contains the Miles Goodyear Cabin, also listed on the National Register. The Goodyear Cabin will also be moved and will retain the same orientation to the Relief Society Building as it currently does (see separate approval for move letter for the Miles Goodyear Cabin).

The current landscape area is flat, but partially slopes toward the building causing water damage to the basement. The row of large north-facing windows is completely obscured by the parking structure. All of the significant architectural features of the building remain intact as described in the narrative written for the original nomination.

The structure is being moved by a reputable building-moving company with experience in the special needs of historical structures. The company will carefully raise the structure and place on supports according to industry standards and will move it one block away to the new site with a new address of 2104 E. Lincoln Avenue. The new location is one block west of the building's historical site. The new site will continue to have an open yard area to the south. The structure will retain its original orientation and remain the same distance from the street.

The new location is a slightly larger lot than the existing parcel and is made up of mostly grass and trees. The new lot's previous use was as a parking lot and a grassy open space used as a shallow water retention basin for the city of Ogden. The site has some mature trees and will be landscaped appropriately. The structure will continue to face west as it did historically. The distance from the street to the front of the building will be maintained exactly as in the original location.



UTAH STATE HISTORICAL SOCIETY
ANTIQUITIES
HISTORIC PRESERVATION
RESEARCH CENTER & COLLECTIONS

Some on-site parking will be provided at the rear of the building with additional on-street parking available.

Reasons for move

With the remodel of the nearby Ogden LDS temple and tabernacle, a new underground parking structure was proposed right next to the existing DUP museum. The DUP organization was seeking funds to rehabilitate this historic resource and to increase the space needed for their collections as well as to provide both a drier and safer space for their collections in the basement area without having to add to the exterior of the building. At the existing location and in its present condition, two-thirds of the basement of the museum is not excavated and the one-third that is excavated has consistent water and flooding problems. The Church of Jesus Christ of Latter-day Saints offered to purchase the valuable land on

which the DUP museum was located and for that purchase price acquire a new, suitable site for the museum in cooperation with the city of Ogden, pay for a qualified move of the historic building, include a new, fully waterproof basement that would triple the space of the existing basement as well as provide a safe environment for historic collections and artifacts. The foundation will be at the same elevation as the original. Additionally, the LDS church will rehabilitate the existing structure.

Appropriateness of New Setting

The new site is only a block away from the original location and has the same setting and feeling as the original site. Even with the move, the building is remaining in the same general neighborhood; the new location has the same character and feel with no significant changes in surroundings making the new site wholly appropriate for the historic DUP Museum. The structure will maintain its original orientation and remain the same distance from the street, maintaining its southern open yard area.

Effects of the Move on the Structure

The move and new location will have no significant effect on the integrity of the structure.

Effects of the Move on Archeological or Historic Resources at New Location

There were no archeological or historic resources discovered at the new location. This property had been previously developed by the city of Ogden as public parking and water retention.

Impact on Historical Significance

Although the Weber Stake Relief Society Building is historically, rather than architecturally significant, the move of the building to a new nearby site should not impact its significance. The building is the only representative Relief Society building in Ogden. Relief Society activities were once conducted in detached buildings up to the early twentieth century. But then organization of activities in the LDS Church transitioned away from multiple buildings to single buildings with multiple functions. For this reason, the Weber Stake Relief Society Building is iconic, in that it is the only remaining one in the fairly large city of Ogden, and one of only a handful extant in the entire region.

The building will be moved one block to the west to a site with a similar setting to its current one. It will be facing the same direction and same setbacks from the street. The setting will be almost exactly the same as in its current location, so the integrity will be retained. It will be placed on a concrete foundation and retain the same elevation. But this will make the building more useful as a museum and archive. In this regard, the building should still be considered an eligible building for retaining National Register significance.

Please find enclosed current photographs of the properties and a site map describing the proposed move.

The Utah State Historic Preservation Office has followed all the necessary notification and public hearing requirements as spelled out in the regulations 35 CFR 60.14(b)(3). The proposal to move was approved by the Utah State Historic Preservation Officer and Historic Preservation Review Board at its February 16, 2012 meeting.

Thank you for your assistance with this proposal. Should you have any questions please contact Cory Jensen at 801/533-3559, or at coryjensen@utah.gov.

Sincerely,

Wilson Martin

Utah State Historic Preservation Officer

Enclosures



State of Utah

GARY R. HERBERT Governor

GREG BELL
Lieutenant Governor

Department of Community and Culture

JULIE FISHER
Executive Director

State History

WILSON G. MARTIN Acting Director



TO:

Carol Shull, Keeper,

National Register of Historic Places

FROM:

Cory Jensen, National Register Coordinator

Utah State Historic Preservation Office

SUBJECT:

Request for Approval to Move a National Register of Historic Places-

listed property

COMMENTS: Please review

For questions please contact Cory Jensen at 801/533-3559, or coryjensen@utah.gov



ANTIQUITIES
HISTORIC PRESERVATION
RESEARCH CENTER & COLLECTIONS

9/13/12

H32(2280)

APR 1 7 2012

Mr. Wilson Martin State Historic Preservation Officer Utah State History 300 Rio Grande Salt Lake City, UT 84101

Dear Mr. Martin:

Thank you for your correspondence of February 17, 2012, regarding the proposed move of the Weber Stake Relief Society Building in the Weber County, Utah.

In accordance with Federal Regulations 36 CFR 60.14(b), the National Register approves the proposed move of the historic Relief Society Building. Based on the information in your letter, and in the nomination file, the National Register has determined that the property will not suffer an appreciable loss of integrity as a result of the move. The building's significant features and associations will not be adversely affected by the short move within the Ogden community and there are no known historic resources on the proposed new site. Therefore, the Relief Society Building will remain listed in the National Register during and after the move unless integrity is destroyed.

After the Relief Society Building has been relocated and rehabilitated, please provide the National Register with the date of the move, photographs of the building on its new site, a revised map, acreage and verbal boundary description.

Thank you for the opportunity to review the proposed move, and for your interest in maintaining the integrity of the National Register list.

Sincerely,

(Sgd) Paul Lusignan

Paul R. Lusignan Historian National Register of Historic Places National Park Service

National Register of Historic Places

Archivist note to the record

Additional Documentation: 2013

United States Department of the InteriorNational Park Service

NATIONAL REGISTER OF HISTORIC PLACES CONTINUATION SHEET

National Register property file

Nominating Authority (without nomination attachment)

Sect	ion	Page				
		SUP	PLEMENTARY LI	STING RECOR	D	
	NRIS Refe	rence Number:	88003438	Date 1	Accepted:	8/23/2013
	Weber Stal		ciety Building	Weber County	Y	UT State
	Mormon Chu Multiple N		gs in Utah MPS	<u>.</u>		
	Places in subject to notwithsta	accordance we the followi	ed in the Nativith the attack ing exceptions ational Park S	onal Registhed nomination, exclusion	ter of Histion documents, or amo	storic mentation endments,
Ĺ	Signature	of the Keepe	er er	<u>C/23/201</u> Date of Ac	3 tion	=
,	Amended It	tems in Nomin	ation:			
		ated Multiple Proper	ty Listing should read under the MPS cover		Buildings in Ut	ah MPS, as the
	Significance: Criteria Conside	eration A (Religious	Property) should also	be checked as in	the original no	mination.
	under this Crite	rion, the additional d	page 7 and should b ocumentation does n ny justification or hist	ot provide a corre	sponding area	of significance
	These	clarifications	were confirmed	with the UT S	SHPO office	
	DISTRIBUTION	٧:				•

United States Department of the Interior National Park Service / National Register of Historic Places Registration Form NPS Form 10-900 OMB No. 1024-001 JUL 1 2 2013 Weber Stake Relief Society Hall Weber Co., UT County and State Name of Property NAT. REGISTER OF HISTORIC P **United States Department of the Interior** NATIONAL PARK SERVICE National Park Service National Register of Historic Places Registration Form This form is for use in nominating or requesting determinations for individual properties and districts. See instructions in National Register Bulletin, How to Complete the National Register of Historic Places Registration Form. If any item does not apply to the property being documented, enter "N/A" for "not applicable." For functions, architectural classification, materials, and areas of significance, enter only categories and subcategories from the instructions. 1. Name of Property Historic name: Weber Stake Relief Society Building (amendment, additional documentation) Other names/site number: Weber County Daughters of the Utah Pioneers Relic Hall Museum Name of related multiple property listing: (Enter "N/A" if property is not part of a multiple property listing 2. Location Street & number: 2104 Lincoln Avenue County: Weber City or town: Ogden State: UT Not For Publication: Vicinity: 3. State/Federal Agency Certification As the designated authority under the National Historic Preservation Act, as amended, I hereby certify that this X nomination request for determination of eligibility meets the documentation standards for registering properties in the National Register of Historic Places and meets the procedural and professional requirements set forth in 36 CFR Part 60. In my opinion, the property X meets does not meet the National Register Criteria. I recommend that this property be considered significant at the following level(s) of significance: national statewide X local Applicable National Register Criteria: X ASignature of certifying official/Title: Date Utah Division of State History/Office of Historic Preservation

State or Federal agency/bureau or Tribal Government

Weber Stake Relief Society Hall Name of Property	Weber Co., UT County and State		
In my opinion, the property meets doe			
Signature of commenting official:	Date		
Title:	State or Federal agency/bureau or Tribal Government		
4. National Park Service Certification			
I hereby certify that this property is:			
entered in the National Register			
determined eligible for the National Register			
determined on eligible for the National Register	er		
removed from the National Register			
other (explain:)			
ouler (explain.)			
CP NA.	c/23/2013		
Signature of the Keeper	Date of Action		
5. Classification			
Ownership of Property			
(Check as many boxes as apply.) Private:			
Public – Local			
Public – State			
Public – Federal			
Category of Property			
(Check only one box.)			
Building(s)			
District			
Site			

eber Stake Relief Societ me of Property	ty Hall		Weber Co., UT County and State
			County and State
Structure			
Object			
Number of Resource	ces within Prope	*tv	
(Do not include prev		urces in the count)	
Contributing 1		Noncontributing	huildings
			buildings
-		10	sites
			structures
			objects
1		0	Total
6. Function or Use Historic Functions (Enter categories fro RELIGION: religio	om instructions.)	viously listed in the Natio	onal Register N/A
	_		
Current Functions			
(Enter categories fro			
		nuseum_	
(Enter categories fro		nuseum_	
(Enter categories fro		nuseum_	

der Stake Keller Society Hall	Weber Co., OT
e of Property	County and State
7. Description	
Architectural Classification	
(Enter categories from instructions.)	
LATE VICTORIAN: Gothic	
Dill vicionality Count	
Materials: (enter categories from instructions.)	
Principal exterior materials of the property: BRIG	CK, STONE, CONCRETE

Mahar Ca LIT

Narrative Description

Mohar Stake Balief Society Hall

(Describe the historic and current physical appearance and condition of the property. Describe contributing and noncontributing resources if applicable. Begin with **a summary paragraph** that briefly describes the general characteristics of the property, such as its location, type, style, method of construction, setting, size, and significant features. Indicate whether the property has historic integrity.)

Summary Paragraph

The previously listed Weber Stake Relief Society Building (NRIS # 88003438), located in Ogden, Weber County, was moved to a new location at 2104 Lincoln Avenue, a block west of the former location (2148 Grant Avenue). The building was reestablished at the new site and ready for use in December 2012. Also, the Miles Goodyear Cabin (NRIS #71000866), which was located adjacent to the building at the former site was also moved to the current site, still adjacent to the Relief Society Building. The former site was undergoing new construction that would have resulted in the demolition of both buildings. Below is a description of the new site and rehabilitation of the building that was part of the move.

Narrative Description

Setting

The new location is slightly larger than the parcel that the building occupied on Grant Avenue, providing a more protected open space—similar to its historic setting. The current landscape area is very similar to the original. It is flat with landscaping of lawn and various shrubs and deciduous trees. The site has some mature trees and has been landscaped appropriately. The primary façade continues to face west, as it did at the former site, and the distance from the street

Weber Stake Relief Society Hall

Weber Co., UT

Name of Property

County and State

to the building has been maintained exactly, as has the ground-level elevation. Since the building is no longer encumbered as it was by an encroaching parking structure at the former site, the entire building is now much more visible to the public, as it would have been historically.

Curved concrete and brick-paved walkways provide access (including ADA accessibility) to the various entrances. A below-grade stairwell provides access to the basement entryway on the north elevation. As it is an urban setting, there is a small asphalt surfaced parking lot behind the building. A decorative metal fence surrounds a portion of the property as well. There is a small, brick-paved plaza and walkway from the museum to the Miles Goodyear Cabin (NRIS #71000866), which was also moved to the site, and from the parking lot at the rear of the museum to Lincoln street at the front (west).

New Foundation

The building was placed on a new full basement of poured concrete, on top of which is a concrete block foundation. Stone from the original foundation was reused to face the new foundation, from the brick walls down to grade level, retaining the historical appearance. The new basement is divided up into a number of storage and exhibit spaces along with restrooms and mechanical rooms in order to leave the main floor open for exhibits.

Building Exterior

The exterior has undergone minor rehabilitation to return it to a more historic appearance. Minor brick repair was completed and mortar repointed with like soft mix to match color and softness of the historic mortar. The brick was then carefully cleaned with a light detergent—no harsh methods or power spraying—and still retains its weathered patina.

The original exterior doors were sanded, filled, painted and re-hung with good weather stripping. All historic windows, including basement windows were retained and restored with sanding and painting. On the main floor interior, and entire exterior, the moldings and woodwork were all retained, filled and repainted. The roof has received new asphalt shingles in the past five years to replace the older asphalt roofing.

Historic architectural detail had been lost more recently beneath a monochrome paint job in the faux half-timbered gables. In historic photographs it is apparent the decorative half-timbering in the south- and east-facing gables was a darker color that contrasted with the lighter color plaster beneath. This paint scheme in both rear gables has been restored, and the timbers now contrast with the stucco walls.

Building Interior

The existing attic trusses were repaired with like sister members where they had failed over time. All other existing flooring, wood molding and windows were retained and restored.

New furnaces and air conditioning were installed in the basement with the existing chimney being repaired and used for venting the new HVAC system. A handicap lift and walkout stair were added as required by code for the new basement. Around the new lift the stairway to the basement had to be reworked for safety reasons and to accommodate the lift but this space had

Weber Stake Reli	ef Societ	y Hall							Weber Co., UT
Name of Property									County and State
1 1 1		- 1	1 * .	C /1	1	*1 1*	TT	1 11	 1

been altered many times over the history of the building. Handrails, newel posts and balusters were made to match the historic handrails.

Existing floor vents were used for the new mechanical and no changes were made on the main floor for this new system. Electrical was carefully updated without any damage to the historic fabric. The minor plumbing that existed was completely replaced and only exists in the new basement.

Although the building has been moved to a new site, the setting is very near the appearance of the original before more modern structures had altered the landscape. Through careful rehabilitation of the exterior and public interior spaces, and low-impact modern upgrades in the basement, the Weber Stake Relief Society Building retains its historical integrity and will be a better utilized building in the community.

Weber Sta	ake Relief Society Hall	Weber Co., UT County and State
	tatement of Significance	———
0. 0	tatement of Significance	
	icable National Register Criteria x "x" in one or more boxes for the criteria qualifying the property for the criteria qualifying the criteria	or National Register
Х	A. Property is associated with events that have made a signification broad patterns of our history.	ant contribution to the
	B. Property is associated with the lives of persons significant in	our past.
Х	C. Property embodies the distinctive characteristics of a type, p construction or represents the work of a master, or possesses or represents a significant and distinguishable entity whose of individual distinction.	s high artistic values,
	D. Property has yielded, or is likely to yield, information imporhistory.	tant in prehistory or
	ria Considerations x "x" in all the boxes that apply.)	
	A. Owned by a religious institution or used for religious purpos	ses
X	B. Removed from its original location	
	C. A birthplace or grave	
	D. A cemetery	
	E. A reconstructed building, object, or structure	
	F. A commemorative property	
	G. Less than 50 years old or achieving significance within the p	oast 50 years
(Ente	s of Significance er categories from instructions.) LIGION CIAL HISTORY	

Weber Stake Relief Society Hall	Weber Co., UT
Name of Property	County and State
7	
Period of Significance	
Significant Dates	
Significant Person (Complete only if Criterion B is marked above.)	
_N/A	
Cultural Affiliation N/A	
Architect/Builder Unknown	
Statement of Significance Summary Paragraph (Prov level of significance, applicable criteria, justification for applicable criteria considerations.)	
Narrative Statement of Significance (Provide at least of significance.)	ne paragraph for each area of
9. Major Bibliographical References	
Bibliography (Cite the books, articles, and other sour	ces used in preparing this form.)

Weber Stake Relief Society	/ Hall		Weber Co., UT
Name of Property	County and State		
Previous docume	ntation on file (NPS):		
X previously listed previously determined a National recorded by History recorded by H	ermination of individual lid in the National Register rmined eligible by the National Historic Landmark storic American Buildings storic American Engineering toric American Landscape storic storic American Landscape storic storic American Landscape storic American Landscape storic	ional Register Survey # ng Record #	n requested
Primary location of			
X State Historic I			
Other State age	ncy		
Federal agency Local government	ent		
University	711 0		
Other			
Name of reposi	tory:		
	Survey Number (if assign	ned):	
10. Geographical Da	ıta		
Acreage of Propert	y0.525 acres		
Use either the UTM	system or latitude/longitud	e coordinates	
Latitude/Longitude Datum if other than V (enter coordinates to 1. Latitude: 41.2288	WGS84:6 decimal places)	tude: -111.975487°	
Or UTM References Datum (indicated on	USGS map):		
NAD 1927 o	r NAD 1983		
1. Zone:	Easting:	Northing:	

Weber Stake Reli	ef So	ciety F	Hall					Weber Co., UT	
Name of Property								County and State	
	_	_		-	 - 4	 - 4		 	

Verbal Boundary Description (Describe the boundaries of the property.)

BEGINNING AT THE NORTHWEST CORNER LOT 6, BLOCK 47, PLAT 'A', OGDEN CITY SURVEY, AND RUNNING THENCE SOUTH 89°03'41" EAST ALONG THE NORTH LINE OF SAID LOT 6 A DISTANCE OF 173.12 FEET TO A POINT ON A LINE THAT IS 0.50 FEET PERPENDICULARLY EAST OF A CONCRETE CURB LINE; THENCE SOUTH 01°06'37" WEST ALONG SAID LINE PERPENDICULAR TO AND PARALLEL WITH SAID CURB LINE 135.92 FEET TO A POINT ON A WROUGHT IRON FENCE LINE; THENCE WESTERLY ALONG SAID FENCE LINE THE FOLLOWING (3) COURSES: (1) NORTH 89°16'10" WEST 43.25 FEET, (2) NORTH 84°17'33" WEST 80.61 FEET, (3) NORTH 85°27'54" WEST 49.35 FEET TO A POINT ON THE WESTERLY LINE OF SAID LOT 6; THENCE NORTH 00°57'00" EAST ALONG SAID WESTERLY LINE 126.28 FEET TO THE POINT OF BEGINNING.

Boundary Justification (Explain why the boundaries were selected.)

The boundary is the current tax parcel for the property where the building was recently moved.

11. Form Prepared By		
name/title: Rod Mortensen and Cory organization: Utah Division of State I street & number: 300 S. Rio Grande St	History	HPO Staff)
city or town: Salt Lake City state e-mail coryjensen@utah.gov		zip code:_84101
telephone: 801/245-7242		
date: June 13, 2013		

Additional Documentation

Submit the following items with the completed form:

• Maps: A USGS map or equivalent (7.5 or 15 minute series) indicating the property's location.

Weber Stake Relief Society Hall

Weber Co., UT
County and State

Name of Property

- **Sketch map** for historic districts and properties having large acreage or numerous resources. Key all photographs to this map.
- Additional items: (Check with the SHPO, TPO, or FPO for any additional items.)

Photographs

Submit clear and descriptive photographs. The size of each image must be 1600x1200 pixels (minimum), 3000x2000 preferred, at 300 ppi (pixels per inch) or larger. Key all photographs to the sketch map. Each photograph must be numbered and that number must correspond to the photograph number on the photo log. For simplicity, the name of the photographer, photo date, etc. may be listed once on the photograph log and doesn't need to be labeled on every photograph.

Photo Log

Name of Property: Weber Stake Relief Society Building

City or Vicinity: Ogden

County: Weber State: Utah

Photographer: Christopher Hansen and Rod Mortensen

Date Photographed: Winter 2012, March/April 2013

Description of Photograph(s) and number, include description of view indicating direction of camera:

- 1 of 8. South and west elevations of building, showing site. Camera facing northeast.
- 2 of 8. South and west elevations of building. Camera facing northeast.
- 3 of 8. North and west elevations of building. Camera facing southeast.
- 4 of 8. North and east elevations of building. Camera facing southwest.
- 5 of 8. South and east elevations of building. Camera facing northwest.
- 6 of 8. Building in transport to new site. Camera facing west.
- 7 of 8. Building interior, main floor. Camera facing southwest.
- 8 of 8. Building interior, basement. Camera facing southwest.

Weber Stake Relief Society Hall	Weber Co., UT		
Name of Property	County and State		

Paperwork Reduction Act Statement: This information is being collected for applications to the National Register of Historic Places to nominate properties for listing or determine eligibility for listing, to list properties, and to amend existing listings. Response to this request is required to obtain a benefit in accordance with the National Historic Preservation Act, as amended (16 U.S.C.460 et seq.).

Estimated Burden Statement: Public reporting burden for this form is estimated to average 100 hours per response including time for reviewing instructions, gathering and maintaining data, and completing and reviewing the form. Direct comments regarding this burden estimate or any aspect of this form to the Office of Planning and Performance Management. U.S. Dept. of the Interior, 1849 C. Street, NW, Washington, DC.

NPS Form 10-900-a OMB No. 1024-0018

United States Department of the InteriorNational Park Service

2104 Lincoln Ave

Olden, Weber County, Utah

Latitude 41.228897* Longitude -111.975487*

National Register of Historic Places Continuation Sheet

Section number	Maps	Page	13
----------------	------	------	----

Name of Prop	erty
County and St	ate
Name of multi	ple listing (if applicable)

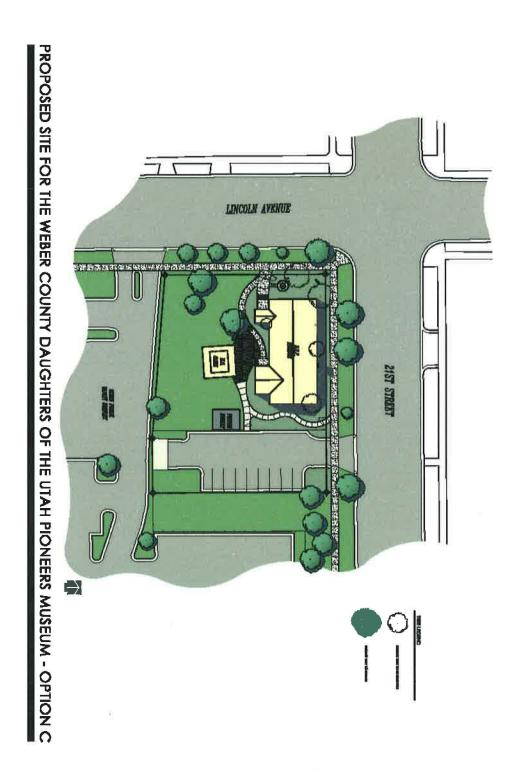


United States Department of the InteriorNational Park Service

National Register of Historic Places Continuation Sheet

Section number Maps Page 14

Name of Property
County and State
Name of multiple listing (if applicable)





0 Feet 345 Feet



Weber Stake Relief Society Building

2104 Lincoln Ave

Ogden, Weber County, Utah

Latitude 41.228897° Longitude -111.975487°



PROPOSED SITE FOR THE WEBER COUNTY DAUGHTERS OF THE UTAH PIONEERS MUSEUM - OPTION C

















National Register of Historic Places

Archivist note to the record

Correspondence

The Correspondence consists of communications from (and possibly to) the nominating authority, notes from the staff of the National Register of Historic Places, and/or other material the National Register of Historic Places received associated with the property.

Correspondence may also include information from other sources, drafts of the nomination, letters of support or objection, memorandums, and ephemera which document the efforts to recognize the property.

UNITED STATES DEPARTMENT OF THE INTERIOR NATIONAL PARK SERVICE

NATIONAL REGISTER OF HISTORIC PLACES EVALUATION/RETURN SHEET

REQUESTED ACTION: NOMINATION

PROPERTY Weber Stake Relief Society Building

NAME:

MULTIPLE Mormon Church Buildings in Utah, 1847--1936 MPS

NAME:

STATE & COUNTY: UTAH, Weber

DATE RECEIVED: 12/30/88 DATE OF PENDING LIST: 1/10/89
DATE OF 16TH DAY: 1/20/89 DATE OF 45TH DAY: 2/13/89

DATE OF WEEKLY LIST:

REFERENCE NUMBER: 88003438

NOMINATOR: STATE

REASONS FOR REVIEW:

APPEAL: N DATA PROBLEM: N LANDSCAPE: N LESS THAN 50 YEARS: N OTHER: N PDIL: N PERIOD: N PROGRAM UNAPPROVED: N REQUEST: N SAMPLE: N SLR DRAFT: N NATIONAL:

COMMENT WAIVER: N

ACCEPT __RETURN __REJECT __2/3/89 DATE

ABSTRACT/SUMMARY COMMENTS:

This building is historically significant based on its association with the Relief Society, a women's organization within the LDS Church. The Mormon Relief Society context outlined in the cover form only extends the significance paried to 1920, but the individual form for this property justifyes extending the period to 1926.

RECOM./CRITERIA Accept-A
REVIEWER Noble
DISCIPLINE Historian

DOCUMENTATION see attached comments Y/N see attached SLR Y/N

CLASSIFICATION		
countreso	urce type	
STATE/FEDERAL AGENCY	CERTIFICATION	
FUNCTION		
historiccur	rent	
DESCRIPTION		
architectural classmaterialsdescriptive text	sification	
SIGNIFICANCE		
Period Areas of	SignificanceChec	k and justify below
Specific dates Statement of Significa	Builder/Ar ance (in one paragr	chitect caph)
context	reas checked nce to the resource tegrity to signific	
BIBLIOGRAPHY	No.	
GEOGRAPHICAL DATA	CATE OF THE CONTRACT OF THE CO	2 187
	rbal boundary descrundary justification	
ACCOMPANYING DOCUMENT	ATION/PRESENTATION	
sketch mapsUS	GS mapsphotog	graphspresentation
OTHER COMMENTS		
Questions concerning	this nomination may	
	THE RESERVE TO THE PARTY OF THE	Phone
Signed		Date



MAYOR
L. Clifford Goff
ASST. MAYOR
Barbara B. Dirks
COUNCIL
Robert H. DeBoer
Robert E. Higginson
Bonnie McDonald
Michael Miller
Darrell J. Saunders
CITY MANAGER
Cowies Mallory

OGDEN CITY

HEART OF THE GOLDEN SPIKE EMPIRE

CITY COUNCIL 2549 WASHINGTON BLVD.

OGDEN, UTAH 84401

(801) 399-8318

August 1, 1988

Wilson Martin Utah State Historic Preservation Office 300 Rio Grande Salt Lake City, Utah 84101

Dear Mr. Martin:

In accordance with the requirements of the Certified Local Government Program, we have reviewed the request of the Daughters of the Utah Pioneers to place the Relief Society Building in Ogden onto the National Register for Historic Places. Both the Ogden City Landmarks Commission and the Ogden City Council approved the proposal unanimously.

Sincerely,

L. Clifford Goff Mayor

Bernard Allen, Chair

Ogden City Landmarks Commission

National Register of Historic Places

Archivist note to the record

Correspondence associated with 2013 additional documentation

UNITED STATES DEPARTMENT OF THE INTERIOR NATIONAL PARK SERVICE

NATIONAL REGISTER OF HISTORIC PLACES EVALUATION/RETURN SHEET

REQUESTED ACTION: ADDITIONAL DOCUMENTATION
PROPERTY Weber Stake Relief Society Building NAME:
MULTIPLE Mormon Church Buildings in Utah MPS NAME:
STATE & COUNTY: UTAH, Weber
DATE RECEIVED: 7/12/13 DATE OF PENDING LIST: DATE OF 16TH DAY: DATE OF 45TH DAY: 8/28/13 DATE OF WEEKLY LIST:
REFERENCE NUMBER: 88003438
NOMINATOR: STATE
REASONS FOR REVIEW:
APPEAL: N DATA PROBLEM: N LANDSCAPE: N LESS THAN 50 YEARS: N OTHER: N PDIL: N PERIOD: N PROGRAM UNAPPROVED: N REQUEST: Y SAMPLE: N SLR DRAFT: N NATIONAL: N
COMMENT WAIVER: N
ACCEPTRETURNREJECTDATE
ABSTRACT/SUMMARY COMMENTS:
The information provided documents that the recent move did not adversely affect those qualities for which the Weber Stake Relief Society Building was originally listed in the National Register of Historic Places. The property is significant under National Register Criterion A, for illustrating the important early twentieth century role the Relief Society played in promoting the spiritual and temporal welfare of Mormon communities in Utah. Over the years, the area surrounding the building's original site had been significantly redeveloped resulting in a substantial loss of integrity of setting. The building's rarity as a resource and its relocation to a compatible nearby setting largely mitigated the effects of the building's relocation. The building's remaining significant features and associations were not adversely affected by the small move. The building meets Criteria Consideration B for moved properties as the surviving property most importantly associated with the early twentieth century establishment of the Weber Stake Relief Society in Ogden.
RECOM. / CRITERIA Accept ADD Mond Documentation
TELEPHONE DATE 8/23/13
TELEPHONE DATE 8/23/13
DOCUMENTATION see attached comments Y/N see attached SLR(Y/N
If a nomination is returned to the nominating authority, the



GARY R. HERBERT
Governor


GREG BELL
Lieutenant Governor

Julie Fisher
Executive Director
Department of
Heritage & Arts



Brad Westwood

Director



July 8, 2013

CAROL SHULL KEEPER NATIONAL REGISTER OF HISTORIC PLACES 1201 "I" (EYE) STREET, NW, 8th FLOOR (MS 2280) WASHINGTON, D.C. 20005

Dear Ms. Shull:

Enclosed please find the registration form and documentation for the following National Register nominations, multiple property submission, additional documentation, and request for removal, that have been approved by the State Historic Preservation Review Board and the Utah State Historic Preservation Officer for nomination to the National Register of Historic Places:

Historic Resources of South Jorday, Utah MPS	Salt Lake Co.
Mabey, Albert & Celestine, House	Salt Lake Co.
Bennion, Howard & Marian, House	Salt Lake Co.
Avenues Historic District (amendment)	Salt Lake Co.
Weber Stake Relief Society Bldg (additional doc.)	Weber Co.
Goodyear, Miles, Cabin, (additional doc.)	Weber Co.
Box Elder H.S. Gymnasium (request for removal)	Box Elder Co.

Thank you for your assistance with these nominations. Please contact me at 801/245-7242, or at coryjensen@utah.gov if you have any questions.

J. Cory Jensen

Architectural Historian

National\Register Coordinator
Office of Historic Preservation

Enclosures





GARY R. HERBERT

Governor

GREG BELL
Lieutenant Governor

Julie Fisher
Executive Director
Department of
Heritage & Arts



Brad Westwood Director



TO:	Carol Shull, Keeper, National Register of Historic Places
FROM:	Cory Jensen, National Register Coordinator Utah State Historic Preservation Office
SUBJECT:	National Register Nomination
The following	ng materials are submitted on this Zud day of July, 2013
for the nomi	nation of the Weber Stake R.S. Building (amendment, add. doc.)
to the Nation	nal Register of Historic Places:
1	Original National Register of Historic Places nomination form
-	Multiple Property Documentation form
8	Photographic Prints
>	Supplemental Photographs (prints, photocopies, or image files on CD
1	Gold Archival CD-R w/Image Files & Nomination PDF
1	Original USGS Map(s) or Google/Bing Maps Lat/Long printout
1	Sketch Map(s)/Figure(s)
1	Pieces of Correspondence
	Other

COMMENTS: Please review

For questions please contact Cory Jensen at 801/245-7242, or coryjensen@utah.gov

Wilson G. Martin State Historic Preservation Officer Utah State Historical Society 300 Rio Grande Salt Lake City, Utah 84101

Dear Mr. Martin,

In accordance with the requirements of the Certified Local Government Program, we have reviewed the proposed National Register nominations listed below and by majority approval of the Historic Preservation Commission of OCHEN CITY. We recommend that they be submitted for inclusion in the National Register.

The following nominations were considered and approved:

WEBER STAKE Relief Society Bulding 2104 LINCULN

Miles Goodyfun Colon 2104 Linculn

Chair of Historic Preservation Commission

Date Mry 23, 2013

Mayor or County Commission Chair

Date 5/24/2013



GARY R. HERBERT

Governor

GREG BELL
Lieutenant Governor

Julie Fisher

Executive Director


Department of

Heritage & Arts



Brad Westwood

Director



July 8, 2013

CAROL SHULL KEEPER NATIONAL REGISTER OF HISTORIC PLACES 1201 "I" (EYE) STREET, NW, 8th FLOOR (MS 2280) WASHINGTON, D.C. 20005

Dear Ms. Shull:

Enclosed please find the registration form and documentation for the following National Register nominations, multiple property submission, additional documentation, and request for removal, that have been approved by the State Historic Preservation Review Board and the Utah State Historic Preservation Officer for nomination to the National Register of Historic Places:

Historic Resources of South Jorday, Utah MPS	Salt Lake Co.
Mabey, Albert & Celestine, House	Salt Lake Co.
Bennion, Howard & Marian, House	Salt Lake Co.
Avenues Historic District (amendment)	Salt Lake Co.
Weber Stake Relief Society Bldg (additional doc.)	Weber Co.
Goodyear, Miles, Cabin, (additional doc.)	Weber Co.
Box Elder H.S. Gymnasium (request for removal)	Box Elder Co.

Thank you for your assistance with these nominations. Please contact me at 801/245-7242, or at coryjensen@utah.gov if you have any questions.

J. Cory Jensen

Architectural Historian

National Register Coordinator
Office of Historic Preservation

Enclosures

