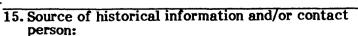
KENTUCKY HISTORIC RESOURCES Individual Inventory Form

Resource	# MA-236
Madison	County

1.	Name of Resource: Brutus & Pattie Field Clay House	16. Date:
		Original Building 1880 [5]
z.	Original Owner:	Addition []
2	Brutus and Pattie Field Clay Other Names:	17. Style:
J.	Smith House	Queen Anne [45]
4.	Prehistoric Site Building X Object	18. Architect/Builder:
	Historic Site Structure Other	Des Jardins
5.	Location:	19. No. of Stories: [2.0]
	West of Richmond on the Lexington	20. Original Floor Plan:
	Road or US 25 North	Central Passage [CP]
6.	Owner's Name:	21. Single Pile Double Pile X N.A.
	Mrs. G. Murray Smith	22. Roof Form & Material: Original X Mansard/Slate Not Original
7.	Owner's Address:	23. Structural Material:
	Lexington Road	Brick [B]
	Richmond, Ky. 40475	24. Exterior Material: [B]
8.	Evaluation: [N]	Brick []
9.	Recognition & Date:	25. Foundation Material:
	Nat.Landmark Local Landmark	Stone [S]
	Nat.Register HABS/HAER	26. Major Alterations: None X
	Highway Marker KY Inventory 1983	Moved/Rebuilt Other
	KY Landmark Certificate	Additions
10.	N.R.Status & Date:	27. Special Features:
11.	N.R.Group:	None
	District Name: []	28. Outbuildings: Brick Carriage House
	Mult.Resource Area: Madison []	Brick Cook's House
	Thematic Name: []	29. Original Function: Single Dwelling [01A]
12.	Historical Theme:	
	Primary: Architecture [030]	30. Present Use: Single Dwelling
	Secondary: Politics [250] Other: []	
12		31. Condition: Good Good Good
10.	Statement of Significance:	
	See attached.	North Richmond
	bee attached.	Bypass Folential Collidor
		33. Attach Photos:
		Roll: Photo Nos: No. of Slides:
		5 1-4
	[·]	39-44
$\overline{14}$.	History:	
	•	
	See attached	
		The state of the s



person: Mrs. G. Murray Smith

E. Johnson Polk

DeedBook 13 page 216 Christopher Field

34. Prepared by: H. Powell & S. Willis 35. Organization: Mad. Co. Hist. Society 36. Date: 1985 Resurvey 37. New Survey

to Pattie A. Field 287 acres (originally part of Chenault Farm

KENTUCKY HISTORIC RESOURCES Individual Inventory Form

Resource # MA 236

38.	UTM Point of Primary Building: Quadrant: Richmond North	Zone	Easting	Northing		G.I.S. Mod. [Coordi.Accuracy []
41.	UTM Points of Boundary (for N. R. A. 16737250418296 B. 16736960418299 C. 16736900418299	0	e sites only): D. E. F.	16 7371 	<u>85</u> <u>4</u>	183120 	
42.	Total Acreage in Present Property	:	43. Acreas	ge included in p	propose	d N.R. boundary: 13.90	

44. Site Plan (and boundary description and justification for N.R. sites):

See attached.

















45. Description and House Plan:

The Clay House is an asymmetrical multiplaned house similar in form to three other Des Jardins houses in Richmond which were included in the Richmond MRA. It is a three story brick residence with a mansard slate roof. The house has 15 rooms with 16 foot ceilings on the first floor, 14 foot ceilings on the second floor, and a third story reserved for servants. Floors are pine and the doors butternut with walnut trim. There is an octagonal bay which contains the library. The house has an ashlar limestone foundation. The date 1880 is inscribed in the stone molding over the windows. Sandstone is used as an accent and for the window sills. There is a one-story wrap around porch and a smaller porch in the second story. The entry is recessed in an arched section. Stained glass is used as an accent especially in the large window at the turn of the stairs. The multicolored slate roof is capped with finials.

The outbuildings were made from brick salvaged from an earlier house on the site. They are one story. The carriage house is four bay with a jerkin head roof. The cook's house is a T-plan of three bays on the front facade.

Page 3 of 6

MA - 236

Brutus & Pattie Field Clay House

14. History

Brutus Junius Clay, the son of Cassius M. Clay and Mary Jane Warfield, was born at Whitehall in 1847. He was educated in the Madison County schools and was taught by Jason Chenault. Clay attended Transylvania and the University of Michigan where he received a bachelor of science degree in civil engineering. He became the president of Ford Lumber Company and the Waco Mining and Manufacturing Company. He was also part of an enterprise which raised cotton in Bolivar County, Mississippi.

Clay was active in state and local politics and was appointed by President McKinley to be a representative of the United States at the Paris Exposition in 1900. He subsequently became the United States minister to Switzerland in 1905. He served in that capacity for four years under both President Roosevelt and President Taft.

Brutus Clay married Pattie A. Field in Louisville. She was the daughter of Colonel Christopher E. Field, a large plantation owner in Mississippi. When she died in 1891, Clay donated funds to start the Pattie A. Clay Infirmary as a memorial. (The Infirmary evolved into the present Pattie A. Clay Hospital which serves the Madison County area.) Brutus Clay's second wife was Lalla Marsteller of Nicholasville.

The Clays retained des Jardins, an architect from Cincinnati, to design their house in 1880. Des Jardins worked on the following public and private buildings in Richmond from 1880 to 1887:

Amberly (West Richmond Historic District, National Register 1983)

Bennett House (West Richmond Historic District, National Register 1983)

Elmwood (eligible for National Register as part of Richmond MRA 1983)

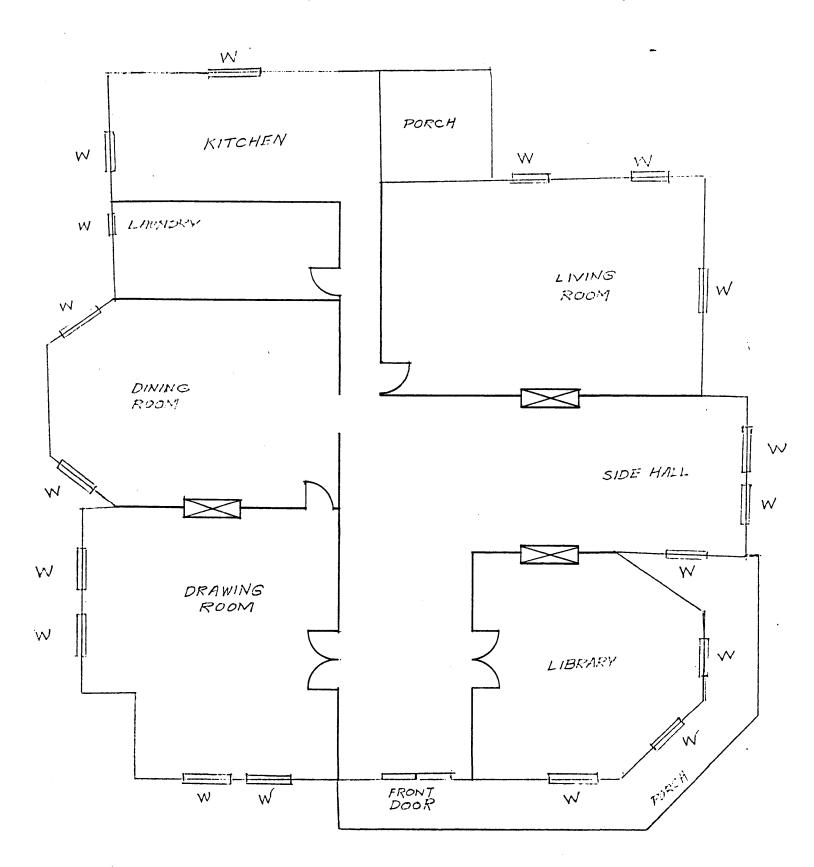
Glyndon Hotel (Richmond Historic Commercial District, National Register 1976)

Burnamwood Addition (Richmond MRA, National Register 1983)

Sources:

- E. Polk Johnson, A History of Kentucky and Kentuckians, Vol. II, Chicago: Lewis, 1912, pp. 820-821.
- Carman and Powell, Inc. Multiple Resource Area Nomination for Richmond, Kentucky. January, 1983.

Brutus Clay House Madison County MRA 1986



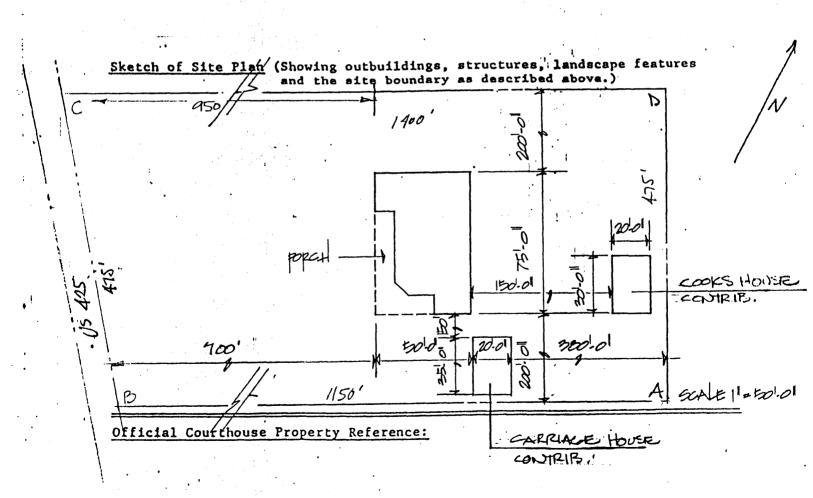
FIRST FLOOR WINDOW FLAN- LYNWOOD

BY: D. SMITHLY 8-18-85

KENTUCKY HISTORIC RESOURCE INVENTORY SUPPLEMENT BOUNDARY AND LOCATION INFORMATION

Historic Property Name Clay House Site Ma-236 Multiple Resource/Thematic Nomination Title MADISON COUNTY MRA						
U.T	.M.	Coordinates - Li	st multiple UT	Ms if prope	rty is ten or	more acres.
٨.	16	737250	4182960	D. 16	737185	4183120
В.	16	736960	4 1 8 2 8 6 0	E		
c.	16	736900	4 1 8 299 0	F	•	
Ver	bal	Boundary Descrip	tion	Acreage	13.90	

From a point of beginning or Point A which is 400 feet southeast of the building's southeast corner; then southwest 1150 feet to point B; then northwest 475 feet to point C; then northeast 1400 feet to point D; then southeast 475 feet to point A or the point of beginning.



Page 6 of 6 MA-236 Brutus & Pattie Field Clay House

Statement of Significance

The Brutus and Pattie Field Clay House is significant under Criterion C for the period 1880 as an example of how the Queen Anne style was built in Madison County with its advancing planes, multi-colored roof, use of different materials in the facade, and wrap-around porch on a double-pile central passage house.

Verbal Boundary Justification

The boundary was chosen arbitrarily to provide a minimal setting for the house and to preserve its setback from the road (U.S. 421). The boundary also encloses all of the contributing domestic elements.

The boundary contains three contributing buildings.