


> UNITED STATES DEPARTMENT OF THE INTERIOR NATIONAL PARK SERVICE

NATIONAL REGISTER OF HISTORIC PLACES PROPERTY PHOTOGRAPH FORM

Home.




SEE INSTRUCTIONS IN HOW TO COMPLETE NATIONAL REGISTER FORMS TYPE ALL ENTRIES -- ENCLOSE WITH PHOTOGRAPH

1	NAME			
	HISTORIC	John Tyler Home (Sherwood Fores	t)	
	AND/OR COMMON	Sherwood Forest		
2	LOCATION			
	CITY, TOWN	<u>X</u> VICINITY OF Charles City	COUNTY Charles City	STATE Virginia
3	PHOTO REFI	ERENCE		
	PHOTO CREDIT	Ben Levy	DATE OF PHOTO JU	Ly 1974
	NEGATIVE FILED AT	Historic Sites Survey, National Washington, D.C. 20240	Park Service, 1100	L Street NW.,
4	IDENTIFICA	TION		
	DESCRIBE VIEW, DIRECTIO	DN, ETC. IF DISTRICT, GIVE BUILDING NAME & STREET		ΡΗΟΤΟ ΝΟ.
		Back lawn, facing northeast to	rear entrance, John	Tyler



> UNITED STATES DEPARTMENT OF THE INTERIOR NATIONAL PARK SERVICE

NATIONAL REGISTER OF HISTORIC PLACES PROPERTY PHOTOGRAPH FORM



SEE INSTRUCTIONS IN HOW TO COMPLETE NATIONAL REGISTER FORMS TYPE ALL ENTRIES -- ENCLOSE WITH PHOTOGRAPH

1	NAME				
	HISTORIC	John Tyler Home (Sherwood Forest	=)		
	AND/OR COMMON	Sherwood Forest			
2	LOCATION				
	CITY, TOWN	<u>X</u> VICINITY OF Charles City	COUNTY Charles City	STATE Virginia	
3	PHOTO REF	ERENCE		-	
	PHOTO CREDIT	Ben Levy	DATE OF PHOTO Ju	ly 1974	
	NEGATIVE FILED AT	Historic Sites Survey, National Washington, D.C. 20240	Park Service, 1100	L Street NW.,	
4	IDENTIFICA	TION			

DESCRIBE VIEW, DIRECTION, ETC. IF DISTRICT, GIVE BUILDING NAME & STREET


PHOTO NO.

Front yard, facing southwest to front entrance, John Tyler Home.



> UNITED STATES DEPARTMENT OF THE INTERIOR NATIONAL PARK SERVICE

NATIONAL REGISTER OF HISTORIC PLACES PROPERTY PHOTOGRAPH FORM




SEE INSTRUCTIONS IN HOW TO COMPLETE NATIONAL REGISTER FORMS TYPE ALL ENTRIES -- IENCLOSE WITH PHOTOGRAPH

1	NAME HISTORIC	John Tyler Home (Sherwood Forest	t)	
	AND/OR COMMON	Sherwood Forest		
2	LOCATION			
	CITY, TOWN	<u>X</u> VICINITY OF Charles City	COUNTY Charles City	STATE Virginia
3	PHOTO REFI	ERENCE		
	PHOTO CREDIT	Ben Levy	DATE OF PHOTO July	1974
	NEGATIVE FILED AT	Historic Sites Survey, National Washington, D.C. 20240	Park Service, 1100 L	Street NW.,
4	IDENTIFICA	TION		
	DESCRIBE VIEW, DIRECTIO	DN, ETC. IF DISTRICT, GIVE BUILDING NAME & STREET		PHOTO NO.
		Front lawn, facing southeast to Home.	front entrance, John	Tyler



> UNITED STATES DEPARTMENT OF THE INTERIOR NATIONAL PARK SERVICE

NATIONAL REGISTER OF HISTORIC PLACES PROPERTY PHOTOGRAPH FORM



SEE INSTRUCTIONS IN HOW TO COMPLETE NATIONAL REGISTER FORMS TYPE ALL ENTRIES -- ENCLOSE WITH PHOTOGRAPH


1	NAME			
	HISTORIC	John Tyler Home (Sherwooc Forest	=)	
	AND/OR COMMON	Sherwood Forest		
2	LOCATION			
	CITY, TOWN	<u>X</u> VICINITY OF Charles City	COUNTY Charles City	STATE .Virginia
3	PHOTO REFI	ERENCE		
	PHOTO CREDIT	Ben Levy	DATE OF PHOTO July	1974
	NEGATIVE FILED AT	Historic Sites Survey, National Washington, D.C. 20240	Park Service, 1100 I	Street NW.,
4	IDENTIFICA	TION		
	DESCRIBE VIEW DIRECTI	ON ETC LE DISTRICT CIVE BUILDING NAME & STREET		PHOTO NO

Front yard, Sherwood Forest, facing southwest to front, west wing, John Tyler Home.



> UNITED STATES DEPARTMENT OF THE INTERIOR NATIONAL PARK SERVICE

NATIONAL REGISTER OF HISTORIC PLACES PROPERTY PHOTOGRAPH FORM



S	EE INSTRUCTIONS IN <i>HOW TO COMPL</i> TYPE ALL ENTRIES IEN	ETE NATIONAL REGISTER F CLOSE WITH PHOTOGRAPH	
1 NAME HISTORIC	John Tyler Home (Sherwood F	orest)	
AND/OR COMMON	Sherwood Forest		
2 LOCATIO	N Charles City $\frac{X}{VICINITYOF}$	COUNTY Charles City	STATE Virginia
3 PHOTO R PHOTO CREDIT	EFERENCE Ben Levy	ДАТЕ О Г РНОТО ЈU	Ly 1974
NEGATIVE FILED AT	Historic Sites Survey, Nati Washington, D.C. 20240	onal Park Service, 1100	L Street NW.,
4 IDENTIFI	CATION		

DESCRIBE VIEW, DIRECTION, ETC. IF DISTRICT, GIVE BUILDING NAME & STREET


PHOTO NO.

Front lawn, Sherwood Forest, facing southwest to east wing, John Tyler Home.



> UNITED STATES DEPARTMENT OF THE INTERIOR NATIONAL PARK SERVICE

NATIONAL REGISTER OF HISTORIC PLACES PROPERTY PHOTOGRAPH FORM



SEE INSTRUCTIONS IN HOW TO COMPLETE NATIONAL REGISTER FORMS TYPE ALL ENTRIES -- ENCLOSE WITH PHOTOGRAPH


1	NAME				
	HISTORIC	John Tyler Home (Sherwood Forest	:)		
-	AND/OR COMMON	Sherwood Forest			
2	LOCATION				
	CITY, TOWN	<u>X</u> VICINITY OF Charles City	COUNTY Charles City	STATE Virginia	
3	PHOTO REF	ERENCE			
	PHOTO CREDIT	Ben Levy	ДАТЕ ОГ РНОТО Ји	ly 1974	
	NEGATIVE FILED AT	Historic Sites Survey, National Washington, D.C. 20240	Park Service, 1100	L Street NW.,	

From back yard, facing northeast to rear door, John Tyler Home.



> UNITED STATES DEPARTMENT OF THE INTERIOR NATIONAL PARK SERVICE

NATIONAL REGISTER OF HISTORIC PLACES PROPERTY PHOTOGRAPH FORM



SEE INSTRUCTIONS IN HOW TO COMPLETE NATIONAL REGISTER FORMS TYPE ALL ENTRIES -- IENCLOSE WITH PHOTOGRAPH


1	NAME HISTORIC	John Tyler Home (Sherwood Forest	=)	
	AND/OR COMMON	Sherwood Forest		
2	LOCATION			
	CITY, TOWN	X_VICINITY OF Charles City	COUNTY Charles City	STATE Virginia
3	PHOTO REFI	ERENCE		
A	PHOTO CREDIT	Ben Levy	DATE OF PHOTO July	1974
	NEGATIVE FILED AT	Historic Sites Survey, National Washington, D.C. 20240	Park Service, 1100 L	Street NW.,
4	IDENTIFICA	TION		
	DESCRIBE VIEW, DIRECTIO	ON, ETC. IF DISTRICT, GIVE BUILDING NAME & STREET		PHOTO NO.
		Central hall, Sherwood Forest.	Door with ornamental	

Central hall, Sherwood Forest. Door with ornamental entablature and pilasters.



> UNITED STATES DEPARTMENT OF THE INTERIOR NATIONAL PARK SERVICE

NATIONAL REGISTER OF HISTORIC PLACES PROPERTY PHOTOGRAPH FORM



SEE INSTRUCTIONS IN HOW TO COMPLETE NATIONAL REGISTER FORMS TYPE ALL ENTRIES -- ENCLOSE WITH PHOTOGRAPH

1	NAME HISTORIC	John Tyler Home (Sherwood Forest	-)	
	AND/OR COMMON	Sherwood Forest		
2	LOCATION CITY, TOWN	$\frac{X}{VICINITY OF}$ Charles City	COUNTY Charles City	STATE Virginia
<3	PHOTO CREDIT NEGATIVE FILED AT	ERENCE Ben Levy Historic Sites Survey, National Washington, D.C. 20240		y 1974 L Street NW.,
1	IDENITIEICA			

IDENTIFICATION

DESCRIBE VIEW, DIRECTION, ETC. IF DISTRICT, GIVE BUILDING NAME & STREET


PHOTO NO.

Front lawn, John Tyler Home, facing east to old smokehouse.



> UNITED STATES DEPARTMENT OF THE INTERIOR NATIONAL PARK SERVICE

NATIONAL REGISTER OF HISTORIC PLACES PROPERTY PHOTOGRAPH FORM



-				
	SEE I	NSTRUCTIONS IN <i>HOW TO COMPLETE I</i> TYPE ALL ENTRIES/ENCLOS		
1	NAME HISTORIC	John Tyler Home (Sherwood Forest	·	
	AND/OR COMMON	Sherwood Forest		
2	LOCATION			
	CITY, TOWN	Charles City	COUNTY Charles City	STATE Virginia
}	PHOTO REF	ERENCE		
	PHOTO CREDIT	Ben Levy	DATE OF PHOTO	July 1974

NEGATIVE FILED AT Historic Sites Survey, National Park Service, 1100 L Street NW., Washington, D.C. 20240

DENTIFICATION

DESCRIBE VIEW, DIRECTION, ETC. IF DISTRICT, GIVE BUILDING NAME & STREET


PHOTO NO.

West of John Tyler Home, facing northwest to old dairy shed.



> UNITED STATES DEPARTMENT OF THE INTERIOR NATIONAL PARK SERVICE

NATIONAL REGISTER OF HISTORIC PLACES PROPERTY PHOTOGRAPH FORM



SEE INSTRUCTIONS IN HOW TO COMPLETE NATIONAL REGISTER FORMS TYPE ALL ENTRIES -- ENCLOSE WITH PHOTOGRAPH

1	NAME	John Tyler Home (Sherwood Fores	t)	
	AND/OR COMMON	Sherwood Forest		
2	LOCATION			
	CITY, TOWN	Charles City	COUNTY Charles City	STATE Virginia
3	PHOTO REF	ERENCE		
to a second	PHOTO CREDIT	Ben Levy	DATE OF PHOTO Ju]	ly 1974
	NEGATIVE FILED AT	Historic Sites Survey, National Washington, D.C. 20240	Park Service, 1100	L Street NW.,
4	IDENTIFICA	TION	•	

DESCRIBE VIEW, DIRECTION, ETC. IF DISTRICT, GIVE BUILDING NAME & STREET

PHOTO NO.

East of John Tyler Home, facing southeast to old wine house.