National Register of Historic Places Continuation Sheet

SUPPLEMEN'	ΓARY LISTING RECORD
NRIS Reference Number: 05001041	Date Listed: September 15, 2005
Property Name: Meacham Elementary Sch	nool
County: Hillsborough	State: Florida
Florida's Historic Black Public Schools Multiple Name	·
	following exceptions, exclusions, or amendments,
nomination documentation subject to the finotwithstanding the National Park Service documentation.	Collowing exceptions, exclusions, or amendments, certification included in the nomination September 15, 2005
nomination documentation subject to the finotwithstanding the National Park Service documentation. Signature of the Keeper Amended Items in Nomination: Section 10. Geographic al Data The following is hereby added to the verba	certification included in the nomination September 15, 2005
nomination documentation subject to the finotwithstanding the National Park Service documentation. Signature of the Keeper Amended Items in Nomination: Section 10. Geographic al Data The following is hereby added to the verbathe nominated property as listed in the reconffice.	September 15, 2005 Date of Action Date boundary description: This is the legal description of

Nominating Authority (without nomination attachment)

Alta es yung

United States Department of the Interior National Park Service

NATIONAL REGISTER OF HISTORIC PLACES REGISTRATION FORM

This form is for use in nominating or requesting determinations for individual properties and districts. See instructions in How to Complete the National Register of Historic Places Registration Form (National Register Bulletin 16A). Complete each item by marking "x" in the appropriate box or by entering the information requested. If any item does not apply to the property being documented, enter "N/A" for "not applicable." For functions, architectural classification, materials, and areas of significance, enter only categories and subcategories from the instructions. Place additional entries and narrative items on continuation sheets (NPS Form 10-900a). Use a typewriter, word processor, or computer, to complete all items.

historic name MEACHAM ELEMENTARY SCHOOL other names/site number Meacham Early Childhood School FMSF#HI5325 2. Location street & number 1225 India Street N/A not for publication	•
2. Location	
	-
street & number 1225 India Street N/A not for publication	
citv or town Tampa N/A vicinity	
state Florida code FL county Hillsborough code 057 zip code 33602	
3. State/Federal Agency Certification	
As the designated authority under the National Historic Preservation Act, as amended, I hereby certify that this \(\triangle \) nomination \(\triangle \) request for determination of eligibility meets the documentation standards for registering properties in the National Register of Historic Places and meets the procedural and professional requirements set forth in 36 CFR Part 60. In my opinion, the property \(\triangle \) meets \(\triangle \) does not meet the National Register criteria. I recommend that this property be considered significant \(\triangle \) nationally \(\triangle \) statewide \(\triangle \) locally. (\(\triangle \) See continuation sheet for additional comments.) \[\begin{array}{c} \triangle \triangle \) \\ \triangle \end{array} \triangle \) \(\triangle \) \\ \\ \triangle \) \\ \\ \\ \\ \end{array} \triangle \) \(\triangle \) \\ \\ \\ \\ \\ \\ \\ \\ \\ \\ \\ \\	
Signature of certifying official/Title Date	
State or Federal agency and bureau	
4. National Park Service Certification hereby certify that the property is: entered in the National Register See continuation sheet determined eligible for the National Register See continuation sheet. determined not eligible for the National Register See continuation sheet. removed from the National Register. other, (explain)	

Meacham Elementary School Name of Property		Hillsborough Co., FL				
name of Property			County and State			
5. Classification						
Ownership of Property (Check as many boxes as apply)	Category of Property (Check only one box)	Number of Reso (Do not include any pr	urces within Proper reviously listed resources	r ty in the count)		
☐ private ⊠ public-local	buildings district	Contributing	Noncontribut	ing		
☐ public-State ☐ public-Federal	☐ site ☐ structure ☐ object	1	1	buildings		
	□ opject	0	0	sites		
		0	0	structures		
		0	0	objects		
		1	1	total		
Name of related multiple pro (Enter "N/A" if property is not part of		Number of contributing resources previously listed in the National Register				
Florida's Historic B	lack Public Schools					
6. Function or Use						
Historic Functions (Enter categories from instructions)		Current Functions (Enter categories from ins	structions)			
EDUCATION: school		EDUCATION: school				
7. Description				-		
Architectural Classification (Enter categories from instructions)		Materials (Enter categories fro	om instructions)			
OTHER: Masonry Vernacular		foundation <u>BRIC</u> walls <u>BRICK</u>	CK			
			DAVET			
			RAVEL			

Narrative Description (Describe the historic and current condition of the property on one or more continuation sheets.)

Meacham Elementary School	Hillsborough Co., FL
Name of Property	County and State
8. Statement of Significance	
Applicable National Register Criteria (Mark "x" in one or more boxes for the criteria qualifying the property for National Register listing.)	Areas of Significance (Enter categories from instructions)
A Property is associated with events that have made a significant contribution to the broad patterns of our history.	EDUCATION ETHNIC HERITAGE: BLACK
☐ B Property is associated with the lives of persons significant in our past.	
☐ C Property embodies the distinctive characteristics of a type, period, or method of construction or represents the work of a master, or possesses high artistic values, or represents a significant and distinguishable entity whose components lack individual distinction.	Period of Significance
□ D Property has yielded, or is likely to yield information important in prehistory or history.	
Criteria Considerations (Mark "x" in all the boxes that apply.)	Significant Dates 1926
Property is:	
☐ A owned by a religious institution or used for religious purposes.	Significant Person
☐ B removed from its original location.	
☐ C a birthplace or grave.	Cultural Affiliation N/A
□ D a cemetery.	
☐ E a reconstructed building, object, or structure.	
☐ F a commemorative property.	Architect/Builder Deminicus, I.A. architect addition
☑ G less than 50 years of age or achieved significance within the past 50 years	Ross, L.W. builder addition
Narrative Statement of Significance (Explain the significance of the property on one or more continuation sheets.)	
9. Major Bibliographical References	
Bibliography Cite the books, articles, and other sources used in preparing this form on one of Previous documentation on file (NPS): preliminary determination of individual listing (36 CFR 36) has been requested previously listed in the National Register previously determined eligible by the National Register designated a National Historic Landmark recorded by Historic American Buildings Survey	r more continuation sheets.) Primary location of additional data: State Historic Preservation Office Other State Agency Federal agency Local government University Other Name of Repository
# recorded by Historic American Engineering Record	#

Meacham Elementary School Name of Property	Hillsborough Co., FL County and State
10. Geographical Data	
Acreage of Property approx. 2.7 acres	
UTM References (Place additional references on a continuation sheet.)	
1 1 7 3 5 7 0 6 0 3 0 9 2 9 4 0 Zone Easting Northing 2	3 Zone Easting Northing 4 See continuation sheet
Verbal Boundary Description (Describe the boundaries of the property on a continuation sheet.)	
Boundary Justification (Explain why the boundaries were selected on a continuation sheet.)	
11. Form Prepared By	
name/title Butler, David/Dr. Carl Shiver & Robert O. Jones, Historic	Preservationists
organization Bureau of Historic Preservation	date <u>July 2005</u>
street & number 500 South Brounough Street	telephone <u>850-245-6333</u>
citv or town <u>Tallahassee</u> s	tate <u>FL</u> zip code <u>32399-0250</u>
Additional Documentation Submit the following items with the completed form:	
Continuation Sheets	
Maps	
A USGS map (7.5 or 15 minute series) indicating the p	roperty's location.
A Sketch map for historic districts and properties having	g large acreage or numerous resources.
Photographs	
Representative black and white photographs of the p	roperty.
Additional items (check with the SHPO or FPO for any additional items)	
Property Owner	
(Complete this item at the request of SHPO or FPO.) name Earl Lennard, Ph.D., Superintendent, School Board of Hillsh	porough County
street & number Post Office Box 3408	telephone 813-635-11-2
city or town Tampa s	tate <u>FL</u> zip code <u>333601</u>

Paperwork Reduction Act Statement: This information is being collected for applications to the National Register of Historic Places to nominate properties for listing or determine eligibility for listing, to list properties, and amend listings. Response to this request is required to obtain a benefit in accordance with the National Historic Preservation Act, as amended (16 U.S.C. 470 et seq.).

Estimated Burden Statement: Public reporting burden for this form is estimated to average 18.1 hours per response including time for reviewing instructions, gathering and maintaining data, and completing and reviewing the form. Direct comments regarding this burden estimate or any aspect of this form to the Chief, Administrative Services Division, National Park Service, P.O. Box 37127, Washington, DC 20013-7127; and the Office of Management and Budget, Paperwork Reductions Projects (1024-0018), Washington, DC 20503.

NATIONAL REGISTER OF HISTORIC PLACES CONTINUATION SHEET

Section number	7	Page	1	MEACHAM ELEMENTARY SCHOOL, TAMPA
		_		HILLSBOROUGH COUNTY, FLORIDA

SUMMARY PARAGRAPH

The Meacham Elementary School is located at 1225 India Street in Tampa, Hillsborough County, Florida. The 1926 school is two stories, of Masonry Vernacular construction, and has a rectangular ground plan. The roof is flat with a built-up surface, and the continuous foundation is of concrete. The school has a one-story western extension. The two-story section has a portico marking the main entrance. The exterior walls are red brick. The windows in the center section of the school are 4/4 double hung wooden sashes and the windows found in the eastern one-third and the western one-quarter of the building are 3/3 double hung wooden sashes. The second story of the front (north) and rear (south) facades have windows aligned with those on the first story. The building was nearly doubled in size when it was enlarged in 1954. The school is nominated under the Florida's Historic Black Public Schools Multiple Property Submission under the F.1 Property Type: "Black Public Schools."

SETTING

The City of Tampa is in western Hillsborough County, and lies at the mouth of the Hillsborough River which empties into Tampa Bay, an inlet into the Gulf of Mexico. The current population of Tampa is around 300,000 and the current population of Hillsborough County is approximately 1,022,000. Tampa is the largest city in Hillsborough County, and is the third most populous city in Florida. The main circulation corridors of Hillsborough County include Interstate 75 (north/south), Interstate 275 (northwest/southwest), and Interstate 4 (east/west). The interchange between Interstate 75 and 4 is approximately ½ mile north of the Meacham School.

Meacham Elementary is situated 1.5 miles northeast of downtown, and is two blocks west of Nebraska Avenue, which is a primary north/south road connecting downtown Tampa with its northern suburbs. The school property is bounded by India Street on the north, Joed Court on the south, Governor Street on the west, and Bush Street on the east. Originally located outside the city limits in a segregated neighborhood, today the school is within the city limits. The school is in the heart of a residential neighborhood comprised of connected public housing units. Three blocks west is Perry Harvey Park, and two blocks east is Nebraska Avenue. The surrounding terrain is flat with a predominance of planted grasses intermixed with occasional scrub oak.

PHYSICAL DESCRIPTION

The school is formed from three building blocks. Half of the <u>western block</u> is two-story, and half of it is one-story, and is divided between entry/administrative spaces, and the one-story kitchen and cafeteria/auditorium. The western-most, one-story portion of the building extends northward to the sidewalk.

¹ United States Census and the University of Florida Bureau of Economic and Business Research. <u>www.hillsboroughcounty.org</u>.

NPS Form 10-900-a (8-86)

United States Department of the Interior National Park Service

NATIONAL REGISTER OF HISTORIC PLACES CONTINUATION SHEET

Section number	7	Page	2	MEACHAM ELEMENTARY SCHOOL, TAMPA
				HILLSBOROUGH COUNTY, FLORIDA

The <u>central two-story block</u> extends eastward from the administrative block, and contains 4/4 double hung sashes in the windows. The <u>eastern two-story block</u> extends the central block but it is off-set forward of the central block on both the north and south elevations. The eastern block has 2/2 double-hung sashes with ventilators filling the windows.

The main, north facade of the school faces India Street (Photo #2). A sidewalk, grass, and two live oak trees are between the building and the street. The portico, which is the elevation's most prominent feature, has an entrance with double metal frame, glass doors surrounded with metal framed sidelights and transoms (Photo #2). Two two-story building blocks extend to the east, and the eastern block is offset forward of the middle block. Windows consist of paired wooden sashes. Three such windows define each classroom both on the first and second story (Photo #3). Nine windows are located on each floor, in each building block. The flat roof has broad eaves, and an unadorned box cornice runs from the eaves to the tops of the windows.

The <u>east elevation</u> fronts directly onto the sidewalk on Bush Street, and contains an entrance composed of double doors at the first story that access the main hall (Photo #4). A large window on the second story above the entrance is the only window in the wall. A single metal frame door is located at the northern extreme of the east side of the building.

The <u>south elevation</u> fronts May Street and the school parking lot (Photo #5). The two building blocks to the east closely resemble the north elevation with banks of windows defining the classroom interiors. A concrete ledge above the first story windows is present on the eastern block. The off-set junction between the two blocks contains metal doors and a large second story window. The western block is offset and projects from the central building block (Photo #6). A two-story portion contains a recessed door and a window composed of paired small sashes on the first story, and two such windows on the second story. The one-story portion of the western block contains three small windows.

The <u>west elevation</u> faces Governor Street and an open recreation area (Photo #7). The elevation has the second story visible above the one-story western extension with the second story displaying six windows across it, four with paired sashes, and two single sashes. The one-story portion has two sets of double, metal frame doors and five 4/4 double hung wooden sash windows.

Interior

The interior of the school has linoleum tile flooring, and east/west running central hallways with classrooms on either side. The walls are concrete stucco, as are the ceilings. Through the main entrance is a north/south corridor with offices and restrooms adjoining, and a stairway (Photo #8) to offices on the second floor. To the west of the entrance is a cafeteria that doubles as an assembly area, and has a stage at the south end. A kitchen area is to the north of the cafeteria (Photo #9). Within the classroom blocks, stairways (Photo #10) and restrooms (Photo #11) are located at the junction between the two eastern blocks, and at the east end

NATIONAL REGISTER OF HISTORIC PLACES CONTINUATION SHEET

Section number	7	Page	3	MEACHAM ELEMENTARY SCHOOL, TAMPA
				HILLSBOROUGH COUNTY, FLORIDA

of the building. Classrooms are lit with florescent lights and windows (Photo #12). Air conditioning has been inserted into the center windows. Marker boards have replaced black boards, and desks, shelves, and furniture are present.

Alterations

Meacham Elementary was enlarged in 1954. A plaque at the entryway of the school indicates that the addition's architect was I.A. Deminicis, and the general contractor was L.W. Ross. The expansion coincided with a significant increase in the lot-size for the school, enlarging school property two blocks east in the direction of Nebraska Avenue. The two-story eastern block was added, and the north elevation of the western (administrative) block was extended.

Non-contributing Building

A non-historic building with a square footprint and a hip roof was placed in the southwest corner of the property. It is used as a neighborhood emergency shelter.

NATIONAL REGISTER OF HISTORIC PLACES CONTINUATION SHEET

Section number	8	Page	11	MEACHAM ELEMENTARY SCHOOL, TAMPA
				HILLSBOROUGH COUNTY, FLORIDA

SUMMARY

Meacham Elementary is nominated to the National Register for its local significance under Criterion A in the areas of Education and Black Ethnic Heritage. The school is associated with the struggle for a quality and equal education of African-American children in Tampa during the period of legislated racial segregation. The building is the only remaining school in Tampa constructed by the Hillsborough County School Board for the education of segregated black children. The school was named in honor of Christina Meacham a prominent African American educator in Tampa. The school is nominated under the Florida's Historic Black Public Schools Multiple Property Submission (MPS) under the "Progressive Era through the Florida Land Boom, 1897-1928" and "Great Depression to the Era of Integration, 1929-1971" historic contexts. The school was not integrated until 1971, and therefore meets the requirements for Criterion Consideration G, as provided for in the MPS cover.

HISTORICAL CONTEXT

Europeans did not settle in the Tampa Bay area until the United States Army established Fort Brooke at the mouth of the Hillsborough River in 1824. A trading post and small settlement that sprang up near the fort remained a wilderness village for more than half a century. The population of Tampa in 1880 stood at only 720 residents. In 1883, the Fort Brooke military reservation was opened to civilian settlement, causing a flurry of real estate speculation. The same year saw the completion of the South Florida Railroad linking Tampa with Jacksonville, which coincided with the discovery of phosphate in the vicinity. The mining of this ingredient in commercial fertilizer brought a wave of new settlement to Central Florida and transformed Tampa into a major port from which the mineral was shipped all over the world. Spectacular growth of Tampa after 1885 was prompted by the founding of Ybor City in that year by Vincente Martinez Ybor. Ybor was a Spanish citizen who had begun manufacturing cigars in Cuba in 1856, but with the outbreak of the "Ten Year's War" rebellion against Spanish rule, he fled Cuba. Labor was readily available in Tampa among the thousands of Cuban refugees who had fled the conflict in their homeland.

In 1900, black residents comprised almost 28 percent of the city's population. Tampa had became an ethnically diverse city with sizable numbers of Italian, Spanish, and Cuban newcomers.² The black community located nearest to downtown Tampa at the beginning of the 20th century was known as "the Scrub," which got its name from the scrub palmettos that covered the area. The black community found itself between white Tampa on one side and the Latin village of Ybor City on the other. In time, Tampa and Ybor City began to grow in all directions, leaving "the Scrub" isolated and having to fend for itself.³

² David R. Colburn and Jane L. Landers, eds. <u>The African American Heritage of Florida</u> (Gainesville, FL: University Press of Florida, 1995), p. 209.

³ Rowena F. Brady, <u>Things Remembered</u>, an Album of African Americans in <u>Tampa</u> (Tampa, FL: University of Tampa Press, 1997), p. 73.

NATIONAL REGISTER OF HISTORIC PLACES CONTINUATION SHEET

Section number	8	Page	2	MEACHAM ELEMENTARY SCHOOL, TAMPA
				HILLSBOROUGH COUNTY, FLORIDA

Because of its proximity to Ybor City and Tampa's Central Business District, the southeast corner of the Tampa Heights neighborhood became the African American Business District (directly west of Meacham School). These African American businesses had great prosperity as a result of the Florida Boom of the 1920s, and entrepreneurs were able to successfully establish themselves within the business community. The majority of these enterprises were grouped at the intersection of Central Avenue and Scott Street. Businesses such as the Central Theatre, the Palace Drug Store and Tampa Bulletin Publishing Company lined the streets; however, none of the independent black-owned businesses remains today. Tampa Heights had been a fashionable white neighborhood from the 1890s until the 1910s when wealthier residents began settling in Hyde Park on the Hillsborough River. The Tampa Heights vacancies were filled with whites and African Americans, creating a remarkably close-knit racially integrated community. In the early 20th century, Tampa African Americans emerged as professionals, public servants, and businessmen, despite the oppressive social and political atmosphere of the Jim Crow South.

The neighborhood immediately surrounding the Meacham School had developed as a working African American community since post Civil War times. The houses were primarily of modest wooden frame as evidenced by the 1929 and 1951 Sanborn Maps (see attachments). In the 1950s, adjacent street configurations were altered around the school and houses were removed. By the 1970s, large, public, multiple housing units had been constructed on the surrounding blocks, eliminating most of the individual dwellings and historic infrastructure.

Education for black children in Tampa was largely a community initiated self help activity. Little public funding was made available by local or state government, and elementary school classes were often held in private homes, with churches with books and other educational supplies being made available by black businessmen, church congregations, and African American social service organizations. One of the earliest schools for black children in Tampa was the Harlem Academy, which was founded in 1889.⁴ Around 1910, it became Harlem Elementary School and was housed in a wood frame building located at the corner of Harrison and Morgan Streets next to St. Paul's A.M.E. Church. The building had no electric lighting and only a single wood stove for heating in the winter.⁵ The only other formal institutions for the education of black children in Tampa by 1915 were St. Peter Claver's Catholic School on Scott Street, located next to the Allen Temple Institutional A.M.E Church, and St. Benedict's Convent School, located at the corner of 20th Street and East Michigan Avenue. Like the Harlem Elementary School, these other institutions lacked electric lighting and were heated with wood stoves.⁶ By the early 1920s, Harlem Academy was now a three-story brick building with electric lights and central heating, but both of the Catholic schools had shut down. Nine other church schools in Tampa were providing some schooling for more than 600 children. Such schools were held in Black

⁴ Brady, p. 89.

⁵ Brady, p. 70; Sanborn Fire Insurance Maps of Tampa, (New York: Sanborn Map Company, 1915), p. 19.

⁶ Sanborn Fire Insurance Maps of Tampa, 1915, pp. 24, 50.

NATIONAL REGISTER OF HISTORIC PLACES CONTINUATION SHEET

Section number	8	Page	3	MEACHAM ELEMENTARY SCHOOL, TAMPA
				HILLSBOROUGH COUNTY, FLORIDA

community churches. Blackboards and other essentials were usually lacking. The streets and vacant spaces around the church often served as the playground.⁷

The Meacham Elementary School was named for <u>Christina Meacham</u> (1865-1927), the first woman African American principal in the City of Tampa. She taught at the Harlem Academy for forty years. She was a prominent public figure who strove to improve the educational facilities and curriculum provided for black children. She was a consistent advocate for African American and women's rights.

HISTORICAL SIGNIFICANCE

By the mid-1920s, the Hillsborough County Board of Public Instruction (forerunner to the Hillsborough County School Board) had begun to consolidate primary and secondary education in the county for both white and black children, and began building new, larger schools to carry out the program. The construction in 1926 of the Meacham Elementary School on India Street was the first modern facility in Tampa constructed for the purpose educating the city's black children. A state education report of 1927 indicated that the Meacham School was one of only twenty-eight African American schools in the state, out of a six-hundred and sixty-four total. Although the architectural style of the school is termed masonry vernacular, the school with its flat roofs, boxed eaves, and bands of windows evokes a more Moderne, contemporary character. The construction of Meacham Elementary School was followed in 1931 with the Booker T. Washington High School on 3rd Avenue, and the George S. Middleton High School on 24th Street in 1935. Meacham School is now the only African American school in Tampa remaining from the segregation era. There have been drastic alterations to the surrounding community in recent decades, and it is one of the few historic buildings remaining in the neighborhood.

The Meacham School represents progress in the struggle by African Americans in Tampa to achieve educational equality during the era of enforced segregation from 1926 to the mid-1960s, when school integration in Florida began to achieve success. The school's needs expanded in the 1950s, and the design and construction of an addition was carried out by architect I.A. Deminicis, and general contractor L.W. Ross. This addition made Meacham one of the largest black elementary schools in the district. In 1971, Meacham became an integrated 6th grade center as part of the desegregation plan. During the late 1970s the school was transformed to an early childhood center serving pre-kindergarten and kindergarten students. Meacham has

⁷ Brady, p. 89.

⁸ Maxine D. Jones and Kevin M. McCarthy, African Americans in Florida. Sarasota Pineapple Press, 1993, pp. 37-38.

NATIONAL REGISTER OF HISTORIC PLACES CONTINUATION SHEET

Section number _	8	_ Page _	4	MEACHAM ELEMENTARY SCHOOL, TAMPA HILLSBOROUGH COUNTY, FLORIDA
won three EDDIE A			e largest o	centers accredited by the National Association for the

⁹ Bair, Richard, <u>The History of the School District of Hillsborough County</u>, Hillsborough County Public Schools, Tampa, Florida, 2000. p. 89.

NATIONAL REGISTER OF HISTORIC PLACES CONTINUATION SHEET

Section number	9	Page	1	MEACHAM ELEMENTARY SCHOOL, TAMPA
				HILLSBOROUGH COUNTY, FLORIDA

BIBLIOGRAPHY

- Bair, Richard. The History of the School District of Hillsborough County, Tampa, Florida: Hillsborough County Public Schools, 2000.
- Blummenson, John J. <u>Identifying American Architecture</u>, Walnut Creek, California: Alta Mira Press, 1995.
- Brady, Rowena Ferrell. <u>Things Remembered, an Album of African Americans in Tampa</u>, Tampa, Florida: University of Tampa Press, 1997.
- Canter, Brown Jr., "Where Are Now the Hopes I Cherished? The Life and Times of Robert Meacham," <u>The Florida Historical Quarterly</u>, Vol. 69, pp. 1-36.
- Colburn, David R. and Landers, Jane L., eds. <u>The African American Heritage of Florida</u>, Gainesville, Florida: University Press of Florida, 1995.
- Dunn, Hampton. Yesterday's Tampa. Miami: E.A. Seemann Publishing Inc., 1972.
- Grismer, Karl Hiram. <u>A History of the City of Tampa and the Tampa Bay Region of Florida</u>. St. Petersburg, Florida: St. Petersburg Print Company, 1950.
- Hawes, Leland, "Treasures Tell Community's Story," <u>Tampa Tribune</u>. 6-Bay Life, 24 February 1991.
- "Miss Tina' Spurred Students For 40 Years," Tampa Tribune. 1-Bay Life, 25 February 1990.
- Jones, Maxine D. and Kevin M. McCarthy. <u>African Americans in Florida</u>. Sarasota, Florida: Pineapple Press, 1993.
- Kerstein, Robert. <u>Politics and Growth in Twentieth-Century Tampa</u>. Gainesville, Florida: University Press of Florida, Gainesville, 2001.
- Long, Durwood, "The Historical Beginnings of Ybor City and Modern Tampa," <u>Florida Historical Quarterly</u>, XLV, p. 9.
- Sanborn Fire Insurance Maps of Tampa, Florida. New York: Sanborn Map Company, 1903-1951.
- Saunders, Robert W. <u>Bridging The Gap: Continuing the Florida NAACP Legacy of Harvey T. Moore</u>. Tampa, Florida: University of Tampa Press, 2000.

NATIONAL REGISTER OF HISTORIC PLACES CONTINUATION SHEET

Section number	10	Page	1	MEACHAM ELEMENTARY SCHOOL, TAMPA
				HILLSBOROUGH COUNTY, FLORIDA

Verbal Boundary Description

ID # A-13-29-18-4YX-000003-00012.1. Carruth and Spencer Lots 12 Thru 16 Incl Block 3 and Lot 14 of H L Mitchell's Sub PB 0001 PG 0042

Boundary Justification

The above described boundaries encompass all of the historic resources associated with Meacham Elementary School for the period 1926-1971.

NATIONAL REGISTER OF HISTORIC PLACES CONTINUATION SHEET

Section number	Page 1	MEACHAM ELEMENTARY SCHOOL, TAMPA
		HILLSBOROUGH COUNTY, FLORIDA

LIST OF PHOTOGRAPHS

- 1. Meacham Elementary School, 1225 India Street, Tampa
- 2. Hillsborough County, Florida
- 3. Carl Shiver
- 4. October 2004
- 5. Carl Shiver
- 6. North elevation, looking southwest
- 7. Photo #1 of 12

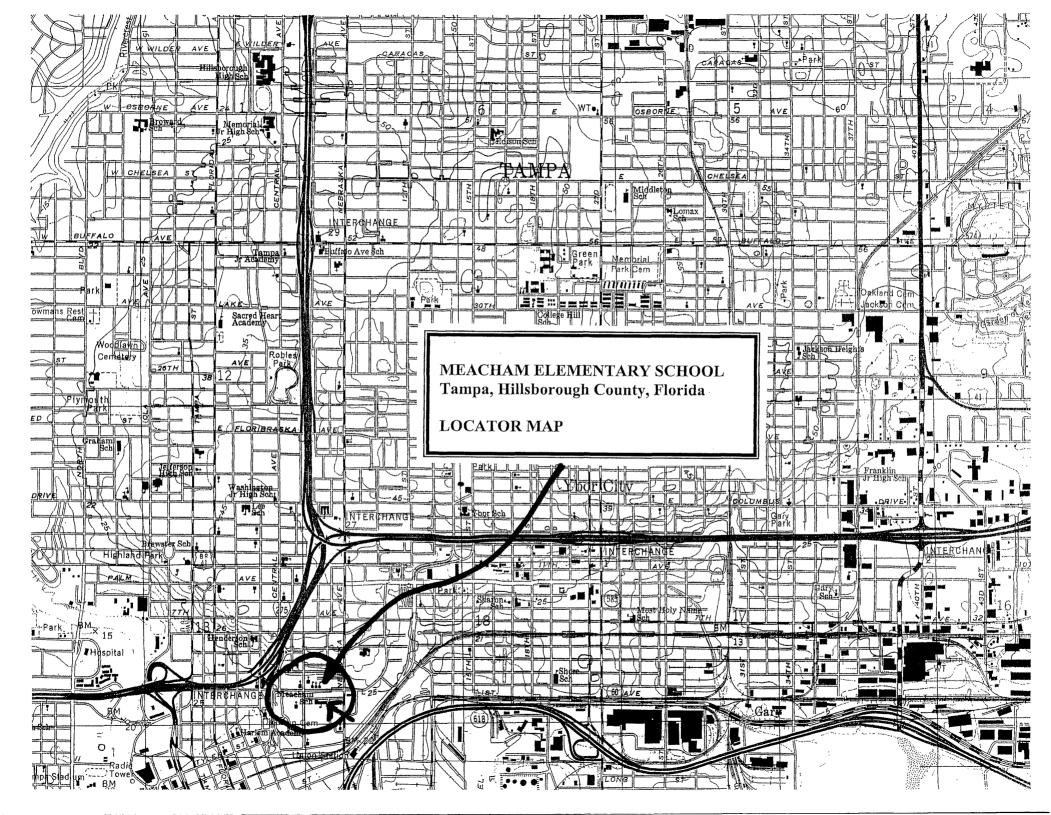
Numbers 1-5 are the same for the remaining photographs.

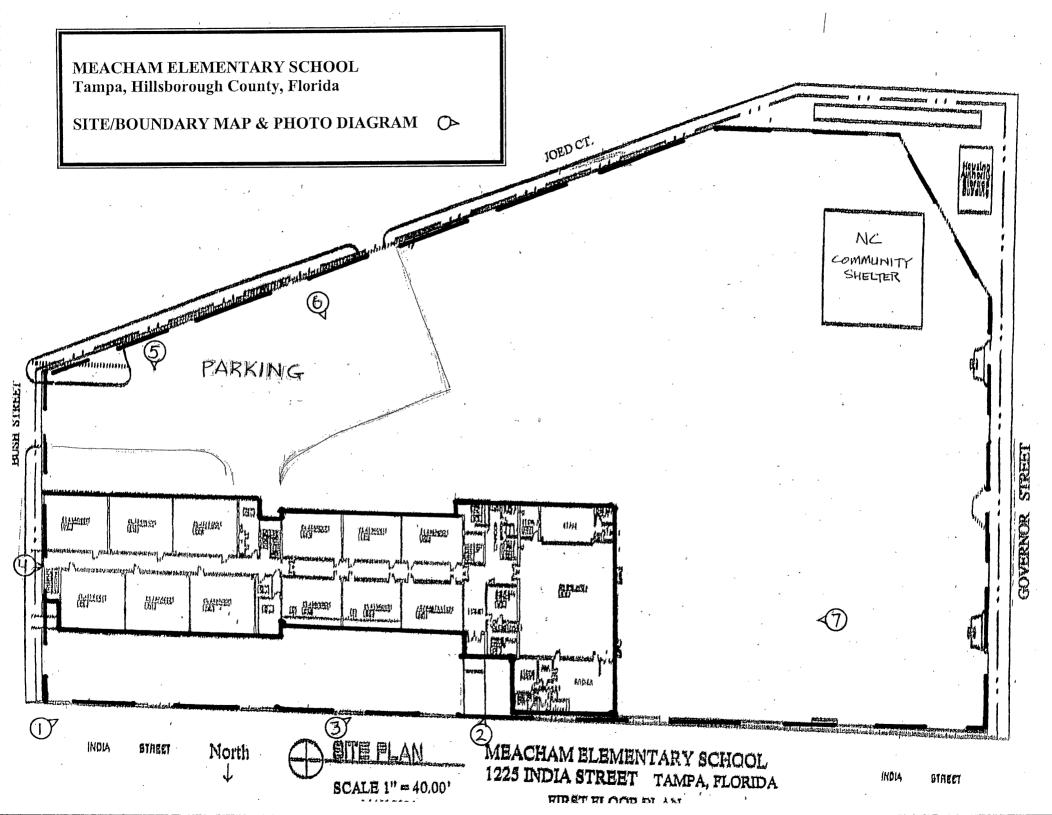
- 6. North elevation, main entrance, looking south
- 7. Photo #2 of 12
- 6. North elevation, looking southwest
- 7. Photo #3 of 12
- 6. East elevation, looking west
- 7. Photo #4 of 12
- 6. South elevation, looking north
- 7. Photo #5 of 12
- 6. South elevation, looking northwest
- 7. Photo #6 of 12
- 6. West elevation, looking east
- 7. Photo #7 of 12
- 6. Interior, first floor entry, looking south
- 7. Photo #8 of 12
- 6. Kitchen, looking northwest
- 7. Photo #9 of 12

NATIONAL REGISTER OF HISTORIC PLACES CONTINUATION SHEET

Section number	Page	2	MEACHAM ELEMENTARY SCHOOL, TAMPA
			HILLSBOROUGH COUNTY, FLORIDA

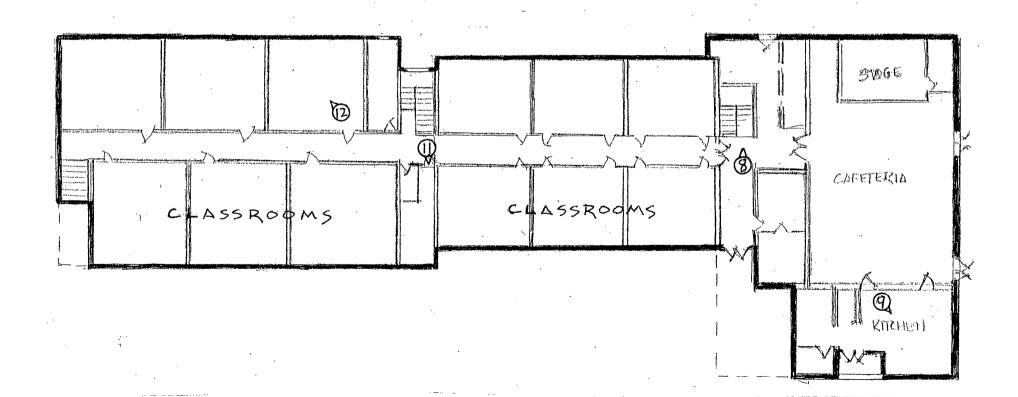
- 6. Second floor stair landing, looking east
- 7. Photo #10 of 12
- 6. First floor bathroom, looking north
- 7. Photo #11 of 12
- 6. First floor classroom, looking southeast
- 7. Photo #12 of 12





MEACHAM ELEMENTARY SCHOOL Tampa, Hillsborough County, Florida

FIRST FLOOR PLAN & PHOTO DIAGRAM



MEACHAM ELEMENTARY SCHOOL Tampa, Hillsborough County, Florida

SECOND FLOOR PLAN & PHOTO DIAGRAM 🔝



