

United States Department of the Interior

NATIONAL PARK SERVICE 1849 C Street, N.W. Washington, D.C. 20240

The attached property, the Lewes Historic District, reference number 77000393 was listed in the National Register of Historic Places by the Keeper of the National Register on 9/19/1977, as evidenced by the FEDERAL REGISTER/WEEKLY LIST notice of Tuesday, February 7, 1978, Part II, Vol.43, No. 26, page 5185. The attached nomination form is a copy of the original documentation provided to the Keeper at the time of listing.

Keeper of the National Register of Historic Places

<u>9/2/2003</u> Date

		PAREMENT OF THE IN	TERIOR		
	NATIO			USE ONLY	
NA	TIONAL REGIS	TER OF HISTOR	1.2730.5	INTERED	
	SEEINS	TRUCTIONS IN HOW I	O COMPLETE NATIONA	L REGISTER FORM	\$
	INAME		· · ·	•	
	HISTORIC	DEALE, WHOREKILL,	LEWISTOWN		
	AND/OR COMMON	LENES HISTORIC DI	ISTRICT	· · · · · · · · · · · · · · · · · · ·	
	2 LOCATION	•		:	
	STREET & NUMBER				
-		afeige.	. VICINITY OF	CONGRESSIONAL DIST	NCT
-	STATE		CODE	COUNTY SUBBEX	CODE
•	3 CLASSIFICA	TION	a de la companya de la compa		1.53
	CATEGORY	OWNERSHIP	TATUS	PRES	ENTINE
F •		PUBLIC	XOCCUPIED	AGRICULTURE	XMUSEUM
4		PRIVATE	UNOCCUPIED	XCOMMERCIAL	XPARK
:	STAUCTURE X	PUBLIC ACQUISITION	-WORK IN PROGRESS	EDUCATIONAL	X_PRIVATE RESIDER
•			ACCESSIBLE	ENTERTAINMENT GOVERNMENT	-SCIENTIFIC
	•	BEING CONSIDERED	X YES: UNRESTRICTED	X_INDUSTRIAL	TRANSPORTATIO
			NO .	MILITARY	-OTHER:
	4 OWNER OF P	ROPERTY	the stand of the state		
	NAME		• •		
-	STREET & NUMBER	oo numerous to ment	10n		
	建筑器械学生++			\$ 41 X 4 T	
-	CITY, TOWN			STATE	
•		<u></u>	VICINITY OF		·
	LOCATION	of legal descr	RIFTION	÷.	
	COURTHOUSE, REGISTRY OF DEEDS ETC.	Sussex County	Court House		
	STREET & NUMBER	The Circle			
-	CITY. TOWN			STATE	
. · · •		Georgetown	·		elaware
	6 REPRESENT	ATION IN EXIST	ING SURVEYS		•
	TITLE				
-	His Date	toric American Engi	neering Record	· · · · · · · · · · · · · · · · · · ·	
_	197	5	X_FEDERAL		•
-	DEFOSITORY FOR SURVEY RECORDS	Library of Congre		· · · · · · · · · · · · · · · · · · ·	
	CITY. TOWN	Washington, D. C.		STATE	<u> </u>

A.

13

¥.

Ŋ.

7 DI	ESCRI	PTION	
------	-------	-------	--

	CONDITION
_EXCELLENT	DETERIORATED
X.6000	AUINS
FAIR	_UNEXPOSED

CHECK ON LINALTERED X_ALTERED

CHECK ONE X OBIGINAL SITE __MOVED DATE

DESCRIBE THE PRESENT AND ORIGINAL (IF KNOWN) PHYSICAL APPEARANCE

The historic district contains most of the seventeenth-century town of Lawes, together with part of Pilot Town, a contiguous settlement to the north.

As laid out about 300 years ago, the town extended from Lewes Creak to Pagan Creak, between the present Savannah Road and Shipcarpenter Street. Lewes Creek has been dredged to make the Lewes and Rehoboth Canal and parts of the waterfront have been covered by parking lots, tennis courts, and other modern intrusions. Quite early in Lewes! history, a village of seafarers known as Pilot Town developed to the north of town along the creek.

Before 1723, the settlement extended westward only to Second Street. Third Street was opened around that time. Later in the eighteenth century, the "savannah" behind Third Street was drained and opened for development. Fourth Street was laid out in the 1819 town plan, but it was not yet opened. By 1868, when Beers! Atlas was published, the present street plan had been developed. For another fifty years the vacant lots filled and new buildings replaced older ones. Lots were subdivided and new structures were built where none had been.

House-moving is a long-standing practice in Lewes. The large, two-story Governor Burton House (145), now the visual terminus of Second Street, was moved from Angola Neck in 1825. A later generation moved a wing to another lot, and a still later generation moved the wing to Georgetown. The old doctor's office (21) has been moved twice. The process continues at the Historical Society enclave and elsewhere in town. The result of all this house-moving has been retention of an architectural heritage that would otherwise have been lost. Rather than raze an existing structure, to make way for a new one, a Lewes builder typically moves it to a vacant lot on the back side of town. Thus, some of the older houses now stand in newer neighborhoods.

The nineteenth century was Lewes' most vigorous period of expansion, which created the townscape that exists today. Except for the south end of Front and Second streets, excluded from the nomination, Victorian Lewes has survived intact with few intrusions.

In the inventory that follows, keyed to the sketch map, each structure, site, or group of structures is briefly described.

THE STREETSCAPES_

1. e. .

The district contains two blocks of Pilot Town, a linear settlement north of the original town limits at Shipcarpenter Street. The pilots' houses were built on the high ground above the street. Each lot originally included a tract of the creek bank, where the pilot boats were docked.

In town, the north end of Front Street is occupied largely by the backs of the Second Street properties and by modern tennis courts and parking lots on the creek side.

On the south end, below Market, the creek side of Front Street retains one row of the old creek-bank maritime structures. Below the 1812 Park, modern parking lots and a filling station have destroyed the original character of the street.

FORM AS SUBMITTED TO OAHP

Form No. 10-3004 (Rev. 10-74)

> UNITED STATES DEPAR VIENT OF THE INTERIOR NATIONAL PARK SERVICE

PD, (448	USEONLY
RECEIVED	n de la companya de l En este este este este este este este est
DATE ENT	TERED

NATIONAL REGISTER OF HISTORIC PLACES INVENTORY -- NOMINATION FORM

. . .

CONTINUATION SHEET	n <u>1</u> An an train <u> An a</u> n	ITEN NUMBER 7	PAGE 2		
On each and, Second Stresiding (145, 84). The residential district. I cant collection of Victo of modern stores caused district.	north end of t From St. Peter orian and earl	he street, above 's Church southwa ier commercial bu	Mulberry, rama rd, the street ildings. Sign	lins a well-kept contains a sig lificant intrusi	: mifi- lons
In general, the survivir kept and have a high pro-			res on Second	Street are well	
Like Front Street, the a lots on Second Street. several of which have be	The west side	of Third Street)£
Shipcarpenter Street, es state of repair. The Le				trict in a good	l
West of Third, Shipcarpe	enter Street 1	B built up only o	n the south si	de. The houses	

here are small, typical of the working-class houses found throughout Sussex.

Mulberry Street, which extends from Second Street to Fourth Street, is a late-Victorian residential neighborhood in which some rehabilitation has been undertaken. The houses are mostly small, on narrow lots; toward the west end, some larger houses are found.

Market Street, formerly the main business street, begins at the former bridge site on the creek and extends west to Frog Hill, a high point near Fourth Street.

Along Market Street may be seen most of the architectural styles and types in the city. At its east end, the street is commercial, including three frame store buildings and the elaborate Smith Block, as well as modern intrusions.

West of Third Street, Market is mostly residential, with the exceptions of the Lehman Grocery, the telephone exchange, and the Chanticler Restaurant. On the west end, near Fourth Street, there is considerable rehabilitation activity. Toward Third Street, several of the properties are candidates for rehabilitation.

Chestnut Street is a back street, occupied in part by garages or outbuildings of houses on Market Street. There are, however, a few houses of Victorian and earlier periods.

Savannah Poed, the South Street of early Lewes, is now the main street to the Cape. One segment has preserved its residential character, in the vicinity of the Zwaanendael Museum. Large and ornate houses near Second Street, in a good state of preservation,

FORM AS SUBMITTED TO OAHP.

Form No. 10-300e (Rev. 10-74) UNITED STATES DEPART()NT OF THE INTERIOR FOR S USE ONLY NATIONAL PARK SERVICE RECEIVED NATIONAL REGISTER OF HISTORIC PLACES DATE ENTERED **INVENTORY -- NOMINATION FORM** 5 B ITEM NUMBER 7 PAGE 3 CONTINUATION SHEET are among the best remnants of Victorian Lewes. Also on Savannah Road is the Governor Burton Birthplace, An eighteenth-century building that is the aesthetic focus of Second Street. INVENTORY - LEWES HISTORIC DISTRICT: (Properties listed in the Survey of Delaware Historic Sites and Buildings are identified by inventory numbers after the remarks). Front Street (Pilot Town Road) S-251 Street No. Map Key No. Remarks 354 1 Frame, 2-story, 5-bay, Victorian house with full-width porch. Frame, 2-story, Victorian house with a cross gable, 352 2 repeated in the ornate porch below. 346 3 INTRUSION: 2-story, frame house, modern in style, but featuring such local details as shingle siding. 344 4 Frame, 3-bay, 2-story house, with gable toward street, featuring fish-scale shingle siding, popular in late-Victorian Lewes. 342 5 Frame, 2-story house with gable toward street, featuring stained-glass lights surrounding windowpanes, a rare feature in Lewes. No number 6 INTRUSION: Modern bungalow. QUITEN ANNE AVENUE INTERSECTS 336 7 INTRUSION: Modern bungalow. 334 я. Frame, 2-story, Victorian house with cross-gable and a well-preserved ornate porch. No number 9 Frame, 2-story, 5-bay house with a low roof, featuring the rudimentary pedimented lintels found on early Victorian houses. Frame, 2-story house with old shingle siding intact, 330 10 featuring the same pedimented lintels, built in 1873. FORM AS SUBMITTED TO OAHD 11

Form No 10.7000 INOV 10.741 UNITED STATES DEPAR TMENT OF THE INTERIOR NATIONAL PARK SERVICE

Ż

FOR NPS USE ONLY	
RECEIVED	
DATE ENTERED	;

NATIONAL REGISTER OF HISTORIC PLACES INVENTORY -- NOMINATION FORM

CONTINU	ATION SHEET	ITEM NUMBER 7 PAGE 4
Street No.	May Key No.	Remarks
326	11	Large frame 2-story house with gable fronting the street, well-preserved iron fence and lacy word verandah in a good state of preservation.
324	12	Modern bungalow - a remodelled old house.
322	13	Frame, 5-bay, 2-story Victorian house, heavily modernized.
320 .	14	Frame, 3-bay, 2-story Victorian house on rusticated cement-block foundation.
314	15	The Orton House, S-229, a surviving section that originally was a wing of a much older house. The plank house that once stood in the yard is now in the historic enclave behind. The house has aluminum siding. S-229
312	16	Frame, 2-story, mansard-roofed house, superficially modernized with porch enclosures and siding.
No number	17	Frame, 5-bay, 2-story house with deep eaves returning strongly at the gables in typical mid-nineteenth-century Sussex County style. A columned porch crosses the facade. One of the few surviving Lewes carriage houses stands on this property.
304	3.8	Large, frame, 2-scory house with L-plan, featuring fish- scale shingle siding on the gable above the clapboard siding.
SHIP CARPENT	ER STREET INTE	RSECTS
242	19	INTRUSION: Cinder block bungalow attached to 103 Shipcarpenter Street.
io number	20	Hocker paste brush factory, 5-311 (HAER), a small frame building with composition siding.
No number .	21	Old doctor's office, 1-story, Greek-revival building with Victorian detailing. This building has been moved in for preservation from a site on Second Street, to which it had been moved from Savannah Road; S-159.

FORM AS SUBMITTED TO O.A.H.P.

ł

ုးရှိ

Form Ho. 10-300e (Nev. 10-74)

UNITED STATES DEPAR ()ENT OF THE INTERIOR NATIONAL PARK SERVICE

FOR . E USE ONLY	<u> </u>	
RECEIVED		
DATE ENTERED		

NATIONAL REGISTER OF HISTORIC PLACES INVENTORY -- NOMINATION FORM

CONTINUATIO	ON SHEET	TEM NUMBER 7 PAGE 5
	:	
MARKET STREET	INTERSECTS	
	22	Fort site: According to some historians, an early fort stord on the creek bank here: Market Street bridge, which was built in the eighteenth century, is supposed to have been built across the fort site. 5-203
No number .	23	Ellis Marine Complex: Six connected buildings, one of which is a modern block structure, make up the commercial row. Although heavily remodelled, they are the last sur- vivors of a row of storehouses that once clustered around the bank of Lewes Creek near Market Street bridge. S-246
No number	24	<u>1812 Park</u> : This park on the site of a Lewes battery during the War of 1812 contains cannon of the period and of later eras. No trace of the military site survives above ground. $S-245$.
No - Imber	25	<u>Cannonball House</u> : 3-bay, 2-story, frame house, now a museum. The cannonball imbedded in the foundation is said to have been fired during the British bombardment in 1813; S-141.
No number	20	INTRUSION: Lewes Emporium, a modern commercial building. Second Street (east side)
No number	27	Frame, 2-story, nineteenth-century house said to stand on the site of a War of 1812 arsenal; 5-223.
No number	28	The town ditch, now a storm drain, originally helped drain the "savannah," between Third and Fourth streets, when it was dug during the eighteenth century.
231	29	Daniel Rodney House, large, 2-story frame house with shingle siding, set on a large lot that includes the town . ditch; 5-241.
22 9	30	Frame, 2-story house with shingle siding, built in two sections, nineteenth century.
227	31	Primrose house, frame, 2-story, 2-bay, small house, typical of the smaller town houses of lower Delaware.
225	32	Hocker residence, on the property with the brush factory (20); a frame, 2-story, nineteenth century house.
223	33	Frame, 2-story, mansard-roofed house.

FORM AS SUPMITTED TO DAMP.

. . .

<u>, -</u>

Form No. 1D 300e (Rev. 10-74)

and a star

UNITED STATES DEPAR DENT OF THE INTERIOR

FON SUSE ONL	<u> </u>
	ι τ
+5054450	•
RECEIVED	
UATE ENTERED	

NATIONAL REGISTER OF HISTORIC PLACES INVENTORY -- NOMINATION FORM

Stree No.	Map Key No.	Remarks
221	34	A typical example of the larger, late-nineteenth-century frame houses, with gable fronting the street, and a wide verandah.
217	35	Frame, 2-story, mansard-rcofed house with shingle siding, distinguished by large brackets.
215-213	36	Frame, 2-story duplex with a cross gable and intact, late-Victorian porch.
No number	37	INTRUSION: Liquor store and parking lot.
No number	38	Brick store building with date store inscribed "Robert Scott's Block 1885."
PART OF MARK	ET ST. INTERSEC	TS
No number	39	Market House and jail site in the middle of Markat Street; S-240.
PART OF MARK	ET ST. INTERSEC	
No number	40	Two-story, frame building, erected in several parts, with two store fronts.
No number	41	INTRUSION: Neo-Colonial branch bank.
BANK STREET	INTERSECTS	
No number	42	Pair of 2-story frame houses and a vacant lot between Neill's Alley and Bank Street, on part of Major Henry Neill's lot.
		Second Street (west side)
242-240	43	Two frame, 2-story, modern houses in the traditional local style.
236	44	Governor Ebe W. Tunnell House, a large, 24-story, frame building with a cross gable elaborately decorated with carpenter trim; S-227.
	45	Mansard-roofed, 2-story frame house in a good state
232		of preservation.

Form No. 19 300e (Rev. 10-74)

 $\mathbf{X}_{\mathcal{T}}$

<u>i - 1</u> - 1 - 1

والمترجب والمرا

UNITED STATES DEPARTMENT OF THE INTERIOR NATIONAL PARK SERVICE

8 S (1997)

())		
Föf	NPS USE ONL	Y	
REC	EIVED	•	

DATE ENTERED

NATIONAL REGISTER OF HISTORIC PLACES INVENTORY -- NOMINATION FORM

CONTINUATION SHEET		ITEM NUMBER 7 PAGE 7
Street No.	Map Key No.	Romarks
228	46	Modernized frame, 2-story house with a pent cave and aluminum miding.
226	87	Frame, 2-story house, nineteenth century.
No number	48	Vacant lot, site of one of the first houses, owned during the eighteenth century by Elisha Burton, Rhoades Shankland, and other well-known citizens.
218	49	Ryvas Holt House, a 2-story frame structure, probably seventeenth century; S-158.
Nonumber	50	Site of Rev. William Becket house; now part of St. Peter's Church cemetery.
No number	51	St. Peter's Church and site of Sussex County Court House; S-168.
MARKET STRE	ET INTERSECTS	
No number	52	INTRUSION: Valley of the Swans Hotel - site of Caleb Rodnay Store; 5-242.
No number	53	Sussex Trust Company, a stone-faced bank huilding with ornate detail.
123	54	INTRUSION: Bill's TV, a modernized building.
224-120	55	INTRUSION: Double store building.
No number	56	Masonic Temple, a large early-twentieth-century, 2-story commercial and fraternal building.
114	57	Nondescript commercial building.
No number	58	Walsh Building, an ornate Victorian, 2-story, brick commerical building, containing a supermarket on the first floor.
104	59	INTRUSION: Brick, two-story, modern residence.
	60	Large, 2-story frame dwelling, with well-preserved

Third Street (east side)

The east side of Third Street is occupied by outbuilding behind properties on Second Street and the sides of properties on the cross streets.

4

FORM AS SUMMITTED TO OAHU,

: 19 e 1

í.

Form No. 10-300e (Rev. 10-74)

Ķ.

UNITED STATES DEPARTMENT OF THE INTERIOR NATIONAL PARK SERVICE

· · ·)	
FOR NPS USE ONLY	
RECEIVED	
DATE ENTERED	

NATIONAL REGISTER OF HISTORIC PLACES INVENTORY -- NOMINATION FORM

CONTINUATION SHEET		ITEM NUMBER 7 PAGE B
Street No.	Map Key No.	Remarks Third Street (west side)
301	61	Frame, 2-story house, formerly a store, at the corner of Third and Shipcarpenter, heavily remodelled.
326	62	Frame, 2-story house, with mansard roof and a well- executed carpenter-gothic porch.
No number	63	Small, frame medical office, said to have bea moved from the bank of Lewes Creek. The wing is modern; 5-159.
316-320	64	INTRUSION: Two modern bungalows.
No number	65	Frame, 2-story house with well-preserved Victorian porch.
MULBERRY STI	EET INTERSECTS	
216	66	Ashlar stuccoed, 2-story, early twentieth-century house, with delicate detail on the downspout leader boxes.
No number	67	Frame, 2-story, 3-bay Victorian house - recently remodelled and covered with handsplit shingle siding.
208	68	Frame, 5-bay, 2-story Victorian house with a cross gable and a well-preserved porch.
MARKET STREE	T INTERSECTS	
No number	69	INTRUSION: Modern beauty parlor.
No number	70	Old firehouse.
CHESTNUT STR	EET INTERSECTS	-
108-114	71	- Row of four frame, 2-story, nineteenth-century houses, one of which is a shoe store.
SAVANNAH ROA	D INTERSECTS	
		FORM AS SUBMITTED TO O.A.H.P.
_ ·• ·•	an a	
urra este face mensi, de segundo setem regularitar e e	ar an	

È,

UNITED STATES DEPARTMENT OF THE INTERIOR NATIONAL PARK SERVICE

 $\{ i_{i} \}_{i=1}^{n}$

97. 1

 \mathbb{P}^{1}

No 10-

FOR NPS USE ONLY	
DATE ENTERED	

C.e.

NATIONAL REGISTER OF HISTORIC PLACES INVENTORY -- NOMINATION FORM

CONTINU	ATION SHEET	ITEM NUMBER 7 PAGE 9
Street No.	Hap Key No.	Remark s
No number	72	Zwaanendael Museum, built 1932 to commemorate the first Dutch colony at Whorekill. The building repeats the style of the Town at Hoorn, Holland; 5-143.
		Church Street (between Mulberry and Market)
		The only properties fronting on this street are two modern bungalows, one on each side of the street.
die .		Fourth Street (east side)
tic numbers	73	INTRUSION: Three modern bungalows.
311-313	74	Two small, 2-story, frame nineteenth-century houses.
1 		
MILBERRY STR	EET INTERSECTS	
207-211	75	Two frame, 2-story Victorian houses, retaining original trim.
		Fourth Street (west side)
420-422	76	Two, small, story-ani-a-half frame houses.
No number	77	Frame chapel, considerably modernized with new siding.
ST. PAUL STR	LET INTERSECTS	 A second sec second second sec
302	78	Frame, 2-story house, standing in a block-wide lot.
HULBENRY STR	EET INTERSECTS	•
	N	
214	79	Frame, 5-bay, 2-story house.
212	80	Coincilius Burton House, a 3-bay, 2-story, frame house with a lower side wing, moved about a century ago from Second Street (See #34); 5-248.
27		FORM AS SUBMITTED TO O.A.H.P.

.....

:ł

Form No 10-3000 (Rev. 10-74) UNITED STATES DEPARTMENT OF THE INTERIOR NATIONAL PARK SERVICE

العوز مشارعات مراجع مرجع المرقع ما

\mathbf{O}		
FOR NPS L	SE ONLY	
RECEIVED		
DATE ENT	ERED	

المراجع المستعلم الدرابين على المراجع المعلم

NATIONAL REGISTER OF HISTORIC PLACES INVENTORY -- NOMINATION FORM

CONTINUATION SHEET		ITEM NUMBER 7 PAGE 10
Street No.	Map Key No.	Remarks
210	81	Frame, 2-story, 5-bay, nineteenth-century house, in a high state of preservation.
202	82	West House - a frame 2-story, early-nineteenth-century house; probably one of the first house; to be built on Fourth Street when it was opened around 1820-1830. Shipcarpentar Street (north side)
106	83	Large, 2-story early-twentieth-century house, typical of the better houses built on the Delaware shore during the period. A gable fronts the street.
No number	84	Dr. Hiram Burton House; 2-story, frame, sheathed with shingles, said to be eighteenth century; 5-232; 5-156.
No number	85	Lewes Historical Society enclave - including: the Burton-Ingram House, 8-147, formerly on Second Street; the Rabbit's Ferry House, S-146; a plan house from the Orton property (See #15), S-157; and a country store from Thompsonville, S-148.
209-234	86	INTRUSION: Two modern bungalows.
	× x	
THILD STREE	T INTERSECTS	
305	87	INTRUSION: Modern bungalow.
307	88	Frame, 2-story, gable-front house.
309	89	Frame, 2-story, 3-bay house.
311	90	INTRUSICN: Modern bungalow.
312	91	Gable-front frame, 2-story house.
No number	92	INTERSION: St. George's AME Church, an example of rusticated cement block used effectively.
321	93	INTRUSION: Two modern bungalows.
No number	94	Row of four small nineteenth-century houses; all frame,

KONA AS SUMMITHE TO GAME.

Form No. 10-200e (Nev. 10-74)		
UNITED ST	NTES DEPARTMENT OF THE INTERIOR NATIONAL PARK SERVICE	

()	_	
FUR NPS USE ONLY		
RECEIVED	-	
OATE ENTERED		

NATIONAL REGISTER OF HISTORIC PLACES INVENTORY -- NOMINATION FORM

	TION SHEET	ITEM NUMBER 7 PAGE 11
		Mulberry Street (north side)
o number	95	Board-and-batten, single-story commercial building; recently moved to the site from across the street.
16-214	96	Frame double house, 2-story, moved from Third and Market streets. This is said to be the Methodist Church of 1790; 5-224.
HIRD STREET	INTERSECTS	
308 	97	Bailey Art West House: a frame, 2-story, 2-bay house on a large lot; S-170. There is a small 2-story house on the rear of the lot.
14	98	Frame, 2-story, heavily modernized, with a pent eave.
16-336	99	A group of seven 2-story frame houses, including examples
10 335		
		of carpentar-gothic porches, a cross-gable, and one modern house (336) with a hip roof and garden at the corner of Fourth Street.
OURTH STREET		of carpentar-gothic porches, a cross-gable, and one modern house (336) with a hip roof and garden at the corner of
OURTH STREET	INTERSECTS	of carpentar-gothic porches, a cross-gable, and one modern house (336) with a hip roof and garden at the corner of Fourth Street. <u>Mulberry Street (south side)</u> Frame parish house on a cement block foundation; part
OURTH STREET Io number 113	<u>INTERSECTS</u> 100 101	of carpentar-gothic porches, a cross-gable, and one modern house (336) with a hip roof and garden at the corner of Fourth Street. <u>Mulberry Street (south side)</u> Frame parish house on a cement block foundation; part of the St. Peter's Church complex. Victorian, 2-story frame house, owned by St. Peter's
FOURTH STREET	<u>INTERSECTS</u> 100 101	of carpentar-gothic porches, a cross-gable, and one modern house (336) with a hip roof and garden at the corner of Fourth Street. <u>Mulberry Street (south side)</u> Frame parish house on a cement block foundation; part of the St. Peter's Church complex. Victorian, 2-story frame house, owned by St. Peter's
OURTH STREET Io number 113 THIRO STREET	INTERSECTS 100 101 INTERSECTS	of carpentar-gothic porches, a cross-gable, and one moder: house (336) with a hip roof and garden at the corner of Fourth Street. <u>Mulberry Street (south side)</u> Frame parish house on a cement block foundation; part of the St. Peter's Church complex. Victorian, 2-story frame house, owned by St. Peter's Church - the "Alfred and Ruley Hart Memorial."

' :

FORM AS SUBMITTED TO COOL

....

Form No. 10-3000 (Rev 10-74) UNITED STATES DEPARTMENT OF THE INTERIOR NATIONAL PARK SERVICE

1 Carlos

312.

316-318

ta ta a

118

119

an an an Sa

_0				
FOR NPS U	SE	ONLY		
RECEIVED		21		
DATE ENTE	RË	D	•	

NATIONAL REGISTER OF HISTORIC PLACES INVENTORY -- NOMINATION FORM

CONTINUATION SHEET		ITEM NUMBER 7 PAGE 12
Street No.	Map Key No.	Remarks
309	105	Frame, gable-front, 2-story house with light, lacy trim.
311	106	Frame, 2-story, 5-bay house with original Victorian porch intact, but partly converted to commercial use.
313	107	Purnell Norman House, a low 1-story house, probably eighteenth century; 5-225.
315	108	Frame, 5-bay, 2-story house, with a new porch.
317	109	Former ICOF Hall, a 2-story frame building, with Greek- revival detailing, gable facing Mulberry Street. INTRUSION: There is a modern brick bungalow in the side yard.
CHURCH STRE	ET INTERSECTS	
325	110	Former Methodist Church, most recently a paint store, 2-story frame with an upstairs auditorium.
327	111	Frame, 2-story, 3-bay house with shingle siding.
329-331	112	INTRUSION: Pair of modern bungalows.
333	113	Old frame, 2-story house, with brick-like tarpaper covering.
337	114	Frame, 3-bay, 2-story house.
FOURTH STRE	ET INTERSECTS	Market Street (north side)
No number	115	Frame, 2-story house with a lower side wing, having shingle siding; S-172.
No number	116	Frame, small, 1-story house.
308-310	117	Large, frame, 2-story Victorian duplex with a full-

• 1

width veranda, originally a farmhouse. Frame, 2-story, 3-bay house.

Frame, 2-story, Victorian duplex.

PORA AS SUMMITTED TO DAHP.

Form No. 10-300e (Rev. 10-74)

UNITED STATES DEPARTMENT OF THE INTERIOR NATIONAL PARK SERVICE

0		
FOR NPS USE ONLY	·	
RECEIVED		
DATE ENTERED		

NATIONAL REGISTER OF HISTORIC PLACES INVENTORY -- NOMINATION FORM

CONTINUA	TION SHEET	ITEM NUMBER 7 PAGE 13
Street No.	Map Key No.	Remarks
320-322-324	120	De Wolf Houses: a group of small, early-nineteenth- century houses standing on the ground that was formerly the public square, which later belonged to St. Peter's Church. The public ground included all the properties on this side of Market Street, between Second and Fourth streets; S-233.
326	121	Frame, 2-story, narrow nineteenth-century house, with large dentil connice.
328	122	Lehman Grocery: a large, 2-story, frame store building, still used for its original purpose.
CHURCH STREET	INTERSECTS_	
330	123	Frame, one-and-a-half-story cottage, with a pair of cross gables; one of the few cottage-style houses in Lewes.
336	124	Frame, 2-story, 3-bay house.
338	125	Large frame, 2-story Victorian house, with very large porches.
340	126	Mansard-roofed, frame, 1-story house, on a high foundation.
346	127	Frame, 2-story house with a cross-gable and a large verands, now a restaurant. Next to this house on the west is a vacant lot.
FOURTH STREET	INTERSECTS	
406	148	Frame, 2-story, Victorian house with a cross-gable and full-length porch.
		Market Street (south side)
109	128	Frame, 2-story store building, with a large awning over the sidewalk.
SECOND & THI	ID STREETS DITE	INSECT
No number	129	INTRUSION: Row of three rusticated cement-block houses, with a belt course of delicate cement-block tracery.
		EQRM AS SUBMITTED TO O.A.H.P.

. С. н.

.

Form No. 10-3004 (Rev. 10-74) UNITED STATES DEPARTMENT OF THE INTERIOR NATIONAL PARK SERVICE

And the state of t

- 65 FOR NPS USE ONLY RECEIVED . DATE ENTERED

NATIONAL REGISTER OF HISTORIC PLACES INVENTORY -- NOMINATION FORM

CONTINU	JATION SHEET	ITEM NUMBER 7 PAGE 14
÷		Market Street (continued)
Street No.	Map Key No.	Remarks
309-307	130	INTRUSION: Brick, 3-story, twentieth-century duplex.
311-327	131	A row of eight, 2-story, Victorian houses; several with well-preserved carpenter-gothic thim.
331-329	132	Large, 2-story frame house, with a mansard roof.
ORR STREET	INTERSECTS	
No number	133	INTRUSION: Telephona exchange.
339-345	134	A row of four, large, turn-of-the-century houses, each with a large veranda and distinctive, shaped shingles. The central unit of the group, the double house at 341- 343, was built in 1901, with several different shingle motifs.
FOURTH STRE	ET INTERSECTS	
150	405	Story-and-a-half frame house, with a large central chimney, one of the West family houses, probably eighteenth century; 5-247.
149	411-413	Two frame, 2-story, Victorian houses, surrounded on two sides by Beebe Hospital parking lots, and on the other sides by Market Street and Vickers Avenue. Both build- ings are in a good state of preservation.
		<u>Chestnut Street (north side</u>)
		This street is largely composed of the rears of properties on Market Street.
No number	135	INTRUSION: Cement contractor's yard.
310	136	Twentieth-century frame, gable-front, 2-story house.
330-332	137	Frame, 2-story duplex, 4-bay front.
	·	FORM AS SUMMITTED TO OAHP.

52

4

ار دوا

" **•** ,

÷

Ferm No. 10-300a (Rev. 10-74) UNITED STATES DEPARTMENT OF THE INTERIOR NATIONAL PARK SERVICE

. . . .

とうとうとうないない いいしいしいしい

Ê.

-

,

()	4				
FOR NP	5 U	SE ONL	1		, ·
RECEIV	٤D			:	
				÷	
DATE E	NTE	AED			1

NATIONAL REGISTER OF HISTORIC PLACES INVENTORY -- NOMINATION FORM

Street No.	Map Key No.	<u>Remarks</u>
ORR STREET	INTERSECTS	
No number	133	INTRUSION: Telephone exchange
346348	138	Frame, 2-story duplex with a well-preserved carpenter gothic porch.
		Chestnut Street (south side)
311	139	Small frame, 1-story house, said to be very old, but much altered.
313	140	Small frame, 2-story house, with the low second story typical of smaller rental properties in the region.
	-	Savannah Road (north side)
210	141	Large, 2-story frame house, with exceptionally elaborate trim and a semi-detached gazebo on the porch.
212	141	Frame, 2-story house, with well-preserved Victorian trim.
THIRD STREET	INTERSECTS	
No number	143	Zwaanendael Club, formerly Sussex Trust Company: a small brick bank building, one story high, with elaborate brick trim.
304-318	144	A group of six, frame, 2-story houses - all built around the turn of the century - retaining most of their original features.
		Savannah Road (south side)
113	145	Governor Burton birthplace. A large frame house, with shingle siding, built 1789 and moved to Lewes from Angola Neck in 1825; $S-226$.
		YOMA AS SUMPTED TO GAMP.

and a set the set of the set of the set of the set

. . .

.

.

Form No. 10.3000 (Rev. 10-74) UNITED STATES DEPARTMENT OF THE INTERIOR NATIONAL PARK SERVICE

FOR NPS USE ONLY RECEIVED DATE ENTERED

NATIONAL REGISTER OF HISTORIC PLACES INVENTORY -- NOMINATION FORM

CONTINUAT	ION SHEET	ITEM NUMBER 7 PAGE 16
••••••••••••••••••••••••••••••••••••••		
THIRD STREET 1	INTERSECTS	
No number	72	Zwaanendael Museum; S-143.
No number	146	Town park.
313-315	147	Pair of small frame, 2-story, early-nineteenth-century houses, currently undergoing renovation.

(I

PORA AS SUBMETTED TO DAMP.

8 SIGN		LEAS OF SIGNIFICANCE CI	HECK AND JUSTIFY BELOW	
	LARCHEULUGY-PREHISTORIC XARCHEULUGY-HISTORIC AGRICULTURE	COMMUNITY PLANNING CONSERVATION ECONOMICS EDUCATION	LANDSCAPE ARCHITECTURE	XAELIGION SCIENCE SCULPTURE
X1700-1799 X1800-1899 1900-	ART COMMERCE COMMUNICATIONS	ENGINEERING EXPLORATION/SETTLEMENT XINDUSTRY INVENTION	_MUSIC + ; { PHILOSOPHY X_POLITICS/GOVERNMENT	THEATER X TRANSPORTATION OTHER ISPECIFY
SPECIFIC DAT		BUILDER/ARC	HITECT	

STATEMENT OF SIGNIFICANCE

Lewes is best known for the events of its earliest history, notably the Dutch settlement commemorated by the De Vries Palisade monument and by the Zwaanendael Museum (72).* However, today the town is distinguished primarily for, its streets of well-preserved Victorian houses, of which more than a hundred survive. Architecture of earlier periods is well represented, conveying a sense of continuity. The town plan laid down before 1680 has been preserved, including the broad streets as originally surveyed. Since its beginning, Lewes has been a center for marine-related industries such as shipbuilding and fishing, which continue to the present. Since the seventeenth century, the military presence has always been a factor in Lewes history. Since it was county seat and port, Lewes first rose to prominence as Delaware's second town after New Castle during the colonial period, but declined for a time when the county seat was removed in 1790.

While evidence of the various periods can be seen throughout the city, most of its heritage awaits the historical archaeologist.

Historical Archaeology

s., .,

一些"小小"的"是是 The seventeenth-century settlers in the Lewes townsite represented a number of trades, including a hatter, a brickmaker, several shipwrights, fur traders, a tanner, and merchants. Surviving land records make it possible to pinpoint the industrial sites, as well as the residences of the first settlers, who clustered along Front and Second streets. Because the town is so well documented for its earliest periods, it offers a good specimen site for the archaeological interpretation of seventeenth and eighteenth century material culture.

A well-documented diversity of trades, ethnic origins, religion, and social status should be reflected in the ground by a wide range of differing artifact assemblages.

Since the "savannah" behind Third Street was not reclaimed and opened for settlement until late in the eighteenth century, the materials from earlier periods should be segregated in a narrow strip along the bank, inland to a short distance behind Third Street.

Along the creek bank at Market Street, the colonial fort would be an important site, since no eighteenth-century military site has ever been excavated on the Delmarva peninsula. Militia fortifications of this type do not appear frequently in the archaeological literature, which abounds in large garrison forts and battlefield redoubts.

FORM AS SUBMITTED TO O.A.H.P.

UNITED STATES DEPARTMENT OF THE INTERIOR NATIONAL PARK SERVICE

FOR WPS U	SEUNLY	
and the part of		
RECEIVED		:

NATIONAL REGISTER OF HISTORIC PLACES **INVENTORY -- NOMINATION FORM**

CONTINUATION SHEET

Form No 10-300# (Rev. 10-74)

ITEM NUMBER

PAGE

One problem posed for the archaeologist by the Lewes townsite is the assimilation of various groups into the community. Since the settlers included both Dutch and English, and since the relationships between the two nationalities was not as strained on the Delaware as in New York, cultural amalgamation may have been more rapid here than elsewhere.

For the archaeologist of industry, the shipyard and the brickyard offer interesting prospects.

Architectural Significance

Like Cape May, across the Bay, Lewes is distinguished by a rich heritage of frame Victorian buildings. All the styles of decorated domestic architecture current between 1850 and the early decades of the twentieth century are found in Lewes.

e salid an

را معدينين السيار أرا تتشكر أ The last half of the nineteenth century was a period of economic and population expansion in Lewes. 'Two railroad lines, a government installation and increased demands for pilots to guide more and larger snips up the Bay, prompted the construction of quality new buildings in the latest styles.

Mansard-roofed houses richly decorated in the second-empire style are found throughout the district. The small, one-story example at 340 Market Street (126) is perhaps the best preserved. The mansard-roofed double house at 331-329 Market (132) is the largest of the genre in town. Most are narrow, three-bay, two-story houses with their narrow ends toward the street, as found at 223 Second Street (33), 217 Second Street (35), and 232 Second Street (45).

The group of styles locally called "Queen Anne," current around the turn of the century, brought the traditional Sussex County shingle siding to its highest level of development. For about two generations, Lewes carpenters created a rich variety, using commercial and home-made shaped shingles. The double house at 341-343 Market Street, and its neighbors on either side (134), exhibit the widest variety in town. Later versions, by now somewhat less exuberant, may be seen in the large houses at 346 Pilot Town Road (3) and 106 Shipcarpenter Street (83).

Most of the shingle siding in Lewes is, however, the traditional form that still is being used occasionally. The Ryves Holt House (49) may be the oldest example. Unfortunately, the art of shingle sheathing is succumbing to cheaper composition shingle siding. The older shingles are long, with as much as two fest of exposure, butt nailed. Newer specimens are shorter, with less than a foot of exposure. Cypress was common in earlier shingle siding, giving way to local red cedar and finally to Western cedar as local forests became depleted.

FORM AS SUBMITTED TO O.A.H.P.

Form No. 10. 3000 (Rev. 10-74) UNITED STATES DEPARTMENT OF THE INTERIOR NATIONAL PARK SERVICE

		- X Z - A		1.00	'n
Ľ	•	FOR NPS	USE	ONLY	ï

DATE ENTERED

RECEIVED

NATIONAL REGISTER OF HISTORIC PLACES INVENTORY -- NOMINATION FORM

CONTINUATION SHEET

Most of the dwallings in the district are typical local-style houses, two-story, three or five bays wide, with the ridge running Parallel to the street. They are invariably frame, covered with clapboards or shingles, with no dormers, set on low foundations. With few variations, this form of house was built in Delaware for more than two centuries Over a hundred are found in the district; the humbler ones have a low second story with small "lie-on-your-stomach" windows upstairs.

The porches of these vernacular houses are their principal claim to architectural pretense. With the introduction of the scroll saw and the duplicating lathe, Lewes houses began to exhibit richly-decorated porches across the full width of the fronts. Even servants houses, such as the ones on Shipcarpenter Street (94) sported some scrollwork and turnings. In Lewes, one may see the full range of development from the restrained Greek-revival trim on 330 Market Street (123), to the elaborate high-Victorian on Pilot Town Road (2, 8, 11).

Whether by design or by a lack of the modernizing impulse, Lewes homeowners have failed by and large to follow the current trend toward destruction of Victorian porches.

A few examples of eighteenth-century architecture survive in the district to convey some idea of Lewes' earliest period. The Ryves Holt House (49), the Bailey Art West House (97), and the Cornelius Burton House (80) are remnants of a period when Lewes houses were typically small frame structures, with several outbuildings.

A wide range of commercial and public architecture can be found in the district. The small shops on the creek bank (23), the Lehman Grocery (122), and the old doctor's office (21), represent a tradition of frame commercial structures, often containing the proprietor's dwelling or built adjacent to it.

On Second Street may be seen some of the few masonry buildings in town; built to house commercial enterprises as Lewes enjoyed a period of prosperity; late in the nineteenth century. The little one-man shops gave way to pretentious business blocks, and the proprietors moved to newly-developing residential districts. The south end of Second Street, always the center of trade, acquired a significant collection of commercial structures, notably Robert Scott's Block (38), the Walsh building (58), and the second Sussex Trust building (53).

Public architecture in the district, still visible above ground, ranges from the simple frame first firehouse (70) to the elaborate Zwaanendael Museum (72). St. Peter's Church, a restrained neo-gothic structure, and the 1870 Methodist Church (110) are the principal ecclesiastical buildings in the district.

FORM AS SUBMITTED TO GARD.

INEV 10-741 UNITED STATES DEPARTMENT OF THE INTERIOR NATIONAL PARK SERVICE

1.0.0	-						
1643		ы			2.5		
μv	тъ.		- 40	~	-	ON	

PAGE

RECEIVED

DATE ENTERED

NATIONAL REGISTER OF HISTORIC PLACES

CONTINUATION SHEET

Form No. 10-3004

ITEM NUMBER

In the middle of Market Street is a large frame store building (39), said to be built around parts of the eighteenth-century jail and market house. If so, it is probably the oldest public building in Sussex.

Community Planning

During the later years of the seventeenth century, colonial governments attempted to decree the erection of towns at strategic points along the coasts. Virginia, Maryland, and North Carolina periodically passed town acts for the better regulation of trade. The dispersed settle's, with large grants almost theirs for the taking, seldom responded to the lure of town life.

Lewes was one such legislated town that succeeded. In 1672, the New York Council decreed that a town was to be erected; and that each landowner in the district was to erect a house there. Edmund Cantwell laid out the town along Whorekill in lots sixty feet wide and two hundred feet deep, divided by streets also sixty feet wide. On the shore, at the center, was a fort. Behind that was a market square, court house square, and four acres of open ground.

The county court attempted to segregate functions, placing the tanyard on a stream in back of the town, the ship yards on the creek bank, and businesses on the front lots. The soundness of this planning is reflected by the fact that Lewes today retains the elements of the original plan, even though none of the original buildings survive.

¥.

Industrial Significance

For the industrial archaeologist, Lewes offers several opportunities. The Hocker paste brush factory, still operating on Front Street (20), has recently been documented by the Historic American Engineering Record. In the ground, there should be remnants of shipyards and attendant industries that flourished during the seventeenth and eighteenth centuries. In 1682, there were two vessels on the stocks in Lewes; boat building has continued to the present.

The brick yard, already "old" in the 1680's, may have been the source of the small, yellow "Dutch" bricks found frequently on local archaeological sites. It lay in the town, and may yet yield valuable data on the history of an industry that has been inadequately studied in this country.

Military Significance

Coastal defense, the primary theme of Delaware military history, has been a factor in Lewes history from the beginning.

FORM AS SUBMITTED TO CALLY.

Form No. 10-3000 (Rev. 10-74) UNITED STATES DEPARTMENT OF THE INTERIOR NATIONAL PARK SERVICE

NATIONAL REGISTER OF HISTORIC PLACES INVENTORY -- NOMINATION FORM

CONTINUATION SHEET

ITEM NUMBER 8 PAGE

OR NPS USE ONLY

5

RECEIVED

DATE ENTERED

Because of its strategic location at the mouth of Delaware Bay, the Lewes area has been fortified intermittently since David Pietersen de Vries planted his ill-fated whaling colony. When Lewes was established, there was already a Dutch West India Company Fort near the townsite and a blockhouse on the west end of the town land. A fort was built at the foot of Market Street, but it was abandoned before the Revolution. During the War of 1812, batteries along Lewes Creek returned the fire of a small British squadron. Fort Miles, built in 1941 on Cape Henlopen, is the newest coastal defense installation, which is now being converted into a state park as military units gradually close their facilities there.

Political and Governmental Significance

Lewes was established to be a county town and port of entry. As the county seat and only sizeable town in Sussex before 1790, it was the home of many important leaders of the colony and state.

Lewes has been the home of six governors: David Hall (1802-1805); Daniel Podney (1814-1817); Caleb Rodney (1822-1823); Samuel Paynter (1824-1827); Dr. Joseph Maull (1846); and Ebe W. Tunnell. (1897-1901). In addition, Governor William Burton (1859-1863) was born in a house near Angola that was moved by his brother to Lewes in 1825.

The homes of some of these; governors still stand in the district. Ebe Tunnell's is by far the grandest (44), which he is supposed to have enlarged for social functions during his campaign. Governor Burton's birthplace (145), significant primarily for its importance at the visual terminus of Second Street, is now being restored to its 1789 condition. Daniel Rodney's house (29) by the town ditch still stands in a god state of preservation, but only the door remains of Caleb Rodney's building at Second and Market (52).

Chief Justice Ryves Holt (49), Congressman Hiram Burton (84), Major Henry Neill of Washington's "Flying Camp" (42), and other leaders of local importance lived in the district.

Religious Significance

12

Major figures in American religious history are closely associated with Lewes. Cornelius Plockhoy, George Whitefield, Freeborn Garretson, and Francis Asbury, all worked in Lewes. From its seventeenth-century beginnings, Lewes was a haven for religious minorities, including Jews, one of whom became sheriff.

FORM AS SUBMITTED TO OAHE.

Form No. 10-300a "(Rev. 10-74)

UNITED STATES DEPARTMENT OF THE INTERIOR NATIONAL PARK SERVICE

$(\mathbf{O}_{\mathbf{O}})$	e de la companya de la	
FOR NPS USE (DNI.S	
RECEIVED	ſ	

NATIONAL REGISTER OF HISTORIC PLACES INVENTORY -- NOMINATION FORM

CONTINUATION SHEET

ITEM NUMBER 8 PAGE 6

DATE ENTERED

Cornelius Plockhoy established the first organized American Mennonite colony at Whorekill in 1663, under an agreement with the city of Amsterdam. In 1664, Sir Robert Carr took the 2waanendael region for England, thus ending Plockhoy's Utopian commonwealth. The English invaders boasted that they destroyed the colony, but Plockhoy was among the first lot holders to settle between Front and Second streets before 1682. In 1693, old and blind, Plockhoy sold his lots and moved to Germantown, where a new generation of Mennonite settlers took him in: Nothing is known of Plockhoy and his followers during the nearly two decades between 1664 and 1682.

George Whitafield, one of the founders of American Methodism, preached at Lewes in 1739. Two years later, he established a Methodist society there, much to the diamay of Reverend William Becket, the Anglican rector. Becket denounced Whitefield and his "craz" followers," but they apparently gained converts. According to Becket; Whitefield drew a crowd of between 1400 and 1500 for a sermon in 1740. The Methodist Society at Lewes disbanded shortly thereafter. Freeborn Garretson was harassed when he tried to preach at the court house in 1779, but nine years later, the first Methodist meeting house in Lewes was built west of town. About 1790, the Methodists built the first Bethel Methodist Church at Third and Market streets, across from St. Peter's. The building (96) still stands on another site, one of the few churches still standing that is directly associated with Francis Asbury, who preached there.

Transportation Significance

Because of its location at the mouth of Delaware Bay, maritime transport has been a dominant theme in the history of Lewes. During the eighteenth century, the lighthouse on Cape Henlopen was built by Philadelphia interests to protect Delaware Bay shipping. For the same purpose, prompted by the same financial interests, two massive stone breakwaters were built during the nineteenth century in Lewes Harbor. The breakwaters have been nominated.

The pilots who guide ships up the Bay have lived in Lewes since it was established. Along Pilot Town Road they built their houses facing Lewes Creek and the Bay. The lucrative pilot business over the years has left its mark on the city's architectura.

Two railroads - The Queen Anne and the Junction and Breakwater - sought during the later years of the nineteenth century to develop a port at Lewes, but both lines eventually failed in that purpose. The Junction and Breakwater still operates as part of the former Penn-Central system, serving industries on the Cape.

TORM AS SUBMITTED TO CLANS.

	UNITED STATES DEPARTMENT			
	NATIONAL REGISTER OF INVENTORY NOMIN	HISTORIC PLACES	RECEIVED	
	CONTINUATION SHEET	TTEM NUMBER	8 PAGE 7	2 2
	The government attempted to structure in the harbor begu 2,000 feat of structure was Lewes Creek, now part of the town's connection to the sea	in around 1870. It was built over two decades busy Lewes and Rebobo	s never completed, oth Canal, has alway	although nearly
	numbers than ever before. A in the district as a reminde commercial structures. Even set aside for commercial and	A waterfront complex, t er of the days when the a during the seventeent	the Ellis Marine gr creek bank was fi c century, lots or	oup, survives lled with the bank were
			i, -2	
	4 - 14			
4 1				•
ţ				
•				
	· ·			
	, . , .			
				·
		porm as submit	ID TO CANP.	

Cullen, V NSDAR, Harder, Ja	rginia; <u>Hiato</u> 1956.	thel Methodis <u>ry of Lewes</u> , 1 in Harder, <u>P</u> ication, 1952	t Church, Octor Delaware, Lewe lockhoy from gu	er 25, 1964. E: Colonel Dav	d and Methodiam Id Hall Chapter, n, Kansas: Board
	PHICAL DAT	A			•
	See Continuati			na sera da ser Sera da sera da	
ZONE	STING	RTHING		STING NOR	
VEHDAL BOU	NDANY DESCRIPTION	Ň			<u></u>
the point whe seventeenth-c	ire the old road manuary street ; it of beginning,	d to Rehoboth plan. , the district	(King's Highwa	y) entered the good the good the good the centerling the centerling the find the Zwar	ine of King's
			A.0	STATE OR COUNTY BO	
STATE		CODE	COUNTY		CODE
STATE	<u> </u>	CODF.	COUNTY	;	CODE
	EPARED BY	•.			
	EPARED BY		•		· · ·
TT FORM PR	EPARED BY			DATE	
TI FORM PR	EPARED BY Edward F. H		ltural Affairs	TELEPHONE	
FORM PR	EPARED BY Edward F. H	storical & Cul	ltural Affairs	TELEPHONE	
TORM PR	EPARED BY Edward F. H Div. of His Hall of Rec	storical & Cul	MA and	Septa TELEPHONE STATE	578-5314
TORM PR	EPARED BY Edward F. H Div. of His Hall of Rec Dover	storical 5 Cul cords SERVATIO	N OFFICER C	Septer TELEPHONE STATE DERTIFICATIO	578-5314
TORM PR	EPARED BY Edward F. H Div. of His Hall' of Rec Dover ISTORIC PRE THE EVALUATED	storical & Cul cords SERVATIO SIGNIFICANCE OF	N OFFICER C	SEP LO TELEPHONE STATE DERTIFICATIO THIN THE STATE IS:	578-5314
II FORM PR NAME / TITLE ORGANIZATION STREET & NUMBER CITY ON TOWN	EPARED BY Edward F. H Div. of His Hall' of Rec Dover ISTORIC PRE THE EVALUATED	SERVATIO	N OFFICER O	SEP LOCAL X	578-5314 11aware DN
II FORM PR NAME / TITLE ORGANIZATION STREET & NUMBER CITY ON TOWN IS STATE HI As the designated S hereby nominate th	EPARED BY Edward F. H Div. of His Hall' of Rec Dover ISTORIC PRE THE EVALUATED TONAL	storical E Cul cords SERVATIO SIGNIFICANCE OF STAT tion Officer for the N on in the National E	N OFFICER O THIS PROPERTY WIT E National Historic Prese	SEP LO TELEPHONE STATE DERTIFICATIO THIN THE STATE IS:	578-5314 11aware DN Dic Law 89-685), 1
11 FORM PR NAME / TITLE ORGANIZATION STREET & HUMBER CITY ON TOWN 12 STATE HI NAT As the designated S hereby nominate th	EPARED BY Edward F. H Div. of His Hall' of Rec Dover ISTORIC PRE THE EVALUATED IONAL	SERVATIO SIGNIFICANCE OF SIGNIFICANCE OF STAT tion Officer for the N on in the National F attional Park Service.	N OFFICER O THIS PROPERTY WIT E National Historic Prese	SEP LO TELEPHONE STATE DERTIFICATIO THIN THE STATE IS: LOCAL X Investion Act of 1966 (Pu	blic Law 89-685), 1 d according to the
FORM PR NAME / TITLE ORGANIZATION STREET & NUMBER CITY ON TOWN STREET & NUMBER CITY ON TOWN	EPARED BY Edward F. H Div. of His Hall' of Rec Dover ISTORIC PRE THE EVALUATED IONAL	SERVATIO SIGNIFICANCE OF SIGNIFICANCE OF STAT tion Officer for the N on in the National Park Service.	N OFFICER O THIS PROPERTY WIT E National Historic Prese	SEP LO TELEPHONE STATE DERTIFICATIO THIN THE STATE IS: LOCAL X TVSTION Act of 1966 (Pu at it has been evaluate	578-5314 11aware DN Dic Law 89-685), 1
FORM PR NAME / TITLE ORGANIZATION STREET & NUMBER CITY ON TOWN STATE TO NOT NAT As the designated S hereby nominate th criteria and procedu STATE HISTORICP/ TITLE DIJect	EPARED BY Edward F. H Div. of His Hall' of Rec Dover ISTORIC PRE THE EVALUATED TONAL State Historic Preservations property for inclusion area set forth by the Na RESERVATION OFFICER SH DOT: DIVISION C	SERVATIO SERVATIO SIGNIFICANCE OF STAT tion Officer for the N on in the National F ational Park Service. GNATURE	N OFFICER C THIS PROPERTY WIT E Intional Historic Prese Begister and certify the Cultural, Aff	SER TIFICATIO	blic Law 89-685), 1 d according to the
FORM PR NAME / TITLE ORGANIZATION STREET & NUMBER CITY ON TOWN STREET & NUMBER CITY ON TOWN STATE HISTORIC PI STATE HISTORIC PI TITLE DIL'ECT OR NPS USE ONLY	EPARED BY Edward F. H Div. of His Hall of Rec Dover ISTORIC PRE THE EVALUATED TONAL	SERVATION SERVATION SIGNIFICANCE OF STAT Uon Officer for the N on in the National F ational Park Service. GNATURE	N OFFICER C THIS PROPERTY WIT E National Historic Prese Begister and certify the Curren Aff	Septer TELEPHONE STATE DERTIFICATIO THIN THE STATE IS: LOCAL X TVISTION ACT OF 1966 (Pu at it has been evaluate TOTAL AS STATE CATE //cc/	blic Law 89-685), 1 d according to the
II FORM PR NAME / TITLE ORGANIZATION STREET & NUMBER CITY ON TOWN III STATE HI NAT As the designated S hereby nominate th criteria and procedu STATE HISTORICH TITLE DIJACTOR I MEREBY CERTI	EPARED BY Edward F. H Div. of His Hall of Rec Dover ISTORIC PRE THE EVALUATED TONAL State Historic Preservan his property for inclusion area set forth by the Na RESERVATION OFFICER SH DOT : Division C	SERVATION SERVATION SIGNIFICANCE OF STAT SIGNIFICANCE OF STAT Ion Officer for the N on in the National E stional Park Service. GNATURE	N OFFICER C THIS PROPERTY WIT TE Tational Historic Prese Boyister and certify the ATTAC DECIDENTIAL AL & Cultural, Aff THE MATIONAL AL	SEP LO TELEPHONE STATE DA STATE DATE STATE	blic Law 89-685), 1 d according to the
II FORM PR NAME / TITLE DRGAMIZATION STREET & NUMBER CITY ON TOWN III STATE HI NAT As the designated S hereby nominate th criteria and procedu STATE HISTORICP/ TITLE DL'ect DIRECTOR OFF	EPARED BY Edward F. H Div. of His Hall' of Rec Dover ISTORIC PRE THE EVALUATED TONAL THE EVALUATED TONAL THE EVALUATED TONAL THE EVALUATED TONAL THE EVALUATED TONAL	SERVATION SERVATION SIGNIFICANCE OF STAT SIGNIFICANCE OF STAT Ion Officer for the N on in the National E stional Park Service. GNATURE DE Historical ERTT RESOLUTED	N OFFICER C THIS PROPERTY WIT TE Tational Historic Prese Boyister and certify the ATTAC DECIDENTIAL AL & Cultural, Aff THE MATIONAL AL	Septer TELEPHONE STATE DERTIFICATIO THIN THE STATE IS: LOCAL X TVISTION ACT OF 1966 (Pu at it has been evaluate DATE	blic Law 89-685), 1 d according to the
II FORM PR NAME / TITLE DRGAMIZATION STREET & NUMBER CITY ON TOWN III STATE HI NAT As the designated S hereby nominate th criteria and procedu STATE HISTORICP/ TITLE DL'ect DIRECTOR OFF	EPARED BY Edward F. H Div. of His Hall' of Rec Dover ISTORIC PRE THE EVALUATED TONAL THE EVALUATED TONAL THE EVALUATED TONAL THE EVALUATED TONAL THE EVALUATED TONAL THE EVALUATED TONAL THE EVALUATED TONAL THE EVALUATED TONAL THE EVALUATED TONAL THE EVALUATED TONAL	SERVATION SERVATION SIGNIFICANCE OF STAT SIGNIFICANCE OF STAT Ion Officer for the N on in the National E stional Park Service. GNATURE DE Historical ERTT RESOLUTED	N OFFICER C THIS PROPERTY WIT TE Tational Historic Prese Boyister and certify the ATTAC DECIDENTIAL AL & Cultural, Aff THE MATIONAL AL	Septo TELEPHONE STATE DERTIFICATIO THIN THE STATE IS: LOCAL X INVESTION ACT OF 1988 (Pu at it has been evaluate MATE DATE	blic Law 89-685), 1 d according to the

т.' т.'

and on the second

١į Ferm No 10-3000 HLuy, 10-741 UNITED STATES DEPAR OF THE INTERIOR FOR NPS USE ONLY NATIONAL PARK SERVICE RECEIVED 0 NATIONAL REGISTER OF HISTORIC PLACES MATE ENTERED INVENTORY -- NOMINATION FORM ITEM HUMBER CONTINUATION SHEET 9 PAGE 4.1 ۰. Scharf, J. Thomas. <u>History of Deleware 1609-1888</u>. L. J. Richards & Company, 1888. 2 volumes. Philadelphia: Ľ AN ARMEDED TO 01

UNITED STATES DEPA	AN IMENT OF THE INTERIOR
	L PARK SERVICE
I ALIVITA	ALL MARK GERTINE

Form No. 10-3006

``	÷		
FONNPEL	JSE ONL	Y	
	1.1.1.1	n na	
RECEIVED			· • •

DATE ENTERED

NATIONAL REGISTER OF HISTORIC PLACES INVENTORY -- NOMINATION FORM

CONTINUATION SHEET

Thence it follows the south property line of the park about 121 feet from the curb to the rear line of the property at 313 Savannah Road Following the rear lot lines of 313 and 315 Sayannah Road about 90 feet, the boundary then follows the southlot line of 315 Savannah Road to the atreet northwesterly, and then by the same course to the centerline of Savannah Road, which it follows southwesterly to the south lot line of centering of Savannah Road, which it follows southwesterly to the south lot line of 318 Savannah Road (Thence the boundary follows the south lot line of 318 Savannah Road northwesterly about 165 feet to an unnamed alley between Savannah Road and Chestnut Street. Thence the boundary follows the centerline of the alley northeasterly to the south lot line of an unnumbered house between 311 and 317 Chestnut Street ((tract 157 on the county assessment map). Following the south lot line of this property in a northwesterly direction, about 85 feet (the boundary joins the line of chestnut Street. Thence the boundary follows the centerline of the south lot line of this property in a the south lot line of 145 Market Street ; along the line of this lot, the boundary runs boundary followsithe centerline of Markat Street southwest to a point about 100 feet southwest of Fourth Street, the northerly lot line of 405 Market Street, The boundary then follows the lot line of 405 Market Street about 131 feet southwesterly, then 103 fest northwestward, then about 75 feet to the extension of the back fance lines of 411 and 413 Market Street. Along this line, northwesterly the boundary crosses the Beebe Hospital parking lot and the above mentioned back fance lines to the southeasterly curbline of Vickers Street . Thence the line follows Vickers Street northeasterly to the center line of Market Street Minence; along the center of Market Street the boundary runs Southeasterly to the northerly side line of 406 Market Street. Thence the boundary follows the side line of 406 Market Street and the rear lot line of 210 Fourth Street to the rear of 212 Fourth Street; thence with the line of that property about 30 feet southwest to the rear lot line. Thence the boundary follows the rear lot lines of 212 and 214 Fourth Street and the extension thereof to the centerline of Mulberry Street, Following the centerline of Mulberry Street, the boundary then extends to a point about 68 feet southwest of Fourth Street. Thence running parallel with Fourth Street in a northwesterly direction, the line extends to the centerline of Shipcarpenter Street (Park Avenue). Then, with the centerline of Shipcarpenter Street, the boundary extends to the center of the intersection of Shipcarpenter and Third Streets. From this intersection the boundary follows the centerline of Third Street northwesterly to a point about 250 feet from Shipcarpenter Street, the lot line of the Lewes Historical Society enclave. Thence, following the boundary of the Historical Society and the adjacent property northeasterly about 250 feet, the Loundary reaches the rear lot line of the property at 314 Front Street. Thence, along the rear lot lines of 314, 320, 322, and 324 Front Street, the boundary proceeds in a northwesterly direction to the side line of 326 Front Street. The boundary then follows the side line of 326 Front Street to the extreme southern corner of the property.

FORM AS SUMMITTED TO O.A.H.P.

74)	1.1.1	1		· .	
UNITED STA	TES DEP/	NR MENT	OF THE	INTERIOR	
NATIONAL PARK SERVICE					

£.)

(Nev. 10-

12	
FOR NPE USE ONLY	
RECEIVED	

DATE ENTERED

NATIONAL REGISTER OF HISTORIC PLACES INVENTORY -- NOMINATION FORM

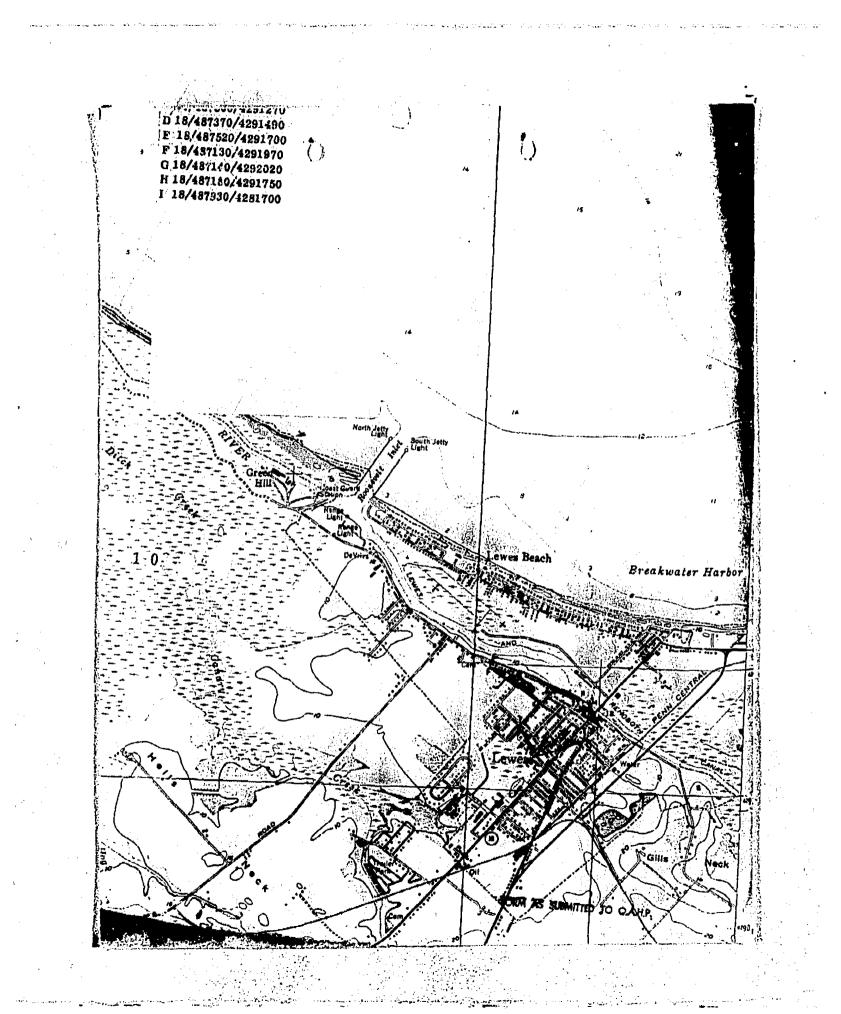
CONTINUATION SHEET

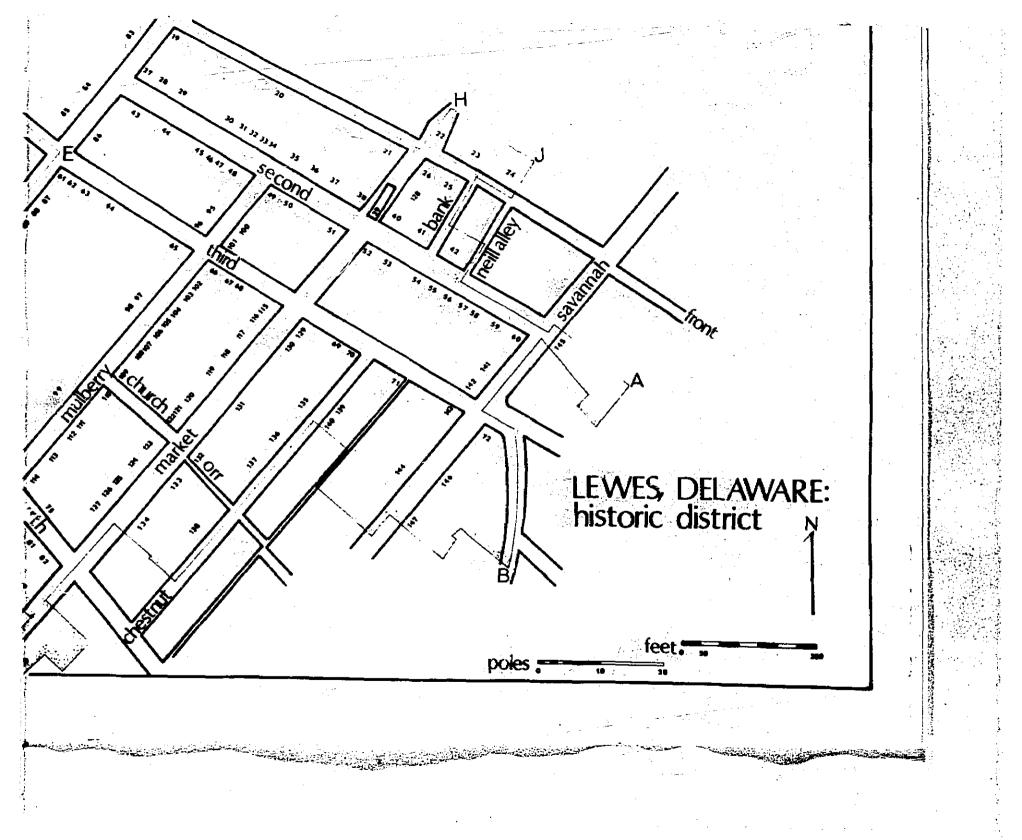
Tollowing the rear lot line of 1226 Front Street, and its extension, (northwesterly, Then the boundary extends to the centerline of Queen Anne Avenue, so as to include the houses at 326, 330, 332, and 334 Front Street. From Queen Anne Avenue, the district boundary extends along the backs of the properties on Front Street; by a new line parallel to the street; about 110 feet south of the street. Then "following the west boundary of 354 Front Street in a northeasterly direction, the district boundary extends, to the centerline of Front Street . Following the centerline of Front Street in a) generally, southeasterly direction, past Queen Anne Avenue and Shipcarpenter Street, the boundary extends to the centerline of Market Street. Thence it follows the high water mark of Lewes Creek southwesterly to a point/about 345 feet from Savannah Road , which is the northeast corner of 1812 Memorial Park . Following the Southeast line of the park, the boundary extends from Lews Creek to the center of Front Street. It then follows the centerline of Front Street to a point where it intersects the centerline of Bank Street. Then, following the centerline of Bank Street, the boundary extends southwesterly to exclude the Post Office, Along the southwest side of the Post Office property, the boundary passes from the center of Bank Street to the center of Neill's Alley. Then the boundary follows the center of the alley southwastward to the center of Second Street. It then follows the centerline of Second Street to the centerline of Savannah Road, Srow the center of the intersection of Savannah Road, it follows the centerline of the road northeasterly a few feet to the line of the south lot line of the Sovernor Burton Birthplace property. The boundary then follows the line of the property, which is described as being 225 feet deep and 60 feet broad in front. From the point of intersection between the extension of the property line and the centorline of Savannah Road, the district boundary then follows the centerline southward to the point of beginning at the intersection with Third Street.

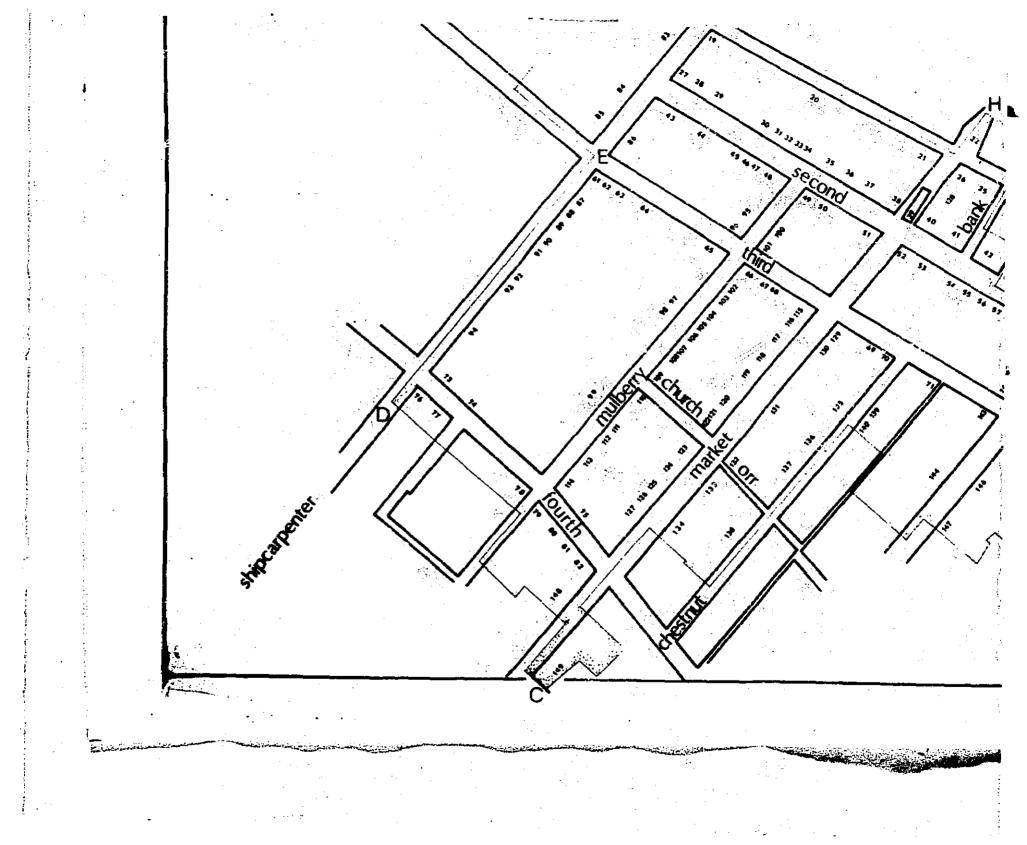
FORM AS SUBMITTED TO OAHD

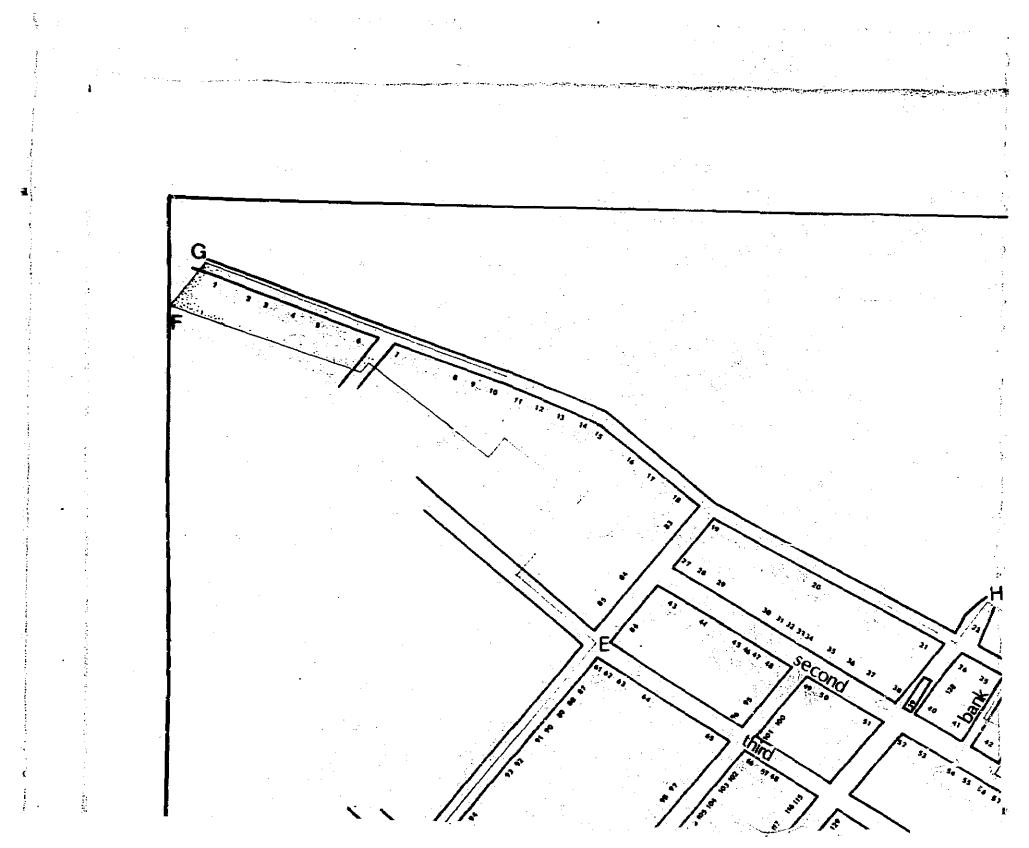
UTM: A 18/488020/4291530 B 18/487900/4291400 C 18/487500/4291270 D 18/487370/4291490 E 18/487370/4291490 E 18/487130/4291970 G 18/487140/4292020 H 18/487180/4291750 J 18/487930/4281700

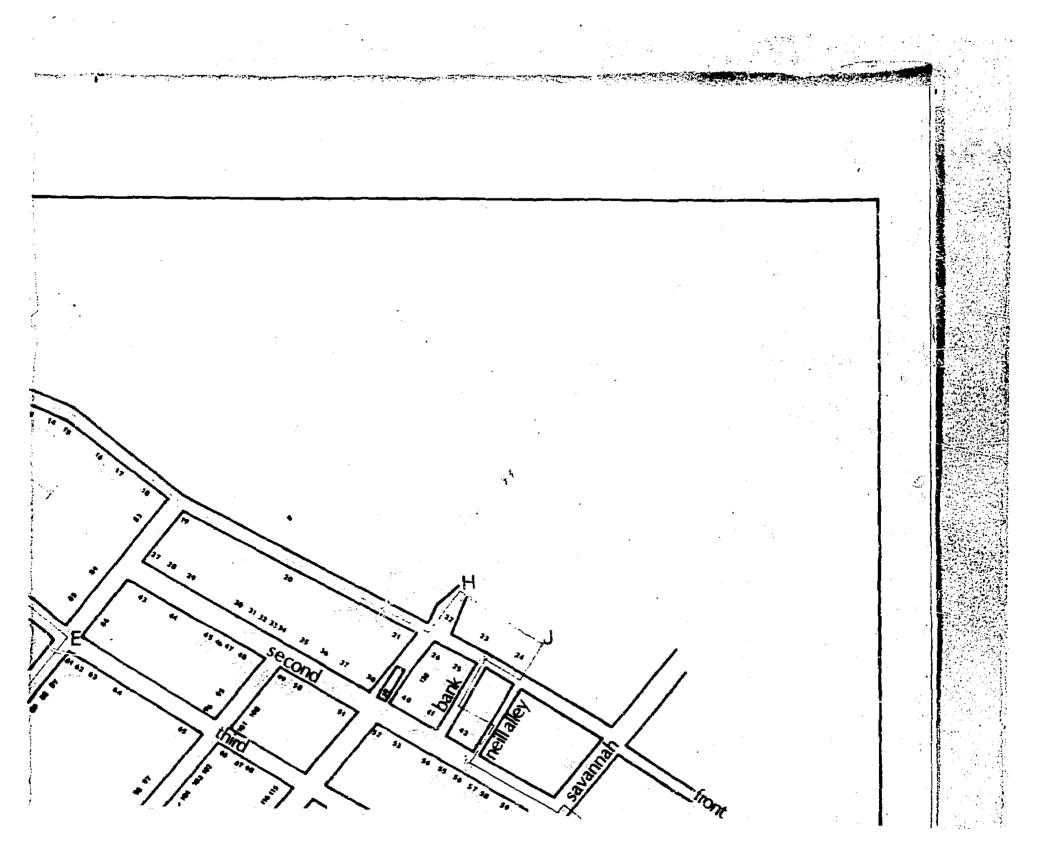
1.11











ENTRIES IN THE NATIONAL REGISTER

STATE DELAWARE

Ĩ

Data Entered SEP 19 1977

Location

 $\left(\right)$

Lewes Historic District

1

Lewes Sussex County

Also Notified

Hon. William V. Roth, Jr. Hon. Joseph R. Biden, Jr. Hon. Thomas B. Evans, Jr.

Office of Administration 23 1977 SEP ТС I ካነ Werter & Date

COTY OF CONGRESSIONAL NOTIFICATION