United States Department of the Interior

National Park Service



856

National Register of Historic Places Registration Form SERVICE

This form is for use in nominating or requesting determinations for individual properties and districts. See instructions in National Register Bulletin, *How to Complete the National Register of Historic Places Registration Form.* If any item does not apply to the property being documented, enter "N/A" for "not applicable." For functions, architectural classification, materials, and areas of significance, enter only categories and subcategories from the instructions. Place additional certification comments, entries, and narrative items on continuation sheets if needed (NPS Form 10-900a).

4 Al - 60 - 1			
1. Name of Property			
Historic name Thoes, Peter, Barn			
Other names/site number Thoes Family Barn; KHRI # 197-287			
Name of related Multiple Property Listing Historic Agriculture-Re	lated Resources of Kansas	MPS	
2. Location			
Street & number 25709 Hessdale Road			not for publication
City or town Alma			vicinity
State Kansas Code KS County Wabaunsee	Code 197	Zip cod	de <u>66401</u>
3. State/Federal Agency Certification			
As the designated authority under the National Historic Preservat		v.	
I hereby certify that this <u>x</u> nomination <u>request</u> request for determined for registering properties in the National Register of Historic Place requirements set forth in 36 CFR Part 60.			
In my opinion, the property <u>x</u> meets does not meet the N	lational Register Criteria. Li	recommer	nd that this property
be considered significant at the following level(s) of significance:	9,010, 0,100,000		
national statewide _x_local Applicable Natio	onal Register Criteria: <u>x</u>	A <u>x</u> B	CD
Signature of certifying official/Title Patrick Zollner, Deputy SHPO	9-3-13 Date		
Kansas State Historical Society	- 4.0		
State or Federal agency/bureau or Tribal Government			
In my opinion, the property meets does not meet the National Register	criteria.		
Signature of commenting official	Date		
Title State or Fede	eral agency/bureau or Tribal Gove	rnment	
4. National Park Service Certification	erai agency/bureau or Tribai Gover	mment	
I hereby certify that this property is:			,
entered in the National Register	determined eligible for the	National Re	gister
determined not eligible for the National Register	removed from the National	al Register	
Other (explain:) Replain:) Replain:	10.30.	17	
Sanature of the Keeper	Date of Action		

National Park Service / National Register of Historic Places Registration Form OMB No. 1024-0018

Thoes, Peter, Barn Name of Property	Wabaunsee County, Kansas County and State	
5. Classification		
Ownership of Property (Check as many boxes as apply.) X private public - Local public - State public - Federal Category of Property (Check only one box.) X building(s) district site structure object		Number of Resources within Property (Do not include previously listed resources in the count.) Contributing Noncontributing 1 buildings sites structures objects Total Number of contributing resources previously listed in the National Register
0 F (')		,
6. Function or Use Historic Functions (Enter categories from instructions.)		Current Functions (Enter categories from instructions.)
Agriculture: Animal Storage		Vacant / Not in use
7. Description Architectural Classification		Materials
(Enter categories from instructions.)		(Enter categories from instructions.) foundation: Stone: Limestone
Other: Bank Barn	.4:	walls: Stone: Limestone Wood: Board-and-Batten
		roof: Wood: Shingles; Metal: Tin other:

National Park Service / National Register of Historic Places Registration Form OMB No. 1024-0018

Thoes, Peter, Barn

Name of Property

Wabaunsee County, Kansas
County and State

Narrative Description

(Describe the historic and current physical appearance and condition of the property. Describe contributing and noncontributing resources, if applicable. Begin with **a summary paragraph** that briefly describes the general characteristics of the property, such as its location, type, style, method of construction, setting, size, and significant features. Indicate whether the property has historic integrity.)

Summary

The Peter Thoes Barn is located five miles south of Alma in Farmer Township, Wabaunsee County, Kansas. The two-story bank barn was built in two phases in the late 1870s or early 1880s using stone quarried from the surrounding hills and timber from the nearby Mill Creek valley. It is situated on a farmstead that includes an old stone residence and a few outbuildings, which are owned separately from the nominated barn. The house is a contemporary of the barn, but has been altered considerably in recent years and is not eligible for listing in the National Register; the barn is the primary extant resource reflecting early Wabaunsee County resident Peter Thoes' agricultural pursuits.

Elaboration

Bank Barns¹

Bank barns are characterized by exterior entrances on two levels. Builders generally achieved bi-level access in one of two ways. Most are built into the side of a hill or bank, which creates a natural ramp that provides access to the barn's second level, usually along the broad side. Builders could also achieve access on land without a natural bank or hill by constructing an earthen or masonry bridge or ramp on one side. On the back side, an exposed lower or basement level is generally reserved for animal shelter. The second level, which is accessible through a broadside opening on the hill or bridge/ramp side, typically provides space for hay storage.

Historically, the broad-side opening allowed farmers to drive wagons filled with loose hay into the upper part of the barn, where they then used hay forks to raise the hay into haymows, which often flanked the wagon bay. Because this unique design allowed farmers to fill the haymow from inside the barn, bank barns did not require hay doors or hay hoods. Once stored in the haymow, hay could easily be transferred through openings or chutes from the upper levels to the livestock area below.

Kansas bank barns are generally two and a half stories high – with some exceptional examples being three and a half stories high. Most bank barns have stone exteriors with wood-framed interiors. However, some are wood framed with horizontal or vertical cladding and stone or concrete foundations. The earliest examples are timber-framed with mortise-and-tenon joints. By the late Nineteenth Century, farmers combined timber-frame construction with balloon framing techniques, sometimes creating hybrids where timbers, which served as structural supports, and other framing members were nailed or braced together. With the exception of a few barns with hipped or gambrelled roofs, most Kansas bank barns have gabled roofs.

Setting

The farmstead is situated on a hillside above a relatively large flood plain created by the East Branch of Mill Creek, taking advantage of both the fertile valley and the tall-grass rangeland rising to the northeast. The Thoes Barn faces southeast and was built into a slope above a small, seasonal tributary to the East Branch. The barn's setting has changed very little and continues to convey the unique topography of the former Mill

¹ This information about bank barns comes from Christy Davis and Brenda Spencer, *Historic Agriculture-Related Resources of Kansas* National Register Multiple Property Documentation Form (Topeka, KS: Kansas Historical Society, 2007), F-46 through F-47.

National Park Service / National Register of Historic Places Registration Form OMB No. 1024-0018

Thoes, Peter, Barn Name of Property Wabaunsee County, Kansas
County and State

Creek Settlement. However, the construction and scale of the barn itself is representative of the changes to the land brought on by the late 19th century technology-driven push to diversify and expand flint hills farmsteads.

Exterior (big section)

This two-story, broad-side bank barn has a stone lower-level/foundation, gable roof, and a wood-frame upper story that serves as a loft. The second story is clad with vertical board-and-batten siding. The roof is wood shingle, covered with tin and contains two small, wood-frame ventilation cupolas with gable roofs. The second-story loft is accessed at ground level on the north elevation. Approximately one-third of the east end of the barn collapsed in the late 1990s or early 2000s. Today, this missing section is noted only by foundation remains, and the east wall of the barn is exposed on the second story and covered in tin on the first story.

As is characteristic of all bank barns, both the upper and lower levels of the Thoes Barn may be accessed at grade. The lower (masonry) level is accessible through two rectangular, square-cut livestock openings and one man door raised over a small stone stoop topped with a concrete slab. Each opening is vertically oriented, spans from the ground to the second story and is topped with a wood beam header. Two small window openings provide light/ventilation for animals. All openings are randomly spaced. The upper (board-and-batten) level contains a single, small window opening on the south end and a large opening at north end to dispense hay from the loft. The bank-side façade contains two large, square openings and one man door crowned with a unique gabled dormer with window. The south gable-end contains one, small window opening off-centered at the top of the lower level.

The fenced barn yard stretches south of the barn and is partially enclosed with a dry-laid stone fence.

Interior (big section)

The plan configuration is typical of the property type. The barn's lower level is comprised of two principal spaces. The east half of the lower level was designed as a loafing shed, primarily for sheep. A crude partition comprised of a mix of cut lumber and rough-hewn logs divides the space roughly in two. The west side of partition contains cow stalls and a calving area. A central, wood ships ladder leads to a small opening to the upper floor loft. The loft is characterized by open space with bins on the west end that held oats for horses.

Materials and construction too, are typical of barns in Wabaunsee County, but with some interesting details. Native limestone was used to construct a roughly two-foot-thick wall that provides a solid lower-level structure and insulates animals from harsh weather conditions. The abundance of local stone made possible a dense masonry pattern that has held up well, due in part to a minimal amount of mortar. A small portion of the bank-side interior masonry wall near the center of the lower level space has deteriorated due to moisture build-up/ground pressure. The structural carpentry, also indicative of available resources, is characteristically crude but ingenious. Unique rough-hewn posts that rise from the ground floor support large, rough-hewn beams fastened with half-lap joints. Uniform milled 2x6 joists rest on these beams as do additional rough-hewn posts that penetrate the second-story floor and rise to the roof structure, terminating in a three-prong support attached to purlins supporting the rafters.

Small Section

An earlier, stone section is extant at the south end of the big barn. It, too, features a gable roof with wood shingles covered with tin. Its smaller massing is indicative of the agricultural progression that took place in Wabaunsee County in the late 19th century. The big section was constructed at a slightly different angle and staggered from this earlier barn to better utilize the grade, creating a small dead-end alley between barns. The stonework here is dense, with limited mortar, too. Lower level access is through a square-cut livestock opening. This façade is also characterized by one small window opening, two large stone buttresses and a

United States	Department of	of the	Interior
NPS Form 10	-900		

National Park Service / National Register of Historic Places Registration Form OMB No. 1024-0018

Thoes, Peter, Barn

Name of Property

Wabaunsee County, Kansas
County and State

narrow board-and-batten strip sheathing the upper story knee-wall. The south gable end contains a centered, horizontal window opening on the second story and a tiny off-centered opening on the ground story. The top story (west-façade) is accessed through a door that is crowned by a gabled portico protruding from roofline. The interior plan is open and is currently used for storage.

In the early 20th century, a one-car garage with a gable roof was attached to the north elevation of the big barn, but it has been removed in recent years.

Summary

The Thoes Barn embodies the distinguishing characteristics of the Bank Barn property type and although some of the historic fabric is gone, the barn's original design and use is clearly conveyed. Other regional construction techniques such as the incorporation of native limestone masonry and the creative use of scarce local timber provide a direct physical link to historic agricultural trends in Wabaunsee County.

Thoes,	Peter,	Barn		
	_			-

Name of Property

Wabaunsee County, Kansas

Name o	от Ргорепу	County and State
8. Sta	tement of Significance	
	cable National Register Criteria "in one or more boxes for the criteria qualifying the property for National listing.)	Areas of Significance
A	Property is associated with events that have made a	Agriculture
X	significant contribution to the broad patterns of our history.	Exploration/ Settlement
хВ	Property is associated with the lives of persons significant in our past.	
С	Property embodies the distinctive characteristics of a type, period, or method of construction or represents the work of a master, or possesses high	Period of Significance
	artistic values, or represents a significant and distinguishable entity whose components lack individual distinction.	c.1855-1894
D	Property has yielded, or is likely to yield, information important in prehistory or history.	Significant Dates
	ria Considerations x" in all the boxes that apply.) rty is: Owned by a religious institution or used for religious	Significant Person (Complete only if Criterion B is marked above.)
\vdash	purposes.	Thoes, Peter
В	removed from its original location.	Cultural Affiliation
c	a birthplace or grave.	N/A
D	a cemetery.	
E	a reconstructed building, object, or structure.	Architect/Builder Thoes, Peter
F	a commemorative property.	111000, 1 0101

Period of Significance (justification)

less than 50 years old or achieving significance within the past 50 years.

The period of significance is circa 1855-1894, the years Peter Thoes is associated with this property.

Criteria Considerations (justification)

N/A

United States Department of the Interior	r
NPS Form 10-900	

National Park Service / National Register of Historic Places Registration Form OMB No. 1024-0018

Thoes, Peter, Barn

Name of Property

Wabaunsee County, Kansas County and State

Narrative Statement of Significance

(Provide a summary paragraph that includes level of significance, applicable criteria, justification for the period of significance, and any applicable criteria considerations.)

Summary

Early Wabaunsee County settler Peter Thoes established his home and farmstead shortly after the Kansas Territory opened for settlement in 1854. It was near the Pottawatomi Indian Reserve, which at that time occupied about one-third of what is now Wabaunsee County. Thoes lived on and farmed this same property (in what became Farmer Township) until his death in 1894. The sprawling and iconic barn on Thoes' property was developed in phases from the late 1870s to the early 1890s. It is situated on a farmstead that includes Thoes' stone residence and a few later outbuildings, which are owned separately from the nominated barn. The house burned in 1922, was partially rebuilt, but has been altered considerably in recent years and is not eligible for listing in the National Register; the barn is the primary extant resource reflecting early Wabaunsee County resident Peter Thoes' agricultural pursuits. The Peter Thoes Barn is nominated to the National Register of Historic Places under Criterion A as part of the Agriculture-Related Resources of Kansas multiple property nomination for its local significance in the area of agriculture. It also is nominated under Criterion B for its local significance in the area of exploration/settlement for its association with early Mill Creek Valley settler Peter Thoes.

Elaboration

Brothers Peter and Joseph Thoes were among the first settlers in Wabaunsee County (then Richardson County, but changed to Wabaunsee in 1859), arriving in early 1854 not long after Kansas Territory was opened for settlement. The Thoes brothers immigrated to the United States in 1851 and were among a wave of Germans immigrating to the US in the mid-19th century. According to historian Eleanor Turk, 34.7 percent of those immigrating to the United States between 1850 and 1859 were German. Economic and political factors in Europe as well as the Kansas Territory factored in to the number of Germans making their way to Kansas. In fact, "the first 'peak' year of German immigration was 1854, when more than 250,000 set out for America," the same year the Kansas Territory was opened for settlement.²

After spending the winter of 1854 in Westport, they returned along with their brother-in-law Ed Krapp in March 1855 to live along Mill Creek in present-day Farmer Township. As with many early settlers, the selection of their farmsteads was affected by the location of the Pottawatomie Indian reservation to the north and by the nearness of roads and creeks or rivers. Thoes' farmstead was less than 10 miles northwest of the Santa Fe Trail, a major commercial route connecting Westport and Independence, Missouri with Santa Fe and approximately 25 miles southwest of the Kansas River at Uniontown (now Willard). (Figures 3 & 4). The men would return to Westport, "a busy, bustling outpost town located at the junction of the Missouri River with its tributary, the Kansas (Kaw) River," several times for supplies and even additional settlers. This cluster of adjacent Thoes family farmsteads became the location of the area's first post office and the district 8

² Eleanor L. Turk, "Germans in Kansas: Review Essay," In *Kansas History* 28 (Spring 2005): 46, 50, and 54. In her essay, Turk notes that "despite the varied sects of German immigrants in Kansas, historians have focused on Russian Germans, who began arriving in the state in large numbers in the 1870s, and less on German-born immigrants like Peter Thoes.

³ Linnie Baker Edwards, *Alma: And Shire Town of Wabaunsee County, Kansas; Its First Fifty Years, 1855-1905*, (Master's Thesis, Kansas State College, Manhattan, 1956), 15.

⁴ Wabaunsee County Historical Society, "New Branches from Old Trees": A New History of Wabaunsee County (Alma, KS: circa 1975), 813.

National Park Service / National Register of Historic Places Registration Form OMB No. 1024-0018

Thoes, Peter, Barn

Name of Property

Wabaunsee County, Kansas County and State

schoolhouse.⁵ Others who settled along and near Mill Creek by 1856 included Henry Schmidt, William Drebing, B. Cline, J. Metzger, Joseph Treu and one or two others. Thoes family historian Reverend Stanley Padgett argues this small settlement that took root before the Civil War and the founding of Alma was "The First Alma."

The brothers and Ed Krapp assisted each other in building their first homes.8 Peter's first house was made of logs and built close to the banks of Mill Creek, but it was inundated by floodwaters in 1858. He built a second log house on higher ground to the east, and then a third cabin was built still higher. This third log house was eventually boarded up and a stone wing added, but it was destroyed by a fire in 1922. The house was rebuilt using salvaged stone for the first story walls while the upper story was constructed of wood.9 Today. this house is extant (though considerably altered) and situated along Hessdale Road near the barn.

The Thoes brothers assisted representatives of the Cincinnati Colony in planning a town site along Mill Creek in 1855, however, lots never sold and many of the colonists returned to their native Ohio. A second attempt to establish a community in the area came in 1857 with the arrival of German immigrant Gottlieb Zwanziger, a representative of the St. Louis Company. These efforts failed, but Zwanziger remained and became a part of the Alma Town Company in 1866.10

It was during these months following the close of the Civil War that residents voted to establish the permanent location of a county seat. When the county had first organized in 1859, Wabaunsee was designated as the county seat, though it was not centrally located. As newcomers populated the county in the early 1860s, the location of the county seat was discussed again and again. An election was held in January of 1866, and although Peter Thoes' place received 27 votes to be the location of the county seat of government, no place received a majority of votes and a second election was held March 6, 1866. The legality of the election was questioned and a final election was held in November 1866, with the primary contest between Wabaunsee and Alma. Alma won by 28 votes. The issue resurfaced in 1871, but Alma remained the county seat. 12 Thoes served on the committee to oversee the construction of a courthouse in 1871. 13

Early county historian Matt Thomson notes that in 1861, there were two voting precincts in Alma Township the place of holding elections in the east precinct was the house of Peter Thoes. 14 Thoes' place was also the

⁵ Matt Thomson, Early History of Wabaunsee County, Kansas, With Stories of Pioneer Days,.. (Alma, KS, 1901). 58. According to Thomson, "The first school in district 8 was taught by G. B. Woostrow, who received for his services \$15 per month. The school house was of logs...was valued at \$200 and was located about 200 yards southwest of the present site, on the farm of Mr. Peter Thoes."

⁶ William Cutler, *History of the State of Kansas , vol. 2* (Chicago: Andreas Publishing Co., 1883), 991.

⁷ Rev. Stanley D. Padgett, "Contest for 'The Alma," In Wabaunsee County Historical Society newsletter (Third Quarter, 2011): 2. Wabaunsee County Signal-Enterprise, 18 April 2013. Padgett was raised on the Thoes farmstead and is Peter Thoes' great-grandson. The name of the town Alma in Kansas is believed "to have come from Alma in Crimea, the name of a stream made famous by a battle in which the western allies defeated the Russians during the Crimean War." (Peter Thoes' father, Johannes Thoes, fought at this battle.) John Rydjord, Kansas Place-Names (Norman: University of Oklahoma Press, 1972), 195.

⁸ Interestingly, the first recorded lawsuit in Wabaunsee County was between Peter Thoes, who accused Ed Krapp of stealing gravel from his farm. Thoes brought suit in June 1860 and demanded a jury trial. He was ultimately awarded nine dollars in damages. Cutler, History of the State of Kansas, vol. 2, 991.

Padgett, "Contest for 'The Alma," In Wabaunsee County Historical Society newsletter (Third Quarter, 2011): 2. 10 Wabaunsee County Historical Society, Stories of the Past: The Third Edition of Wabaunsee County History (Alma, KS: 2000), 286.

¹¹ Thomson, Early History of Wabaunsee County, 11.

¹² Cutler, History of the State of Kansas, 992.

¹³ Thomson, Early History of Wabaunsee County, 326.

¹⁴ Thomson. Early History of Wabaunsee County, 321.

National Park Service / National Register of Historic Places Registration Form OMB No. 1024-0018

Thoes, Peter, Barn

Name of Property

Wabaunsee County, Kansas
County and State

location of district 8 school, which was formed by united districts 1 and 2 in 1862. Area residents referred to school district 8 as "Thoes' district." (Figures 3 & 5.)

Peter Thoes was born in what is now Germany in 1821 and immigrated to the United States in 1851. He married Ernestine (Lena) Dieball in 1862 in Wabaunsee County. The couple had five children: Albert, Ernest, Mrs. Olga Morris, and Hulda, Amelia dying at the age of 14 years. Lena, who was much younger than Peter, was born in Germany in 1846 and immigrated with her family to the United States. She lived most of her life on the farmstead south of Alma, and died in November of 1942.

Agriculture

Peter Thoes took advantage of the Kansas-Nebraska of 1854, which opened the Kansas Territory to permanent white settlement. Thoes' farming operation – as reflected in the census and in the construction of this large stone barn – mimics the broader trend in early Kansas agricultural history of starting small with a subsistence farm and gradually building a significant income-producing business. According to *Historic Agriculture-Related Resources of Kansas* multiple property nomination, "Most early Kansans were subsistence farmers who augmented their living by bartering farm goods, like eggs and butter, for manufactured goods, from flour to fabric. In the years before extensive railroad networks, transportation expenses prohibited broad markets for farm goods. Farm markets usually fell within a fifty-mile radius." In 1880, the Atchison, Topeka and Santa Fe Railroad constructed a branch line passing just west of the Thoes barn connecting Manhattan, Alma and Burlingame. (Figure 5). The railroad provided an opportunity to expand farming markets and brought more people to the area.

According to the document Historic Agriculture-Related Resources of Kansas, 20

German immigrants were among the first to farm in Kansas, many of them involved in the early free-state movement. The Kansas Pacific railroad marketed railroad trust lands to Pennsylvania-Germans, who migrated in large numbers beginning in the 1870s. While some came to Kansas directly from Pennsylvania, others came from Pennsylvania German settlements in Ohio. A contingent of German Baptist Brethren and Brethren in Christ, also known as Dunkards, settled in Doniphan, Brown, and Dickinson Counties. Germans maintained a tradition of housing their cattle in barns in winter, building their barns to serve the dual purpose of hay storage and housing for livestock. Despite their popularity, these buildings tend to be in fair to poor condition and many are under threat of demolition.

By the end of the Nineteenth Century, families of German heritage had settled throughout the state, constructing bank barns throughout Eastern Kansas and in most of the state's counties. They are most commonly found in the state's hillier Northeast Region, where 35 percent of the barns surveyed were bank barns. The bank design gained favor with farmers of all ethnic backgrounds, remaining popular into the Twentieth Century. In their 1919 catalog of pre-cut barns, Sears offered their gable, gambrel, and

¹⁵ Ibid., 45 and 54.

¹⁶ Thomson, Early History of Wabaunsee County, 283.

¹⁷ Topeka Journal, 27 November 1942.

¹⁸ For a complete understanding of early agricultural history in Kansas, see "Breaking Sod: Pre-Railroad Farming," and "Promised Land: Railroad, Immigration, Wheat and Cash In the 1870s," In Christy Davis and Brenda Spencer, *Historic Agriculture-Related Resources of Kansas* National Register Multiple Property Documentation Form (Topeka, KS: Kansas Historical Society, 2007, E-3 through E-14.

¹⁹ Davis and Spencer, Historic Agriculture-Related Resources of Kansas, E-5.

²⁰ Davis and Spencer, *Historic Agriculture-Related Resources of Kansas*, F-47 and F-48.

²¹ As referenced in James Shortridge, *Peopling the Plains: Who Settled Where in Frontier Kansas* (Lawrence: University Press of Kansas, 1995), 127.

National Park Service / National Register of Historic Places Registration Form OMB No. 1024-0018

Thoes, Peter, Barn

Name of Property

Wabaunsee County, Kansas
County and State

arch-roof barns with masonry first floors that allowed farmers to create a bank ramp to access a second-floor entry on the barn's broad side.

Peter Thoes was a farmer with a 160-acre farmstead worth approximately \$1500, according to the 1860 federal census. Comparing the 1860, 1870, and 1880 agricultural census, figures for the Thoes' farm illustrate a growing operation. Within 20 years, the farm increased 500 acres to a value of \$11,000. (See tables 1, 2 and 3.) The 1880 farm's census figures illustrate the need for a large barn to house animals and story hay. It is not known exactly when the barn was built, but the 1885 *Atlas of Wabaunsee County* notes a barn on Thoes' property in the same location as the present-day barn. (Figure 5) The barn's physical appearance suggests it was completed in stages. Additionally, this author recalls his grandmother, Alberta Thoes Padgett, saying that Peter Thoes had built a "huge new barn" in the 1890s. It became the centerpiece of the farmstead.

Not long after the completion of the barn, Peter Thoes was fatally injured while bringing a load of hay into the barn through the large center door. His head struck a cross-beam leaving him paralyzed and near death. He died a short time later in 1894 at age 73. The farm remained in the Thoes family until 1977 – first with Peter's son Ernest Thoes and then his grandson Elwin Thoes. These later generations of the Thoes family operated the farm much as Peter had. In the 1920s and 1930s, the barn was the site of frequent barn dances in the summer and fall. Typically held on Saturday nights, the hat was passed to pay the band. Former members of bands that performed at the Thoes barn included Oliver Diehl, Joey Diehl, George Diehl, Viola Diehl, Walt Geisler, Bud Thoes, and Elmer Redmon. The Alma Enterprise announced social events – including barn dances. Two such announcements have been found referencing barn dances at the Thoes barn: "Old time Dance at E. W. Thoes' barn Friday night, August 17," and "Wally Schutter, Sam Clark, Garfield Stewart and their wives attended the dance at Thoes' barn Friday night."

In recent years, the barn has been vacant and unused. It suffered a partial collapse of the east side in the late 1990s. Today, Peter Thoes' great-granddaughter Martha Ross owns the barn, though not the adjacent house and farmstead.

Table 1: 1860 Non-Population Census – Schedule 4 Productions of Agriculture²⁶ Alma Township, Wabaunsee County

Acres of Land

Improved: 40

Unimproved: 120

Cash Value of Farm: 1500

Value of Farming Implements and Machinery: 100

Livestock on Hand June 1, 1860

²³ Peter Thoes Obituary, Alma Signal, 2 June 1894; Eskridge Star, June 1894.

²⁵ Alma Enterprise, 10 August 1928 and 7 September 1928.

²² Ancestry.com. *Selected U.S. Federal Census Non-Population Schedules, 1850-1880* [database on-line]. Provo, UT, USA: Ancestry.com Operations, Inc., 2010.

Stories of the Past: The Third Edition of Wabaunsee County History (Alma, KS: Wabaunsee County Historical Society, 2000), 457.

²⁶ Ancestry.com. *Selected U.S. Federal Census Non-Population Schedules, 1850-1880* [database on-line]. Provo, UT, USA: Ancestry.com Operations, Inc., 2010.

Name of Property

Wabaunsee County, Kansas County and State

Horses: 5

Milch Cows: 6 Working Oxen: 2 Other cattle: 8

Swine: 15

Value of Livestock: [illegible]

Produce during the year ending June 1, 1860

Indian Corn, bushels of: 1000 Irish Potatoes, bushels of: 100

Hay, tons of: 15

Value of Animals Slaughtered: 170

Table 2: 1870 Non-Population Census – Schedule 3 Productions of Agriculture²⁷

Alma Township, Wabaunsee County

Acres of Land

Improved: 100 Woodland: 70

Other Unimproved: 370

Present Cash Value Of Farm: 8000

Farming Implements and Machinery: 200

Total amount of wages paid during the year, including value of board: 100

Livestock on Hand June 1, 1870

Horses: 15 Milch Cows: 30 Working Oxen: 0 Other cattle: 50

Swine: 10

Value of Livestock: 2600

Produce during the year ending June 1, 1870

Spring Wheat, bushels of: 230, Winter Wheat, bushels of: 750 Indian Corn, bushels of: 1200

Oats, bushels of: 60

Table 3: 1880 Non-Population Census – Schedule 2 Productions of Agriculture²⁸

Farmer Township,²⁹ Wabaunsee County

²⁷ Ancestry.com. *Selected U.S. Federal Census Non-Population Schedules, 1850-1880* [database on-line]. Provo, UT, USA: Ancestry.com Operations, Inc., 2010.

²⁸ Ancestry.com. *Selected U.S. Federal Census Non-Population Schedules, 1850-1880* [database on-line]. Provo, UT, USA: Ancestry.com Operations, Inc., 2010.

Name of Property

Wabaunsee County, Kansas

County and State

Acres of Land

Improved Tilled: 150

Improved, Permanent meadows, pastures, orchards, vineyards: 400

Unimproved Woodland: 60 Other Unimproved: 50

Farm Values

Of Farm, including land, fences, and buildings: 11,000

Farming Implements and Machinery: 500

Of Live Stock: 3150

Labor

Total amount of wages paid during the year, including value of board: 200 Weeks hired labor in 1879 upon farm (and dairy) excluding housework: 50

Estimated value of all farm productions (sold, consumed, or on hand) for 1879: 300

Grasslands

Mown acres: 40

Hay (in tons) harvested in 1879: 40

Livestock on Hand June 1, 1880

Horses: 18

Milch Cows: 12 Other cattle: 118

Calves dropped: 26

Sold living: 23

Slaughtered: 3

Died, strayed, and stolen and not recovered: 9

Butter made on the farm in 1879: 350 lbs

Swine: 80

Barnyard poultry: 30

Eggs produced in 1879: 200

Produce during the year ending June 1, 1880

Barley: 5 acres, 25 bushels

Indian Corn: 45 acres, 1200 bushels Sweet Potatoes: 1 acre, 25 bushels

Orchards – 1879

Apple: 1 acre, 20 trees

Forest Products

Amount of wood cut in 1879: 20 cords

Value of wood products sold or consumed: 140

²⁹ Alma Township was subdivided into Farmer Township and others in 1873.

Name of Property

Wabaunsee County, Kansas
County and State

9. Major Bibliographical References

Bibliography (Cite the books, articles, and other sources used in preparing this form.)

Alma Enterprise, 10 August 1928 and 7 September 1928.

Alma Signal, 2 June 1894.

Ancestry.com. Selected U.S. Federal Census Non-Population Schedules, 1850-1880 [database on-line]. Provo, UT, USA: Ancestry.com Operations, Inc., 2010.

Barr, Elizabeth N. Wabaunsee County Folks 1907: Business Directory and History of Wabaunsee County. Topeka, KS: Kansas Directory Co., 1907.

Carman, J. Neale. "Continental Europeans in Rural Kansas, 1854-1861," in *Territorial Kansas: Studies Commemorating the Centennial*. Lawrence, KS: University of Kansas Publications, Social Science Studies, 1954.

Cutler, William. History of the State of Kansas. Chicago: Andreas Publishing Co., 1883.

Davis, Christy, and Brenda Spencer. *Historic Agriculture-Related Resources of Kansas* National Register Multiple Property Documentation Form. Topeka, KS: 2007.

Downey-McPeak, Agnes M. Should It Be Told. Privately printed, n.d.

Edwards, Linnie Baker. Alma: And Shire Town of Wabaunsee County, Kansas; Its First Fifty Years, 1855-1905, Master's Thesis, Kansas State College, Manhattan, 1956.

Eskridge Star, June 1894.

Fairfield, S. M. "Henry Schmitz' Capital of Wabaunsee County." In Alma Enterprise. October 13, 1911.

Hale, Edward Everett. Kanzas and Nebraska. Boston: Phillips, Sampson and Company. New York: J.C. Derby, 1854.

Medary, S. A. Private Laws of the Territory of Kansas: Cities, Towns, and Villages, Chapter XXXVI, February 27, 1860.

Padgett, Rev. Stanley D. A Peter Thoes History and the 1st Alma. Personal Research Files, August 2011.

Padgett, Rev. Stanley D. "Contest for 'The Alma." In Wabaunsee County Historical Society newsletter (Third Quarter, 2011): 2-6.

Padgett, Rev. Stanley D. "Contest for 'The Alma." In Wabaunsee County Signal-Enterprise. 18 April 2013.

Palenke, Louis. "Reminiscences of the Mill Creek Settlement." In Alma Signal. September 27, 28 & 29, 1929.

Parkman, Francis. The Oregon Trail: Sketches of Prairie and Rocky Mountain Life. New York, 2003.

Rydjord, John. Kansas Place-Names. Norman: University of Oklahoma Press, 1972.

Shortridge, James. *Peopling the Plains: Who Settled Where in Frontier Kansas*. Lawrence: University Press of Kansas, 1995.

Thomson, Matt. Early History of Wabaunsee County, Kansas, With Stories of Pioneer Days... Alma, KS, 1901.

Topeka Journal, 27 November 1942.

Turk, Eleanor L. "Germans in Kansas: Review Essay." In Kansas History 28 (Spring 2005): 44-71.

United	States	Department	of	the	Interior
NPS F	orm 10	-900			

National Park Service / National Register of Historic Places Registration Form OMB No. 1024-0018

Thoes, Peter, Barn	
Name of Property	

Wabaunsee County, Kansas
County and State

Wabaunsee County Historical Society. "New Branches from Old Trees": A New History of Wabaunsee County. Alma, KS: circa 1975.

Wabaunsee County Historical Society. Stories of the Past: The Third Edition of Wabaunsee County History. Alma, KS: 2000.

Previous documenta	tion on file (NPS):		Primary location of	additional data:
	preliminary determination of individual listing (36 CFR 67 has beenx_State Historic Preservation Office			reservation Office
requested)		Other State age		
	n the National Register		Federal agency	
	ined eligible by the National Regi	ster	Local governme	ent
	onal Historic Landmark		University	
	ric American Buildings Survey #		_x_Other	
	ric American Engineering Record		Name of repository:	Wabaunsee County Historical Society
recorded by Histo	ric American Landscape Survey #	<u> </u>		
Historic Resources	s Survey Number (if assign	ed): _N/A		
10. Geographica	l Data			
	Less than one acre ongitude coordinates OR coordinates on a continuation		s.	
(i lace additional c	oordinates on a continuation	ni page.)		
Latitude/Longitue Datum if other that (enter coordinates				
1 38.966510	-96.256750	3		
Latitude:	Longitude:	Latitude	Longitude	9:
THERE MAD	and a series			een.
2		4		
Latitude:	Longitude:	Latitude:	Longitude) :

Verbal Boundary Description (describe the boundaries of the property)

The barn is on a tract of land in the Northwest Quarter of Section 36, Township 12 South, Range 10 East of the Sixth Principal Meridian, Wabaunsee County, Kansas described as follows:

Beginning at a point that is S 89°39'02" E 1329.11 feet and S 00°20'58" W1620.87 feet from the Northwest Corner of the Northwest Quarter of said Section 36, being Corner 1 marked by a ½" rebar; thence S 39°16'51" W 170.11 feet to Corner 2, marked by a ½" rebar; thence N 47°43'35" W 58.51 feet to Corner 3, marked by a ½" rebar; thence N 37°57'14" E 167.32 feet to Corner 4, marked by a ½" rebar; thence S 50°30'59" E 62.31 feet to the point of beginning, containing 10,180 square feet.

Boundary Justification (explain why the boundaries were selected)

The boundary includes the barn, the land on which it sits and a 20-foot perimeter, as described above. This small portion of the farmstead includes the building with the greatest integrity that is associated with Peter Thoes and the Thoes family's agricultural business.

National Park Service / National Register of Historic Places Registration Form OMB No. 1024-0018

Thoes, Peter, Barn	
Name of Property	

Wabaunsee County, Kansas
County and State

11. Form Prepared By	
name/title Reverend Stanley Padgett, Sarah Martin & Matthew Holtkar	mp
organization	date
street & number 1450 Meadow Run Drive	telephone
city or town Prosper	state Texas zip code 75078
e-mail	
Property Owner: (complete this item at the request of the SHPO or FPO)	
name Martha Ross	
street & number 2 Muirfield Court	telephone
city or town Trophy Club	state Texas zip code 76262
Paperwork Reduction Act Statement: This information is being collected for application properties for listing or determine eligibility for listing, to list properties, and to amend exist benefit in accordance with the National Historic Preservation Act, as amended (16 U.S.C.	sting listings. Response to this request is required to obtain a .460 et seq.).
Estimated Burden Statement : Public reporting burden for this form is estimated to aver instructions, gathering and maintaining data, and completing and reviewing the form. Direction this form to the Office of Planning and Performance Management. U.S. Dept. of the Interior	ect comments regarding this burden estimate or any aspect of
Additional Documentation	
Submit the following items with the completed form:	
Photographs Submit clear and descriptive photographs. The size of each digital is 300 ppi (pixels per inch) or larger. Key all photographs to a sketch in numbered and that number must correspond to the photograph num the photographer, photo date, etc. may be listed once on the photograph.	map or aerial map. Each photograph must be observed on the photo log. For simplicity, the name of
Photograph Log	

Name of Property:	Thoes, Peter, Barn				
City or Vicinity:	Alma, Farmer Township			_	
County: Wabauns	see	State:	KS	I.	
Photographer:	Sarah Martin				
Date Photographed:	17 May 2012				

Description of Photograph(s) and number, include description of view indicating direction of camera:

1 of 11: Overall view of barn's south elevation and barn yard, camera facing NE

2 of 11: South elevation of big barn, camera facing N

3 of 11: North elevation of small barn, camera facing S 4 of 11: North elevation of big barn, camera facing SW

National Park Service / National Register of Historic Places Registration Form OMB No. 1024-0018

Thoes, Peter, Barn

Name of Property

Wabaunsee County, Kansas

County and State

5 of 11: East elevation of big barn, note foundation of section that is gone in foreground, camera facing W

6 of 11: West elevation of both big and small barns, camera facing E

7 of 11: Interior, basement level, camera facing W
8 of 11: Interior basement level, camera facing SW
9 of 11: Interior, staircase up to loft, facing N
10 of 11: Interior, close-up of wood structure

11 of 11: Interior, loft space, facing S

Figures

Include GIS maps, figures, scanned images below.


Thoes, Peter, Barn Name of Property Wabaunsee County, Kansas County and State

Figure 1: Aerial Image



Google.com (2013) Thoes, Peter, Barn Farmer Township, Wabaunsee County, Kansas Latitude / Longitude: 38.966510 / -96.25675 Thoes, Peter, Barn Name of Property Wabaunsee County, Kansas County and State

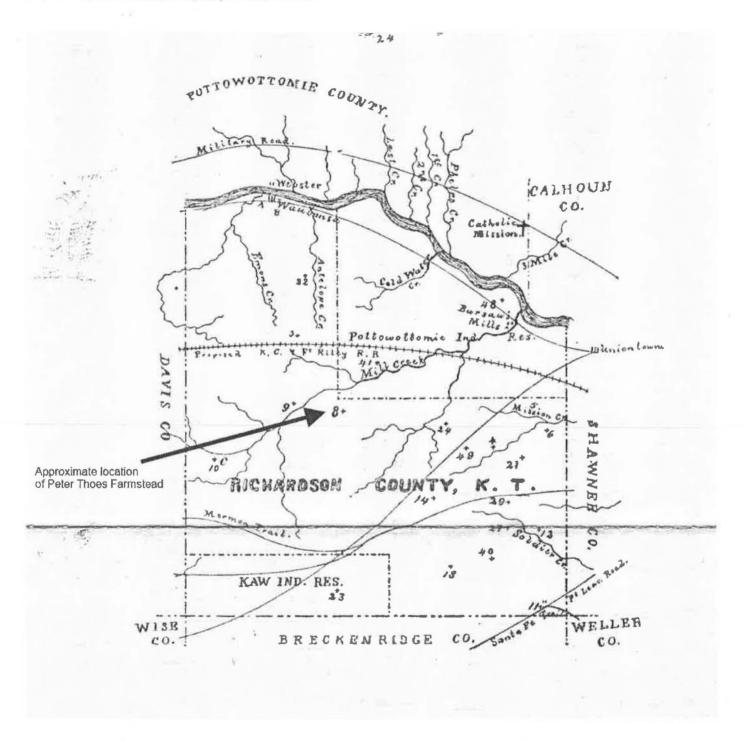
Figure 2: Contextual Map



Google.com (2013) Thoes, Peter, Barn Farmer Township, Wabaunsee County, Kansas Latitude / Longitude: 38.966510 / -96.25675

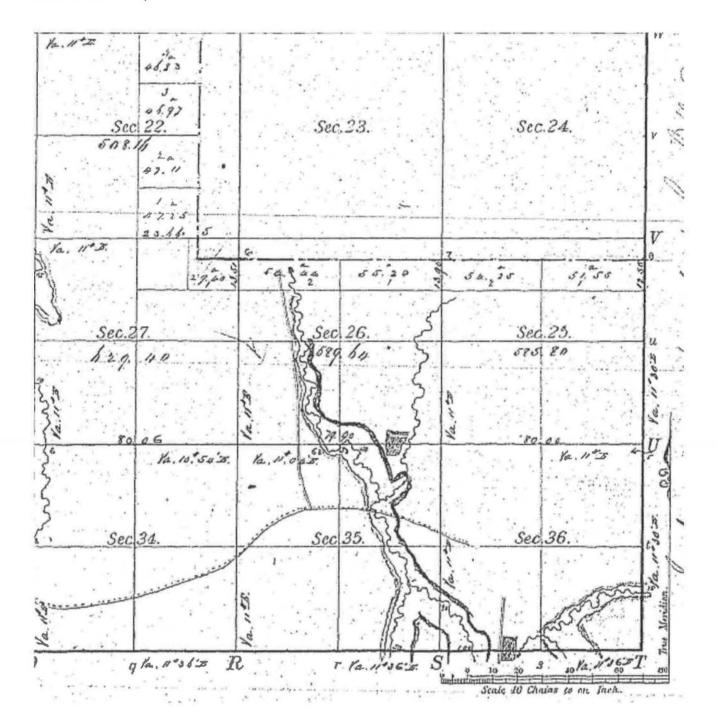
Name of Property

Figure 3: 1855 Map of Richardson County (now Wabaunsee County), showing approximate location of Peter Thoes Farmstead in relation to Pottawatomie reservation, Uniontown, and Santa Fe Trail. Accessed online at: http://www.kansasmemory.org/item/221049.



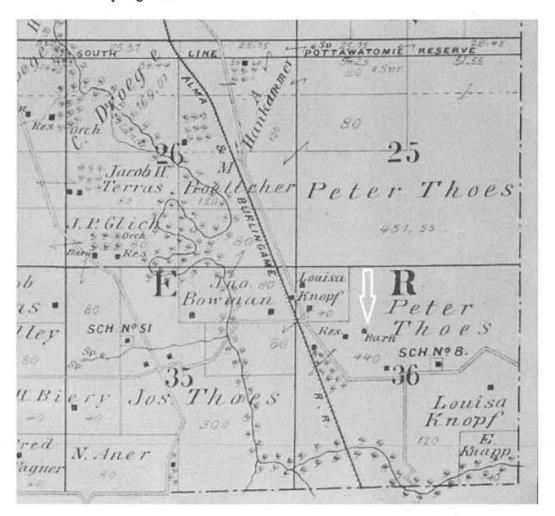
Thoes, Peter, Barn Name of Property

Figure 4: 1858 General Land Office map showing Section 36, where Peter Thoes settled. He later built his barn in the NW quarter of Section 36.



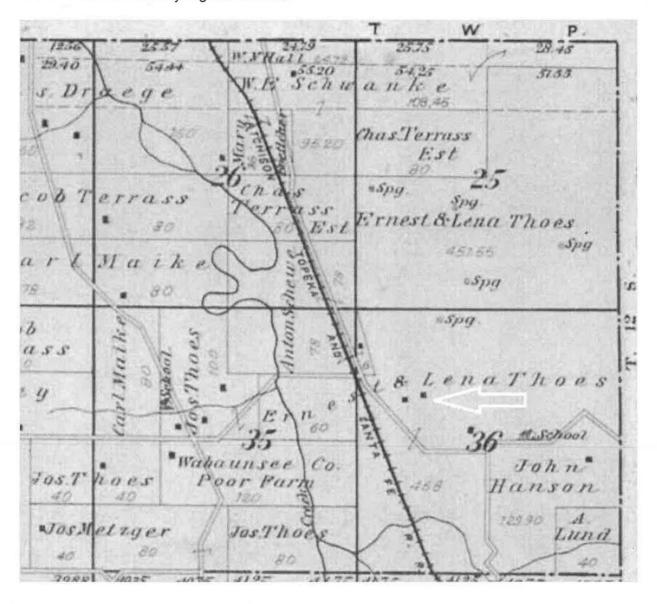
Name of Property

Figure 5: Atlas of Wabaunsee County, Kansas (Chicago: Gillen and Davy, 1885), 21. Accessed online at kansasmemory.org/item/224006.



Name of Property

Figure 6: Standard Atlas of Wabaunsee County, Kansas (Chicago: Geo. A. Ogle, 1902), 42. Accessed online at kansasmemory.org/item/209398

























UNITED STATES DEPARTMENT OF THE INTERIOR NATIONAL PARK SERVICE

NATIONAL REGISTER OF HISTORIC PLACES EVALUATION/RETURN SHEET

REQUESTED ACTION: NOMINATION
PROPERTY Thoes, Peter, Barn NAME:
MULTIPLE Agriculture-Related Resources of Kansas MPS NAME:
STATE & COUNTY: KANSAS, Wabaunsee
DATE RECEIVED: 9/13/13 DATE OF PENDING LIST: 9/26/13 DATE OF 16TH DAY: 10/11/13 DATE OF 45TH DAY: 10/30/13 DATE OF WEEKLY LIST:
REFERENCE NUMBER: 13000856
REASONS FOR REVIEW:
APPEAL: N DATA PROBLEM: N LANDSCAPE: N LESS THAN 50 YEARS: N OTHER: N PDIL: N PERIOD: N PROGRAM UNAPPROVED: N REQUEST: N SAMPLE: N SLR DRAFT: N NATIONAL: N
COMMENT WAIVER: N
ACCEPTRETURNREJECT10.30.13DATE
ABSTRACT/SUMMARY COMMENTS:
Entered 14.
The National Regisser
of Historic Places
RECOM./CRITERIA
REVIEWER DISCIPLINE
TELEPHONEDATE
DOCUMENTATION see attached comments Y/N see attached SLR Y/N
If a nomination is returned to the reminating authority the
If a nomination is returned to the nominating authority, the nomination is no longer under consideration by the NPS.

NATIONAL PARK SERVICE

September 10, 2013

Carol Shull
National Register of Historic Places
National Park Service
1201 Eye Street, N. W.
8th Floor (MS 2280)
Washington, DC 20005

Dear Ms. Shull:

We are pleased to submit for your consideration the following National Register documents:

- El Dorado Downtown Historic District Butler County (new nomination)
 - Enclosed: Signed cover page, photographs, 2 disks with nomination, GIS, and photo files
 - The enclosed disk #1 contains the true and correct copy of the nomination.
- Peter Thoes Barn Wabaunsee County (new nomination)
 - o Enclosed: Signed nomination, 2 disks with nomination, GIS, and photo files
 - o The enclosed disk #1 contains the true and correct copy of the nomination.

Please do not hesitate to contact me if you have any questions. I may be reached at 785-272-8681 ext. 216 or smartin@kshs.org.

Sincerely yours,

Sarah J. Martin

National Register Coordinator

Enclosures