Form 10-300 (Dec. 1968)	UNITED STATE NA	S DEPARTMEN		INTERIOR	2	STAT					
н	ATIONAL REC	GISTER OF RY - NOMIN			NY REC	12192	Misso Green For NP	le	ONLY	•	
(Type all entries	s – complete	annlical	ble sectio	AUG-		TRY NUN		DA		
1. NAME	1)pe un ennie	- complete	apprica	secure	O NAT	FIONA 69-	10-24-	-0044	10/1	1/69	1
COMMON:	Ant	Nathan			REG REG	aiste /	./				
		Boone Hous	e		(is)	A.S.	1				
AND/OR HIS	TORIC:		GATA.		15	TIE			11-141.1-		
						-					
2. LOCATION											
STREET AN	an azartera zarazen ez			W.							
CITY OR TO	<u>1 3/4 m</u>	iles north	n of As	sh Grove	e on State	e Highway	V				
		9 - Towns	hin 20	M Por	nge Olu						
STATE	Decitor	2 - 10WIE		CODE	COUNTY:				co	DE	
	Missour	i 6560L		24	Gre	ene			07		
3. CLASSIFICA											
	TEGORY		OWNE	RSHIP		STAT	US	- 2430 (B32)	ESSIBL		
(Ch	eck One)								IE PUB	LIC	
District] Building 🔀			lic Acquisit	· · · · · ·	Occupied		Yes:			
Site	Structure	in the second	22	n Process Being Consi	idered 🗌	Unoccupied	53		tricted estricted		
ОЫ	ect	bom		being cons		Preservation in progr		No:	sincred		
-											
	E (Check One or M	lore as Appropri	ate)								
2.00 00 000 00					_			-		-	
Agricultural	Governm		Park	Dogidanaa		ansportation		Comme		تع ع	
Agricultural Commercial	Governm Industri	al 🗌	Private	Residence	Ot Ot	ansportation ther (Specify)			ents in u		
Agricultural	Governm Industri Military	al 🗌		IS		2000/00/00/00/00/00/00/00/00/00/00/00/00					
Agricultural Commercial Educational Entertainmen	Governm Governm Military t Museum	al 🗌	Private Religiou	IS		2000/00/00/00/00/00/00/00/00/00/00/00/00					
Agricultural Commercial Educational	Governm Governm Military t Museum PROPERTY	al	Private Religiou	IS		2000/00/00/00/00/00/00/00/00/00/00/00/00					a second and
Agricultural Commercial Educational Entertainmen 4. OWNER OF I	Governm Governm Military t Museum PROPERTY ME: CO-OWNE	al	Private Religiou Scientifi	IS		2000/00/00/00/00/00/00/00/00/00/00/00/00					
Agricultural Commercial Educational Entertainmen 4. OWNER OF I	Governm Governm Industri Military t Museum PROPERTY ME: CO-OWNE: 1. Mr.	al rs: H. Ray Ga	Private Religiou Scientifi	IS		2000/00/00/00/00/00/00/00/00/00/00/00/00					
Agricultural Commercial Educational Entertainmen 4. OWNER OF 1 OWNERS NA STREET AND	Governm Governm Industri Military t Museum PROPERTY ME: CO-OWNE L. Mr. DNUMBER: Rur	al 🗌	Private Religiou Scientifi	IS		2000/00/00/00/00/00/00/00/00/00/00/00/00			in u		
Agricultural Commercial Educational Entertainmen 4. OWNER OF 1	Governm Governm Industri Military t Museum PROPERTY ME: CO-OWNE: <u>1. Mr.</u> D NUMBER: Rur	al rs: H. Ray Ga al Route	Private Religiou Scientifi	IS		her (Specify)		not	in u		
Agricultural Commercial Educational Entertainmen 4. OWNER OF 1 OWNERS NA STREET AND CITY OR TO	Governm Governm Industri Military t Museum PROPERTY ME: CO-OWNE: I. Mr. D NUMBER: Rur NN: Ash	al rs: H. Ray Ga al Route Grove	Private Religiou Scientifi	IS		2000/00/00/00/00/00/00/00/00/00/00/00/00		not	in u		
Agricultural Commercial Educational Entertainmen 4. OWNER OF 1 OWNERS NA STREET AND CITY OR TO 5. LOCATION 0	Governm Governm Industri Military t Museum PROPERTY ME: CO-OWNE: <u>1. Mr.</u> D NUMBER: Rur	al rs: H. Ray Ga al Route Grove Grove	Private Religiou Scientifi	IS	Ot	her (Specify)		not	in u		
Agricultural Commercial Educational Entertainmen 4. OWNER OF 1 OWNERS NA STREET AND CITY OR TO 5. LOCATION 0	Governm Governm Industri Military ME: CO-OWNE: CO-OWNE: Rur WN: Ash OF LEGAL DESC	al rs: H. Ray Ga al Route Grove Grove CRIPTION DEEDS. ETC:	Private Religiou Scientifi			her (Specify) Missouri	6560	not.	in u		
Agricultural Commercial Educational Entertainmen 4. OWNER OF 1 OWNERS NA STREET AND CITY OR TO 5. LOCATION 0	Governm Governm Governm Governm Military ME: CO-OWNE: CO-	al rs: H. Ray Ga al Route Grove Grove	Private Religiou Scientifi			her (Specify) Missouri	6560	not.	in u		
Agricultural Commercial Educational Entertainmen 4. OWNER OF 1 OWNERS NA STREET AND CITY OR TOU 5. LOCATION 0 COURTHOUS STREET AND	Governm Governm Industri Military t Museum PROPERTY ME: CO-OWNE I. Mr. DNUMBER: Rur WN: Ash OF LEGAL DESC E, REGISTRY OF T Office DNUMBER:	al rs: H. Ray Ga al Route Grove Grove CRIPTION DEEDS. ETC:	Private Religiou Scientifi		STATE:	her (Specify) Missouri	6560	not.	in 11		
Agricultural Commercial Educational Entertainmen 4. OWNER OF 1 OWNERS NA STREET AND CITY OR TO 5. LOCATION 6 COURTHOUS	Governm Governm Industri Military t Museum PROPERTY ME: CO-OWNE: <u>1. Mr.</u> DNUMBER: <u>Rur</u> WN: <u>Ash</u> Offlegal Desc E, registry of the Office DNUMBER: WN:	al rs: H. Ray Ga al Route Grove Grove CRIPTION DEEDS. ETC: of Records	Private Religiou Scientifi		STATE:	Missouri unty Cour		not.	in v code 24	Missouri	
Agricultural Commercial Educational Entertainmen 4. OWNER OF I OWNERS NA STREET AND CITY OR TOU STREET AND CITY OR TOU	Governm Governm Governm Governm Governm Kalitary t Mailitary t Mailitary t Mailitary t Co-owne: Co-own	al rs: H. Ray Ga al Route Grove Grove CRIPTION DEEDS. ETC: of Records ield	Private Religiou Scientifi Lyer	ic Deeds, (STATE:	her (Specify) Missouri	6560	not.	in 11	Missouri	
Agricultural Commercial Educational Entertainmen 4. OWNER OF I OWNERS NA STREET AND CITY OR TO COURTHOUS STREET AND CITY OR TO APPROXIMA	Governm Governm Governm Governm Governm Nilitary t Military t Museum PROPERTY ME: CO-OWNE CO-O	al rs: H. Ray Ga al Route Grov	Private Religiou Scientifi Lyer er of I	ic Deeds, (STATE:	Missouri unty Cour		not.	code 24	Missouri	
Agricultural Commercial Educational Entertainmen 4. OWNER OF I OWNERS NA STREET AND CITY OR TO COURTHOUS STREET AND CITY OR TO APPROXIMA	Governm Governm Industri Military ME: CO-OWNE: CO-OWNE: CO-OWNE: NN: Constant of the second of the s	al rs: H. Ray Ga al Route Grov	Private Religiou Scientifi Lyer er of I	ic Deeds, (STATE:	Missouri unty Cour		not.	code 24		
Agricultural Commercial Educational Entertainmen 4. OWNER OF 1 OWNERS NA STREET AND CITY OR TOU STREET AND CITY OR TOU APPROXIMA 6. REPRESENT	Governm Governm Industri Military t Museum PROPERTY ME: CO-OWNE I. Mr. DNUMBER: NUMBER: NUMBER: MN: Springf TE ACREAGE OF ATION IN EXIST JRVEY:	al rs: H. Ray Ga al Route Grove RIPTION DEEDS. ETC: of Records ield NOMINATED PF ING SURVEYS	Private Religiou Scientifi Lyer er of I	ic Deeds, (: 52	STATE:	Missouri unty Cour		not.	code 24	Missouri	
Agricultural Commercial Educational Entertainmen 4. OWNER OF 1 OWNERS NA STREET AND CITY OR TOU STREET AND CITY OR TOU APPROXIMA 6. REPRESENT	Governm Governm Industri Military t Museum PROPERTY ME: CO-OWNE I. Mr. PROPERTY ME: CO-OWNE I. Mr. PROPERTY ME: CO-OWNE RUT ME: CO-OWNE NUMBER: NUMBER: MN: Springf TE ACREAGE OF F ATION IN EXIST JRVEY: Missour	al rs: H. Ray Ga al Route Grove Grove RIPTION DEEDS. ETC: of Records ield NOMINATED PF ING SURVEYS i Historic	Private Religiou Scientifi Ayer er of I ROPERTY S	ic Deeds, (: 52	STATE:	Missouri Missouri Missouri	65803	not.	in 12 CODE 24 CODE 24	Missouri	
Agricultural Commercial Educational Entertainmen 4. OWNER OF 1 OWNERS NA STREET AND CITY OR TOU 5. LOCATION 0 COURTHOUS STREET AND CITY OR TOU APPROXIMA 6. REPRESENT TITLE OF SU	Governm Governm Governm Governm Governm Governm Frederation Governm Go	al rs: H. Ray Ga al Route Grove	Private Religiou Scientifi Ayer er of I ROPERTY S	Deeds, (52 5 Catal	STATE: STATE: Greene Co STATE	Missouri Missouri Missouri	65803	not.	in 12 CODE 24 CODE 24	Missouri	
Agricultural Commercial Educational Entertainmen 4. OWNER OF I OWNERS NA STREET AND CITY OR TO COURTHOUS STREET AND CITY OR TO APPROXIMA 6. REPRESENT TITLE OF SU DATE OF SU DEPOSITOR	Governm Governm Governm Governm Governm Military t Military t Museum PROPERTY ME: CO-OWNE CO-O	al rs: H. Ray Ga al Route Grove	Private Religiou Scientifi Lyer er of I ROPERTY S S Sites F	ic Deeds, (÷ 52 s Catal. ederol □	Greene Co	Missouri Missouri Missouri	65803	not.	in 12 CODE 24 CODE 24	Missouri	
Agricultural Commercial Educational Entertainmen 4. OWNER OF 1 OWNERS NA STREET AND CITY OR TOU 5. LOCATION 0 COURTHOUS STREET AND CITY OR TOU APPROXIMA 6. REPRESENT TITLE OF SU	Governm Governm Industri Military t Museum PROPERTY ME: CO-OWNE I. Mr. PROPERTY ME: CO-OWNE I. Mr. PROPERTY MISSOUR CO-OWNE RUT MISSOUR ASh OF LEGAL DESC E. REGISTRY OF T Office D NUMBER: MISSOUR ATION IN EXIST JRVEY: MISSOUR RVEY: 1963 CFOR SURVEY RE State H D NUMBER:	al rs: H. Ray Ga al Route Grove	Private Religiou Scientifi Ayer er of I ROPERTY S Societ	is ic Deeds, (÷ 52 s Catal. ederol □ ty of M	Ogue State 2 issouri	Missouri Missouri Missouri	65803	not.	in 12 CODE 24 CODE 24	Missouri	
Agricultural Commercial Educational Entertainmen 4. OWNER OF I OWNERS NA STREET ANI CITY OR TOU 5. LOCATION O COURTHOUS STREET ANI CITY OR TOU APPROXIMA 6. REPRESENT TITLE OF SU DATE OF SU DEPOSITORY STREET ANI	Governm Governm Industri Military t Museum PROPERTY ME: CO-OWNE I. Mr. PROPERTY ME: CO-OWNE I. Mr. PROPERTY NUMBER: NUMBER: MN: Springf TE ACREAGE OF ATION IN EXIST JRVEY: MISSOUR RVEY: 1963 (FOR SURVEY RE State H D NUMBER: Corner,	al rs: H. Ray Ga al Route Grove	Private Religiou Scientifi Ayer er of I ROPERTY S Societ	is ic Deeds, (÷ 52 s Catal. ederol □ ty of M	Creene Co STATE: Greene Co State Stote	Missouri Missouri Missouri	65803	not.	in 12 CODE 214 CODE 214	Missouri	
Agricultural Commercial Educational Entertainmen 4. OWNER OF F OWNERS NA STREET AND CITY OR TOU STREET AND CITY OR TOU STREET AND CITY OR TOU APPROXIMA 6. REPRESENT TITLE OF SU DATE OF SU DEPOSITORY	Governm Governm Industri Military t Museum PROPERTY ME: CO-OWNE I. Mr. PROPERTY ME: CO-OWNE I. Mr. PROPERTY NUMBER: NUMBER: MN: Springf TE ACREAGE OF ATION IN EXIST JRVEY: MISSOUR RVEY: 1963 (FOR SURVEY RE State H D NUMBER: Corner,	al rs: H. Ray Ga al Route Grove Historic Historical Hitt and	Private Religiou Scientifi Ayer er of I ROPERTY S Societ	is ic Deeds, (÷ 52 s Catal. ederol □ ty of M	STATE: STATE: Greene Co STATE Store Z issouri S STATE:	Missouri Missouri Missouri	65803	not.	in 12 CODE 24 CODE 24	Missouri	EN INT NUMBER DATE

Eacelient Goed Fait Detended Weins Unexpected INTEGRITY Alseed (Check One) (Check One) (Check One) INTEGRITY Alseed Undersed Moved Original Size Z SCRIBET THE PRESENT AND ORIGINAL ((Uknown) PHYSICAL APPEARANCE The Nathan Boone House is a one and one-half story "Classic" saddle-bag pionser log house, built in 1837. This house is of the type constructed on the east coast from Virginia and North Carolina, west through Kentucky and Tennessee to the Ozark area of Missouri and Arkanasa. (Buford L. Pickens in a letter to Dr. Richard S. Brownlee, Director of the State Historical Society of Missouri, December 16, 1963.) The facade (west wall) is approximately 55 feet in length. It is symmetrical with two windows on either side of the central doorway. The hand-hewn oak log walls rest on a stone foundation./ Portions of the foundation visible on the north, east and south sides have been faced with cement. The log structure is visible, however, on the rear porch where the wall is exposed above the eave line of the leant-to orof. All of the structural timbers appear to be original with the exception of a 10 to 13 foot section of replaced roof rafters on the west slope of the roof. (Buford L. Pickens in a letter to Dr. Richard S. Brownlee, December 16, 1963.) Current roofing is wood shingle exposed on the west (front) slope, and covered with sheet metal on the east. The deteriorated condition of the underlying structure of the roof is evidenced by its sagging between the rafters.	CONDITION	(Check One)
INTEGRITY Altered Unable of the second the second of the		
 SERIEE THE PRESENT AND ONIGINAL (If known) PHYSICAL APPERAANCE The Nathan Boone House is a one and one-half story "Classic" saddle-bag pioneer log house, built in 1037. This house is of the type constructed on the east coast from Virginia and North Carolina, west through Kentucky and Tennesse to the Ozark area of Missouri and Arkansas. (Buford L. Pickens in a letter to Dr. Richard S. Brownlee, Director of the State Historical Society of Missouri, December 16, 1963.) The facade (west wall) is approximately 55 feet in length. It is symmetrical with two windows on either side of the central doorway. The hand-hewn oak log walls rest on a stone foundation./ Portions of the foundation visible on the north, east and south sides have been faced with cement. The logs have been sheathed in two layers of weatherboarding. The log structure is visible, however, on the rear porch where the wall is exposed above the eave line of the lean-to roof. All of the structural timbers appear to be original with the exception of a 10 to 13 foot section of replaced roof rafters on the west slope of the roof. (Buford L. Pickens in a letter to Dr. Richard S. Brownlee, December 16, 1963.) Current roofing is wood shingle exposed on the west (front) slope, and covered with sheet metal on the east. The detriorated condition of the underlying structure? Two large chimneys of rough-cut, locally quarried stone are centered on the exterior of the north and south gable end walls. Of these, the north chimney appears to be in good condition with base, stepped shoulders and stack intact. The south chimney has lost its stack; the opening has been capped with concrete. Mortar used in the chimney construction is sandy-colored and frime-grained with pebble inclusions l/16th of an inch or less in diameter. A porch on the rear (east) side of the house, originally open, has been spartitioned. The southern 2/3 of the length of the porch has been screened in; the northern 1/3 of the porch	INTEGRITY	
 The Nathan Boone House is a one and one-half story "Classic" saddle-bag pioneer log house, built in 1837. This house is of the type constructed on the east coast from Virginia and North Carolina, west through Kentucky and Tennessee to the Ozark area of Missouri and Arkansas. (Buford L. Pickens in a letter to Dr. Richard S. Brownlee, Director of the State Historical Society of Missouri, December 16, 1963.) The facade (west wall) is approximately 55 feet in length. It is symmetrical with two windows on either side of the central doorway. The hand-hewn oak log walls rest on a stone foundation./ Portions of the foundation visible on the north, east and south sides have been faced with cement. The logs have been sheathed in two layers of weatherboarding. The log structure is visible, however, on the rear porch where the wall is exposed above the eave line of the lean-to roof. All of the structural timbers appear to be original with the exception of a 10 to 13 foot section of replaced roof rafters on the west Supe of the roof. (Buford L. Pickens in a letter to Dr. Richard S. Brownlee, December 16, 1963.) Current roofing is wood shingle exposed on the west (front) slope, and covered with sheet metal on the east. The deteriorated condition of the underlying structure of the roof is evidenced by its sagging between the rafters. Two large chimmeys of rough-cut, locally quarried stone are centered on the exterior of the north and south gable end walls. Of these, the north chimmey appears to be in good condition with base, stepped shoulders and stack intact. The south chimmey has lost its stack; the opening has been capped with concrete. Mortar used in the chimmey construction is andy-colored and fine-grained with pebble inclusions 1/16th of an inch or less in diameter. A porch on the rear (east) side of the house, originally open, has been partitioned. The southern 1/3 of the porch is enclosed by wood frame walls to accommodate a kitchen and half-bathroom.<td>SCRIBE THE P</td><td></td>	SCRIBE THE P	
 saddle-bag pioneer log house, built in 1837. This house is of the type constructed on the east coast from Virginia and North Carolina, west through Kentucky and Tennessee to the Ozark area of Missouri And Arkansas. (Buford L. Pickens in a letter to Dr. Richard S. Brownlee, Director of the State Historical Society of Missouri, December 16, 1963.) The facade (west wall) is approximately 55 feet in length. It is symmetrical with two windows on either side of the central doorway. The hand-hewn oak log walls rest on a stone foundation./ Portions of the foundation visible on the north, east and south sides have been faced with cement. The logs have been sheathed in two layers of weatherboarding. The log structure is visible, however, on the rear porch where the wall is exposed above the eave line of the lean-to roof. All of the structural timbers appear to be original with the exception of a 10 to 13 foot section of replaced roof rafters on the west slope of the roof. (Buford L. Pickens in a letter to Dr. Richard S. Brownlee, December 16, 1963.) Current roofing is wood shingle exposed on the west (front) slope, and covered with sheet metal on the east. The deteriorated condition of the underlying structure of the roof is evidenced by its sagging between the rafters. Two large chimneys of rough-cut, locally quarried stone are centered on the exterior of the north and south gable end walls. Of these, the north chimney appears to be in good condition with base, stepped shoulders and stack intact. The south chimney has lost its stack; the opening has been capped with concrete. Mortar used in the chimmey construction is sandy-colored and fine-grained with pebble inclusions 1/16th of an inch or less in diameter. A porch on the rear (east) side of the house, originally open, has been screened in; the northern 1/3 of the length of the porch has been screened in; the northern 1/3 of the porch is enclosed by wood frame walls to accommodate a kitchen and half-bathro	SCRIBE THE P	RESERT AND ORIGINAL (II MISSIL) FRIDICAL AFFEARANCE
 symmetrical with two windows on either side of the central doorway. The hand-hewn oak log walls rest on a stone foundation./ Portions of the foundation visible on the north, east and south sides have been faced with cement. The logs have been sheathed in two layers of weatherboarding. The log structure is visible, however, on the rear porch where the wall is exposed above the eave line of the lean-to roof. All of the structural timbers appear to be original with the exception of a 10 to 13 foot section of replaced roof rafters on the west slope of the roof. (Buford L. Pickens in a letter to Dr. Richard S. Brownlee, December 16, 1963.) Current roofing is wood shingle exposed on the west (front) slope, and covered with sheet metal on the east. The deteriorated condition of the underlying structure of the roof is evidenced by its sagging between the rafters. Two large chimneys of rough-cut, locally quarried stone are centered on the exterior of the north and south gable end walls. Of these, the north chimney appears to be in good condition with base, stepped shoulders and stack intact. The south chimney has lost its stack; the opening has been capped with concrete. Mortar used in the chimney construction is sandy-colored and fine-grained with pebble inclusions 1/16th of an inch or less in diameter. A porch on the rear (east) side of the house, originally open, has been partitioned. The southern 1/3 of the porch is enclosed by wood frame walls to accommodate a kitchen and half-bathroom. The window and door openings on the exterior are all simply framed in wood. The four windows symmetrically placed on the facade contain double-hung four over four light sash. Two windows on the east wall of the kitchen addition are also double-hung with six 	sadd] the t Caro] of Mi Dr. H	e-bag pioneer log house, built in 1837. This house is of ype constructed on the east coast from Virginia and North ina, west through Kentucky and Tennessee to the Ozark area ssouri and Arkansas. (Buford L. Pickens in a letter to ichard S. Brownlee, Director of the State Historical Society
 of the foundation visible on the north, east and south sides have been faced with cement. The logs have been sheathed in two layers of weatherboarding. The log structure is visible, however, on the rear porch where the wall is exposed above the eave line of the lean-to roof. All of the structural timbers appear to be original with the exception of a 10 to 13 foot section of replaced roof rafters on the west slope of the roof. (Buford L. Pickens in a letter to Dr. Richard S. Brownlee, December 16, 1963.) Current roofing is wood shingle exposed on the west (front) slope, and covered with sheet metal on the east. The deteriorated condition of the underlying structure of the roof is evidenced by its sagging between the rafters. Two large chimneys of rough-cut, locally quarried stone are centered on the exterior of the north and south gable end walls. Of these, the north chimmey appears to be in good condition with base, stepped shoulders and stack intact. The south chimmey has lost its stack; the opening has been capped with concrete. Mortar used in the chimmey construction is sandy-colored and fine-grained with pebble inclusions 1/16th of an inch or less in diameter. A porch on the rear (east) side of the house, originally open, has been partitioned. The southern 2/3 of the length of the porch has been screened in; the northern 1/3 of the porch is enclosed by wood frame walls to accommodate a kitchen and half-bathroom. The window and door openings on the exterior are all simply framed in wood. The four windows symmetrically placed on the facade contain double-hung four over four light sash. Two windows on the east wall of the kitchen addition are also double-hung with six 		
 exception of a 10 to 13 foot section of replaced roof rafters on the west slope of the roof. (Buford L. Pickens in a letter to Dr. Richard S. Brownlee, December 16, 1963.) Current roofing is wood shingle exposed on the west (front) slope, and covered with sheet metal on the east. The deteriorated condition of the underlying structure of the roof is evidenced by its sagging between the rafters. Two large chimneys of rough-cut, locally quarried stone are centered on the exterior of the north and south gable end walls. Of these, the north chimney appears to be in good condition with base, stepped shoulders and stack intact. The south chimney has lost its stack; the opening has been capped with concrete. Mortar used in the chimney construction is sandy-colored and fine-grained with pebble inclusions 1/16th of an inch or less in diameter. A porch on the rear (east) side of the house, originally open, has been partitioned. The southern 1/3 of the porch is enclosed by wood frame walls to accommodate a kitchen and half-bathroom. The window and door openings on the exterior are all simply framed in wood. The four windows symmetrically placed on the facade contain double-hung four over four light sash. Two windows on the east wall of the kitchen addition are also double-hung with six 	of th been of we rear	e foundation visible on the north, east and south sides have faced with cement. The logs have been sheathed in two layers atherboarding. The log structure is visible, however, on the porch where the wall is exposed above the eave line of the
 and covered with sheet metal on the east. The deteriorated condition of the underlying structure of the roof is evidenced by its sagging between the rafters. Two large chimneys of rough-cut, locally quarried stone are centered on the exterior of the north and south gable end walls. Of these, the north chimney appears to be in good condition with base, stepped shoulders and stack intact. The south chimney has lost its stack; the opening has been capped with concrete. Mortar used in the chimney construction is sandy-colored and fine-grained with pebble inclusions 1/16th of an inch or less in diameter. A porch on the rear (east) side of the house, originally open, has been screened in; the northern 1/3 of the porch is enclosed by wood frame walls to accommodate a kitchen and half-bathroom. The window and door openings on the exterior are all simply framed in wood. The four windows symmetrically placed on the facade contain double-hung four over four light sash. Two windows on the east wall of the kitchen addition are also double-hung with six 	excep on th	tion of a 10 to 13 foot section of replaced roof rafters e west slope of the roof. (Buford L. Pickens in a letter
on the exterior of the north and south gable end walls. Of these, the north chimney appears to be in good condition with base, stepped shoulders and stack intact. The south chimney has lost its stack; the opening has been capped with concrete. Mortar used in the chimney construction is sandy-colored and fine-grained with pebble inclusions 1/16th of an inch or less in diameter. A porch on the rear (east) side of the house, originally open, has been partitioned. The southern 2/3 of the length of the porch has been screened in; the northern 1/3 of the porch is enclosed by wood frame walls to accommodate a kitchen and half-bathroom. The window and door openings on the exterior are all simply framed in wood. The four windows symmetrically placed on the facade contain double-hung four over four light sash. Two windows on the east wall of the kitchen addition are also double-hung with six	and c ditic	overed with sheet metal on the east. The deteriorated con- n of the underlying structure of the roof is evidenced by
has been partitioned. The southern 2/3 of the length of the porch has been screened in; the northern 1/3 of the porch is enclosed by wood frame walls to accommodate a kitchen and half-bathroom. The window and door openings on the exterior are all simply framed in wood. The four windows symmetrically placed on the facade contain double-hung four over four light sash. Two windows on the east wall of the kitchen addition are also double-hung with six	on th the r shoul the c chimn	e exterior of the north and south gable end walls. Of these, orth chimney appears to be in good condition with base, stepped ders and stack intact. The south chimney has lost its stack; pening has been capped with concrete. Mortar used in the ey construction is sandy-colored and fine-grained with pebble
in wood. The four windows symmetrically placed on the facade contain double-hung four over four light sash. Two windows on the east wall of the kitchen addition are also double-hung with six	has b has b	een partitioned. The southern 2/3 of the length of the porch een screened in; the northern 1/3 of the porch is enclosed
	in wo conta e ast	od. The four windows symmetrically placed on the facade in double-hung four over four light sash. Two windows on the wall of the kitchen addition are also double-hung with six

е.

UNITED STATES DEPARTMENT OF THE INTERIOR NATIONAL PARK SERVICE

NATIONAL REGISTER OF HISTORIC PLACES INVENTORY - NOMINATION FORM

(Continuation Sheet)

STATE	
Missouri	
COUNTY	
Greene	
FOR NPS USE O	NLY
ENTRY NUMBER	DATE
69-10-24-0031	10/1/69

(Number all entries)

NATHAN BOONE HOUSE

4.

2. Mrs. Regena Dixson

P.O. Box 4

Ash Grove, Missouri 65604

Code: 24



Form	10-300a
(Dec.	1968)

(Number all entries)

UNITED STATES DEPARTMENT OF THE INTERIOR NATIONAL PARK SERVICE

NATIONAL REGISTER OF HISTORIC PLACES

INVENTORY - NOMINATION FORM

(Continuation Sheet)

Missouri	
COUNTY	
Greene	
FOR NPS USE ONI	LY
ENTRY NUMBER	DATE
69-10-24-0031 1	0/1/6

	NATHAN BOONE HOUSE		18119110
6.	Missouri State Historical Survey	(state)	AUG 13 1969
	1968		NATIO
	Missouri State Park Board		RECIN
	P.O. Box 176		VIII IN
	1204 Jefferson Building		
	Jefferson City, Missouri 65101		Code: 24

Form 10-300a (Dec. 1968)	UNITED STATES DEPARTMENT OF THE INTERIOR STATE
	NATIONAL REGISTER OF HISTORIC PLACES 91 10 COUNTY
	INVENTORY - NOMINATION FORM
	(Continuation Sheet)
(Number all entr	AUG 10 196969-10-24-0044 10/1/69
(Number all entr	(32) NATICIAN (37)
	NATHAN BOONE HOUSE
7	NATHAN
7.	
	walls and are of the casement type, with six lights in each frame and one frame to each window. Both pairs of attic windows have recently been covered with sheet metal.
	Although the exterior house is devoid of ornamentation, a noteworthy feature appears on the facade. The four major, plate support beams (butts visible) orienting east and west project in a line just below the eaves forming a slight overhang. Each of these beam butts is cased for weather protection.
4	The interior plan of the house is reflected in the symmetry of the facade. Dinside, two generous size rooms, each 21 feet square, flank a central hallway.
	In the north room the original, wood-pegged, wide-plank flooring has been covered with narrow width flooring. The floor level is raised about 3" above original. Flooring in the south room is original.
	Fireplaces in both rooms are stone, and neither is functional. The firebox of the north room fireplace has been reinforced on each side with brick and mortar which extends the length of one brick into the fireplace. The mantles do not date from the construction of the house, and are ante-bellum with mould- ings similar to the door trim. (Buford L. Pickens in a letter to Dr. Richard S. Brownlee, December 16, 1963.) The hearth and firebox of the south room fireplace are in deteriorated condition. This fireplace is presently concealed from view by the addition of a drywall partition extending the width of the room immediately in front of the fireplace from the east to the west wall. Shallow closets have been added to either side of the fireplace.
	The north room fireplace wall has been paneled with knotty- pine of recent date. A stove pipe hole has been cut above the fireplace. The remaining walls in the north and south rooms are plastered and wallpapered.
	Each interior door is made of six upright planks secured by a bevel-edged batten at top and bottom. (See photograph.)

UNITED STATES DEPARTMENT OF THE INTERIOR NATIONAL PARK SERVICE

NATIONAL REGISTER OF HISTORIC PLACES

INVENTORY - NOMINATION FORM

(Continuation Sheet)

STATE	
Missouri	
COUNTY	
Greene	
FOR NPS USE C	NLY
ENTRY NUMBER	DATE
69-10-24-0044	10/1/6

(Number all entries)

NATHAN BOONE HOUSE

7. (continuation sheet #2)

An enclosed corner stairway at the rear (east end) of the central hallway gives access to the second floor loft or attic. The attic is partitioned into two rooms, separated by a narrow hallway, the east end of which has been partitioned. The structural members and partition log walls are exposed in the attic. Interstices are filled with wooden wedges and a coarse-grained mortar which includes pebbles and chopped straw.

Although a high proportion of the original form and material survive in fair condition, the house is deteriorating.

This former homestead is pleasingly situated in a shallow valley between two low, prairie hills, one to the east and one to the west. Ash trees abound on the property. The Nathan Boone family graveyard is approximately 500 yards to the north of the house. Inscriptions on the gravestones are still legible. A slave cemetery is located north of the family plot. Also included on the grounds are a threshing floor and several springs. (Dr. B.B. Lightfoot in a letter to Dr. Richard S. Brownlee, December, 1963.) There are no visible remains of the original outbuildings.



PERIOD	(Check One or M	fore as	Appropriate)				
	Pre-Columbian		16th Centu	iry 🗌	18th Century] 20th Century 🗌	
	15th Century		17th Cente		19th Century		
SPECIF	IC DATE(S) (If A	pplicab	le and Known)	1837	-1856		
REAS	OF SIGNIFICANC	E (Ch	eck One or More as			A.	
	Abor iginal		Education		Political MELE	Urban Planning	
	Prehistoric		Engineering		Religion Phi-	Other (Specify)	23
	Historic		Industry		losophy	Architecture	
	Agriculture		Invention		Science NATIO	first settle	
	Art	X	Landscape		Oculpture PFC	in what is a	
	Commerce		Architecture		Social/Human-	Greene Count	
	Communications		Literature		iterian		
	Conservation		Military		Theater		
			Music		Transportation		
TATEM	ENT OF SIGNIFIC	ANCE	(Include Persona	ges, Dat	es, Evonts, Etc.)		
X	first str the young	uctu: est (res built in of Daniel B	n sout			
4	example i log house	n Mis bui	ssouri of t lt prior to	ie "c] the a	lassic" saddle-b advent of saw mi	as a rare survivir ag type of pioneer 11s. (Buford L. e, December 16, 19	•
	Nathan Bo River Val Olive Van	one d ley l Bibl	came to Mis: District in Der, receive	souri St. (ed Spa	in 1799 settlin Charles County. Anish Land Grant	ette County, Kentu g in the Femme Osa Nathan and his wi No. 1794 (680 acr ed a two-story roc	fe fe,
	manufactu: Daniel Mor company of William C Fort Osage the Osage Big and L	red s rgan [ran lark e was Indi ittle the	salt at Boon Boone from ngers during in 1808 to constructed ian tribes. Osage trib	nslick 1807- g the the p ed for Boor pes to	in Howard Coun 1815; served as War of 1812; an point on the Mis the protection he acted as mess the newly cons		.ch s of le
	represent	the n in	St. Charles St. Louis.	B Dist	crict at the Mis	hree delegates to souri Constitution tory of Missouri,	L
	Missouri,	Kans	sas and the	India	n Territory. W	ral government in hile engaged in th ite, located in a	is

SEE INSTRUCTIONS

9. MAJOR BIBLIOGRAPHICAL REFERENCES

1. Graham, Charles W. "Presenting Long-Hidden History of Nathan Boone's Life," Kansas City Star, July 21, 1946.

 "Graves of Nathan Boone's Family," <u>Missouri Historical Review</u>, Vol. 23, No. 4, July 1929. Columbia, <u>Missouri: State</u> Historical Society of Missouri, pp. 660-661.

3. <u>History of Greene County, Missouri</u>. St. Louis: Western Historical Company, 1883, pp. 149-150.

				JDE COOR ATING TH			0 R		FINING TI	E AND LON HE CENTER F LESS TH	POINT OF	A PROP	
CORNER	L I	LATITU	DE	LO	NGITUD	E	[LATITU	DE	L	ONGITUD	E
NW 37° 20, 55 * 93° 34,						Seconds 38 "		Degrees 0		s Seconds	Degrees o	Minutes	Seconds "
NE	37°	20 .	55 .	930	34.	31.							
SE			37 "		34.	31.							
SW	37º	20 .	37 .	93°	34.	38.							
LIST ALL	STATE	S AND C	COUNTIE	S FOR PRO	PERTI	ES OVER	LAP	PING ST	TATE OR	COUNTY B	OUNDARIE	s	1.00
STATE:						CODE	c	OUNTY			1.1-1		CODE
STATE:			-1945 - Leven			CODE	- 0	OUNTY:					CODE
STATE:						CODE	c	OUNTY:	1				CODE
STATE:						CODE	c	OUNTY:					CODE
FORM	PREPA	RED B	Y										
ORGANIZ	Marth	Miss	souri S	k, Rese State I	Park I	Board					DATE		
		Stat	e His	torica	L Sur	vey an	ıd	Plann:	ing Of	fice	Jul	Ly 11,	1969
STREET		MBER:											1
		Box]	176, 1	204 Jet	fers	on Bui	.1d	ing					
CITY OR	TOWN:						ST	ATE		1.1			CODE
		erson							souri				24
STATE	LIAISC	IN OFF	ICER CE	ERTIFICA	NOIT		4	<u> </u>	ATIONA	L REGIST	ER VERI	FICATIO	N
tional 89-665 in the evalua forth b level c	Historic), I here Nationa ited acco by the Na of signif	Preser by nom 1 Regist ording to ational 1 licance	rvation A inate this ter and c o the crit Park Ser- of this n	on Officer of 1960 s property certify tha teria and vice. The omination	5 (Publi for inc t it has procedu e recom is:	c Law Iusion been res set mended			al Regist		y and Hist	<u>M&U</u> toric Pres	'Y
Name Name Joseph Jaeger, Jr. Title Director, Missouri State Park Board, and Missouri State Liaison Officer Date						Date	r:	00.	/				

JO UTM HL

1369

UNITED STATES DEPARTMENT OF THE INTERIOR NATIONAL PARK SERVICE

NATIONAL REGISTER OF HISTORIC PLACES

INVENTORY - NOMINATION FORM

STATE	
Missouri	
COUNTY	
Greene	
FOR NPS USE	ONLY
ENTRY NUMBER	DATE
69-10-24-003	110/1/69

	ENTRY NUMBER	DA
(Continuation Sheet)	69-10-24-0031	10/
(Number all entries)		
NATHAN BOONE HOUSE		
0		
8.		
grove of ash trees in southwestern Missouri. sent his son to this location to file preempti (History of Greene County, Missouri, 1883, p. 1 exact amount of land preempted by Nathan's son However, Nathan Boone is said to have owned at acres at this site. ("Graves of Nathan Boone's Missouri Historical Review, Vol. 23, July 1929	on rights. 149.) The is not known. one time 1,20 s Family,"	0
In 1837, Nathan Boone was forced to sell his he acres in the Femme Osage Valley to pay a debt contracted while serving as a bondsman for a co who had absconded with the county funds. Some A837, Nathan Boone and his family moved to the land located north of the present town of Ash (house was built that same year.	which he had ounty official time during newly acquired	d
Nathan Boone is noted for his distinguished set United States Army. He entered the army as a (the Black Hawk War of 1832, and retired as a L in 1853. (Louis Houck, <u>A History of Missouri</u> , pp. 264-265.)	Captain during ieutenant Color	
Nathan Boone died at his home in 1856; his wife later. Boone and other members of the family a graveyard north of the house.		
	Rection 2	



UNITED STATES DEPARTMENT OF THE INTERIOR NATIONAL PARK SERVICE

NATIONAL REGISTER OF HISTORIC PLACES

INVENTORY - NOMINATION FORM

(Continuation Sheet)

STATE	
Missouri	
COUNTY	
Greene	
FOR NPS USE	ONLY
ENTRY NUMBER	DATE
69-10-24-0031	10/1/69

(Number all entries)		
9.		NATHAN BOONE HOUSE
	ц.	Houck, Louis. A History of Missouri, From the Earliest Explorations and Settlements Until the Admission of the State into the Union. Chicago: R.R. Donnelley and Sons Co., 1908. Vol. III, pp. 102, 249, 264-265.
	5.	Letter from Buford L. Pickens, Professor of Architecture, Washington University, St. Louis, to Dr. Richard S. Brownlee, Director, State Historical Society of Missouri, Columbia, Missouri, December 12, 1963.
	6.	Oliver, Lilian Hays. Some Boone Descendants and Kindred of the St. Charles District. Chedwato Service, 1964, pp. 40-46.
	7.	Spraker, Hazel Atterbury. The Boone Family. Rutland, Vermont: The Tuttle Company, 1922, pp. 126-127.
	8.	State Historical Society of Missouri, Columbia, Missouri, Historic Sites File. Ref. Greene County.
		RECEIVED AUG 13 1969 NATIONAL REGISTICS

(Number all entries)

11.

NATIONAL REGISTER OF HISTORIC PLACES

INVENTORY - NOMINATION FORM

UNITED STATES DEPARTMENT OF THE INTERIOR NATIONAL PARK SERVICE	Missouri county Greene		
INVENTORY - NOMINATION FORM	FOR NPS USE ONLY		
(Continuation Sheet)	ENTRY NUMBER	DATE	
(continuation sheet)	69-10-24-0031	10/1/69	
NATHAN BOONE HOUSE			
NATHAN BOONE HOUSE M. Patricia Holmes, Research Architectura	al Historian		
	al Historian		
M. Patricia Holmes, Research Architectura		1, 1969	

Jefferson City, Missouri 65101

Code: 24



UNITED STATES DEPARTMENT OF THE INTERIOR NATIONAL PARK SERVICE STATE

COUNTY

Missouri

FOR NPS USE ONLY

DATE

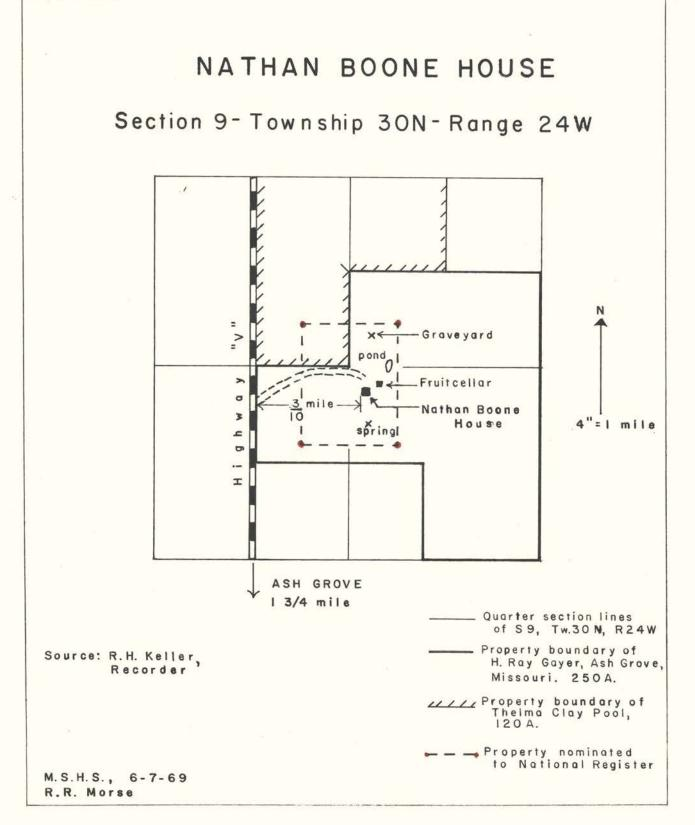
Greene

ENTRY NUMBER

NATIONAL REGISTER OF HISTORIC PLACES INVENTORY - NOMINATION FORM

(Continuation Sheet)

(Number all entries)



	m 10-301 c. 1968)	UNITED STATES DEPARTMENT OF NATIONAL PARK SERV		RIOR		state Missouri	
		NATIONAL REGISTER OF HIS	TORIC P	LACES	ITTAN	COUNTY	
		PROPERTY MAP FO	DRM A	Y Dra		Greene FOR NPS USE O	
			/A 7	RECE	IVED VE	ENTRY NUMBER	DATE
		(Type all entries - attach to or en	iclose wit	h AOB 1:	3 1969	69-10-24-0044	10/1/6
1.	NAME		9			102-10-44-0044	<u>+v(+)</u>
	COMMON:	Nathan Boone House	H	NATIC	MAL E	7	
	AND/OR HI		(ac)	REGIS	MER AS	/	
2.	LOCATION			n.	LANY.		
	STREET AN	ID NUM BER:		SIL	TLIS		
		1 3/4 miles north of Ash	Grove	on Stat	e Highwa	ty V	
	CITY OR TO	NWC:			10		
	-	Section 9 - Township 301	I - Rang	e 2LW			
	STATE:	Section 9 - Township 301	I - Rang	the second state of the second state	Y :		CODE
	STATE:	Section 9 - Township 30M Missouri 65604		COUNT	y: dreene		CODE 077
3.	STATE: MAP REFE	Missouri 65604	COD	COUNT			
3.		Missouri 65604	COD	COUNT			
3.	MAP REFE	Missouri 65604 RENCE	2 <u>1</u>		reene	Greene County	
3,	MAP REFE	Missouri 65604	2 <u>1</u>		reene	Greene County	
3.	MAP REFE	Missouri 65604 RENCE From a map by R.H. Kelle	2 <u>1</u>		reene	Greene County	
	MAP REFE	Missouri 65604 RENCE From a map by R.H. Kelle not to scale June 7, 1969	2 <u>1</u>		reene	Greene County	
	MAP REFE SOURCE: SCALE: DATE: REQUIREM	Missouri 65604 RENCE From a map by R.H. Kelle not to scale June 7, 1969	2 <u>1</u>		reene	Greene County	
	MAP REFE SOURCE: SCALE: DATE: REQUIREM	Missouri 6560h RENCE From a map by R.H. Kelle not to scale June 7, 1969 ENTS	2 <u>1</u>		reene	Greene County	
	MAP REFE SOURCE: SCALE: DATE: REQUIREMI TO BE INCI 1. Pro	Missouri 65604 RENCE From a map by R.H. Kelle not to scale June 7, 1969 ENTS LUDED ON ALL MAPS	2 <u>1</u>		reene	Greene County	



	PROPERTY PHOTOGRAF	H FORM	Greene FOR NPS USE O	NLY
	(Type all entries - attach to or end	close with photograph)		DA
1. NAME		Pril RED STAT	69-10-24-0044	1107
COMMON	Nathan Boone House	12	$\langle \cdot \rangle$	
AND/OR	HISTORIC:	STIE V	Y	
2. LOCATIC	2N			
STREET	AND NUMBER:			
	1 3/1 miles north of	Ash Grove on State Hig	hway V	
CITY OR				
	Section 9 - Township	30N - Range 2LW		
	the second s	CODE COUNTY:		co
STATE:				
STATE:	Missouri 65604	24 Greene		0
3. PHOTO R		24 Greene		0
3. РНОТО Б	EFERENCE			0
3. РНОТО F	REFERENCE REDIT: Pohl, Missouri State			0
3. PHOTO R PHOTO C DATE OF	REFERENCE REDIT: Pohl, Missouri State	e Highway Department		0
3. PHOTO R PHOTO C DATE OF	REFERENCE REDIT: Pohl, Missouri State PHOTO: March 7, 1942 REFILED AT: State Historica	e Highway Department	pia. Missouri 652	
3. PHOTO R PHOTO C DATE OF	REFERENCE PHOTO: March 7, 1942 FILED AT: State Historica Corner, Hitt an	e Highway Department	pia, Missouri 65%	
3. PHOTO F PHOTO C DATE OF NEGATIV 4. IDENTIF	REFERENCE PHOTO: March 7, 1942 FILED AT: State Historica Corner, Hitt an	e Highway Department	oia, <u>Missouri</u> 652	
3. PHOTO F PHOTO C DATE OF NEGATIV 4. IDENTIF	REFERENCE PHOTO: March 7, 19/12 PHOTO: March 7, 19/12 PEFILED AT: State Historica Corner, Hitt an ICATION BE VIEW, DIRECTION, ETC. Looking southeast, V	e Highway Department 1 Society of Missouri 1 Lowry streets, Columb 1 iew of the northwest co	orner of building.	201
3. PHOTO F PHOTO C DATE OF NEGATIV 4. IDENTIF	REFERENCE PHOTO: March 7, 1942 VE FILED AT: State Historica Corner, Hitt an ICATION BE VIEW, DIRECTION, ETC. Looking southeast, V West (front) facade	e Highway Department 1 Society of Missouri 1 Lowry streets, Columb	orner of building, jor, plate support	201 t



UNITED STATES DEPARTMENT OF THE INTERIOR NATIONAL PARK SERVICE	STATE Miscouri	
NATIONAL REGISTER OF HISTORIC PLACES	COUNTY	
PROPERTY PHOTOGRAPH FORM	FOR NPS USE OF	
(Type all entries - attach to or enclose with photograph) 110 10	ENTRY NUMBER	DATE
1 HOO 13 1	69-10-24-0044	10/1/69
Natitan boone nouse	5 A	
	1)Y	
	way V	
		1
		CODE
		077
19 2/12		
Space Hisporitical posterly of Hisporit	Missouri 670	107
4. IDENTIFICATION	a, russouri 054	
DESCRIBE VIEW, DIRECTION, ETC.		
. Partially removed south chimney to the left	on the south	
	NATIONAL PARK SERVICE NATIONAL REGISTER OF HISTORIC PLACES PROPERTY PHOTOGRAPH FORM (Type all entries - attach to or enclose with photograph) UG 13 R (Type all entries - attach to or enclose with photograph) UG 13 R COMMON: Nathan Boone House AND/OR HISTORIC: 2. LOCATION STREET AND NUMBER: 1. 3/1 miles north of Ash Grove on State High CITY OR TOWN: State: Nissouri 65601 3. PHOTO REFERENCE PHOTO CREDIT: Pohl, Missouri State Highway Department DATE OF PHOTO: March 7, 1912 NEGATIVE FILED AT: State Historical Society of Missouri COMMON: COMMINICATION DESCRIBE VIEW, DIRECTION, ETC. LOOKING northwest, view of the southeast corr Partially removed south chimmey to the left of gable end wall. Open porch now screened-in,	MATIONAL PARK SEPART OF HISTORIC PLACES Missouri PROPERTY PHOTOGRAPH FORM Interview Property Photograph Form (Type all entries - attach to or enclose with photograph UG 13 19 (59-10-24-0044 Interview Photograph Form Interview Photograph Form Interview Photograph Form (Type all entries - attach to or enclose with photograph UG 13 19 (59-10-24-0044 Interview Photograph Porm Interview Photograph Porm Antional Boone House Street and Number: Interview Photograph Porter Street and Number: Interview Photograph Porter Street and Number: Interview Photograph Porter Street Anto Number: Interview




	UNITED STATES DEPARTMENT OF NATIONAL PARK SERVIO		STATE	issouri	
	NATIONAL REGISTER OF HIST	ORIC PLACES	COUN-	ΓY	180
	PROPERTY PHOTOGRAPH I	FORM	TECENTED	reene For NPS USE (NLY
	(Type all entries - attach to or enclos	with aborand	STO EN	TRY NUMBER	DATE
	(Type all entries - attach to of encros	se with photograph)	1969 69-1	0-24-0044	10/1
1. NAME		A MA	MONE, S		
соммон	N: Nathan Boone House	HE HE	AISTER A		
AND/OF	R HISTORIC:	KA .	and and		
2. LOCATI	ON	Nr.	VENTER		
STREET	AND NUMBER:	1	110		
	1 3/4 miles north of Ash	Grove on Stat	e Highway V		
CITY OF	R TOWN:		C. Friedwall and		
	Section 9 - Township 30N	I - Range 21W			
STATE:		CODE COUNTY:			CODE
	Missouri 65604	24 G	reene		077
3. PHOTO	REFERENCE				1 911
РНОТО	CREDIT: Martha L. Kusiak, State	Historical Su	Wey Misson	i State P	ark Bo
	F PHOTO: May 15. 1969			1 0 0000 1	GIR DO
	VE FILED AT: Missouri State Par 1204 Jefferson Bui	k Board, P.O.	Box 176 on City, Miss	souri 651	01
4 IDENTI	FICATION				

	IBE VIEW, DIRECTION, ETC.				




· · · · · · · · · · · · · · · · · ·	USIAK MISSOURI STATE PARK BOARD -169 3:00 P.M. Gung south EAST, view of west facade (front) #	
105.020	UNITED STATES DEPARTMENT OF THE INTERIOR STATE NATIONAL PARK SERVICE Missouri	
	NATIONAL REGISTER OF HISTORIC PLACES	
PS Numbei	PROPERTY PHOTOGRAPH FORM	
itle:	(Type all entries - attach to or enclose with photograph) UG 13 196 969-10-24-0044 10/	1/6
	Z 1. NAME NATIONAL IS	
	COMMON: Nathan Boone House	
	H 2. LOCATION	
	CITY OR TOWN: Section 9 - Township 30N - Range 24W	
		DE
	∽ Missouri 65604 24 Greene 0	77
	Z 3. PHOTO REFERENCE	
	- PHOTO CREDIT: Martha L. Kusiak, State Historical Survey, Missouri State Park I	Boar
	DATE OF PHOTO: May 15, 1969	
	W NEGATIVE FILED AT: Missouri State Park Board, P.O. Box 176 W 1201 Jefferson Building, Jefferson City, Missouri 65101	
	4 IDENTIFICATION	
	DESCRIBE VIEW, DIRECTION, ETC.	
	Looking southeast, view of the west (front) facade of building.	

PROPERTY OF THE NATIONAL REGISTER



1.	NAME	Type all entries - attach to or enclos	e with phot	ograph) G 13 1969	69-10-24-0044	DATE 10/1/
	COMMON:	Nathan Boone House		REGISTED	A	
2.				CAN IN	()	
L	STREET AN	D NUMBER:		VEIT13		
		1 3/1 miles north of Ash	Grove of	n State Highwa	v V	
	CITY OR TO				0	
		Section 9 - Township 30N	- Range	2LW		
	STATE:			COUNTY:		CODE
		Missouri 65604	24	Greene		077
	000000000000000000000000000000000000000	EDENCE				
З.	PHOTO REI	ERENCE				
3.		Martha L. Kusiak, State	Historia	al Survey, Mi	ssouri State Pa	ark Bo
3.	PHOTO CRE		Historio	cal Survey, Mi	ssouri State Pa	ark Bo
3.	PHOTO CRE	EDIT: Martha L. Kusiak, State HOTO: May 15, 1969 FILED AT: Missouri State Par	k Board,	P.O. Box 176		
	PHOTO CRE DATE OF P NEGATIVE	EDIT: Martha L. Kusiak, State HOTO: May 15, 1969 FILED AT: Missouri State Par 1201 Jefferson Bui	k Board,	P.O. Box 176		
	PHOTO CRE DATE OF P NEGATIVE	HOTT: Martha L. Kusiak, State HOTO: May 15, 1969 FILED AT: Missouri State Par 1201, Jefferson Bui ATION	k Board,	P.O. Box 176		
	PHOTO CRE DATE OF P NEGATIVE	HOTT: Martha L. Kusiak, State HOTO: May 15, 1969 FILED AT: Missouri State Par 1201: Jefferson Bui ATION VIEW, DIRECTION, ETC.	k Board, lding, Je	P.O. Box 176 efferson City,	Missouri 6510)1
	PHOTO CRE DATE OF P NEGATIVE	ATION Notice Network of the second state of t	k Board, Iding, Jo of the no	P.O. Box 176 efferson City, ortheast corne	Missouri 6510 r of building.) <u>1</u> To
	PHOTO CRE DATE OF P NEGATIVE	ATION VIEW, DIRECTION, ETC. Looking southwest, view the left of the north ch	k Board, Iding, Jo of the no imney, th	P.O. Box 176 efferson City, ortheast corne	Missouri 6510 r of building. ision between t	To To
	PHOTO CRE DATE OF P NEGATIVE	ATION VIEW, DIRECTION, ETC. Looking southwest, view the left of the north ch weatherboarding of main	k Board, lding, Jo of the na imney, th block of	P.O. Box 176 efferson City, ortheast corne he line of div house and that	Missouri 651(r of building. ision between t t of the kitche	To To the en
	PHOTO CRE DATE OF P NEGATIVE	ATION VIEW, DIRECTION, ETC. Looking southwest, view the left of the north ch	k Board, Iding, Je of the ne imney, th block of tchen add	P.O. Box 176 efferson City, ortheast corne he line of div house and tha dition has one	Missouri 6510 r of building. ision between t t of the kitche layer of weath	To To the en


.




	NATIONAL REGISTER OF H PROPERTY PHOTOGRAI	Pro-	0	Greene FOR NPS USE O	NLY
	(Type all entries - attach to or en	close with photograph) ³	969	ENTRY NUMBER	DATE
1	. NAME	La PATIONA			1
	COMMON: Nathan Boone House	The GISTE	R AT		
	AND/OR HISTORIC:		XY.		
2	LOCATION	VETU	<i>Y</i>		
	STREET AND NUMBER:				
	1 3/4 miles north of	Ash Grove on State	Highwa	ay V	
	CITY OR TOWN:	Arras and a second			
	Section 9 - Township				
	STATE:	CODE COUNTY:			CODE
			ene		077
	Missouri 65604	24 Gree			
3	PHOTO REFERENCE				
3	PHOTO REFERENCE PHOTO CREDIT: Martha L. Kusiak, S			issouri State I	Park Bo
3	PHOTO REFERENCE PHOTO CREDIT: Martha L. Kusiak, S DATE OF PHOTO: May 15, 1969	tate Historical Sur	vey, M	issouri State I	Park Bo
3	PHOTO REFERENCE PHOTO CREDIT: Martha L. Kusiak, S DATE OF PHOTO: May 15, 1969 NEGATIVE FILED AT: Missouri State P	tate Historical Sur	vey, M 176		
	PHOTO REFERENCE PHOTO CREDIT: Martha L. Kusiak, S DATE OF PHOTO: May 15, 1969 NEGATIVE FILED AT: Missouri State P 1201 Jefferson B	tate Historical Sur	vey, M 176		
	PHOTO REFERENCE PHOTO CREDIT: Martha L. Kusiak, S DATE OF PHOTO: May 15, 1969 NEGATIVE FILED AT: Missouri State P	tate Historical Sur	vey, M 176		




1. NA	(Type all entries - attach to or enclose	with photog		ENTRY NUMBER	DATE
	OMMON: Nathan Boone House	50	REGISTER	H	
A	ND/OR HISTORIC:	1	ALCOIDICK		
2. LC	DCATION	1	STrong.	Y	
S	TREET AND NUMBER:		CEIL?		
	1 3/1 miles north of Ash	Grove or	State High	vay V	
с	ITY OR TOWN:				
	Section 9 - Township 30N	- Range	2LW		
s	TATE:		OUNTY:		CODE
	Missouri 6560L	24	Greene		077
3. PI-	IOTO REFERENCE				
P	HOTO CREDIT: Martha L. Kusiak, State	Historic	al Survey.	Assouri State	Park B
D	ате об рното: May 15. 1969				
N	EGATIVE FILED AT: Missouri State Park	Board. H	.0. Box 176		
1	1201 Jefferson Buil	ding. Jef	ferson City	Missouri 651	01
	ENTIFICATION				
100000000000000000000000000000000000000	ESCRIBE VIEW, DIRECTION, ETC.				



	PROPERTY PHOTOGRA			OR NPS USE ONLY
	(Type all entries - attach to or e	enclose with photogra	ph)AUG 13 19669-10	-24-0044 10/1
. NAME			Natio	
COMMON:	Nathan Boone House	(mar)	REGIONAL PO	
	HISTORIC:		S TOTER AT	
LOCATIO		N N	Charles Market	
STREET	AND NUMBER:		18113	
	1 3/4 miles north of	of Ash Grove on S	State Highway V	
CITY OR				
-	Section 9 - Townshi			
STATE:		CODE COUN	ITY:	COL
	Missouri 6560L	24	Greene	07
	EFERENCE			
and the second sec	REDIT: Martha L. Kusiak,	State Historical	<u>L Survey, Missour</u>	i State Park
DATE OF				
NEGATIV		Park Board, P.(. //
I. IDENTIF		Building, Jelle	erson City, Misso	ouri 65101
	BE VIEW, DIRECTION, ETC.			
DESCINI			vest wall. Inner	
100				



	PROPERTY PHOTOGRAPH		RECEIVED	FOR NPS USE O	1
(Type all entries - attach to or encl	lose with photogra	aph) 13 1969	ENTRY NUMBER	DATE
1. NAME			NATIONA	09-10-24-0044	110/1
COMMON:	Nathan Boone House	her	REGISTER	A	
AND/OR H		K A		\sim	
2. LOCATION	l	4	Tomes	/	
STREET A	ND NUMBER:				
	1 3/4 miles north of	Ash Grove on	State Highw	ray V	
CITY OR T	the second se	hall a second			
	Section 9 - Township	30N - Range 2	LW .		
STATE:		CODE COU	INTY:		CODE
	Missouri 65604	24	Greene		077
3. PHOTO RE	FERENCE				
PHOTO CR	EDIT: Martha L. Kusiak, Sta	ate Historica	1 Survey, M	fissouri State 1	Park H
DATE OF	рното: May 15, 1969				
NEGATIVE	FILED AT: Missouri State Pa	ark Board, P.	0. Box 176		
	1201 Jefferson Bu	uilding, Jeff	erson City,	Missouri 651	01
	LATION				
4. IDENTIFIC					
	E VIEW, DIRECTION, ETC.				




	PROPERTY PHOTOGRAF	9		USE ONLY
(1	Type all entries - attach to or en	close with photograph	NATION 69-10-24-0	
1. NAME				
COMMON:	Nathan Boone House		EN V	THE PROPERTY OF
AND/OR HI			VIEITIG	
2. LOCATION				
STREET AN	ND NUMBER:			
	1 3/4 miles north of	Ash Grove on St	ate Highway V	
CITY OR T				
-	Section 9 - Township			
STATE:		CODE COUNT		COL
	Missouri 6560h	24	Greene	07
DUOTO DE				L D-1
3. PHOTO RE		T		
PHOTO CR	EDIT: Martha L. Kusiak, S	tate Historical	<u>Survey, Missouri St</u>	ave rark
PHOTO CR DATE OF F	EDIT: Martha L. Kusiak, S PHOTO: May 15, 1969			ave I ark
PHOTO CR DATE OF F	EDIT: Martha L. Kusiak, S SHOTO: May 15, 1969 FILED AT: Missouri State	Park Board, P.O.	Box 176	
PHOTO CR DATE OF F NEGATIVE	EDIT: <u>Martha L. Kusiak, S</u> HOTO: <u>May 15, 1969</u> FILED AT: Missouri State 1201 Jefferson	Park Board, P.O.		
PHOTO CR DATE OF F NEGATIVE 4. IDENTIFIC	EDIT: <u>Martha L. Kusiak, S</u> HOTO: <u>May 15, 1969</u> FILED AT: Missouri State 1201 Jefferson	Park Board, P.O.	Box 176	
PHOTO CR DATE OF F NEGATIVE 4. IDENTIFIC	EDIT: <u>Martha L. Kusiak, S</u> HOTO: <u>May 15, 1969</u> FILED AT: <u>Missouri State</u> 120], Jefferson CATION E VIEW, DIRECTION, ETC.	Park Board, P.O. Building, Jeffer	Box 176 son City, Missouri	65101
PHOTO CR DATE OF F NEGATIVE 4. IDENTIFIC	EDIT: Martha L. Kusiak, S PHOTO: May 15, 1969 FILED AT: Missouri State 120), Jefferson CATION E VIEW, DIRECTION, ETC. Looking north, view	Park Board, P.O. Building, Jeffer of hewn log cons	Box 176 son City, Missouri truction on north w	65101 all of
PHOTO CR DATE OF F NEGATIVE 4. IDENTIFIC	EDIT: Martha L. Kusiak, S PHOTO: May 15, 1969 FILED AT: Missouri State 1201, Jefferson ATION E VIEW, DIRECTION, ETC. Looking north, view south attic room. 1	Park Board, P.O. Building, Jeffer of hewn log cons 2" ruler shows l	Box 176 son City, Missouri truction on north w og to be about 6" w	65101 Tall of
PHOTO CR DATE OF F NEGATIVE 4. IDENTIFIC	EDIT: Martha L. Kusiak, S PHOTO: May 15, 1969 FILED AT: Missouri State 120), Jefferson CATION E VIEW, DIRECTION, ETC. Looking north, view	Park Board, P.O. Building, Jeffer of hewn log cons 2" ruler shows l ith wooden wedge	Box 176 son City, Missouri truction on north w og to be about 6" w s and coarse-graine	65101 Tall of Tide.

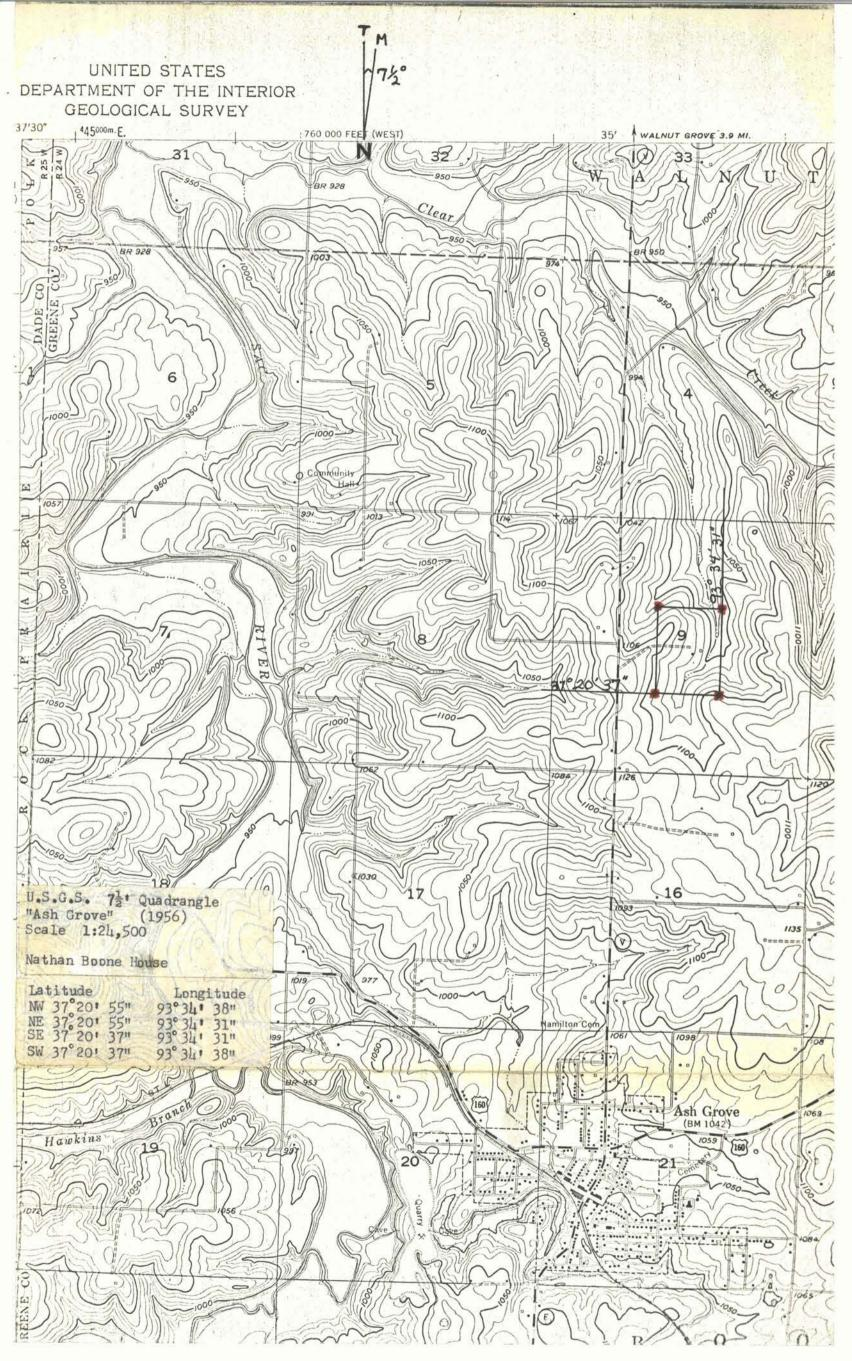
the second secon



	PROPERTY PHOTOGRAPI	RED RED	FOR NPS USE	
	(Type all entries - attach to or encl	lose with photograph)		
1. NAME			969	
соммо	Nathan Boone House	NATION.		
AND/OI	R HISTORIC:	REGIET	L EM	
2. LOCAT			<u> </u>	
STREE	AND NUMBER:	Taite		
-	1 3/4 miles north of	Ash Grove on State I	Highway V	
CITYO	R TOWN:			
	Section 9 - Township			
STATE:		CODE COUNTY:		CODE
	Missouri 65604	24 Greene	9	077
	REFERENCE			
	CREDIT: Martha L. Kusiak, St	ate Historical Surve	ey, Missouri State	e Park E
	F PHOTO: May 15, 1969			
NEGAT	VE FILED AT: Missouri State Pa	rk Board, P.O. Box	176	
4. IDENTI	1201 Jeilerson Bu	ilding, Jefferson C:	ity, Missouri 65	LOT
	IBE VIEW, DIRECTION, ETC.			
22223	Detail of facade exib		0 11 1 1	



	PROPERTY PHOTOGR		A RECEIVE		
(Type all entries - attach to or	enclose with pho	Aug 13 1	969 ENTRY NUMBER	DA
. NAME			H NATION	69-10-24-004	44 10/
COMMON:	Nathan Boone House		REGISTA	RA	
AND/OR H		and the second second	VA		
. LOCATION	1		Chorn	í.Y	
STREET A	ND NUMBER:		Ce 1	~	
	1 3/1 miles north	of Ash Grove	on State High	way V	
CITY OR					
	Section 9 - Townsh	in 30N - Ban	re 21W		
STATE:	BOODLOIL / TOWIGH	CODE	COUNTY:		cor
	Missouri 65604	24	Greene		0
. PHOTO RE	FERENCE				- I
PHOTO CF	EDIT: Martha L. Kusiak,	State Histor	ical Survey. 1	lissouri State	Park
DATE OF		00000 11110 0 0k.			
NEGATIVE		ate Park Boar	rd. P.O. Box]	76	
1				ty, Missouri	65101
I. IDENTIFI	CATION	<u></u>	<u>,</u>		
DESCRIB	E VIEW, DIRECTION, ETC.				
	T 1	- Jacking an	with wiew of d	loor connecting	*
	Interior north roo				



	IN 10-301 UNITED STATES DEPARTMENT OF THE INTERIOR NATIONAL PARK SERVICE NATIONAL REGISTER OF HISTORIC PLACE PROPERTY MAP FORM	FOR NPS USE ONLY
	(Type all entries - attach to or encited with map)	ENTRY NUMBER DATE 69-10-24-0044 10/1/6
1. 1	NAME NATI	ONAL F
	Nathan Boone House	STER /
0	LOCATION	
4.	STREET AND NUMBER: 1. 3/1 miles north of Ash Grove on S	Ete Highway V
	Section 9 - Township 30N - Range 24	
	STATE: Missouri 65604 24	Greene 077
3.	MAP REFERENCE	
-	Source: U.S.G.S. 72' quadrangle Ash Grove	
	SCALE: 1:21,000	
	DATE: 1956	
4.	TO BE INCLUDED ON ALL MAPS	
	1. Property broundaries where required.	
	2. North arrow.	

1170

enti-

1. the

M

N N

n750

National Register of Historic Places

Note to the record

Additional Documentation: 2018

UNITED STATES DEPARTMENT OF THE INTERIOR NATIONAL PARK SERVICE

NATIONAL REGISTER OF HISTORIC PLACES EVALUATION/RETURN SHEET

Requested Action:	Additional Documentation					
Property Name:	Boone, Nathan, House					
Multiple Name:						
State & County:	MISSOURI, Greene					
Date Recei 2/6/201	이번 거에 들어 다 같이 다 있는 것은 것이 가지 않는 그것 가지만 그 그가 가장 지시했다. 그가 말했다 것이 것 같이 가지 않는 것이 같이 않는 것이 않는 것이 같이 없다. 것이 같이 많은 것이 없는 것이 없는 것이 않는 것이 없는 것이 없는 것이 없다. 것이 없는 것이 없는 것이 없는 것이 없는 것이 없다. 것이 없는 것이 없는 것이 없는 것이 없다. 것이 없는 것이 없는 것이 없는 것이 없는 것이 없는 것이 없다. 것이 없는 것이 없는 것이 없는 것이 없는 것이 없다. 것이 없는 것이 없는 것이 없는 것이 없다. 것이 없는 것이 없는 것이 없는 것이 없는 것이 없는 것이 없는 것이 없다. 것이 없는 것이 없는 것이 없는 것이 없는 것이 없는 것이 없는 것이 없다. 것이 없는 것이 않는 것이 없는 것이 없는 것이 않는 것이 없는 것이 없는 것이 않는 것이 없다. 것이 없는 것이 않는 것이 없는 것이 없는 것이 없는 것이 없는 것이 없다. 않는 것이 없는 것이 않는 것이 없다. 않는 것이 없는 것이 없는 것이 없는 것이 없는 것이 없다. 것이 없는 것이 없는 것이 없는 것이 없다. 않는 것이 없는 것이 없는 것이 없는 것이 없는 것이 없다. 않는 것이 없는 것이 없는 것이 없는 것이 없는 것이 없다. 않는 것이 없는 것이 없는 것이 없는 것이 없다. 않는 것이 없는 것이 않는 것이 않는 것이 없다. 않는 것이 없는 것이 없는 것이 않는 것이 없는 것이 없는 것이 않는 것이 없다. 것이 않는 것이 않는 것이 않는 것이 없는 것이 않는 것이 않는 것이 않는 것이 않는 것이 않는 것이 없다. 않는 것이 없는 것이 않는 것이 않는 것이 없는 것이 않는 것이 않는 것이 없다. 것이 않는 것이 않는 것이 않는 것이 없는 것이 않는 것이 않는 것이 없다. 않는 것이 없는 것이 않는 것이 않는 것이 없다. 않는 것이 없는 것이 않는 것이 않는 것이 없다. 것이 않는 것이 않다. 것이 않는 것이 않는 것이 않는 것이 않는 것이 않는 것이 않는 것이 않다. 않는 것이 않는 것 않는 것					
Reference number:	AD69000103					
Nominator:	State					
Reason For Review						
Accept	Return Reject Date					
Abstract/Summary Comments:						
Recommendation/ Criteria	is Oberender					
Reviewer Barbara	a Wyatt Discipline Historian					
Telephone (202)35	Date					
DOCUMENTATION	see attached comments : No see attached SLR : No					

If a nomination is returned to the nomination authority, the nomination is no longer under consideration by the National Park Service.

NPS Form 10-900 United States Department of the Interior National Park Service

National Register of Historic Places Continuation Sheet

Section number <u>10</u> Page <u>Amendment</u>

Boone, Nathan House Name of Property Greene County Missouri

Greene County, Missouri County and State N/A Name of multiple listing (if applicable)

The Geographical Data in the Nathan Boone Home National Register nomination is incorrect (NR Listed 10/01/69 NPS# 69000103). The latitude/longitude data provided leaves the Nathan Boone House out of the boundary. This was likely due to a typographical error as the hand-drawn boundary for the property on the U.S.G.S map appears to be correct. This amendment provides the correct latitude/longitude coordinates that correspond to the original drawing. An updated U.S.G.S Map with the correct coordinates added is below. The 1969 nomination estimated approximately 52 acres. It is not clear how this number was determined. Under the correct coordinates there are 57.4 acres within the boundary.

NW corner (A): 37° 20' 55" 93° 34' 48" or 37.34861111, -93.58000 NE corner (B): 37° 20' 55" 93° 34' 31" or 37.34861111, -93.57527778 SE corner (C): 37° 20' 37" 93° 34' 31" or 37.34361111, -93.57527778 SW corner (D): 37° 20' 37" 93° 34' 48" or 37.34361111, -93.580000

Signature of certifying official/Title

Date

Missouri Department of Natural Resources State or Federal agency/bureau or Tribal Government NPS Form 10-900 United States Department of the Interior National Park Service

National Register of Historic Places Continuation Sheet

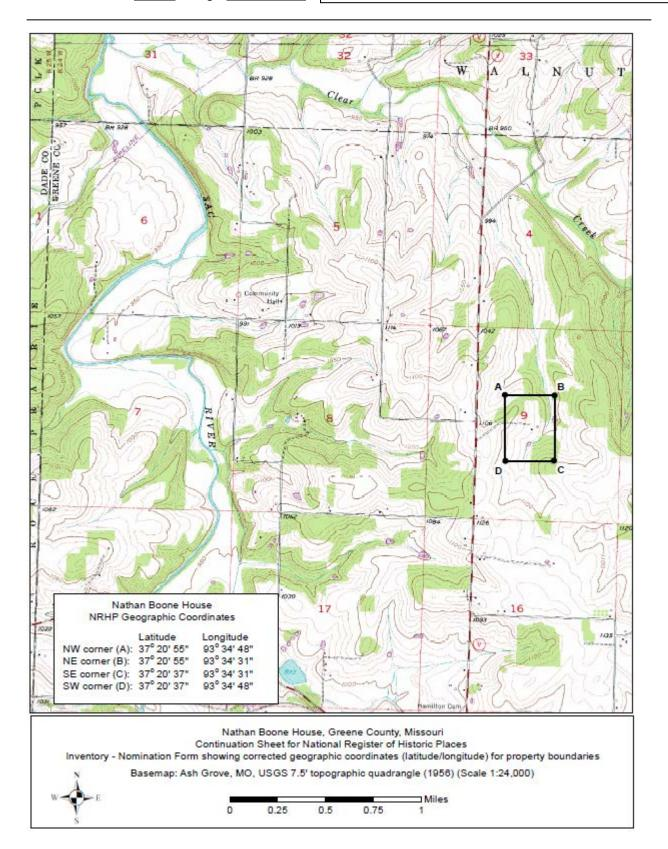
Section number <u>10</u> Page <u>Amendment</u>

Boone, Nathan House Name of Property Greene County, Missouri

County and State

N/A

Name of multiple listing (if applicable)



National Register of Historic Places Memo to File

Correspondence

The Correspondence consists of communications from (and possibly to) the nominating authority, notes from the staff of the National Register of Historic Places, and/or other material the National Register of Historic Places received associated with the property.

Correspondence may also include information from other sources, drafts of the nomination, letters of support or objection, memorandums, and ephemera which document the efforts to recognize the property.

	CONTROL SHEET National Register Inventory-Nomination Forms	Greene Co i 690 1. Brono Mours	NPS Number 69-10-24-0044
RECEIPT	M.		SIGN OFF
	Date of Receipt <u>\$\[3\[69]</u> Data Page Photo(s) Photo Description(s) Map(s) Map Description(s) Logged Acknowledged <u>\$\[9\[69]</u>	$\begin{array}{c ccccccccccccccccccccccccccccccccccc$	wards 8/19/69
REVIEW			
If checked	Ristorian Comments OK beautiful as usual from Architect Comments Perfect, as usual from L Chief Architect L/Chief Ar	n Missouri Cha	Levy 169 mber 9/15/69
ret. to	P		
Clerk	Keeper Comments		Lam 9/29/69
ENTRY			
	Chief, OAHP Comments Date of Entry Registry Clerk Yes Assign NPS No. <u>11</u> Acknowledgement Sent <u>1</u>	No Date /// /_/	
EDIEODIAL	DDOGESCING		
EDITORIAL	PROCESSING Editor Federal Register Entry	Date 1017169	0/2
	Annual Edition Entry	<u></u>	
	FILE FILE	FILE	
			WORKING NO. 8-13-69-2
		na 1997 - An Anna Anna Anna Anna Anna Anna Anna	40

H30-HR

Mr. Joseph Jaeger, Jr. Director, Missouri State Park Board P.O. Box 176 1204 Jefferson Building, Jefferson City, Missouri 65101

Dear Mr. Jaeger:

We wish to inform you that the properties listed on the

enclosed forms have been added to the National Register of

Historic Places.

Sincerely yours,

William J. Murtagh Keeper of the National Register

Enclosures

cc: Regional Director, Midwest Region T HR

10/21/69

BASIC FILE RETAINED IN HR

Vaile Park

RGamble:mb

Nathan Boone House

Gumbo Point Archaeological Site



Memorandum

Date:	January 30, 2018	SELVED 2280
To:	J. Paul Loether, National Register of Historic Places	FEB 6 2018
From:	Mike Sutherland, Deputy SHPO	NAT. REGISTER OF HISTORIC PLACES
Subject:	Boone, Nathan House, Ash Grove vic., Greene County Register Amendment	, MO, National

The Nathan Boone House (NPS # 69000103, NR Listed 10/01/69) provides the incorrect Latitude Longitude Coordinates. The enclosed amendment provides the correct coordinates and an updated U.S. G.S. map.

Please find enclosed the following documentation:

<u>1</u> CD with original National Register of Historic Places Amendment continuation pages, map, and .pdf of the original nomination

_____ Multiple Property Documentation Form

_____ Photographs

_____ CD with electronic images

_____ Original USGS map(s)

<u>2</u> Piece(s) of correspondence (cover letter and signature page)

Other:

Comments:

_____ Please ensure that this nomination is reviewed

____ The enclosed owner objection(s) do ____ do not ____ constitute a majority of property owners.

____ Other:____

