Form No. 10-300 REV. (9/77)

UNITED STATES DEPARTMENT OF THE INTERIOR NATIONAL PARK SERVICE

NATIONAL REGISTER OF HISTORIC PLACES INVENTORY -- NOMINATION FORM

FOR NP		

RECEIVED JUL 3 1978

DATE ENTERED

NOV 2 1 1978

	TRUCTIONS IN HOW T TYPE ALL ENTRIES (
I NAME	performance from			
HISTORIC The I	Cewell House			
AND/OR COMMON				
	Steeg House			
LOCATION				
STREET & NUMBER	1503 Valence St.			
CITY, TOWN	· · · · · · · · · · · · · · · · · · ·		NOT FOR PUBLICATION CONGRESSIONAL DISTR	ICT
New C)rleans	VICINITY OF	2nd - Lindy Bog	-
STATE Louis	siana	CODE 22	COUNTY Orleans	CODE 071
CLASSIFICA	FION			
CATEGORY	OWNERSHIP	STATUS	PRES	ENT USE
		<u>X</u> OCCUPIED	AGRICULTURE	MUSEUM
		UNOCCUPIED	COMMERCIAL	PARK V
STRUCTURE _ SITE	_BOTH PUBLIC ACQUISITION	WORK IN PROGRESS	EDUCATIONAL	
				RELIGIOUS
-	_BEING CONSIDERED	YES: UNRESTRICTED	GOVERNMENT INDUSTRIAL	SCIENTIFIC TRANSPORTATIO
-		NO	MILITARY	OTHER:
STREET & NUMBER	KOPEKII Mrs. Moise S. Steeg Valence St.			
CITY, TOWN			STATE	•
	Drleans	VICINITY OF	Loui	.siana
LOCATION C	OF LEGAL DESCR	IPTION		
COURTHOUSE, REGISTRY OF DEEDS, ETC.	Registrar of Co	onveyance Office		
STREET & NUMBER	Civil Courts Bu:	ilding, 420 Loyola	Avenue	<u></u>
CITY, TOWN	New Orleans		STATE Lou	isiana
REPRESENT	ATION IN EXIST	ING SURVEYS		
זודנב New Orlean	ns Community Renewa	1 Program		
DATE 1969		EEDERAJ	STATE COUNTY Y	
DEPOSITORY FOR	ten	FCUERAL	STATECOUNTY X_LOCAL	
	pecial Collection D	ivision, Howard Til	lton Library, Tular	ne Universit

New Orleans

CITY, TOWN

Louisiana

STATE

7 DESCRIPTION

CONDIT	ION	CHECK ONE	CHECK ONE	
X_excellent GOOD FAIR	DETERIORATED RUINS UNEXPOSED	UNALTERED Xaltered	XORIGINAL SITE MOVED DATE	

DESCRIBE THE PRESENT AND ORIGINAL (IF KNOWN) PHYSICAL APPEARANCE

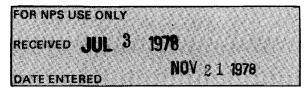
The Tewell House, an Italinate style raised villa, is located on its original corner site. The area surrounding the building is residential, with a majority of the large houses in the vicinity dating from the late nineteenth and early twentieth centureies. The spacious lot, enclosed by an iron fence contemporary to the building, includes a front yard of sixteen feet and a landscaped side yard of twenty-eight feet. Within the rear yard, which measures thirty-five feet from the house to the rear lot line, there is a twentieth century garage and a utility building which are not visible from the street. The entrance to the garage, though visible from the side street, does not represent a major intrusion since it cannot be seen when facing the front of the house.

The main entrance to the house is approached via a straight stair centrally located on the eight foot deep gallery or portico. Inside, there are four rooms of equal dimensions located off of the central hall; double parlors to the lake side and two rooms, now used as a guest room and a study, The original doorway between these two rooms has been to the river side. removed and covered by sheetrock in the bedroom and built-in bookcases in the study. The side windows in the study have also been covered over. The dining room is located directly behind the double parlors. The bay in this room was added during the first decade of the twentieth century, the dating having been determined by Sanborn maps from immediately before and after this period. According to the owner's records, the wing opposite the kitchen was built as a sun porch in 1936 and remodeled as a master bedroom in the late 1950's. The central hall of the second floor is approached by a half-turn winding stair. There are two bedrooms located off this hall, in addition to a small sitting room in the front dormer.

Information found in conveyance records, tax assessment records and city directories suggest a construction date of 1870. Available primary research materials do not give the name of an architect or builder. The one-and-onehalf story frame house is raised on four foot high brick piers that are laid in an irregualar bond. The six inch thick exterior walls are covered by drop-lap siding on the entrance facade and watherboards on the side and rear. The siding used on the bedroom addition and the service buildings duplicates the original weatherboard treatment.

The most characteristic Italianate style details found on the exterior of the building are the paired brackets on the gallery entablature and the paired, round-arched windows in the front dormer and side gables. Other original window openings and the entranceway are square headed and have entablatures with molded cornices. The entranceway entablature appears to be supported by panelled pilasters. The existing doorway within the entrance has side lights and a transom surrounding a four-panelled door. Although dating from a late 1950's remodelling, this doorway with its restrained classical details is sympathetic to the style of the building. The entrance gallery is supported by fluted Corinthian columns connected by a wood railing with turned balusters. UNITED STATES DEPARTMENT OF THE INTERIOR NATIONAL PARK SERVICE

NATIONAL REGISTER OF HISTORIC PLACES INVENTORY -- NOMINATION FORM



CONTINUATION SHEET 1

ITEM NUMBER 7 PAGE 2

7. Description (cont'd)

The interior stairway has a large turned newel post and delicately turned balusters. Other original interior features include the molded cornices, the door and window surrounds, and the interesting wooden parlor mantels. The confirguration and detailing of these mantels is similar to that of contemporary marble mantels. The Rococo-inspired ornamental facings of the fireplace openings are of cast iron. The only significant interior elements which have been removed are the ceiling medallions.

8 SIGNIFICANCE

PERIOD	AREAS OF SIGNIFICANCE CHECK AND JUSTIFY BELOW			
—PREHISTORIC	ARCHEOLOGY-PREHISTORIC	COMMUNITY PLANNING	LANDSCAPE ARCHITECTURE	RELIGION
—1400-1499	ARCHEOLOGY-HISTORIC	CONSERVATION	LAW	SCIENCE
—1500-1599	AGRICULTURE	ECONOMICS	LITERATURE	SCULPTURE
1600-1699	_XARCHITECTURE	EDUCATION	MILITARY	SOCIAL/HUMANITARIAN
1700-1799	ART	ENGINEERING	MUSIC	THEATER
1800-1899	COMMERCE	EXPLORATION/SETTLEMENT	PHILOSOPHY	TRANSPORTATION
1900-	COMMUNICATIONS	INDUSTRY	POLITICS/GOVERNMENT	OTHER (SPECIFY)
		INVENTION		

SPECIFIC DATES Built 1870

BUILDER/ARCHITECT

STATEMENT OF SIGNIFICANCE

The Tewell House is an outstanding example of an Italianate style raised villa, a residential building type employed by prosperous New Orleanians during the 1860's and 1870's. Unlike many other raised villas that have had dormers replaced or foundation levels enclosed or altered, the entrance facade of the Tewell House is unaltered except for the doorway. The sophisticated detailing of the fluted Corinthian gallery columns, the front dormer and the paired windows in the side gables are finer than those on many of the raised villas remaining in New Orleans. Moreover, the large, well landscaped side yard conveys the impression of a spacious garden setting better than do the lost of many raised villas that were never as large or have lost front footage due to subdivision.

The neighborhood in which the property is located is known as Faubourg Bouligny, named after Louis Bouligny who purchased plantation land from Wade Hampton in 1916. The plantation was subdivided in 1834 by Samuel Kohn and Laurent Millaudon who had bought it in 1831. The Millaudon family, one of the wealthiest in Louisiana, retained ownership of the square upon which the Tewell House is located until the late 1860's.

James E. Tewell owned the property when the house was constructed c. 1870. The city directory for 1871 lists Tewell as being the Administrator of Waterworks and Public Buildings for the city. The Tewells operated the Valence Institute in their home from about 1879 until 1895. The Valence Institute was a boarding school for "young ladies and little children." The Tewells sold the property in 1899.

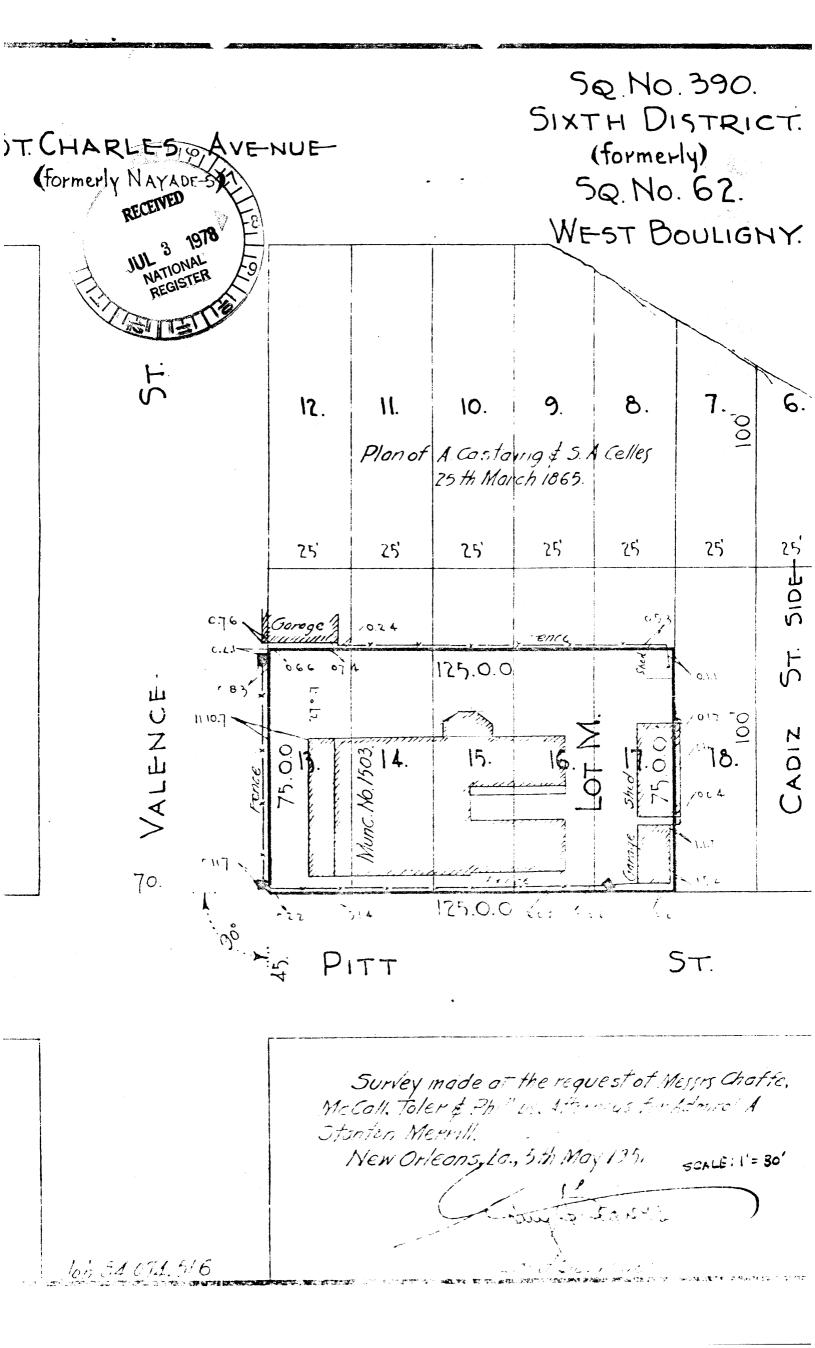
During the twentieth century, the property has been owned by several prominent citizens, the three most noted being A. Stanton Merril, Harry McCall, Jr. and Moise S. Steeg, Jr. A. Stanton Merril, who purchased the property in 1951, was a Vice-Admiral of the Navy noted for his military victories in the Pacific during World War II. The house was owned from 1955 until 1972 by Harry McCall, Jr., a noted attorney and King of Carnival in 1976 McCall sold the property to Moise Steeg, a prominent local attorney. Steeg has served the city as Chairman of the Board of Trustees of the New Orleans Museum of Art and as the first Chairman of the New Orleans Historic District Landmarks Commission, and remains active in many civic and social organizations.

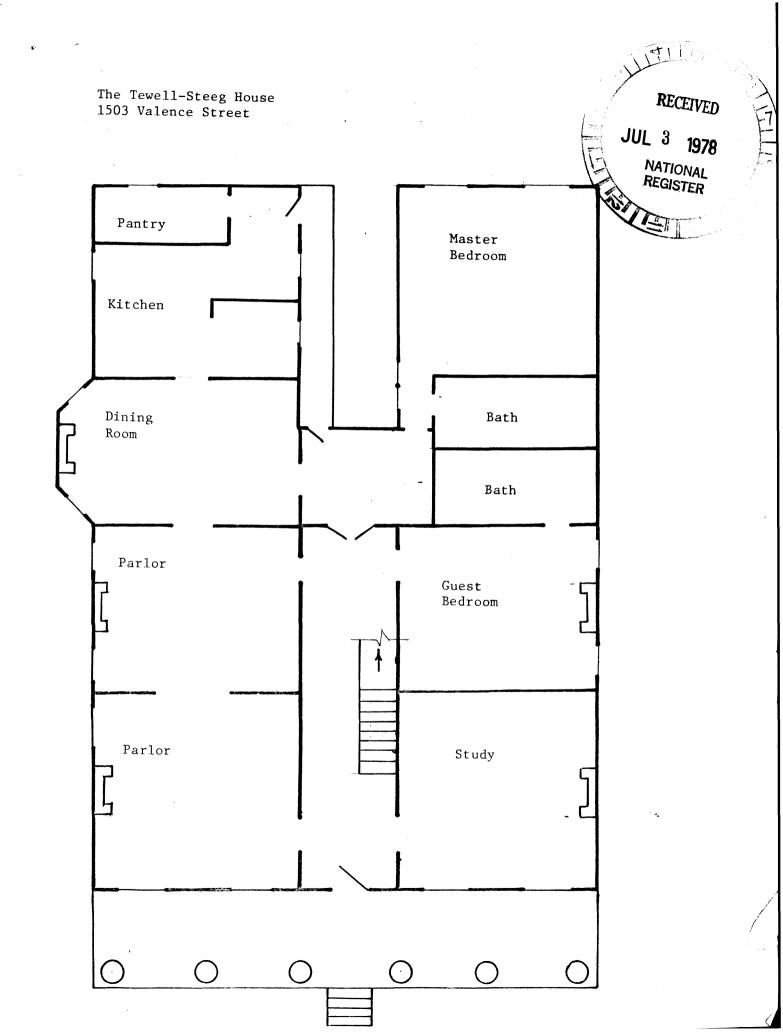
3

9 MAJOR BIBLIOGRAPHICAL REFERENCES

Real Estate Conveyance Records, Registrar of Conveyance Office, New Orleans, La. Sanborn Maps, various years, Tulane University, New Orleans, La. Soard's New Orleans City Directories, various years, New Orleans Public Library. Tax Assessment Records (microfilm), New Orleans Public Library.

·····			
10 GEOGRAPHICAL DAT	FA		
ACREAGE OF NOMINATED PROPERTY	less than one		
		QU	ADRANGLE SCALE
UTM REFERENCES	In a ofe ric		1 1 1 1 1
	31,38,8,0		G NORTHING
		FLI LL	
GLILLI		н	
VERBAL BOUNDARY DESCRIPTIO			
The boundaries encompa Valence Street, approx			Pitt Street and
Varence Street, appro-	Amatery 190 A	175 .	
LIST ALL STATES AND COUL	NTIES FOR PROPERTIE	S OVERLAPPING STAT	E OR COUNTY BOUNDARIES
STATE	CODE	COUNTY	CODE
	CODE	COUNT	0001
STATE	CODE	COUNTY	CODE
11 FORM PREPARED BY			
NAME/TITLE Karen Graham Wa	de, Architectura	l Historian	
	``````````````````````````````````````		DATE
ORGANZAJION Ieans Historic	District Landmar	ks Commission	March 1978
STREET & NUMBER 1545 Camp Street	····		TELEPHONE
CITY OR TOWN	<u></u>		STATE
New Orleans			Louisiana
<b>12 STATE HISTORIC PRI</b>	ESERVATION	OFFICER CER	TIFICATION
		HIS PROPERTY WITHIN	
	STATE		
NATIONAL	SIATE		
As the designated State Historic Preserv	· · · · · · · · · · · · · · · · · · ·		
hereby nominate this property for inclus criteria and procedures set forth by the N		gister and certify that it	has been evaluated according to the
chiena and procedures set form by the n	ational Park Service	K. ()	
STATE HISTORIC PRESERVATION OFFICER		Demand	Lime
TITLE State Historic Pr	eservation Offic	er	DATE 26 June 1978
FOR NPS USE ONLY I HEREBY CERTIFY THAT THIS PROI	PERTY IS INCLUDED IN	I THE NATIONAL REGIS	ITER U
Charles A	X —		DATE 11-21.7 %
KEEPER OF THE NATIONAL REG	ISTER	2	
ATTEST MANNEN			
	Shere.		DATE 11 - 20-78-
CHEF OF REGISTRATION	Sharp -		DATE 11-20-78







Tewell-Steeg House Second Floor

