National Register of Historic Places Inventory—Nomination Form

Far NPS use only received date entered

Continuation sheet	DISTRICT DATA	Item number 4	Page
	HISTORIC RESOURCE	ES OF SOUTH HAMPTON, NEW HAMPSHI	RE
TOWN CENTER HISTO		Main + Hilldale Aves., and Je	w = 1157.
SITE NO. SIGNIFI		OWNER/ADDRESS	
59 [,] C	2–60	Kiely, Peter F. & Margaret Main Ave., RFD, So. Hampton	
60 C	2-61	Stackhouse, Burchard H. Jr. Main Ave., RFD, So. Hamptor	
63 I	2-59	Levesque, Joseph A. & Nancy Main Ave., RFD, So. Hamptor	
64 C	2–56	Syvinski, Bronislava & Mart Haverhill Rd., Amesbury, M/	
67 . C	2-55	Martinooke, Anne J. & Mary Main Ave., RFD, So. Hampton	n, NH 03827
Empty Lot	2-54	Adams, Wallace S. & Olive A 5371 Weller Ave., Jacksonv	
69 I	2-53	Hartwell, James & Elizabeth Main Ave., RFD, So. Hampton	
72 C	2–52	Sewell, Jasper W. & Joseph: Main Ave., RFD, So. Hampton	
73 C	2-67A	Griset, Brian & Addie Main Ave., RFD, So. Hampton	n, NH 03827
74 I	2-68	Currier, Donald F. & Elizal Main Ave., RFD, So. Hampton	
75 I	2-51	Currier, Harold F. & Kathry Main Ave., RFD, So. Hampton	
76 I	2-69	Gautreau, Norman Main Ave., RFD, So. Hampton	n, NH 03827
77 C	2-70	Santosuosso, John Main Ave., RFD, So. Hampto	n, NH 03827
78 & 80 C	2–50	So. Hampton Realty Trust c/o Nancy Nichols, Trustee Main Ave., RFD, So. Hampto	n, NH 03827
79 I	2-70A	Santosuosso, Antoinette Main Ave., RFD, So. Hampton	n, NH 03827

National Register of Historic Places Inventory—Nomination Form

For NPS use only received date entered

On Himselford	D3	ISTRICT DATA		į
Continuation sh			Item number Page	2
SITE NO.	1	AX MAP LOT	OWNER/ADDRESS	•
81 & 82	81 - I 82 - C	2-49	Embrescia, Katherine Main Ave., RFD, So. Hampton, NH	03827
83	С	2-48	Harper, Donald Main Ave., RFD, So. Hampton, NH	03827
84	I	2-47	Boutwell, Mabel Main Ave., RFD, So. Hampton, NH	03827
85	I	2-46	Santosuosso, Michael Main Ave., RFD, So. Hampton, NH	03827
8.6 '	С	2-45	Vozzella, Irene Main Ave., RFD, So. Hampton, NH	03827
115	C	2-72	Anderson, Frederick H. Jr. & Martha Jewell Rd., RFD, So. Hampton, NH	03827
116	С	· 2–20	So. Hampton Baptist Church Jewell Rd., RFD, So. Hampton, NH	03827
Cemetery ' #1			Town of South Hampton Main Ave., RFD, So. Hampton, NH	03827
117	I	2-71	Morin, William A. & Betsey L. Jewell Rd., RFD, So. Hampton, NH	03827
156	C	2–28	Heirs of Svea Robinson, c/o Louise Van 249 High St., Newburyport, MA	Bokklen 01950
157	С	2-27 [°]	Ross, Walter A. Jr. & Julia E. Hilldale Ave., RFD, So. Hampton, NH	03827
159	С	2-38	Zinck, Jean A. Main Ave., RFD, So. Hampton, NH	03827
Cemetery #2		•	Town of South Hampton Main Ave., RFD, So. Hampton, NH	03827
Town Common		2–22	Town of South Hampton Main Ave., RFD, So. Hampton, NH	03827
Empty Lot		2-39	Currier, Jewell E. Main Ave., RFD, So. Hampton, NH	03827
160	I	2-26	Bryant, Peter & Sally Hilldale Ave., RFD, So. Hampton, NH	03827

National Register of Historic Places Inventory—Nomination Form

For NPS use only received date entered

Continuation s	cheet	DISTRICT DATA	Item number ² (Page	7
Communication	311001	DIDIKIOI DIIA	rage	3
SITE NO.		TAX MAP LOT	OWNER/ADDRESS	
161	I	2–25	Buxton, George M. & Constance Hilldale Ave., RFD, So. Hampton, NH	03827
162	·I	2-24	Buxton, Joan Hilldale Ave., RFD, So. Hampton, NH	03827
163	С	2-23	Fraser, Robert W. & Marisi L. Hilldale Ave., RFD, So. Hampton, NH	03827
164 & 165	Both C	2-21 & 2-21A	Town of South Hampton Hilldale Ave., RFD, So. Hampton, NH	03827
217	С	5–29	Heirs of James Hellen, c/o Donald He Main Ave., RFD, So. Hampton, NH	11en 03827
219	C	5-30	Blackadar Family Trust Main Ave., RFD, So. Hampton, NH	03827
220	С	5-32	Cressey, Horace & Ellen M. Main Ave., RFD, So. Hampton, NH	03827
222 .	I	5-33	Gosselin, Benoit & Pamela Main Ave., RFD, So. Hampton, NH	03827
224	С	5-34	Coffin, Peter & Elaine Main Ave., RFD, So. Hampton, NH	03827
225	I	5-35	Miller, James P. & Maggie Main Ave., RFD, So. Hampton, NH	03827
Empty Lot		5–36	Kenerson, Paul & Anne P.O. Box 82, E. Kingston, NH	03827
. 228	I	2-44	Currier, Jewell E. Main Ave., RFD, So. Hampton, NH	03827
72 & 74		2-52, 2-67 & 2-68	Properties Inc. PO Box 330, Manchester, NH	03105
			Mrs. George Walter Palmer 5371 Weller Ave., Jacksonville, FL	32211

National Register of Historic Places Inventory—Nomination Form

For NPS use only received date entered

Continuation sheet

DISTRICT DATA

Item number

7

Page

South Hampton Town Center District

The Town Center District extends southeast along Main Avenue to the Massachusetts state line, westward along Hilldale Avenue to include the Isiah Palmer House (Site 156), and north along Main Avenue to the Nettle Hiller House (Site 217).

The area includes the municipal core of South Hampton as represented by a stylistically cohesive, Greek Revival style complex of public structures oriented towards an open town green, Barnard Square. These public structures are the Town Hall (Site 164), the Barnard School (Site 165) and the Baptist Church (Site 116). The town center core also includes two cemeteries which contribute to the historic character of the area through reinforcing the boundaries of the municipal core and providing additional public space.

Surrounding the town center proper are residential structures dating from the eighteenth and nineteenth centuries, as well as important scenic vistas affording views of open fields and wooded land. Structures range in scale from 1 to $2^{1/2}$ stories and are of wood frame construction. The stylistic distribution of the Town Center District residential development includes eight Georgian, four Federal, three Greek Revival, four Vernacular and two Colonial Revival style dwellings, the majority of which retain their original open, agricultural sites.

The architectural character of residential development surrounding the town center proper, is in large a result of the 1912 "Hilltop Fire," which destroyed many of the early residential structures adjacent to the town green. Sympathetic residential construction dating from the early and mid-twentieth centuries has subsequently occurred in the areas affected by the fire. Later construction maintains historical low-scale and density. The existing ratio of early structures (50 years or older) to modern buildings is 3 to 1.

National Register of Historic Places Inventory—Nomination Form

8					***		***	***	*
	Far	NE	'S u	¢a.	ant	e .			
	rec		ad						
			-						
	dal		nte						
		•	••••						
			*****	*****					883

Continuation sheet

DISTRICT DATA

Item number

5

Page

Town Center District

The Town Center District presents an intact microcosm of South Hampton history centered on Barnard Square. A group of late eighteenth and early nineteenth century houses constitute the architectural evidence for the original farming community, while the Greek Revival grouping of Baptist Church, Barnard School, and Town Hall reflects the prosperity and modernity of the town in the first half of the nineteenth century. In addition, views of the agricultural landscape remain essentially unchanged. The Town Center retains architectural and site integrity relating to the most significant periods of South Hampton history and should be preserved as a superb built and natural record thereof.

The Town Center District includes the physical and symbolic center of South Hampton. This center is represented by three cohesive Greek Revival style public buildings: the Baptist Church (Site 116), the Barnard School (Site 165), and the Town Hall (Site 164). Constructed in the 1830's, during the town's period of peak prosperity, these structures reflect the major intellectual and social concerns of the period. The nineteenth century character of the town center is reinforced through intact, open vistas visible from all directions. These vistas, preserving original agricultural land divisions, tangibly document the town's historical agricultural economy which made possible the construction of its municipal core.

Associated farm dwellings, dating primarily from the Georgian and Federal periods, surround the town center and relate in scale, orientation and materials to the center proper.

Representative of these early dwellings is the Israel Sawyer House (Site 224, c. 1765) an unusual "double" 2½ story double house begun as a traditional five-bay, double pile Georgian farmhouse. The original exterior designwas duplicated to the west of the principal block in the nineteenth century. This mirror addition possibly dates to the Greek Revival period as suggested by interior detailing.

National Register of Historic Places Inventory—Nomination Form

For NPS use only received date entered

Continuation sheet

DISTRICT DATA

Item number

10

Page

NAME: Town Center District

VERBAL BOUNDARY DESCRIPTION: The Town Center District boundary commences at the southeast property line of Site 59 (2-60) adjoining the Massachusetts state line and continues southwest across Main Street to include the southeast property line of Site 60 (2-61). Proceeding to the southwest corner of Site 60 (2-61) the district boundary proceeds northeast dlong the western boundary of Site 60 (2-61) to the intersection with the centerline of Main Avenue and continues northwest along Main Avenue to a point perpendicular to the southeast property line of Site 73 (2-67A). southwest, the boundary traces the property line of Site 73 (2-67A) and turns south to the point of intersection with the east property line of Site 74 (2-68) and proceeds south to the north bank of the Pow Wow River. Tracing the north bank of the river, the boundary proceeds west to the point perpendicular to the west property line of Site 77 (2-70) and traces the irregular property line north, northeast, east and then west co-terminus with the east side of Jewell Street continuing north then east then north southwest corner of Site 115 (2-72), tracing the property line of Site 115 east, then northeast then west across Jewell Street to the western side, then due south to a point co-terminus with the southeast corner of Site 116 (2-20). The boundary then turns west and follows the southern property line of Sites 116 and 165 (2-21). At the southwestern corner of Site 165 (2-21) the boundary turns south along the property line of Site 163 (2-23) and turns east to trace the east and south irregular property line of Site 163 (2-25). At the southern intersection of Parcel 2-25 and 2-26, the boundary proceeds south then west along the southern boundaries of 2-26 and 2-28 (Site 156). At the southwesternmost corner of Site 156, the district boundary turns northwest and continues along the property line of Site 156 (2-28) to the mid-point of Hilldale Avenue. Proceeding along the mid-line of Hilldale Avenue to a point perpendicular to the western property lines of Site 159 (2-38), the district boundary proceeds northeast along (2-39) parallel to the mid-point of Main Avenue. Proceeding northwest to a point perpendicular to the southwestern corner of Site 217 (5-29), the boundary turns northeast along the western property line of Site 217 (5-29) to include the northeast border of Parcel 5-29 to the intersection with the property line of Site 219 (5-30). Turning northeast, the boundary proceeds along Site 219 (5-30) to its northwest corner and continues southeast along the property line to the intersection with the west boundary of Site 86 (2-45) and proceeds northeast and turns east along the northern boundary of (2-45), tracing the property line of Site 86 east and southwest, the boundary turns southeast to encompass the northern border of Site 82 (2-49). Turning southwest the boundary follows the eastern property line of Site 82 (2-49) to its intersection with the property line of Site 72 (2-52) and turns northeast to follow the northern border of Site 72 (2-52), turning southwest on the eastern border of the property to include its northeast perimeter. The district boundary proceeds southeast to include the northern border of Parcel 2-53. Continuing to the northeast corner of that parcel, the district boundary turns abruptly southwest to trace the eastern perimeter of Parcel 2-53 to its intersection with the northwest corner of Site 64 (2-56). Tracing the northeast border of Site 64, the district boundary runs northeast at the intersection of Site 64 and Site 69 (2-60) and traces the perimeter of this property northeast, southeast to its intersection with the Massachusetts state line following the state line to the point of origin.

National Register of Historic Places Inventory—Nomination Form

For NPS use only
received
date entered

Continuation sheet

DISTRICT DATA

Item number

10

Page (

BOUNDARY JUSTIFICATION:

The district boundaries of the Town Center District were established to encompass properties reflecting the agricultural, municipal and residential development of the district. Owing to the historical development of the Town Center District, the boundaries encompass significant undivided agricultural divisions, built resources and major transportation arteries.

The southeastern border of the district proceeds along the mid-point of Main Avenue to exclude recent unsympathetic subdivision. The large percentage of undeveloped acreage included within the district boundaries significantly contributes to the New England agricultural character by providing uninterrupted vistas, visible from the town center and outlying areas, as well as maintaining the historic integrity of original land divisions.

The boundary determinations were also established by shifts in density and district architectural integrity. This justification is most evident along the northwest portion of Main Avenue where excluded parcels are occupied by unsympathetic new construction and the character of the district is no longer evident.

Acreage: 418.24

Quadrangle name: Exeter, NH-MASS. & Newburyport West, MASS.-NH

Quadrangle scale: 1:24000

.UTM references:

	ZONE	EASTING	NORTHING
Å	19	3-41-110	47-49-400
В	19	3-40-900	47-48-720
C	19	3-40-670	47-48-600
D	19	3-40-720	47-48-720
E	19	3-40-180	47-49-060
F	19	3-40-100	47-48-960
G	19	3-40-260	47-48-580
H	19	3-40-020	47-48-480
I	19	3-39-880	47-48-560
J	19	3-39-640	47-48-770
K	19	3-39-140	47-48-600
L	19	3-38-900	47-49-260
M	19	3-38-500	47-50-070
N	19	3-39-030	47-50-790
0	19	3-39-580	47-51-160
P	19 ·	3-40-050	47-51-390
Q	19	- 3-40-420	47-51-430

TISTURIC PRESERVATION HAS COLORDE CHOOLE.

Strafford Rockingham Regional Council 99 Water Street, Exeter, New Hampshire

Phone: (603) 778-0885 Contributing

TOWN: South Hampton COUNTY: Rockingham	UTM: Z 19 /E 340790 /N 4748720
SURVEY NUMBER: 59	USGS QUAD: Exeter Quad 7.5' Series
COMMON NAME: Kiely House	FUNCTIONAL TYPE: Residential
HISTORIC NAME: Palmer House	PRESENT USE: Residential
LOCATION: On Amesbury - NH. border N side	ARCHITECT/BUILDER: Unknown
of Main Avenue OWNER: Peter Kiely	CONDITION: Exc. x Good Fair Poor Ruins
South Main Avenue	INTEGRITY: Original Site Moved
ADDRESS: South Hampton, NH. MAP & PARCEL #: 2-60	(When:)
DATE: c. 1730	Major alterations & date:
SOURCE: Scott Novak Herb Bubert	
STYLE: Georgian	LEVEL/SIGNIFICANCE: Natl StateX Local
	25 To 10 To
GENERAL DESCRIPTION: Structural System	
1. FOUNDATION: Stone X Brick Concrete Co 2. WALL STRUCTURE: Wood Frame Post & Beam	XBallon Frame Other
Load Bearing Masonry Stone Brick Metal Iron Steel Other	Concrete Block Other
Other Other	•
3. WALL COVERING: Clapboard X Wood Shingle	Board & Batten Shiplap Aluminum
Novelty Stucco Stone Brick She Asphalt Sheeting Composite Board C	eet MetalAsphalt ShinglesVinyl
4. ROOF SHEATHING: Wood Shingle Apshalt Sh	ringle X Standing Seam Tim Slate
Pressed Metal Sheet Metal Rolled A 5. ENGINEERING STRUCTURE:	Asphalt_Other
6. OTHER:	
# of Stories 2½ # of Bays 5x3 Approx.	Dimensions 35' x 35'
Monitor Sawtooth Other	at sned mansard derkinnead
Appendages: Porches Towers Dormers	Bay Windows Ells Chimneys 1
# of Stories 2½ # of Bays 5x3Approx. Roof Style: Gable x Hip Gambrel Fl Monitor Sawtooth Other Appendages: Porches Towers Dormers Wings Cupolas Sheds Garage Entry Location: Center x Sidehall Ot	her <u>l</u> breezeway
MAP (Indicate North in circle): v	РНОТО
Y	
(/) 'P' +	
N N N Y	
I V V V V V V V V V V V V V V V V V V V	
<i>(</i> 3)	
\ \ \ \ \ \ \ \ \ \ \ \ \ \ \ \ \ \ \	(
Main Ave	
m3 4 . 1 . Y	Description of View: Front (south) Side (west) elevations
197 1 × 21 1	prine (Mesel) elevations
× 51.5	Photographer: Scott Novak
A MANA	Negative with: S.R.R.C. Negative File Number: SH-79-4-c/10A & 11
•	2 / 2-4-C/ TUR & II

A typical Georgian style, the Kiely house is characterized by its large prominent roof, massive central chimney, and plain ornamentation. The windows are all 12 over eight lights with wide, molded surrounds. The central entry door is topped by a transom with lights, and on either side of the door are pilasters supporting a full entablature. Treatment at the eaves consists of a boxed cornice with a wide molding applied to the frieze on the lateral eaves, and close raking eaves with fascia. The entire structure rests on a granite block foundation.

RELATED STRUCTURES AND CONTEXT:

BOUNDARY AND ACREAGE DESCRIPTION:

24 acres north-Mazur, Wallem, south-Main Avenue, east-Mazuv, state line West-Levesque, Syvenski, Hartwell.

REFERENCES:

STATEMENT OF SIGNIFICANCE (Evaluation & Historical Associations):

This is an excellent example of Georgian architecture which has been totally restored and is aesthetically pleasing both inside and outside. Sitting on an incline and overlooking Main Avenue, the house is a visual anchor and is the first property that one sees when crossing the state line from Amesbury, Mass. into South Hampton. This fine house coupled with several acres of openfields in back, contributes greatly to the character of this agricultural environment.

SURROUNDING ENVIRONMENT: Open Land \underline{x} Woodland Scattered Bldgs \underline{x} Moderately Built UpDensely Built UpD

Recorded By: Scott Novak Herb Bubert

Date: 2/16/79

Strafford Rockingham Regional Council

99 Water Street, Exeter, New Hampshire

Phone: (603) 778-0885 Contributing

TOWN: South Hampton COUNTY: Rockingham	UTM: Z 19 /E 340730 /N 4748700
SURVEY NUMBER: 60	USGS QUAD: Exeter Quad 7.5' Series
COMMON NAME: Stackhouse House	FUNCTIONAL TYPE: Residential
HISTORIC NAME: Woodman House	PRESENT USE: Residential
LOCATION: 250' W of stateline S side of Main Avenue	ARCHITECT/BUILDER: Unknown
OWNER: Burchard Stackhouse	CONDITION: Exc. Good Fair Poor Ruins
ADDRESS: Main Avenue	INTEGRITY. Original Site X Moved
MAP & PARCEL #: 2-6/	(When:)
DATE: c. 1795	Major alterations & date:
SOURCE: Scott Novak Herb Bubert	
STYLE: Late Georgian	LEVEL/SIGNIFICANCE: Natl_StatexLocal_
GENERAL DESCRIPTION: Structural System	
	anausta Diaak
1. FOUNDATION: Stone X Brick Concrete C	x Ballon Frame Other
Load Bearing Masonry Stone Brick	Concrete BlockOther
MetalIronSteelOther	
3. WALL COVERING: Clapboard x Wood Shingle	_ Board & Batten Shiplap Aluminum
Novelty Stucco Stone Brick Sho	eet Metal Asphalt Shingles Vinyl
Asphalt Sheeting Composite Board 4. ROOF SHEATHING: Wood Shingle Apshalt S	hingle X Standing Seam Tim Slate
Pressed Metal Sheet Metal Rolled	AsphaltOther
5. ENGINEERING STRUCTURE: 6. OTHER:	•
# of Stories $2\frac{1}{2}$ # of Bays 3×3 Approx.	Dimensions 30' x 30' M.B.
Roof Style: Gable X Hip Gambrel F Monitor Sawtooth Other	latShedMansardJerkinhead
Appendages: Porches 1 Towers Dormer	s Bay Windows Ells Chimneys 1
Monitor Sawtooth Other Appendages: Porches 1 Towers Dormer Wings Cupolas Sheds 2 Garage Entry Location: Center Sideball XO	Other
Entry Location: Center Sidehall_XO	tner
MAP (Indicate North in circle):	PHOTO
I'M V V V	
V VIII	Land Dennis Marketing (1)
V	
SI V V COME TO THE STATE OF THE	
	Resident and the States of States and American States of
MAIN AVE.	
1 122 V V V	Description of View: Front (north)
	' Side (west)
1; 54; 5	Dha ta wanta wa a sa
I V V V	Photographer: Scott Novak Negative with: S.R.R.C.
	Negative File Number: SH_70. 2 2 Mars haday

The Woodman house is a modest example of a Georgian half house. The main features of this two and one-half story structure include: a six-panel sidehall entry with pilasters supporting a triangular pediment: six-over-six windows with plain surrounds; a boxed cornice on the lateral and raking eaves with a molded frieze on the lateral eaves; plain and narrow corner boards; and a low-pitched roof topped by an offset chimney.

_	RELATED STRUCTURES AND CONTEXT:	
_		==
	BOUNDARY AND ACREAGE DESCRIPTION: One acre bounded on the N by Main Avenue, E by Main Avenue, S by the Mass. Stateline, and W by Ducharme.	
_		_
_	REFERENCES:	

STATEMENT OF SIGNIFICANCE (Evaluation & Historical Associations):
Built c. 1795, there are only two Georgian half houses in South Hampton, the other being the Spencer Farm (site #10). This house combines with the Kiely house (site #59) to form a visual anchor when crossing the Massachusetts state line into South Hampton.

SURROUNDING ENVIRONMENT: Open Land \underline{x} Woodland Scattered Bldgs \underline{x} Moderately Built UpDensely Built Up

Recorded By: Herb Bubert Scott Novak

Date: 2/14/79


Strafford Rockingham Regional Council

99 Water Street, Exeter, New Hampshire

Phone: (603) 778-0885 Ontweeton

UTM: Z 49 /E 340660 /N 4748825
USGS QUAD: Exeter Guad 7.5' Series
FUNCTIONAL TYPE: Residential
PRESENT USE: Residential
ARCHITECT/BUILDER: Unknown
CONDITION: Exc. Good Fair Poor Ruins
INTEGRITY: Original Site - Moved (When:)
Major alterations & date:
LEVEL/SIGNIFICANCE: Natl_State_Local_

TOWN: South Hampton COUNTY: Rockingham	UTM: Z 10 /E 340660 /N 4748825	
SURVEY NUMBER: 63	USGS QUAD: Exeter Guad 7.5' Series	
COMMON NAME: Levesque House	FUNCTIONAL TYPE: Residential	
HISTORIC NAME:	PRESENT USE: Residential	
LOCATION: 750' W of stateline, N side of Main Avenue	ARCHITECT/BUILDER: Unknown	
NWNER. JOSEPH LEVESONE	CONDITION: Exc. Good Fair Poor Ruins	
ADDRESS: Main Avenue South Hempton, NH.	INTEGRITY: Original SiteMoved(When:)	
FAP & PARCEL #: & O		
DATE: 1971	Major alterations & date:	
SOURCE: Mrs. Cyril Embree .		
STYLE: Ranch Style	LEVEL/SIGNIFICANCE: Natl State Local	
GENERAL DESCRIPTION: Structural System 1. FOUNDATION: StoneBrickConcreteX_ConcreteBlock 2. WALL_STRUCTURE: Wood FramePost & BeamBallon FrameX_Other		
MAP (Indicate North in circle):	PHOTO	



Description of View: F_{ront} (south) elevation

Photographer: Scott Novak Negative with: S.R.R.C.

Negative File Number: SH-79-3-c/18

ADDITIONAL ARCHITECTURAL AND STRUCTURAL	DESCRIPTION:	
	•	
	·	
RELATED STRUCTURES AND CONTEXT:		
	,	
BOUNDARY AND ACREAGE DESCRIPTION:		
<pre> acres bounded by north-k west-Syvinski </pre>	iely, south-Main Avenue, east Kie	ely,
REFERENCES:		
STATEMENT OF SIGNIFICANCE (Evaluation &)	Historical Associations):	
·		
	•	·
		·
(
		. {
SURROUNDING ENVIRONMENT: Open Land y Woo. Densely Built Up Residential Comme	dlandScattered_BldgsModerately_Bu	ilt Up X
Roadside Strip Development Other	rcialIndustrialAgricultural	
Recorded By: Herb Bubert		

Date: 2/14/79

Scott Novak

Strafford Rockingham Regional Council 99 Water Street, Exeter, New Hampshire

Phone: (603) 778-0885

· · · · · · · · · · · · · · · · · · ·	- Commong	
TOWN: South Hampton COUNTY: Rockingham	UTM: Z19 /E340620 /N 4748910	
SURVEY NUMBER: 64	USGS QUAD: Exeter Quad 7.5' Series	
COMMON NAME: Chair Hill Farm	FUNCTIONAL TYPE: Farmhouse	
HISTORIC NAME:	PRESENT USE: Agricultural/Residential	
LOCATION: .05 mile W of stateline, N side Main Avenue	ARCHITECT/BUILDER: Unknown	
OWNER: Mrs. Zygmont Syvenski	CONDITION: Exc. Good X Fair Poor Ruins	
ADDRESS: Main Avenue South Hampton, NH.	INTEGRITY: Original Site x Moved	
MAP & PARCEL #: 2-56	(When:)	
DATE: 1912	Major alterations & date:	
SOURCE: S. Embree		
STYLE: Vernacular	LEVEL/SIGNIFICANCE: Natl State Local	
GENERAL DESCRIPTION: Structural System 1. FOUNDATION: Stone XBrick Concrete Concrete Block 2. WALL STRUCTURE: Wood Frame Post & Beam Ballon Frame X Other Load Bearing Masonry Stone Brick Concrete Block Other Other Originally 3. WALL COVERING: Clapboard X Wood Shingle Board & Batten Shiplap Aluminum Novelty Stucco Stone Brick Sheet Metal Asphalt Shingles Vinyl Asphalt Sheeting Composite Board Other Asbestos Shingles 4. ROOF SHEATHING: Wood Shingle Apshalt Shingle X Standing Seam Tim Slate Pressed Metal Sheet Metal Rolled Asphalt Other 5. ENGINEERING STRUCTURE: 6. OTHER: # of Stories 2½ # of Bays 3x2 Approx. Dimensions 25' x 30' Roof Style: Gable X Hip Gambrel Flat Shed Mansard Jerkinhead Monitor Sawtooth Other Appendages: Porches Towers Dormers Bay Windows Ells Chimneys Wings Cupolas Sheds Garage Other Entry Location: Center Sidehall Other		
MAP (Indicate North In circle):	PHOTO	





Porto button

Description of View: Front (south)
Side (east)(related barn)

Photographer: Scott Novak Negative with: S.R.R.C. Negative File Number: SH-79-3-c/#19 & 20

This early 20th century vernacular structure sits on a granite slab foundation. It has Greek Revival massing, gable end facing the street, and the main entry in the gable end. The entry door is located within a plain, one story, hipped roof porch. Treatment at the eaves consists of a boxed cornice with a wide molded frieze, and gable end returns. All windows are two over two with plain surrounds.

RELATED STRUCTURES AND CONTEXT:

There is a large barn behind the house.

BOUNDARY AND ACREAGE DESCRIPTION:

12 acres bounded to the north-Mazur, south-Main Avenue, east-Kiely & Levesque, west-Palmer & Mertinooke.

REFERENCES:

STATEMENT OF SIGNIFICANCE (Evaluation & Historical Associations):

This is a plain utilitarian structure, typical of early 20th century vernacular architecture. Its significance derives from the harmonious way in which it blends with its surrounding agricultural environment.

SURROUNDING ENVIRONMENT: Open Land \underline{x} Woodland Scattered Bldgs \underline{x} Moderately Built Up Densely Built Up Residential Commercial Industrial Agricultural \underline{x} Roadside Strip Development Other

Recorded By: Herb Bubert Scott Novak

Date: 2/14/79

Strafford Rockingham Regional Council

99 Water Street, Exeter, New Hampshire.

Phone: (603) 778-0885

Contributing

TOWN: South Hampton COUNTY: Rockingham	UTM: Z 19 /E 340505 /N 4748890
SURVEY NUMBER: 67	USGS QUAD: Exeter Quad 7.5' Series
COMMON NAME: Mertinooke House	FUNCTIONAL TYPE: Residential
HISTORIC NAME: Jeremiah Ordway House	PRESENT USE: Residential
LOCATION: .14 mile W of State line N side Main Avenue	ARCHITECT/BUILDER: Josiah Sawyer
OWNER: Anne & Mary Mertinooke	CONDITION: Exc. x Good Fair Poor Ruins
Anness. Main Avenue	INTEGRITY: Original Site x Moved
MAP & PARCEL #: 2-55	(When:)
DATE: c. 1720	Major alterations & date:
SOURCE: S. Embree, H. Bubert, S. Novak	·
STYLE: Georgian Saltbox	LEVEL/SIGNIFICANCE: Natl_State_Local_x
CENEDAL DESCRIPTION: Structural System	
GENERAL DESCRIPTION: Structural System Fieldstone	
 FOUNDATION: Stone x Brick Concrete C WALL STRUCTURE: Wood Frame Post & Beam 	oncrete BlockOther
Load Bearing Masonry Stone Brick	Concrete Block Other
MetalIronSteelOther	
Other	V Roand & Patton Chinian Aluminum
Novelty Stucco Stone Brick Sh	eet Metal Asphalt Shingles Vinyl
Asphalt Sheeting Composite Board	Other
4. ROOF SHEATHING: Wood Shingle Apshalt S	
Pressed Metal Sheet Metal Rolled 5. ENGINEERING STRUCTURE:	Asphart Other
6. OTHER:	201 Y 201
# of Stories 2½ # of Bays 5x2Approx.	Dimensions 30' A 20'
Roof Style: Gable Hip Gambrel F Monitor Sawtooth Other Saltbo	rac Shed Mansard Jerkinnead
Appendages: Porches Towers Dormer	s Bay Windows Ells Chimneys:
Wings Cupolas Sheds Garage Entry Location: Center X Sidehall 0	Other walkway to 2 car garage
Littly Location: Center x Sidenail 0	· · · · · · · · · · · · · · · · · · ·
MATORIX III II	- Duoto
MAK@Indicate North in ci@c%e):	PHOTO
	The state of the s
V N	
V	the second of th
Company of the second of the s	Cause aux versual control and a
	•
Main Ave	
Company of the second s	Description of View: Front (south) Side (west)
V V V	Dade (west)
	Photographer: Scott Novak
1 V	Negative with: S.R.R.C.

This superb example of a Georgian saltbox is characterized by its simplicity of ornamentation and massive central chimney. The main features of this two and one-half story structure include: a raised-panel center entry door which has a transom with lights; nine-over-six windows on the first story and six- over six on the second; close raking and lateral eaves; narrow, plain corner boards; and a fieldstone foundation.

DEL	ATED	STRUCTURES	VND	CONTEVE.	
KHI	AILH	21KUUTUKE2	AND	LUNIEXI:	

BOUNDARY AND ACREAGE DESCRIPTION:

 $1\frac{1}{2}$ Acres bounded on the N by Palmer, E by Syvenski, S by Main Avenue, and W by Palmer.

REFERENCES:

STATEMENT OF SIGNIFICANCE (Evaluation & Historical Associations):

Built c. 1720, the Jeremiah Ordway house is the only Georgian saltbox style home in South Hampton making it worthy of preservation. It has retained its architectural integrity and the additions, similar in color, texture and mass successfully maintain the Georgian style. Aesthetically pleasing, the home is a visual anchor along this section of Main Avenue.

SURROUNDING ENVIRONMENT: Open Land \underline{x} Woodland Scattered Bldgs \underline{x} Moderately Built Up Densely Built Up Residential Commercial Industrial Agricultural \underline{x} Roadside Strip Development Other

Recorded By: Herb Bubert Scott Novak

Date: 2/18/179

TOWN: South Hampton COUNTY: Rockingham	UTM: Z /E /N
SURVEY NUMBER: Empty Lot "B"	USGS QUAD:
COMMON NAME:	FUNCTIONAL TYPE:
HISTORIC NAME:	PRESENT USE:
LOCATION: N.E. site of Main Ave., bounded SW by Main Ave.; NW by 2-53; SE by	ARCHITECT/BUILDER:
OWNER: Wallace S. & Olive Sites 55 & 56	CONDITION: Exc. Good Fair Poor Ruins.
ADDRESS: M. Adams 5371 Weller Ave., Jacksonville, FLA	INTEGRITY: Original Site Moved Date
MAP & PARCEL # : 2-54	Major Alterations & Date:
DATE:	·
SOURCE:	
STYLE:	LEVEL/SIGNIFICANCE: NatlStateLocal
GENERAL DESCRIPTION: Structural System	
1. # Stories # Bays Approx. Dimension	nsWindow Sash
Roof Style: GableHipGambrelFlat MonitorSawtoothOther	ShedMansardJerkinhead
Appendages: PorchesTowersDormers	
WingsCupolasShedsGa	rageOther
Entry Location: CenterSidehallOther.	
2. FOUNDATION: Random RubbleCut Granite Other	BrickConcreteConcrete Block
3. WALL STRUCTURE:	
Wood Frame: Post & BeamBalloon Fram	
Load Bearing Masonry: StoneBrick Metal: IronSteelOther	
Aluminum—Novelty—Stucco—Stone—	Board & BattenShiplap BrickSheet MetalAsphalt Shingles
VinylAsphalt SheetingComposite	BoardOther
5. ROOF SHEATHING: Wood ShingleAsphalt S	hingleStanding Seam TinSlate
Pressed MetalSheet MetalRolled	AsphaltGravelOther
C ENCINEEDING STRUCTURE.	
6. ENGINEERING STRUCTURE:	
MAP (Indicate North in circle):	РНОТО
	РНОТО
	РНОТО
	РНОТО
	PHOTO
	РНОТО
	РНОТО
	РНОТО
	PHOTO Description of View:
	Description of View: Negative File Number:
	Description of View:

ARCHITECTURAL OR STRUCTURAL DES	SCRIPTION:
	ety lot. No built site features. Open field ending to woodland.
•	
RELATED STRUCTURES AND CONTEXT:	
STATEMENT OF SIGNIFICANCE (Eval	uation & Historical Associations):
Mainta	ins integrity of rural streetscape.
REFERENCES:	
MAP DATA:	
SURROUNDING ENVIRONMENT: Open L Densely Built UpResidential Roadside Strip DevelopmentC	andWoodlandScattered BldgsModerately Built Up CommercialIndustrialAgricultural Other
BOUNDARY AND ACREAGE DESCRIPTION	ON: 9.4 acres
Recorded By:	Date:

Strafford Rockingham Regional Council

99 Water Street, Exeter, New Hampshire

Phone: (603) 778-0885

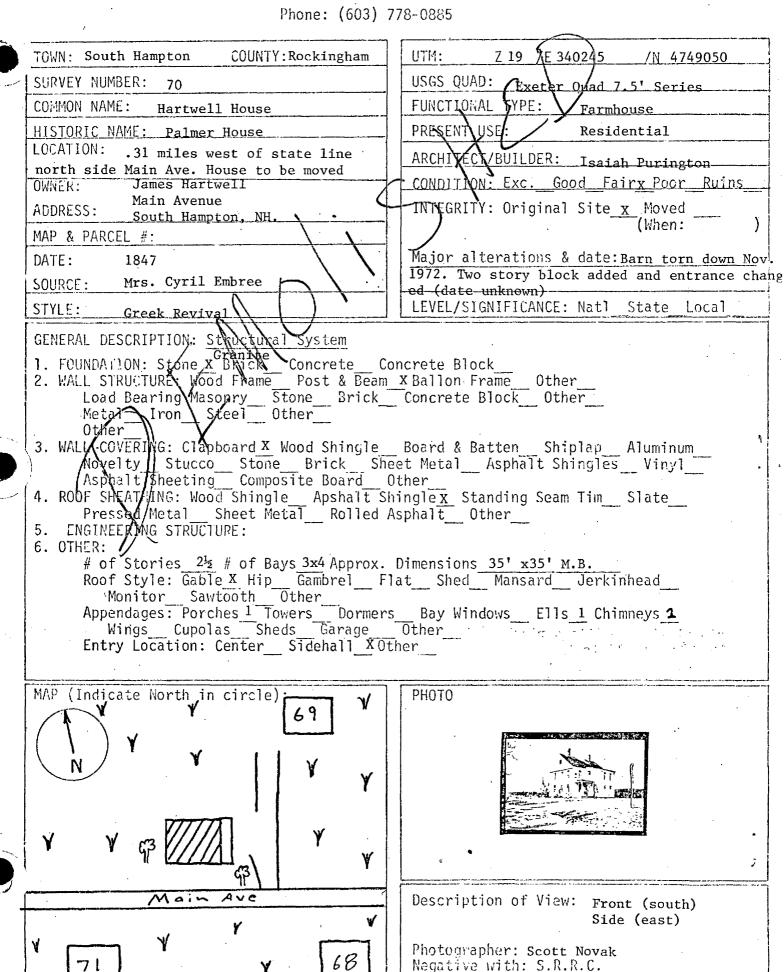
-0885 Inturior

Photographer: Scott Novak Negative with: S.R.R.C. Negative File Number: SH-79-3-c/25

TOWN: South Hampton COUNTY Rockingham	UTM: Z 19 /E 340280 /N 4749020		
SURVEY NUMBER: 69	USGS QUAD: Exeter (uad 7.5' Series		
COMMON NAME: Hartwell House	FUNCTIONAL TYPE: Residential		
HISTORIC NAME:	PRESENT USE: Residential		
LOCATION: .3 W of stateline, N side of	ARCHITECT/BUILDER: Unknown		
Main Avenue set back OWNER: James Hartwell	CONDITION: Exc. Good Fair Poor Ruins		
Main Avenue	INTEGRITY: Original Site X Moved		
ADDRESS: South Hampton, NH. MAP & PARCEL #: 2-53	(When:)		
DATE: 1978	Major alterations & date:		
SOURCE: Mrs. Cyril Embree	Tagor arecraerons a date.		
STYLE: Modern "Colonial"	LEVEL/SIGNIFICANCE: Natl State Local		
	ELITELY STAIRT TO MICE. Mach State Education		
GENERAL DESCRIPTION: Structural System			
<pre>1. FOUNDATION: Stone Brick Concrete X C 2. WALL STRUCTURE: Wood Frame Post & Beam</pre>	oncrete Block Ballon Frame 7 Othor		
Load Bearing Masonry Stone Brick			
Metal_ Iron Steel Other			
Other	Board & Batten Shiplan Aluminum		
Novelty Stucco Stone Brick Sh	eet Metal Asphalt Shingles Vinvl		
Asphalt Sheeting Composite Board	Other		
4. ROOF SHEATHING: Wood Shingle Apshalt S Pressed Metal Sheet Metal Rolled	d Asphalt Other		
5. ENGINEERING STRUCTURE:			
6. OTHER: # of Stories 2 # of Bays4x3 Approx.	Dimensions		
Roof Style: Gable X Hip Gambrel F	lat Shed Mansard Jerkinhead		
MonitorSawtooth_Other Appendages: PorchesTowersDormer			
Wings of Cupolas Sheds of Garage	SBay windowsElis_1 Chimneys_2 Other		
Entry Location: Center Sidehall0	ther		
MAP (Indicate North in circle):	PHOTO		
	with the same of the same of the same of		
·			
l			
	Description of View:Front (south)		
	Side (east)		

ADDITIONAL ARCHITECTURAL AND STRUCTURAL DESCRIPTION:	•
	•
•	
RELATED STRUCTURES AND CONTEXT:	i
BOUNDARY AND ACREAGE DESCRIPTION:	
48 acres north-Wilhelm/Merrill, south-Ma	in Avenue, east-Merrill/
Mazur/Palmer, west-Sewell	
REFERENCES:	•
STATEMENT OF SIGNIFICANCE (Evaluation & Historical Associ	iations):
	·
(
, , , , , , , , , , , , , , , , , , ,	•
F. ~	
6	
SURROUNDING ENVIRONMENT: Open Landy Woodland Scattered	t Bldgs y Moderately Ruilt Un
SURROUNDING ENVIRONMENT: Open Landy Moodland Scattered Densely Built Up Residential Commercial Industria	al Agricultural x
Roadside Strip Development_ Other	
Recorded By:	
nero bubert	Date: 2/14/79
Scott Novak	ua LE; C/ 14//7

Strafford Rockingham Regional Council
99 Water Street, Exeter, New Hampshire
Phone: (603) 778-0885



Negative File Number: SH-79-3-c/#26

The Hartwell House was built c. 1847 and exhibits many characteristics of the Greek Revival style. The massing of the main block is typically Greek Revival and the house is situated with its pedimented gable end facing the street. Other Greek Revival features include: a boxed cornice; wide corner boards suggesting pilasters; six over six windows (on the second story); and sidelights extending the height of the door. A two story wing has been added (date unknown) to the east and is now the main entry way. It has a five panel door arranged four vertically and one horizontally. The entry has an open porch which is supported by a free standing, tapering, polygonal column.

It is probable that the original door was a sidehall entry located on the gable end where there is now a window, and that the open porch was built at the same time as the wing. The house rests on a granite block foundation and has a medium pitched roof topped by two narrow chimneys, one of which has a corbelled cap.

RELATED.	STRUCTURES	ΔND	CONTEXT:

BOUNDARY AND ACREAGE DESCRIPTION:

Forty-eight acres bounded on the north-Wilhelm and Merrill, east-Merrill, Mazur, and Palmer, south-Main Avenue, and west-Sewell.

REFERENCES:

STATEMENT OF SIGNIFICANCE (Evaluation & Historical Associations):

The Hartwell house is an imposing presence on the landscape. Though the barn was torn down in 1972, the house with its 48 acres of open fields makes a strong statement about rural nineteenth century life in South Hampton and serves as a visual link to its agricultural heritage.

The 1892 map lists the owner as G.B. Palmer. (This house was torn down in 1979, after this survey was begun.

SURROUNDING ENVIRONMENT: Open Land <u>x</u> Woodland <u>Scattered Bldgsx Moderately Built Up</u> <u>Densely Built Up Residential Commercial Industrial Agricultural x</u> Roadside Strip Development Other

Recorded By:

Herb Bubert Scott Novak

Date: 2/14/79

MISTURIO I RESERVATION ASSISTANCE I ROSEST

Strafford Rockingham Regional Council 99 Water Street, Exeter, New Hampshire

Phone: (603) 778-0885 Contributing

TOWN: South Hampton COUNTY: Rockingham	UTM: Z 19 /E 340150 /N 4749100
SURVEY NUMBER: 72	USGS QUAD: Exeter Quad 7.5' Series
COMMON NAME: Sewell House	FUNCTIONAL TYPE: Farmhouse
HISTORIC NAME: Page Homestead	PRESENT USE: Residential
LOCATION: .4 miles W of Stateline N side	ARCHITECT/BUILDER: Unknown
of Main Avenue OWNER: Jasper Sewell	CONDITION: Exc. x Good Fair Poor Ruins
Main Arranga	INTEGRITY: Original Site Moved x
ADDRESS: South Hampton, NH.	(When: 1906)
MAP & PARCEL #: 2-52 DATE: c. 1900	Major alterations & date:
SOURCE: C. Embree, S. Novak, H. Bubert	
STYLE: Colonial Revival	LEVEL/SIGNIFICANCE: Natl Statex Local
GENERAL DESCRIPTION: Structural System	
1. FOUNDATION: Stone X Brick Concrete Co	ncrete Block
2. WALL STRUCTURE: Wood Frame Post & Beam	Ballon Frame x Other
Load Bearing Masonry Stone Brick Metal Iron Steel Other	_ Concrete Block Other
Other	
13. WALL COVERING: Clapboard x Wood Shingle	Board & Batten Shiplap Aluminum
Novelty Stucco Stone Brick She Asphalt Sheeting Composite Board C	ther
4. ROOF SHEATHING: Wood Shingle Apshalt Sh	ringle X Standing Seam Tim Slate
Pressed Metal Sheet Metal Rolled A 5. ENGINEERING STRUCTURE:	sphalt_Other_
6. OTHER:	
# of Stories <u>2½</u> # of Bays <u>5x3</u> Approx. Roof Style: Gable <u>X</u> Hip <u>Cambrel</u> Fl	Dimensions 25' x 30' M.B.
Monitor Sautooth Othor	
Appendages: Porches 3 Towers Dormers Wings Cupolas Sheds Garage	Bay Windows Ells Chimneys 2
Entry Location: Center x Sidehall Ot	_utner her
A state A	<u></u>
MAP (Indicate North in circle):	РНОТО
A V V	
N GARAGE	J. Commission of the Commissio
V Minimals	
Porch Porch	
\\\\\\\\\\\\\\\\\\\\\\\\\\\\\\\\\\\\\\	
MAIN AVE.	Description of View: Front (south)
	Side (west)
W W V V	Photographer: Scott Novak
73 V v 71	Negative with: S.R.R.C. Negative File Number: SH-79-3-c/#29

The Sewell house is a good example of the Colonial Revival style characterized by its large portico, balustrades, and prominent roof. The center entry has a one story portico supported by square columns and topped with an ornamental balustrade. The same style balustrade can be found above the screened porch located to the east. Another feature is the recessed porch located on the west front facade. It has a free standing square column and a suspended balustrade. The medium pitched roof is topped by two narrow chimneys with corbelled caps. The treatment at the eaves is a boxed cornice with a wide molded frieze and gable end returns. The corner boards include one piece of molding at the top, suggesting capitals. All of the windows on the main block are two over two with plain surrounds. The house rests upon a stone foundation with a brick facing.

RELATED STRUCTURES AND CONTEXT:
Separate 2 car garage and shed.

BOUNDARY AND ACREAGE DESCRIPTION:

Forty-four acres bounded on the north-unknown, east-Hartwell, south-Main Avenue, and west-Currier and Berry

REFERENCES:

(1) Notes of Mrs. Cyril Embree, Local Historian, South Hampton

STATEMENT OF SIGNIFICANCE (Evaluation & Historical Associations): Built c. 1900 the Sewell House was once located in Newton along the trolley line from Amesbury and was known as "The Piggery" where rum could be purchased by inirsty travelers. The Paige brothers moved the house in 1906. (1) This rambling late 19th century farmhouse blends in well with the other houses on Main Avenue and adds character to this section of the town.

SURROUNDING ENVIRONMENT: Open Land \underline{x} -Woodland Scattered Bldgs \underline{x} Moderately Built Up Densely Built Up Residential Commercial Industrial Agricultural x Roadside Strip Development Other

Recorded By: Herb Bubert Scott Novak

Date: 2/15/79

HISTORIC PRESERVATION ASSISTANCE LAUGEOF

Strafford Rockingham Regional Council

99 Water Street, Exeter, New Hampshire

Phone: (603) 778-0885 Contributing

TOWN: South Hampton COUNTY: Rockingham	UTM: Z 19 /E 340085 /N 4749075
SURVEY NUMBER: 73	USGS QUAD: Exeter Quad 7.5' Series
COMMON NAME: Griset House	FUNCTIONAL TYPE: Farmhouse
HISTORIC NAME: David Currier House	PRESENT USE: Residential
LOCATION: .44 miles W of State Line south side of Main Avenue	ARCHITECT/BUILDER: Unknown
OWNER: . Brian Griset	CONDITION: Exc. Good x Fair Poor Ruins
ADDRESS. Main Avenue	INTEGRITY: Original Sitex Moved
MAP & PARCEL #: 2-67A	(When:)
DATE: c. 1870	Major alterations & date:
SOURCE: S. Novak, H. Bubert, C. Fonda	
STYLE: Late 19th century Vernacular	LEVEL/SIGNIFICANCE: Natl State Local X
GENERAL DESCRIPTION: Structural System	
1. FOUNDATION: Stone X Brick X Concrete Co	ncrete Block
2. WALL STRUCTURE: Wood Frame Post & Beam	Ballon Frame x Other
Load Bearing Masonry Stone Brick Metal Iron Steel Other	Concrete Block Other
Other	
3. WALL COVERING: Clapboard X Wood Shingle Novelty Stucco Stone Brick She	Board & Batten Shiplap Aluminum Let Metal Asphalt Shipples Vinvl
Asphalt Sheeting Composite Board C	other
4. ROOF SHEATHING: Wood Shingle Apshalt Sheet Metal Rolled A	ringle_x Standing Seam Tim Slate Asphalt Other
5. ENGINEERING STRUCTURE:	
6. OTHER: # of Stories 2% # of Bays 5-4 Approx.	Dimensions 221 - 201 W.P.
# of Stories <u>2½</u> # of Bays <u>5x4</u> Approx. Roof Style: Gable X Hip Gambrel Fl	at Shed Mansard Jerkinhead
Monitor Sawtooth Other Appendages: Porches 2 Towers Dormers	Bay Windows Flls & Chimneys A
Wings Cupolas Sheds 2 Garage	Other
Entry Location: Center x Sidehall Ot	her
	,
MAP (Indicate aprth in circle):	РНОТО
NU	
	I Human
77777 V 74	The state of the s
Y /////	
4 68	
	4
Main Ave	Description of View: Front (north)
Y Y	Side (south)
75	Photographer: Scott Novak
Y Y L	Negative with: S.R.R.C. Negative File Number: SH-79-3-c/#30

Built c. 1870, the Griset house exhibits Federal, Greek Revival, and Italianate details. Federal characteristics are visible in the massing, symetrical fenestration, low pitched roof, and shutters on all the front facade windows. Greek Revival details include a boxed cornice with a wide molded frieze and gable end returns supported by pilasters. Finally, the Italianate style is evident in the projecting flat roof doorhood which is supported by heavy brackets with ornamental drop pendants.

The center entry to this two and one-half story structure has double-leaf doors. All of the windows are two-over two with architrave trim and the house rests on a stone and brick foundation.

There is an enclosed porch to the west with six over six windows and an open porch to the east supported by square columns with decorative balusters. The open porch serves as an entrance to a two story ell with a gable roof and two-over-two windows.

RELATED STRUCTURES AND CONTEXT:

BOUNDARY AND ACREAGE DESCRIPTION:

Seven acres bounded on the north-Main Avenue, east-Ella Currier, south-Donald Currier and west-Donald Currier

REFERENCES: Religious History of South Hampton, Newsletter 1881, page 31.

STATEMENT OF SIGNIFICANCE (Evaluation & Historical Associations):

The fine rambling farmhouse in conjunction with the Sewell House (site #72) provides an important link to South Hampton's past. Overlooking Main Avenue from a small hill, the house is a visual anchor and maintains the rural character of the surrounding environment. The house is on the site of the old David Currier house which, in 1783, served as a Baptist meeting place.

SURRCUNDING ENVIRONMENT: Open Land $_{\rm X}$ Woodland Scattered Bldgs $_{\rm X}$ Moderately Built Up Densely Built Up Residential Commercial Industrial Agricultural Roadside Strip Development Other

Recorded By:

Herb Bubert Scott Novak

Date: 2/15/79

Strafford Rockingham Regional Council

99 Water Street, Exeter, New Hampshire

Phone: (603) 778-0885	Phone:	(603)	778-0885	
-----------------------	--------	-------	----------	--

TOWN: South Hampton COUNTY: Rockingham	UTM: Z19 /E 340035 /N 4749090
SURVEY NUMBER: 74	USGS QUAD: Exeter Cuad 7.5' Series
COMMON NAME: Donald Currier House	FUNCTIONAL TYPE: Residential
HISTORIC NAME:	PRESENT USE: Residential
LOCATION: .49 W of stateline, S side Main Avenue	ARCHITECT/BUILDER: Unknown
OWNER: Donald Currier	CONDITION: Exc. y Good Fair Poor Ruins
ADDRESS: Main Avenue South Hampton, NH.	INTEGRITY: Original Site X Moved
MAP & PARCEL #: 2-68	(When:)
DATE: 1971	Major alterations & date:
SOURCE: Mrs. Cyril Embree	
STYLE: "Cape"	LEVEL/SIGNIFICANCE: Natl State Local
GENERAL DESCRIPTION: Structural System	
1. FOUNDATION: Stone Brick Concrete X Co 2. WALL STRUCTURE: Wood Frame Post & Beam Load Bearing Masonry Stone Brick Metal Iron Steel Other Other 3. WALL COVERING: Clapboard Wood Shingle X Novelty Stucco Stone Brick She Asphalt Sheeting Composite Board O 4. ROOF SHEATHING: Wood Shingle Apshalt She Pressed Metal Sheet Metal Rolled A 5. ENGINEERING STRUCTURE: 6. OTHER: # of Stories 1½ # of Bays4x2 Approx. Roof Style: Gable X Hip Gambrel Fl Monitor Sawtooth Other Appendages: Porches Towers Dormers Wings Cupolas Sheds Garage Entry Location: Center X Sidehall Ot	Board & Batten Shiplap Aluminum et Metal Asphalt Shingles Vinyl ther inglex Standing Seam Tim Slate sphalt Other Dimensions at Shed Mansard Jerkinhead Shed dormer X Bay Windows Ells Chimneys 1 Other her
MAP (Indicate North in circle):	РНОТО

Description of View: F_{ront} (north)

Photographer: Scott Novak Negative with: S.R.R.C.

Side (east)

ADDITIONAL ARCHITECTURAL AND STRUCTURAL DESCRIPTION:	
	•
	•
RELATED STRUCTURES AND CONTEXT: Separate shed, separate garage, been used con	marcial
Separate shed, separate garage, been used con	miercrar
BOUNDARY AND ACREAGE DESCRIPTION:	
29 acres north-Main Avenue, south-Powwow Rive	r, east-Guiset,
west-Gautreau/John Santosussso	
REFERENCES:	•
	•
CTATEMENT OF CLOUTELOANOE /E. J A H	\
STATEMENT OF SIGNIFICANCE (Evaluation & Historical Associations	9) :
$oldsymbol{\dot{\epsilon}}$	
SURROUNDING ENVIRONMENT: Open Land Woodland Scattered Bldgs Densely Built Up Residential Commercial Industrial Ac	$_{ extbf{X}}$ Moderately Built Up ricultural $_{ extbf{X}}$
Roadside Strip Development Other Industrial Ac	ricultural \underline{x}
Recorded By: Herb Bubert	

Date: 2/15/79

Scott Novak

Strafford Rockingham Regional Council

99 Water Street, Exeter, New Hampshire

TOWN: South Hampton COUNTY: Rockingham

COMMON NAME: Harold Currier House

LOCATION: .51 W of stateline, N side

SURVEY NUMBER: 75

HISTORIC NAME:

Phone: (603) 778-0885

UTM: Z 19/E 339990 /N 4749185

USGS QUAD: Exeter Cuad 7.5' Series

FUNCTIONAL TYPE: Residential

PRESENT USE: Residential

ARCHITECT/BUILDER: Unknown

CONDITION: Exc. XGood Fair Poor Ruins

INTEGRITY: Original Site X Moved

(When:)

Major alterations & date:

Intrusion

of Main Avenue Harold Currier OWNER: Main Avenue ADDRESS: South Hampton, NH. MAP & PARCEL #: 2-5/ 1940 DATE: SOURCE: Mrs Cyril Embree STYLE: Cape LEVEL/SIGNIFICANCE: Natl State Local GENERAL DESCRIPTION: Structural System FOUNDATION: Stone Brick Concrete Concrete Block
 WALL STRUCTURE: Wood Frame Post & Beam Ballon Frame Other Load Bearing Masonry Stone Brick Concrete Block Other
Metal Iron Steel Other Other 3. WALL COVERING: Clapboard X Wood Shingle Board & Batten Shiplap Aluminum Novelty Stucco Stone Brick Sheet Metal Asphalt Shingles Vinyl Asphalt Sheeting Composite Board Other

4. ROOF SHEATHING: Wood Shingle Apshalt Shingle X Standing Seam Tim Slate Pressed Metal Sheet Metal Rolled Asphalt Other

5. ENGINEERING STRUCTURE:
6. OTHER:

of Stories 1½ # of Bays 5x2Approx. Dimensions
Roof Style: GableX Hip Gambrel Flat Shed Mansard Jerkinhead
Monitor Sawtooth Other
Appendages: Porches Towers Dormers Bay Windows Ells Chimneys 1
Wings Cupolas Sheds Garage Other walkway to 2 car garage Entry Location: Center Sidehall Other

MAP (Indicate North in circle):

РНОТО



Description of View: Front (south)
Side (east)

Photographer: Scott Novak Negative with: S.R.R.C.

Manation File Numbers of DA 7 2/24

ADDITIONAL ARCHITECTURAL AND ST	RUCTURAL DESCRIPTION:	,
		*
•		• • •
RELATED STRUCTURES AND CONTEXT:		
		•
BOUNDARY AND ACREAGE DESCRIPTION 3 acres bounded to west-Berry REFERENCES:	N: the north-Berry, south-Main Avenue	e, east-Sewell
	uation & Historical Associations):	
OTALLELLY OF STUNITIONNEL (LVA)	dation a mistorical Associations).	
SURROUNDING ENVIRONMENT: Open L Densely Built Up Residentia	.and $_{ m X}$ Woodland Scattered Bldgs $_{ m X}$ Moderal Commercial Industrial Agricultura	tely Built Up

Strafford Rockingham Regional Council

99 Water Street, Exeter, New Hampshire

Phone: (603) 778-0885

Inturior

Photographer: Scott Novak Negative with: S.R.R.C. Negative File Number: 24-70-3-6/32

TOWN: South Hampton COUNTY Rockingham	UTM: Z 19/E 339950 /N 4749130				
SURVEY NUMBER: 76	USGS QUAD: Exeter Cuad 7.5' Series				
COMMON NAME: Gautreau House	FUNCTIONAL TYPE: Residential				
HISTORIC NAME:	PRESENT USE: Residential				
LOCATION: .59 state line S side of Main Avenue	ARCHITECT/BUILDER: Unknown				
OWNER: Norman Gautreau	CONDITION: Exc. X Good Fair Poor Ruins				
ADDRESS: Main Avenue South Hampton, NH.	INTEGRITY: Original Site Moved				
MAP & PARCEL #: $2-69$	(When:)				
DATE: c.1958	Major alterations & date:				
SOURCE: Scott Novak Herb Bubert					
STYLE: Ranch Style	LEVEL/SIGNIFICANCE: Natl State Local				
GENERAL DESCRIPTION: Structural System					
1. FOUNDATION: Stone Brick Concrete X Concrete Block 2. WALL STRUCTURE: Wood Frame Post & Beam Ballon Frame X Other Load Bearing Masonry Stone Brick Concrete Block Other Metal Iron Steel Other Other 3. WALL COVERING: Clapboard Wood Shingle Board & Batten Shiplap Aluminum Novelty Stucco Stone Brick Sheet Metal Asphalt Shingles Vinyl Asphalt Sheeting Composite Board Other Plywood simulating vert. barnboa 4. ROOF SHEATHING: Wood Shingle Apshalt Shingle Standing Seam Tim Slate Pressed Metal Sheet Metal Rolled Asphalt Other 5. ENGINEERING STRUCTURE: 6. OTHER: # of Stories # of Baysing Approx. Dimensions Roof Style: Gable X Hip Gambrel Flat Shed Mansard Jerkinhead Monitor Sawtooth Other Appendages: Porches Towers Dormers Bay Windows Ells Chimneys 1 Wings Cupolas Sheds Garage Other Garage under house Entry Location: Centery Sidehall Other					
MAP (Indicate North in circle):	PHOTO PHOTO				
	Description of View: Front (north) Side (east)				

ADDITIONAL ARCHITECTURAL AND STRUCTURAL DESCRIPTION:	
	•
	_
	e pr
	·
RELATED STRUCTURES AND CONTEXT:	
•	
BOUNDARY AND ACREAGE DESCRIPTION: 1 acre bounded to the north-Main Avenue, south-	John Santosug esa
east-Donald Currier, west-John Santosuosso	odan bantobugaso
REFERENCES:	•
	·
STATEMENT OF SIGNIFICANCE (Evaluation & Historical Associations):	
	·
SURROUNDING ENVIRONMENT: Open Land Woodland Scattered Bldgsx Densely Built Up Residential Commercial Industrial Agri Roadside Strip Development Other	Moderately Built Upcultural_y
Recorded By: Herb Bubert	
Scott Novak	Date: 2/15/79

MISTURIC PRESERVATION ASSISTANCE TROCEST

Strafford Rockingham Regional Council 99 Water Street, Exeter, New Hampshire

Phone: (603) 778-0885 Contributing

TOWN: South Hampton COUNTY: Rockingham	UTM: Z 19 /E 339850 /N 4749175				
SURVEY NUMBER: 77	USGS QUAD: Exeter Quad 7.5' Series				
COMMON NAME: Santosuosso House	FUNCTIONAL TYPE: Farmhouse				
HISTORIC NAME: The Parker Merrill House	PRESENT USE: Residential				
LOCATION: .6 W from the Stateline S side	ARCHITECT/BUILDER: Unknown				
Main Avenue OWNER: John Santosuosso	CONDITION: Exc.x Good Fair Poor Ruins				
Anness. Main Avenue	INTEGRITY: Original Site x Moved				
MAP & PARCEL #: 2-70	(When:)				
DATE: c. 1830	Major alterations & date: Porches added				
SOURCE: Scott Novak Herb Bubert	(date unknown)				
STYLE: Late Federal	LEVEL/SIGNIFICANCE: Natl State xLocal				
GENERAL DESCRIPTION: Structurel System					
1. FOUNDATION: Stone x Brick Concrete Co	oncrete Block				
Load Bearing Masonry Stone Brick Metal Iron Steel Other	Concrete Block Uther_				
Other	Decord (Desistant Clair I and				
3. WALL COVERING: Clapboard_x Wood Shingle_ Novelty Stucco Stone Brick Sho	board & BattenShiplap Aluminum • eet Metal — Asphalt Shingles — Vinvl				
Novelty Stucco Stone Brick Sho Asphalt Sheeting Composite Board (Other				
4. ROOF SHEATHING: Wood Shingle Apshalt Shingle Standing Seam Tim Slate Pressed Metal Sheet Metal Rolled Asphalt Other					
5. ENGINEERING STRUCTURE:					
6. OTHER: # of Stories 2½ # of Bays 5x3 Approx.	Dimensions 36' v 36' M R				
Roof Style: Gable_xHip_ Gambrel_ Fl	lat Shed Mansard Jerkinhead				
Monitor Sawtooth Other Appendages: Porches 3 Towers Dormers	S Ray Windows 1 Flls 1 Chimneys 5				
Wings Cupolas Sheds 1 Garage 1	Other				
Entry Location: Center x Sidehall Ot	cher				
MAP (Indicate North in circle):	РНОТО				
N. V " "					
I V BA					
77	The state of the s				
76 v v					
v Emilia / (
MAIN AVE.					
	Description of View: Front (north)				
I TO I	Side (east)				
	Photographer: Scott Novak				
v v v	Negative with: S.R.R.C.				
1	Negative File Number: SH-79-3-c/#33				

CONTRIONAL	ARCHITECTURAL	AMD	CTRUCTURAL	DECC	RIPTION.
ADDITIONAL -	ARCHITELIUKAL	AND	2 FROUTORAL	DESU	KIP LIUN.

The Santosuosso house is a large twin chimney Federal style structure which has had many additions (dates unknown). All of the entrances to the house have been enclosed by porches with the most prominent being the five bay of the front facade. The low pitched roof is topped by two large inset chimneys and the treatment at the eaves is a boxed cornice with gable end returns. The front corner boards are polygonal in design. Most of the windows are two over two with architrave trim. The house rests on a granite slab foundation. A two story ell with a gable roof extends to the south and has a multi-bay enclosed porch.

RELATED STRUCTURES AND CONTEXT:

WOUNDARY AND ACREAGE DESCRIPTION:

25 acres bounded north-Main Avenue, south-Powwow River, Amsler, east-Gertreau, Donald Currier, west-Michael Santosuosso, Jewell Street, Marsh, Anderson, Merrill

REFERENCES:

STATEMENT OF SIGNIFICANCE (Evaluation & Historical Associations):
Resting on a slight incline, this house is a visual anchor on the south
side of Main Avenue. The house is particularly significant as it was once
known as the Parker Merrill Tavern and was a stopping point for tired travelers
on their way to Newburyport.

SURROUNDING ENVIRONMENT: Open Land x Woodland Scattered Bldgs x Moderately Built Up Densely Built Up Residential Commercial Industrial Agricultural x Roadside Strip Development Other

Recorded By: Herb Bubert

Scott Novak
Date: 2/15/79

Strafford Rockingham Regional Council

1 Water Street, Exeter, New Hampshire

Phone: (603) 778-0885 Contributing

TOWN: South Hampton COUNTY: Rockingham	UTM: Z 19 /E 339840 /N 4749245	
SURVEY NUMBER: 78 & 80	USGS QUAD: Exeter Quad 7.5' Series	
COMMON NAME: Berry House	FUNCTIONAL TYPE: Farmhouse	
HISTORIC NAME: Tuxbury House	PRESENT USE: Residential	
LOCATION: .61 miles W of the Amesbury border on the N side of S Main Avenue.	ARCHITECT/BUILDER: Unknown	
OWNER: Richard Berry	CONDITION: Exc. X Good Fair Poor Ruins	
ADDRESS: South Main Avenue South Hampton, NH.	INTEGRITY: Original Site x Moved	
MAP & PARCEL #: 2-50	(When:)	
DATE: c. 1750	Major alterations & date:	
SOURCE: Richard Berry, S. Novak, H. Bubert		
STYLE: Georgian	LEVEL/SIGNIFICANCE: Natl State xLocal	
GENERAL DESCRIPTION: Structural System	•	
	oncrete Block	
 FOUNDATION: Stonex Brick Concrete C WALL STRUCTURE: Wood Frame Post & Beam 	X Ballon Frame Other	
Load Bearing Masonry Stone Brick Metal Iron Steel Other	_ Concrete Block Other	
Other		
3. WALL COVERING: Clapboard x Wood Shingle_	_ Board & Batten Shiplap Aluminum '	
Novelty Stucco Stone Brick Sh	eet Metal Asphalt Shingles Vinyl	
Asphalt Sheeting Composite Board 4. ROOF SHEATHING: Wood Shingle Apshalt S	hingle v Standing Seam Tim Slate	
4. ROOF SHEATHING: Wood Shingle Apshalt Shingle x Standing Seam Tim Slate Pressed Metal Sheet Metal Rolled Asphalt Other		
5. ENGINEERING STRUCTURE:		
6. OTHER: # of Stories 2½ # of Bays 5x3 Approx. Dimensions 40' x 40'		
Roof Style: Gable X Hip Gambrel Flat Shed Mansard Jerkinhead		
MonitorSawtoothOther Appendages: PorchesTowersDormersBay WindowsEllsChimneys		
Wings Cupolas Sheds 2 Garage Other		
Entry Location: Center x Sidehall 0	ther	
MAP (Indicate North in circle):	РНОТО	
Y Y Y		
	I WALTER THE	
N/ w 1 777//		
#80 13		
97		
\ \ \ \ \ \ \ \ \ \ \ \ \ \ \ \ \ \ \		
	# 78 # 80	
Main Ave.	•	
A h	Description of View: Front (south)	
GP	Side (west)	
79	Photographer: Scott Novak	
W V	Negative with: S.R.R.C. SH-79-3-c/#34 house	
W Comments of the Comments of	Negative File Number:	

This typical Georgian house is characterized by its massive central chimney, steeply pitched roof, symetrical fenestration, and plain ornamentation. The original six panel center entry door has sidelights on either side, and a louvered transom with lights, above. Pilasters support a full entablature over the door. The narrow windows are nine over nine on the first story, and nine over six on the second story, all with window caps. Cornice treatment is close raking eaves with fascia, and molded lateral eaves. The house has narrow, feathered clapboards, and the entire structure rests on a fieldstone foundation.

RELATED STRUCTURES AND CONTEXT: A seperate barn with a gable-roof (site #80) is located to the north. It has wood shingle siding and a fieldstone foundation. On the southeast facade a shed-roof shed has been added. This barn has been converted into an art studio.

BOUNDARY AND ACREAGE DESCRIPTION: 44 acres bounded to the north-Old Peck Road, south-Main Avenue, east-Currier and Jewell, west-Old Peak Road (Imbrescia).

REFERENCES:

STATEMENT OF SIGNIFICANCE (Evaluation & Historical Associations):

Plain and boxy in appearance, the Berry house is a good example of Georgian style architecture. Although this house has had many alterations, the alterations since 1960 have been to restore the interior of the house to its original appearance. When the old meeting house was being used by other denominations, the Baptists would meet here c. 1831. This house narrowly escaped destruction in the Hilltop fire of 1912, as it was located just to the east of the main portion of the town center that burned. The outside appearance of the home has retained its architectural integrity making it worthy of preservation.

SURROUNDING ENVIRONMENT: Open Land \underline{x} Woodland Scattered Bldgs Moderately Built Up Densely Built Up Residential \underline{x} Commercial Industrial Agricultural \underline{x} Roadside Strip Development Other

Recorded By: Scott Novak

Herb Bubert

Date: 2/15/79 exterior

Strafford Rockingham Regional Council

1 Water Street, Exeter, New Hampshire

Phone: (603)	778-0885 Intrusin
TOWN: South Hampton COUNTY: Rockingham	UTM: Z 19 /E 339805 /N 4749195
SURVEY NUMBER: 79	USGS QUAD: Exeter Quad 7.5' Series
COMMON NAME: Santosuosso House	FUNCTIONAL TYPE: Residential
HISTORIC NAME:	PRESENT USE: Residential
LOCATION: .62 miles west of State line, south side of Main Avenue	ARCHITECT/BUILDER: Unknown
OWNER: John Santosucsso	CONDITION: Exc. x Good Fair Poor Ruins
ADDRESS: Main Avenue South Hampton, NH.	INTEGRITY: Original Site x Moved
MAP & PARCEL #: 2-70 A	(When:
DATE: c. 1970	Major alterations & date:
SOURCE:	
STYLE: Modern "Cape" Style	LEVEL/SIGNIFICANCE: Natl State Local
GENERAL DESCRIPTION: Structural System 1. FOUNDATION: Stone	
MAP (Indicate North in circle):	РНОТО

Description of View: Front (north)

Negative File Number: SH-79-3-c/#35

Photographer: Scott Novak Negative with: S.R.R.C.

Side (east)

3. WALL COVERING: Clapboard Wood Shingle Novelty Stucco Stone Brick She Asphalt Sheeting Composite Board 0 4. ROOF SHEATHING: Wood Shingle Apshalt Sh Pressed Metal Sheet Metal Rolled A 5. ENGINEERING STRUCTURE: 6. OTHER: # of Stories $1\frac{1}{2}$ # of Bays 3x2 Approx. Roof Style: Gable Hip Gambrel Fl. Monitor Sawtooth Other Appendages: Porches Towers Dormers Wings Cupolas Sheds Garage Entry Location: Centerx Sidehall Ot MAP (Indicate North in circle):

ADDITIONAL ARCHITECTURAL AND STRUCTURAL DESCRI	PTION:
RELATED STRUCTURES AND CONTEXT:	
RELATED STRUCTURES AND CONTEXT.	
BOUNDARY AND ACREAGE DESCRIPTION: 25 acres bor Powwow River, Amsler, east-Gautreau, Donald Construction, Martin.	
REFERENCES:	
STATEMENT OF SIGNIFJCANCE (Evaluation & Histor	rical Associations):
SURROUNDING ENVIRONMENT: Open Land X Woodland Densely Built Up Residential X Commercial_Roadside Strip Development Other	Scattered Bldgs_X Moderately Built Up _Industrial AgriculturalX_
Recorded By: Herb Bubert	B : 645/00
Scott Novak	Date: 2/15/79

Strafford Rockingham Regional Council

99 Water Street, Exeter, New Hampshire

Phone: (603) 778-0885

Intruscon

TOWN: South Hempton COUNTY Rockingham	UTM: Z 19 /E 339775 /N 4749270	
SURVEY NUMBER: 81	USGS QUAD: Exeter Cuad 7.5' Series	
COMMON NAME: Imbrescia Barn	FUNCTIONAL TYPE: Barn	
HISTORIC NAME:	PRESENT USE: Residential	
LOCATION: .65 W of stateline, N side S main	ARCHITECT/BUILDER: Unknown	
OWNER: Phillip Imbrescia	CONDITION: Exc. Goody Fair Poor Ruins	
ADDRESS: Main Avenue South Hampton, NH.	INTEGRITY: Original Site X Moved	
MAP & PARCEL #: $2-49$	(When:)	
DATE: c. 1970	Major alterations & date: convented to	
SOURCE: Scott Novak Herb Bubert	residential unit date unknown	
STYLE: Barn converted to Residential	LEVEL/SIGNIFICANCE: Natl State Local	
GENERAL DESCRIPTION: Structural System		
1. FOUNDATION: Stone Brick _ Concrete _x Concrete Block 2. WALL STRUCTURE: Wood Frame Post & Beam Ballon Frame _y Other Load Bearing Masonry Stone Brick _ Concrete Block Other Metal Iron Steel Other Stucco Stone Brick Sheet Metal Asphalt Shingles Vinyl Asphalt Sheeting Composite Board Other Other Asphalt Sheeting Composite Board Other Other Standing Seam Tim Slate Pressed Metal Sheet Metal Rolled Asphalt Other Standing Seam Tim Slate Pressed Metal Sheet Metal Rolled Asphalt Other Standing Seam Tim Slate Pressed Metal Sheet Metal Rolled Asphalt Other Standing Seam Tim Slate Pressed Metal Sheet Metal Rolled Asphalt Other Standing Seam Tim Slate Pressed Metal Sheet Metal Rolled Asphalt Other Standing Seam Tim Slate Pressed Metal Sheet Metal Rolled Asphalt Other Standing Seam Tim Slate Pressed Metal Sheet Metal Rolled Asphalt Other Standing Seam Tim Slate Pressed Metal Sheet Metal Rolled Asphalt Other Standing Seam Tim Slate Pressed Metal Sheet Metal Rolled Asphalt Other Standing Seam Tim Slate Pressed Metal Sheet Metal Rolled Asphalt Other Standing Seam Tim Slate Pressed Metal Sheet Metal Rolled Asphalt Other Standing Seam Tim Slate Pressed Metal Sheet Metal Asphalt Shingles Vinyl Standing Seam Tim Slate Pressed Metal Sheet Metal Asphalt Shingles Vinyl Standing Seam Tim Slate Pressed Metal Sheet Metal Asphalt Shingles Standing Seam Tim Slate _		
MAP (Indicate North in circle):	PHOTO	
	Description of View: Front (south) Side (east)	

Photographer: Scott Novak Negative with: S.R.R.G.

Negative File Number: 25-75-4-c/#2

ADDITIONAL ARCHITECTURAL AND STRUCTURAL DESCRIPTION:
RELATED STRUCTURES AND CONTEXT:
BOUNDARY AND ACREAGE DESCRIPTION: Ninety acres bounded on the N by Unknown, E by Old Feak Rd. and Berry, S by Main Avenue, and W by Harper and Vozella
REFERENCES:
STATEMENT OF SIGNIFICANCE (Evaluation & Historical Associations):
1
الأخط باز عربت الا
SURRCENDING ENVIRONMENT: Open Land V Moodland Scattered Bldgs Moderately Built Up X Densely Built Up Residential X Commercial Industrial Agricultural X Roadside Strip Development Other
Recorded By: Herb Bubert

Date: 2/15/79

Scott Novak

Strafford Rockingham Regional Council

99 Water Street, Exeter, New Hampshire

Phone: (603) 778-0885

un Contributing

Negative with: S.R.R.C. Negative File Number: SH-79-4-c/#3A-4 & 11A-12

TOWN: South Hampton COUNTY: Rockingham	UTM: <u>7</u> 19 /E 339750 /N 4749275
SURVEY NUMBER: 82	USGS QUAD: Exeter Quad 7.5' Series
COMMON NAME: Imbrescia House	FUNCTIONAL TYPE: Farmhouse
HISTORIC NAME: Downing House	PRESENT USE: Residential
LOCATION: North side of Main Avenue .05 West of Stateline	ARCHITECT/BUILDER: Unknown
OWNER: Philip Imbrescia	CONDITION: Exc. Good x Fair Poor Ruins
ADDRESS: Main Avenue South Hampton, NH.	INTEGRITY: Original Site x Moved
MAP & PARCEL #: 2-49	(When:)
DATE: c. 1820	Major alterations & date: ell with shed
SOURCE: S. Novak H. Bubert	dormer added (date unknown) .
STYLE: Federal	LEVEL/SIGNIFICANCE: Natl State Local
	Section 19 Control of the Control of
GENERAL DESCRIPTION: Structural System	Discount of Discount
 FOUNDATION: Stone X Brick X Concrete C WALL STRUCTURE: Wood Frame Post & Beam 	oncrete Block × Ballon Frame Other
Load Bearing Masonry Stone Brick	Concrete Block Other_
Metal Iron Steel Other Other	•
3. WALL COVERING: Clapboard x Wood Shingle	x Board & Batten Shiplap Aluminum
Novelty Stucco Stone Brick Sh Asphalt Sheeting Composite Board	eet Metal Asphalt Shingles Vinyl
4. ROOF SHEATHING: Wood Shingle Apshalt S	hingle x Standing Seam Tim Slate
Pressed Metal Sheet Metal Rolled 5. ENGINEERING STRUCTURE:	Asphalt_ Other
6. OTHER:	
# of Stories 7/2 # of Bays 5x2 Approx.	Dimensions 35' x 30' M.B.
# of Stories_ <u>74</u> # of Bays _{5x2} Approx. Roof Style: Gable _X Hip Gambrel F	Tat_ Shed_ Flansard_ Jerkinhead
Appendages: Porches 2 Towers Dormer	sBay WindowsElls_1 Chimneys_4
Wings Cupolas Sheds Garage x Entry Location: Center x Sidehall 0	t utner
zwery zeed weren beneerA ordenari o	
MAP (Indicate North in circle):	PHOTO
V V V	
V V	
NV V V	
81 80	
. 83	
MAIN AVE.	Description of View: Front (south)
W	Side (east)
Y W Y V	Photographer: Scott Novak

The Imbrescia house is characterized by its simple design, symetrical fenestration, and plain ornamentation. The center entry has been enclosed by a gable-roof porch with six over six windows. The low pitched roof is topped by two narrow inset chimneys, and the eave treatment includes: a boxed cornice with a narrow molded frieze on the lateral eaves and close raking eaves with fascia. All of the windows on the main block are eight over eight with plain surrounds. The siding on the front facade is clapboard while the sides are covered with wood shingles. The house is supported by a stone and brick foundation. A shed roof ell with a shed dormer extends the length of the house and has the same eave treatment as the main block. To the east a porch with a gable roof serves as an entrance to the ell. A shed/garage with a gable roof and wood shingle siding has also been added to the east.

RELATED STRUCTURES AND CONTEXT: Separate gambrel-roof barn to the northeast has been converted to a residential structure.

BOUNDARY AND ACREAGE DESCRIPTION:

Ninety acres bounded on the north-unknown, east-Old Peak Road, (Berry) south-Main Avenue, and west-Harper and Vazzella

KEFERENCES:

STATEMENT OF SIGNIFICANCE (Evaluation & Historical Associations):
Built c. 1850 the Imbrescia house is a modest late Federal style structure
which has had many additions (dates unknown). The house narrowly escaped
destruction during the Hilltop fire of 1912. It combines with the Harper house
(site #83) and Berry House (site #78) to maintain the historical character
of the center of town. For a brief period, after the fire of 1912, the home

was used as a boarding house by Mr. Frank Perry.

SURROUNDING ENVIRONMENT: Open Land Woodland Scattered Bldgs Moderately Built Up x Densely Built Up Residential x Commercial Industrial Agricultural Roadside Strip Development Other

Recorded By: Herb Bubert Scott Novak Strafford Rockingham Regional Council 99 Water Street, Exeter, New Hampshire

Phone: (603) 778-0885

	from the contract of the contr
TOWN: South Hampton COUNTY: Rockingham	UTM: Z19 /E339695 /N 4749300
SURVEY NUMBER: • 83	USGS QUAD: Exeter Quad 7.5' Series
COMMON NAME: Harper House	FUNCTIONAL TYPE: Residential
HISTORIC NAME:	PRESENT USE: Residential
LOCATION: 67 west of stateline north side Main Avenue.	ARCHITECT/BUILDER: Unknown
OWNER: Donald Harper	CONDITION: Exc. Good Fair x Poor Ruins
Main Avenue ADDRESS: South Hampton, NH.	INTEGRITY: Original Site Moved X
MAP & PARCEL #: 2-48	(When: 10/21/76
DATE: c. 1770	Major alterations & date: Central chimney
SOURCE: Owner, S. Novak, H. Bubert, torr	n out in early 1900's and two new ones b
STYLE: Georgian	in owner now rebuilding. New roof LEVEL/SIGNIFICANCE: Natl State Local
GENERAL DESCRIPTION: Structural System	
1. FOUNDATION: Stone X Brick Concrete Concrete Block 2. WALL STRUCTURE: Wood Frame Post & Beam X Ballon Frame Other Load Bearing Masonry Stone Brick Concrete Block Other Metal Iron Steel Other 3. WALL COVERING: Clapboard X Wood Shingle Board & Batten Shiplap Aluminum Novelty Stucco Stone Brick Sheet Metal Asphalt Shingles Vinyl Asphalt Sheeting Composite Board Other 4. ROOF SHEATHINE: Wood Shingle Apshalt Shingle X Standing Seam Tim Slate Pressed Metal Sheet Metal Rolled Asphalt Other 5. ENGINEERING STRUCTURE: 6. OTHER: # of Stories 2½ # of Bays 51 Approx. Dimensions - 35' x 30' M.B. Roof Style: Gable X Hip Gambrel Flat Shed Mansard Jerkinhead Monitor Sawtooth Other Shed dormer Appendages: Porches Towers Dormers Bay Windows Ells 1 Chimneys Wings Cupolas Sheds Garage Other Entry Location: Center X Sidehall Other	
MAP (Indicate Worth in Wircle): N N N N N N N N N N N N N	PHOTO
W	Description of View: Front (South)
N A A	Description of View: Front (South) Side (West)
7/7 Y Y	Photographer: Scott Novak Negative with: S.R.R.C. Negative File Number:

A good example of Georgian architecture, the Harper house is characterized by its prominent roof and symetrical fenestration. It has a six-panel center entry door with a full entableture above, and sidelights extending halfway to the floor on either side. The windows are two over two and 12 over eight on the first story; and nine over six on the second story, all with plain surrounds. Cornice treatment is close raking eaves with fascia and molded lateral eaves, also with fascia. The cornerboards are plain, and meet with a wooden watertable. The original fieldstone foundation had granite slabs placed on it when the house was moved to this site. There is a one story shed roof ell with the same cornice treatment as the main block.

RELATED STRUCTURES AND CONTEXT:
Separate garage

BOUNDARY AND ACREAGE DESCRIPTION:

1 acre north-Imbrescia, south-Main Avenue, east-Imbrescia, west- Mabel Boutwell

REFERENCES:

STATEMENT OF SIGNIFICANCE (Evaluation & Historical Associations):

This house blends in well with the other older houses mear the town center, and maintains the historical character of the surrounding environment.

SURROUNDING ENVIRONMENT: Open Land Woodland Scattered Bldgs Moderately Built Upx Densely Built Up Residentialx Commercial Industrial Agricultural Roadside Strip Development Other

Recorded By: Herb Bubert

Scott Novak

Date: 2/20/79

Strafford Rockingham Regional Council

1 Water Street, Exeter, New Hampshire

Phone: (603) 778-0885

	Shouse
TOWN: South Hampton COUNTY: Rockingham	UTM: Z 19 /E 339660 /N 4749320
SURVEY NUMBER: 84	USGS QUAD: Exeter Quad 7.5' Series
COMMON NAME: Boutwell House	FUNCTIONAL TYPE: Residential
HISTORIC NAME:	PRESENT USE: Residential
LOCATION: .7 west from state line on the north side of Main Avenue	ARCHITECT/BUILDER: Unknown
OWNER: Madel Boutwell	CONDITION: Exc. v Good Fair Poor Ruins
ADDRESS: South Main Avenue South Hampton, NH.	INTEGRITY: Original Site X Moved
MAP & PARCEL #: 2-47	(When:)
DATE: c. 1970	Major alterations & date:
SOURCE: S. Novak, H. Bubert	
STYLE: Modern Ranch	LEVEL/SIGNIFICANCE: Natl State Local
GENERAL DESCRIPTION: Structural System	
1. FOUNDATION: Stone Brick Concrete x Concrete Block 2. WALL STRUCTURE: Wood Frame Post & Beam Ballon Frame X Other Load Bearing Masonry Stone Brick Concrete Block Other Metal Iron Steel Other 3. WALL COVERING: Clapboard Wood Shingle x Board & Batten Shiplap Aluminum Novelty Stucco Stone Brick Sheet Metal Asphalt Shingles Vinyl Asphalt Sheeting Composite Board Other 4. ROOF SHEATHING: Wood Shingle Apshalt Shingle x Standing Seam Tim Slate Pressed Metal Sheet Metal Rolled Asphalt Other 5. ENGINEERING STRUCTURE: 6. OTHER: # of Stories 1 # of Bays 4x3 Approx. Dimensions 25' x 20' M.B. Roof Style: Gable x Hip Gambrel Flat Shed Mansard Jerkinhead Monitor Sawtooth Other Appendages: Porches 1 Towers Dormers Bay Windows Ells Chimneys 1 Wings Cupolas Sheds Garage Other Entry Location: Center x Sidehall Other	
MAP (Indicate North in circle):	РНОТО
·	
	Description of View: Front (south) Side (west)

Photographer: Scott Novak
Negative with: S.R.R.C.
Negative File Number: SH-79-4-c/#13

ADDITIONAL ARCHITECTURAL AND STRUCTURAL DESCRIPTION:	
	·
RELATED STRUCTURES AND CONTEXT:	
BC NDARY AND ACREAGE DESCRIPTION: ½ acre bounded to	the north-Imbrescia, south-Main
A enue, east-Harper, west-Michael Santosuosso.	
<u> </u>	
REFERENCES:	
	·
STATEMENT OF SIGNIFICANCE (Evaluation & Historical A.	ssociations):
	•
ì	
Control of the Contro	
CUDDOUNDING CHUIDONIUSUT O	
SURROUNDING ENVIRONMENT: Open Land Woodland Scatt Densely Built Up Residential Commercial Indus Roadside Strip Development Other	tered BldgsModerately Built Up <u>x</u> strialAgricultural
Recorded By: Scott Novak	
Herb Bubert	Data - 2/20/70

Date: 2/20/79

Strafford Rockingham Regional Council

1 Water Street, Exeter, New Hampshire

Phone: (603) 778-0885

Intrusion

TOWN: South Hampton COUNTY: Rockingham	UTM: Z 19 /E 339610 /N 4749325
SURVEY NUMBER: 85	USGS QUAD: Exeter Quad 7.5' Series
COMMON NAME: Santosuosso House	FUNCTIONAL TYPE: Residential
HISTORIC NAME:	PRESENT USE: Residential
LOCATION: .71 from State line on South	ARCHITECT/BUILDER: Unknown
Main Avenue OWNER: Michael Santosuosso	CONDITION: Exc. & Good Fair Poor Ruins
ADDRESS: Main Ayenue South Hampton, NH.	INTEGRITY: Original Site x Moved
MAP & PARCEL #: 2-46	(When:)
DATE: 1974	Major alterations & date:
SOURCE: S. Embree	
STYLE: "Cape"	LEVEL/SIGNIFICANCE: Natl State Local
GENERAL DESCRIPTION: Structural System	
1. FOUNDATION: Stone Brick Concrete X Concrete Block 2. WALL STRUCTURE: Wood Frame Post & Beam Ballon Frame X Other Load Bearing Masonry Stone Brick Concrete Block Other Metal Iron Steel Other Other 3. WALL COVERING: Clapboard Wood Shingle X Board & Batten Shiplap Aluminum Novelty Stucco Stone Brick Sheet Metal Asphalt Shingles Vinyl Asphalt Sheeting Composite Board Other 4. ROOF SHEATHING: Wood Shingle Apshalt Shingle X Standing Seam Tim Slate Pressed Metal Sheet Metal Rolled Asphalt Other 5. ENGINEERING STRUCTURE: 6. OTHER: # of Stories 1½ # of Bays 3x2 Approx. Dimensions Roof Style: Gable X Hip Gambrel Flat Shed Mansard Jerkinhead Monitor Sawtooth Other Appendages: Porches Towers Dormers Bay Windows Ells Chimneys Wings Cupolas Sheds Garage Other 1 car garage and breezeway Entry Location: Centerx Sidehall Other	
MAP (Indicate North in circle):	РНОТО
	Description of View: Front (south)
	Photographer: Scott Novak Negative with: S.R.R.C.
	Negative File Number: SH-79-4-c/#14

ADDITIONAL ARCHITECTURAL AND STRUCTURAL DESCRIPTION:	
	•
•	
DELATED CEDUCTURES AND CONTEVE.	
RELATED STRUCTURES AND CONTEXT:	
BOUNDARY AND ACREAGE DESCRIPTION: 2 acres bounded to the north-Imb Street, east-Boutwell, west-Vozzella	rescia, south-Main
priegr, egg-pontwerr, webt-vorzerra	
.	
REFERENCES:	
STATEMENT OF SIGNIFICANCE (Evaluation & Historical Associations).	
STATEMENT OF SIGNIFICANCE (Evaluation & Historical Associations):	
	·
·	
	.`
	•
\cdot	
j	·
7	
	1
t many or production of the contract of the co	. '
SURROUNDING ENVIRONMENT: Open LandWoodland Scattered Bldgs	Moderately Built Up X
Rensely Built Up Residential x Commercial Industrial Agric	cultural
Roadside Strip Development_ Other	
Recorded By: Scott Novak	
Herb Bubert	
Heto phoetr	Date: 2/20/79

Strafford Rockingham Regional Council

1 Water Street, Exeter, New Hampshire

Phone: (603) 778-0885 Contributing

TOWN: South Hampton COUNTY: Rockingham	UTM: Z 19/E 339590 /N 4749345
SURVEY NUMBER: 86	USGS QUAD: Exeter Quad 7.5' Series
COMMON NAME: Vozzella House	FUNCTIONAL TYPE: Residential
HISTORIC NAME: Goodwin House	PRESENT USE: Residential
LOCATION:.73 miles from state line on south	ARCHITECT/BUILDER: Unknown
Main Avenue OWNER: Irene Vozzella	CONDITION: Exc. Good & Fair Poor Ruins
ADDRESS: South Main Avenue South Hampton, NH.	INTEGRITY: Original Site X Moved
MAP & PARCEL #: $2-45$	(When:)
DATE: c. 1912	Major alterations & date:
SOURCE: Mrs Cyril Embree	
STYLE: Colonial Revival	LEVEL/SIGNIFICANCE: Natl State Local_
GENERAL DESCRIPTION: Structural System	
1. FOUNDATION: Stone X Brick Concrete Co	oncrete Block
2. WALL STRUCTURE: Wood Frame Post & Beam_ Load Bearing Masonry Stone Brick_	Ballon Frame_x_Other Concrete Block_Other
MetalIronSteelOther	
Other 3. WALL COVERING: Clapboard X Wood Shingle	Roard & Ratten Shinlan Aluminum
Novelty Stucco Stone Brick She	eet Metal Asphalt Shingles Vinyl
Asphalt Sheeting Composite Board (4. ROOF SHEATHING: Wood Shingle Apshalt S	Other Standing Soam Tim Slate
Pressed Metal Sheet Metal Rolled	Asphalt Other
5. ENGINEERING STRUCTURE: 6. OTHER:	
# of Stories 2½ # of Bays4x3 Approx. Dimensions 35' x 40'	
Roof Style: Gable X Hip Gambrel Flat Shed Mansard Jerkinhead Monitor Sawtooth Other	
Appendages: Porches 1 Towers Dormers Bay Windows 1 Ells 2 Chimneys	
Wings Cupolas Sheds Garage	Other
Entry Location: Center_ Sidehall X O	tner
MAP (Indicate North in circle):	РНОТО
V V	111010
	• .
	Description of View: Front (south)
1+7/	Side (east)
	Photographer: Scott Novak
	Negative with: S.R.R.C. Negative File Number:SH-79-4-c/#15
TOWN HALL	I heguerive i i le mumber . Dite / 3-1-0/ // 1)

This two and one half story Colonial Revival style structure is characterized by its impressive scale and open one story porch.

This shed roof porch extends along both the south and east facades, is supported by round, nonderivative tapering columns, and has square balusters. Eave treatment on the porch is the same as that on the main block. The sidehall entry within this porch consists of a victorian door with an oval light, and plain surrounds.

The house has two over one light windows with shutters and projecting window caps. Treatment at the eaves consists of a boxed cornice with molding applied to the frieze; and there are Greek Revival pediments on both the main block and on the two and one half story wing to the east. The wing has the same foundation, windows, and eave treatment as the main block. The entire structure rests on a random rubble foundation.

Cont. Related Structures: silo with a circuler mansard roof.

RELATED STRUCTURES AND CONTEXT: There is a separate barn to the west of the house that has a pyramidal hipped roof cupola with louvers on it's eight windows. It has two sliding vertical board doors; two over two windows; and the same eave treatment as the house. Attached to this is a one and one half story structure with a gable roof, fieldstone foundation, downer with two windows; and chapteria siding. There is also

BOUNDARY AND ACREAGE DESCRIPTION: 240 acres bounded to the north-Bonah, south-Main Ave., east-Michael Santosuosso, Imbecia, west-Currier, Kennison, Bonah

REFERENCES: Mrs. Cyril Embree, Local Historian

STATEMENT OF SIGNIFICANCE (Evaluation & Historical Associations):

The Vozzella house was built shortly after the Hilltop Fire of 1912, which consumed nine buildings. Surrounded by $2l_iO$ acres of land, and with a large barn and silo, it is reminiscent of South Hampton's agricultural past.

Being located right across the street from the town hall, it contributes greatly to the rural quality of downtown South Hampton and is worthy of preservation.

SURROUNDING ENVIRONMENT: Open Land Woodland Scattered Bldgs Moderately Built Up X Densely Built Up Residential X Commercial Industrial Agricultural Roadside Strip Development Other

Recorded By: Scott Novak
Herb Bubert

Date: 2/20/79

Strafford Rockingham Regional Council

1 Water Street, Exeter, New Hampshire

Phone: (603) 778-0885 Contributing

TOWN: South Hampton COUNTY: Rockingham	UTM: Z 19 /E 339710 /N 4749220
SURVEY NUMBER: 115	USGS QUAD: Exeter 7.5' Series
COMMON NAME: Anderson House	FUNCTIONAL TYPE: Residential
HISTORIC NAME: Baptist Parsonage	PRESENT USE: Residential
LOCATION: .C4 miles scuth of Main Street	ARCHITECT/BUILDER: So. Hampton Baptist Cr
OWNER: Fredrick Anderson	CONDITION: Exc. y Good Fair Poor Ruins
ADDRESS: Jewell Street South Hampton, NH.	INTEGRITY: Original Site X Moved (When:)
MAP & PARCEL #: 2-72	
DATE: c. 1912 South Hampton	Major alterations & date:
SOURCE: Mrs. Cyril Embree's Records	
STYLE: Greek Revival Respectation	LEVEL/SIGNIFICANCE: Natl State Local
GENERAL DESCRIPTION: Structural System	
1. FOUNDATION: Stone <u>y</u> Brick <u>x</u> Concrete <u>Co</u> 2. WALL STRUCTURE: Wood Frame <u>x</u> Post & Beam Load Bearing Masonry Stone Brick Metal Iron Steel Other Other	oncrete BlockBallon FrameOther Concrete BlockOther
 WALL COVERING: Clapboardy Wood Shingle Novelty Stucco Stone Brick Show Asphalt Sheeting Composite Board (Composite Board Composite Board	eet Metal Asphalt Shingles Vinyl Other hingleX_ Standing Seam Tim Slate Asphalt Other Dimensions 30' x 45'
Roof Style: Gable x Hip Gambrel F Monitor Sawtooth Other Appendages: Porches x Towers Dormers Wings Cupolas Sheds Garage Entry Location: Center Sidehall x Ot	latShedMansardJerkinhead sBay WindowsElls_X_Chimneys_1_ Other
MAP (Indicate North in circle):	РНОТО
MAM AVE RESTRICTION OF THE STATE OF THE STA	Description of View: Front (west) Side (south)
M.A	Photographer: Lance Bennett Negative with: S.R.R.C.

Negative File Number:SH-79-A#2/5A-6

ADDITIONAL ARCHITECTURAL AND STRUCTURAL DESCRIPTION: Features of this Greek Revival "reproduction" include: a pedimented gable containing a two over two window; a small portico over the side-hall entry, narrow corner boards, and simple window surrounds. The one by three bay south wing also has a pedimented gable with a two over two window. A porch with two columns supporting a partial entablature is attached to the south wing.

RELATED STRUCTURES AND CONTEXT:

BOUNDARY AND ACREAGE DESCRIPTION: 4 acre bounded to the north-William Morin, south -P. Marsh, east-J. Santosuosso, west-Jewell Street.

REFERENCES:

STATEMENT OF SIGNIFICANCE (Evaluation & Historical Associations):

The Anderson house was built in the Greek Revival style c. 1913 with the purpose of re-creating the Baptist parsonage after it burned in the Hilltop fire of 1912. It is architecturally sympathetic with the other major buildings in Barnard Square, i.e. the Church, School, and Town Hall.

SURROUNDING ENVIRONMENT: Open Land x Woodland Scattered Bldgs Moderately Built Upx Densely Built Up Residential x Commercial Industrial Agricultural X Roadside Strip Development Other

Recorded By: Lance Bennett

Date: 2/7/79

Strafford Rockingham Regional Council

1 Water Street, Exeter, New Hampshire

Phone: (603) 778-0885

Contribution

TOWN: South Hampton COUNTY: Rockingham UTM: SURVEY NUMBER: 116 USGS OUAD: COMMON NAME: Baptist Church HISTORIC NAME: Baptist Church PRESENT USE: LOCATION: .05 miles south of Main Avenue on Jewell Street. Baptist Congregation OWNER: Jewell Street ADDRESS: South Hampton, NH. MAP & PARCEL #: 2-20 c. 1832 DATE: SOURCE: Church Records STYLE: Greek Revival

/N 4749180 Exeter 7.5' Series FUNCTIONAL TYPE: Church Church ARCHITECT/BUILDER: Unknown CONDITION: Exc. Good y Fair Poor Ruins INTEGRITY: Original Site X Moved (When: Major alterations & date: Steeple and facade alterations c. 1906 LEVEL/SIGNIFICANCE: Natl State Local

GENERAL DESCRIPTION: Structural System

 FOUNDATION: Stone X Brick Concrete Concrete Block
 WALL STRUCTURE: Wcod Frame Post & Beam X Ballon Frame Other Load Bearing Masonry Stone Brick Concrete Block Other Metal Iron Steel Other Other

3. WALL COVERING: Clapboard X Wood Shingle__ Board & Batten__ Shiplap__ Aluminum Novelty Stucco Stone Brick Sheet Metal Asphalt Shingles Vinyl Asphalt Sheeting Composite Board Other

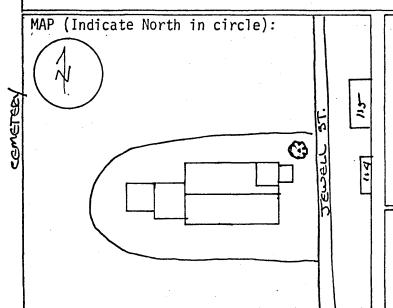
4. ROOF SHEATHING: Wood Shingle Apshalt Shingle X Standing Seam Tim Slate


Pressed Metal Sheet Metal Rolled Asphalt Other

5. ENGINEERING STRUCTURE:

6. OTHER:

of Stories 1 # of Bays 3x4 Approx. Dimensions 45' x 60' Roof Style: Gable X Hip Gambrel Flat Shed Mansard Jerkinhead Monitor Sawtooth Other
Appendages: Porches X Towers Dormers Bay Windows Ells X Chimneys Wings__ Cupolas Sheds Garage Other Entry Location: Center Sidehall X Other





Description of View: Side-north, Fronteast, Side-south

Photographer: Lance Bennett Negative with: S.R.R.C.

Negative File Number:SH-79-A2/6A-7 7A-8

Originally built in the Greek Revival style, the appearance of the church was altered c. 1906 when the original louvered belfry and two symmetrically placed entries were removed and replaced with a single entry set beneath an open square belfry set into the northeast corner of the main block.

The belfry has three major horizontal sections. The first section is sheathed in clapboards and terminates at a projecting belt course. Each elevation of the middle section contains a round-stilted arch with a simple balustrade spanning the opening. Above this belfry section is a pyramidal roof, the slopes of which have a slightly bell-curved profile. The sidehall entry is sheltered by a pedimented entry hood supported by turned posts.

Centered on the facade wall is a raised, round-arched molding designed to suggest a 2-story window. The arched molding gives the illusion of paired Gothic arches.

The side elevations contain paired sanctuary windows set beneath louvered fan blinds and enframed in a keystone architrave surround.

Two 1-story, gable-roofed ells project from the rear elevation.

RELATED STRUCTURES AND CONTEXT:

BOUNDARY AND ACREAGE DESCRIPTION: One and one-half acres bounded to the north by Barnard School, south by Syverton, east by Jewell Street, west by Town Cemetery.

REFERENCES:

STATEMENT OF SIGNIFICANCE (Evaluation & Historical Associations):

Long a landmark near South Hampton's town center, the Baptist Church occupies a prominent location at the southern edge of Barnard Square. It serves as the visual terminus of the Square and as such helps to establish the southern boundary of the town center. In combination with the architecturally similar Town Hall, it makes a substantial contribution to the historic character of the Town center.

Built in 1832, it still exhibits traditional church form although its original appearance was altered c. 1906 with the addition of a simply ornamented belfry. The pointed-arch tracery on the facade is an interesting detail that shows the influence of the Gothic Revival style.

SURROUNDING ENVIRONMENT: Open Land X Woodland Scattered Bldgs X Moderately Built Up X Densely Built Up Residential Commercial Industrial Agricultural Roadside Strip Development Other X school

Recorded By: Lance Bennett

Date: 2/23/79

TOWN: South Hampton COUNTY: Rockingham	UTM: Z /E /N
SURVEY NUMBER: Cemetery #1	USGS QUAD:
COMMON NAME:	FUNCTIONAL TYPE:
HISTORIC NAME:	PRESENT USE: Burying ground
LOCATION: W. of the back lot line of Site 116	ARCHITECT/BUILDER:
OWNER: Town of South Hampton	CONDITION: ExcXX Good Fair Poor Ruins
ADDRESS: Main Avenue So. Hampton, NH 03827	INTEGRITY: Original Site <u>xx</u> Moved Date
MAP & PARCEL #: Cemetery	Major Alterations & Date:
DATE: 19th century	
SOURCE:	
STYLE:	LEVEL/SIGNIFICANCE: NatlStateLoca XX
GENERAL DESCRIPTION: Structural System	
1. # Stories # Bays Approx. Dimens	ionsWindow Sash
Roof Style: GableHipGambrelFlooring SawtoothOther_	
Appendages: PorchesTowersDormers_	Bay WindowsEllsChimneys
WingsCupolasSheds Entry Location: CenterSidehallOther	
· · · · · · · · · · · · · · · · · · ·	eBrickConcreteConcrete Block
3. WALL STRUCTURE:	
Wood Frame: Post & BeamBalloon Fr	
Load Bearing Masonry: StoneBrick_ Metal: IronSteelOther	Concrete BlockOther
	•
4. WALL COVERING: ClapboardWood Shingl AluminumNoveltyStuccoSton VinylAsphalt SheetingComposit	e BrickSheet Metal Asphalt Shingles
· · · · · · · · · · · · · · · · · · ·	ShingleStanding Seam TinSlate
Pressed MetalSheet MetalRolle	d AsphaltGravelOther
6. ENGINEERING STRUCTURE:	
MAP (Indicate North in circle):	PHOTO PHOTO
j (
	Description of View:
	Description of View: Negative File Number: Photographer:

ARCHITECTURAL OR STRUCTURAL DESCRIPTION:	· · · · · · · · · · · · · · · · · · ·
Small cemetery. No built structures. behind Town Center public buildings.	. Abuts schoolyard
RELATED STRUCTURES AND CONTEXT:	
STATEMENT OF SIGNIFICANCE (Evaluation & Historical Associ	ations):
Contributes to streetscape of Town Cent	ter
REFERENCES:	
MAP DATA:	
SURROUNDING ENVIRONMENT: Open LandWoodlandScattered Densely Built UpResidentialCommercialIndustrial Roadside Strip DevelopmentOther	BldgsModerately Built Up Agricultural
BOUNDARY AND ACREAGE DESCRIPTION:	
Recorded By:	Date:

Strafford Rockingham Regional Council

99 Water Street, Exeter, New Hampshire

Phone: (603) 778-0885

TOWN: South Hampton COUNTY:Rockingham	UTM: Z 19 /E 339700 /N 4749250
SURVEY NUMBER: 447	USGS QUAD: Exeter Quad 7.5' Series
COMMON NAME: Site of Hilltop House	FUNCTIONAL TYPE: Dwelling
HISTORIC NAME:	PRESENT USE: Residential
LOCATION: •O' miles south of Main Avenue	ARCHITECT/BUILDER: Unknown
OWNER: William A. Morin	CONDITION: Exc. Goody Fair Poor Ruins
ADDRESS: Jewell Street South Hampton, NH.	INTEGRITY: Original Site X Moved
MAP & PARCEL #: $2-71$	(When:)
DATE: 1959	Major alterations & date:
SOURCE: Building permit	
STYLE: Ranch	LEVEL/SIGNIFICANCE: Natl State Local
GENERAL DESCRIPTION: Structural System	
1. FOUNDATION: Stone Brick Concrete Co 2. WALL STRUCTURE: Wood Frame Post & Beam Load Bearing Masonry Stone Brick Metal Iron Steel Other Other 3. WALL COVERING: Clapboardy Wood Shingle Novelty Stucco Stone Brick She Asphalt Sheeting Composite Board Com	Ballon Frame X Other Concrete Block Other Board & Batten Shiplap Aluminum Let Metal Asphalt Shingles Vinyl Other Lingle X Standing Seam Tim Slate Asphalt Other Dimensions 30' x 18' at Shed Mansard Jerkinhead Bay Windows Ells Chimneys 1 Other Lher
MAP (Indicate North in circle):	PHOTO

Description of View:Front (northwest)

Photographer: Lance Bennett Negative with: S.R.R.C.

'Side (northeast)

ADDITIONAL ARCHITECTURAL AND STRUCTURAL DESCRIPTION:	•
RELATED STRUCTURES AND CONTEXT:	
BOUNDARY AND ACREAGE DESCRIPTION:	,
1 acre bounded to the north-Main Avenue, south-F. Anderson, ea J. Santosuosso, west-Jewell Street	st-
. Dantondonso, went-belief	
REFERENCES:	
REFERENCES:	
REFERENCES:	
STATEMENT OF SIGNIFICANCE (Evaluation & Historical Associations): This was the site of the Hilltop House, a well known summer boarding house	
STATEMENT OF SIGNIFICANCE (Evaluation & Historical Associations): This was the site of the Hilltop House, a well known summer boarding house which was destroyed by fire in 1912. The Hilltop contained 24 spacious rooms, including two kitchens and several dining rooms. The 1912 fire	
TATEMENT OF SIGNIFICANCE (Evaluation & Historical Associations): This was the site of the Hilltop House, a well known summer boarding house which was destroyed by fire in 1912. The Hilltop contained 24 spacious rooms, including two kitchens and several dining rooms. The 1912 fire which swept through Barnard Square destroying several buildings has	
STATEMENT OF SIGNIFICANCE (Evaluation & Historical Associations): This was the site of the Hilltop House, a well known summer boarding house which was destroyed by fire in 1912. The Hilltop contained 24 spacious rooms, including two kitchens and several dining rooms. The 1912 fire	
TATEMENT OF SIGNIFICANCE (Evaluation & Historical Associations): This was the site of the Hilltop House, a well known summer boarding house which was destroyed by fire in 1912. The Hilltop contained 24 spacious rooms, including two kitchens and several dining rooms. The 1912 fire which swept through Barnard Square destroying several buildings has	
TATEMENT OF SIGNIFICANCE (Evaluation & Historical Associations): This was the site of the Hilltop House, a well known summer boarding house which was destroyed by fire in 1912. The Hilltop contained 24 spacious rooms, including two kitchens and several dining rooms. The 1912 fire which swept through Barnard Square destroying several buildings has	
TATEMENT OF SIGNIFICANCE (Evaluation & Historical Associations): This was the site of the Hilltop House, a well known summer boarding house which was destroyed by fire in 1912. The Hilltop contained 24 spacious rooms, including two kitchens and several dining rooms. The 1912 fire which swept through Barnard Square destroying several buildings has	
TATEMENT OF SIGNIFICANCE (Evaluation & Historical Associations): This was the site of the Hilltop House, a well known summer boarding house which was destroyed by fire in 1912. The Hilltop contained 24 spacious rooms, including two kitchens and several dining rooms. The 1912 fire which swept through Barnard Square destroying several buildings has	
TATEMENT OF SIGNIFICANCE (Evaluation & Historical Associations): This was the site of the Hilltop House, a well known summer boarding house which was destroyed by fire in 1912. The Hilltop contained 24 spacious rooms, including two kitchens and several dining rooms. The 1912 fire which swept through Barnard Square destroying several buildings has	
TATEMENT OF SIGNIFICANCE (Evaluation & Historical Associations): This was the site of the Hilltop House, a well known summer boarding house which was destroyed by fire in 1912. The Hilltop contained 24 spacious rooms, including two kitchens and several dining rooms. The 1912 fire which swept through Barnard Square destroying several buildings has	
STATEMENT OF SIGNIFICANCE (Evaluation & Historical Associations): This was the site of the Hilltop House, a well known summer boarding house which was destroyed by fire in 1912. The Hilltop contained 24 spacious rooms, including two kitchens and several dining rooms. The 1912 fire which swept through Barnard Square destroying several buildings has became known as the Hilltop Fire.	II
TATEMENT OF SIGNIFICANCE (Evaluation & Historical Associations): This was the site of the Hilltop House, a well known summer boarding house which was destroyed by fire in 1912. The Hilltop contained 24 spacious rooms, including two kitchens and several dining rooms. The 1912 fire which swept through Barnard Square destroying several buildings has	Up_X

Date: 2/8/79 ·

MISTURIC PRESERVALION MSSESTANCE FAC Strafford Rockingham Regional Council 99 Water Street, Exeter, New Hampshire

> Contributing Phone: (603) 778-0885

COUNTY Rockingham TOWN: South Hamoton SURVEY NUMBER: 156 COMMON NAME: Svea Robinson Heirs House HISTORIC NAME: Issiah Palmer House LOCATION: S side of Hilldale Ave. 1.7 miles E of corner of Hilldale & OWNER: - Heirs of Svea Robinson Hilldale Avenue ADDRESS: MAP & PARCEL #: 2-28 c. 1796 DATE: SOURCE: Jack Beard Lance Bennett STYLE: Georgian GENERAL DESCRIPTION: Structural System

UTM: Z 19 /E 338950 /N4749300 USGS QUAD: Exeter Cuad 7.5' Series FUNCTIONAL TYPE: Dwelling PRESENT USE: Residential ARCHITECT/BUILDER: Unknown CONDITION: Exc. Good XFair Poor Ruins INTEGRITY: Original Site x Moved (When: Major alterations & date: One story ell connecting house to barn, date unknown. LEVEL/SIGNIFICANCE: Natl State x Local x

FOUNDATION: Stone X Brick Concrete Concrete Block
 WALL STRUCTURE: Wood Frame Post & Beam Ballon Frame Other

Load Bearing Masonry Stone Brick Concrete Block Other Metal Iron Steel Other

3. WALL COVERING: Clapboard x Wood Shinglex Board & Batten Shiplap Aluminum Novelty Stucco Stone Brick Sheet Metal Asphalt Shingles Viny! Asphalt Sheeting Composite Board Other

4. ROOF SHEATHING: Wood Shingle Apshalt Shingle Standing Seam Tim Slate Pressed Metal__ Sheet Metal__ Rolled Asphalt__ Other__

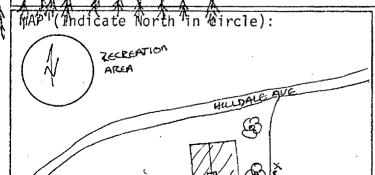
5. ENGINEERING STRUCTURE:

6. OTHER:

of Stories $\underline{24}$ # of Bays $\underline{5x}$ 2Approx. Dimensions $\underline{54}$ * \underline{x} 32' Roof Style: Gable *x Hip Gambrel Flat Shed Mansard Jerkinhead

Monitor Sawtooth Other
Appendages: Porches Towers Dormers Bay Windows Ells y Chimneys A
Wings Cupolas Sheds Garage Other

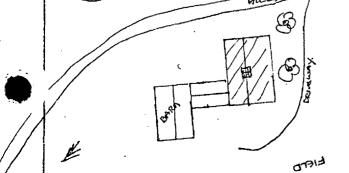
Entry Location: Center X Sidehall Other



РНОТО

Description of View: Front (east), Side (north)/Front (east) Side (north)

Photographer: Lance Bennett Negative with: S.R.R.C. Negative File Number: SH-79-A3/ 22A-23



Symetrical and self contained this impressive Georgian house faces east toward Barnard Scuare at a 90 degree angle to Hilldale Avenue. Features include: a large central chimney; a central door capped by a five light transom; and a pedimented door hood supported by plain pilasters. Windows have nine over nine sash, framed simply with architrave trim; ground floor window shelves exhibit twopart entablature; second story window shelves are incorporated into the soffit and frieze molding. A one story connecting ell runs between the house and barn.

RELATED STRUCTURES AND CONTEXT:

The shingled barn's gable faces Hilldale Avenue.

SOUNDARY AND ACREAGE DESCRIPTION:

59 acres bounded to the north-Hilldale Avenue, south-Unknown, east-Rosal Bryant, west-Lutes

REFERENCES:

STATEMENT OF SIGNIFICANCE (Evaluation & Historical Associations):

Built in 1796, the Isaiah Palmer house is a remarkably intact example of the Georgian carry over into the Federal period. It is locally believed that Isaiah Palmer, an early South Hampton farmer, built this home for his bride. With its 59 acres of fields and farm land it beautifully maintains the early, agricultural character of South Hampton.

SURROUNDING ENVIRONMENT: Open Land \(\frac{1}{2} \) Woodland \(\frac{1}{2} \) Scattered Bldgs \(\frac{1}{2} \) Moderately Built Up \(\frac{1}{2} \) Commercial \(\frac{1}{2} \) Industrial \(\frac{1}{2} \) Agricultural \(\frac{1}{2} \) Roadside Strip Development \(\frac{1}{2} \) Other

Recorded By: Lance Bennett
Jack Beard

Date: 2/12/79

'Strafford Rockingham Regional Council

99 Water Street, Exeter, New Hampshire

Phone: (603) 778-0885 Contributing

TOWN: South Hampton COUNTY: Rockingham	UTM: Z 19 /E 339175 /N 4749315
SURVEY NUMBER: 157	USGS QUAD: Exeter Quad 7.5' Series
COMMON NAME: Ross House	FUNCTIONAL TYPE: Dwelling
HISTORIC NAME: Delaware House	PRESENT USE: Residential
LOCATION: .35 miles south of Barnard Square	ARCHITECT/BUILDER: Oliver Delaware
on Hilldale Avenue OWNER: Walter A. Ross	CONDITION: Exc. Good X Fair Poor Ruins
ADDRESS: Hilldale Avenue South Hampton, NH.	INTEGRITY. Original Site X Moved (When:)
MAP & PARCEL #: 2-27	
DATE: c. 1885	Major alterations & date:
SOURCE: Lance Bennett	
STYLE: 19th Century Vernacular	_ LEVEL/SIGNIFICANCE: Nat1 _ Statex Local x
GENERAL DESCRIPTION: Structural System	
1. FOUNDATION: Stone Brick X Concrete Co	oncrete Block
2. WALL STRUCTURE: Wood Frame x Post & Beam	
Load Bearing Masonry Stone Brick Metal Iron Steel Other	_ Concrete Block Other
Other	
3. WALL COVERING: Clapboard X Wood Shingle	_ Board & Batten Shiplap Aluminum
Asphalt Sheeting Composite Board (eet Metal Asphalt Shingles Vinyl
4. ROOF SHEATHING: Wood Shingle Apshalt SI	ningle v Standing Seam Tim Slate
Pressed Metal Sheet Metal Rolled A	Asphalt_ Other
5. ENGINEERING STRUCTURE: 6. OTHER:	
# of Stories $1\frac{1}{2}$ # of Bays $3x2$ Approx.	Dimensions 321 - 281
Roof Style: Gable X Hip Gambrel F	latShedMansardJerkinhead
MonitorSawtoothOther Appendages: PorchesxTowersDormer	s Ray Windows Flls w Chimneys a
Wings Cupolas Sheds x Garage	Other
Entry Location: Center x Sidehall Of	ther
MAP (Indicate North in circle):	РНОТО
1 3 40 0	
(-3) (-3)	E STA
DRIVE	
A A A A A A A A A A A A A A A A A A A	
1 1 1	
# HILDAR	
oder.	Description of View: Front (north)
	· Side (east)
	Photographer: Lance Bennett
	Negative with: S.R.R.C. Negative File Number: SH-79-A3/23A-24

The Delaware home is a small late 19th century vernacular home. The center entry is beneath a drop bracketed hood and flanked by bay windows. Other features of the house include: simple corner pilasters; a boxed cornice with a return; a plain frieze; a small center chimney; and simply framed second floor windows with a small shelf and molding around the window. A one story ell is attached to the rear of the house and a post and beam shed is attached to the ell. An enclosed porch projects off the east gable of the house.

DFI	ATED	STRUCTURES	ΔND	CONTEXT.
7.5	ALCU	SINULIUNES	MINI	LUNILLAL

BOUNDARY AND ACREAGE DESCRIPTION:

4 acres bounded to the north by-Hilldale Avenue, south by-Bryant, east by-Bryant, west by-Robinson.

REFERENCES:

STATEMENT OF SIGNIFICANCE (Evaluation & Historical Associations):

This modest country home was built by Oliver H. F. Delaware, a unique character in South Hampton history. In the mid-1800's Delaware resided on land claimed by neither New Hampshire or Massachusetts. He, therefore, declared himself governor and secretary of state for the Delaware Territory, an independent territory. In addition to its association with Oliver H.F. Delaware this house is a structurally sound and attractive dwelling.

SURROUNDING ENVIRONMENT: Open Land \underline{x} Woodland \underline{x} Scattered Bldgs Moderately Built Up Densely Built Up Residential Commercial Industrial Agricultural Roadside Strip Development Other

Recorded By: Jack Beard

Date: 2/12/79

Strafford Rockingham Regional Council

99 Water Street, Exeter, New Hampshire

Phone: (603) 778-0885

Contributing

Photographer: Lance Bennett Negative with: S.R.R.C. Negative File Number: SH-79-A3/25A-26

·	
TOWN: South Hampton COUNTY: Rockingham	UTM: Z 19 /E 339315 /N 4749335
SURVEY NUMBER: 159	USGS QUAD: Exeter Cuad 7.5' Series
COMMON NAME: Price House	FUNCTIONAL TYPE: Dyelling
HISTORIC NAME: G. Baxton House	PRESENT USE: Residential
LOCATION: N side of Hilldale Ave21 miles south of Barnard Square	ARCHITECT/BUILDER: Unknown
OWNER: herbert Frice	CONDITION: Exc. Good Fairx Poor Ruins
ADDRESS: Hilldale Avenue South Hampton, NH.	INTEGRITY: Original Site Moved
MAP & PARCEL #: 2-38	(When:)
DATE: c. 1795	Major alterations & date: rear ell added
SOURCE: Lance Bennett Jack Beard	at unknown date.
STYLE: I-House	LEVEL/SIGNIFICANCE: Natl_State_Local_x
GENERAL DESCRIPTION: Structural System	
1. FOUNDATION: Stone X Brick Concrete Co	oncrete Block
2. WALL STRUCTURE: Wood Frame Post & Beam	y Ballon Frame Other
Load Bearing Masonry Stone Brick	Concrete Block Other
Metal Iron Steel Other Other	
3. WALL COVERING: Clapboard Wood Shingle	Board & Batten Shiplap Aluminum
NoveltyStuccoStoneBrickShe Asphalt SheetingComposite Board_(eet Metal Asphalt Shingles Vinyl
Asphalt Sheeting Composite Board (Other x asbestos-clement shingles
4. ROOF SHEATHING: Wood Shingle Apshalt St Pressed Metal Sheet Metal Rolled A	ningle X Standing Seam lim Slate
5. ENGINEERING STRUCTURE:	Aspirar COther
6. OTHER:	
# of Stories 2 # of Bays5x2 Approx.	Dimensions 36' x24'
Roof Style: Gable <u>x</u> Hip Gambrel F Monitor Sawtooth Other	iac shed Mansard Jerkinnead ·
Monitor Sawtooth Other Appendages: Porches Towers Dormers	s Bay Windows Ells_x Chimneys 2
l· Winds Cubolas Sheds Garage	Other
Entry Location: Centery Sidehall Of	ner
MAP (Indicate North in circle):	РНОТО
AVE	A CIFE AND A
HILDALE	13
`	
	Description of View:Front (south)
	Side (east)

ADDITIONAL ARCHITECTURAL AND STRUCTURAL DESCRIPTION: This early home has been covered with asbestos - cement shingles and has probably lost some of its characteristic trim. The windows are surrounded by architrave trim and small molded sills. The door hood is missing but a pedimented shape is still evident. RELATED STRUCTURES AND CONTEXT: BOUNDARY AND ACREAGE DESCRIPTION: 1 acre bounded to the north-Jewell/Currier, south-Hilldale Avenue, east-Jewell/Currier, west-Knapp REFERENCES: STATEMENT OF SIGNIFICANCE (Evaluation & Historical Associations): Period details are vestigial, yet the massing of this building indicates an . early date of construction. The home is stylistically similar to other Georgian homes in South Hampton, though less elaborate.

SURROUNDING ENVIRONMENT: Open Land $_X$ woodland Scattered Bldgs Moderately Built Up $_X$ Densely Built Up Residential $_X$ Commercial Industrial Agricultural Roadside Strip Development Other

Recorded By: Jack Beard
Lance Bennett

Date: 2/12/79

Strafford Rockingham Regional Council 99 Water Street, Exeter, New Hampshire

Phone: (603) 778-0885

TOWN: South Hampton COUNTY: Rockingham	UTM: Z /E /N
SURVEY NUMBER: Cem -2	USGS QUAD: Exeter Guad 7.5
COMMON NAME: Old Cemetery	FUNCTIONAL TYPE:
HISTORIC NAME:	PRESENT USE:
LOCATION: West end of Town Common	ARCHITECT/BUILDER:
OWNER: TOWN OF South Hampton	CONDITION: Exc. GoodX Fair Poor Ruins
ADDRESS: Main Avenue, SH.	INTEGRITY: Original SiteMoved
MAP & PARCEL #:	(When:)
DATE: 18Th Century.	Major alterations & date:
SOURCE:	
STYLE:	LEVEL/SIGNIFICANCE: Natl State Local X
GENERAL DESCRIPTION: Structural System	
1. FOUNDATION: Stone Brick Concrete Con	acnata Plack
2. WALL STRUCTURE: Wood Frame Post & Beam	Ballon Frame Other
Load Bearing Masonry Stone Brick	
MetalIronSteelOther Other	
3. WALL COVERING: Clapboard Wood Shingle	Board & Batten Shiplap Aluminum
Novelty Stucco Stone Brick Shee Asphalt Sheeting Composite Board O	et Metal Asphalt Shingles Vinyl
4. ROOF SHEATHING: Wood Shingle Apshalt Sh	ingle Standing Seam Tim Slate
Pressed Metal Sheet Metal Rolled As	sphalt_ Other_
5. ENGINEERING STRUCTURE: 6. OTHER:	
# of Stories # of Bays Approx. I	Dimensions
Roof Style: Gable Hip Gambrel Fla	at Shed Mansard Jerkinhead
Monitor Sawtooth Other Appendages: Porches Towers Dormers	Bay Windows Flls Chimneys
Wings Cupolas Sheds Garage	Other
Entry Location: Center SidehallOth	ner
•	
MAP (Indicate North in circle)	РНОТО
Ma approximate	
MAIN AVENUE approximate	
85 yds. 85 yds.	
85 yts. > 60 00 00 00 00 00 00 00 00 00 00 00 00	
20 yas to town	
TOWN COMMON	
	Description of View: Towards V-4B
90 y45: -> 08 2024)	Photos taken towards S and SW. (3B)
	Photographer: Gretchen Langheld
HILLDALE AVENUE	】 Negative with: S.R.R.Ccw_ヮo_дъ ///スム &スワ まる
HILLDALE AV	Negative File Number: /#648.7A

ADDITIONAL ARCHITECTURAL A	ND STRUCTURAL DESCRIPTION:	•	
trees interspersing	laid out irregularly of the stones and lining bounding it in most pl	n a small, grassy hill with the edges. There is an aces.	-
		•	
·			
•			
•			
RELATED STRUCTURES AND CON None	TEXT:	·	
		venue, S by Hilldale Avenue, W by Fraser.	
The cemetery is bou E by road connectin	nded on the N by Main A	W by Fraser.	
The cemetery is bou E by road connectin	nded on the N by Main A g Main and Hilldale and	W by Fraser.	
The cemetery is bounce E by road connection REFERENCES: Interview STATEMENT OF SIGNIFICANCE The Old Cemetery was contains approximat It also contains the	nded on the N by Main A g Main and Hilldale and with Mrs. Cyril Embree (Evaluation & Historical As s the first burying groely 150 to 200 stones a	w by Fraser. , 2/6/79. sociations): und in South Hampton and nd many unmarked graves. ne, which is the oldest	
The cemetery is bounce E by road connection REFERENCES: Interview STATEMENT OF SIGNIFICANCE The Old Cemetery was contains approximate It also contains the Flanders stone in the stone of the stone o	nded on the N by Main A g Main and Hilldale and with Mrs. Cyril Embree (Evaluation & Historical As s the first burying groely 150 to 200 stones a e Jeremiah Flanders sto	w by Fraser. , 2/6/79. sociations): und in South Hampton and nd many unmarked graves. ne, which is the oldest	
The cemetery is bounce E by road connection REFERENCES: Interview STATEMENT OF SIGNIFICANCE The Old Cemetery was contains approximate It also contains the Flanders stone in the stone of the stone o	nded on the N by Main A g Main and Hilldale and with Mrs. Cyril Embree (Evaluation & Historical As s the first burying groely 150 to 200 stones a e Jeremiah Flanders sto	w by Fraser. , 2/6/79. sociations): und in South Hampton and nd many unmarked graves. ne, which is the oldest	
The cemetery is bounce E by road connection REFERENCES: Interview STATEMENT OF SIGNIFICANCE The Old Cemetery was contains approximate It also contains the Flanders stone in the stone of the stone o	nded on the N by Main A g Main and Hilldale and with Mrs. Cyril Embree (Evaluation & Historical As s the first burying groely 150 to 200 stones a e Jeremiah Flanders sto	w by Fraser. , 2/6/79. sociations): und in South Hampton and nd many unmarked graves. ne, which is the oldest	

SURROUNDING ENVIRONMENT: Open Land Woodland Scattered Bldgs X Moderately Built Up_Densely Built Up_ Residential X Commercial Industrial Agricultural_Roadside Strip Development_Other_

Recorded By:

Gretchen Langheld

Date: 2/16/79

Strafford Rockingham Regional Council

1 Water Street, Exeter, New Hampshire

Phone: (603) 778-0885

TOWN: South Hampton COUNTY: Rockingham	UTM: Z /E /N
SURVEY NUMBER:	USGS QUAD: Exeter 7.5' min
COMMON NAME: - Commons - So, Hamiton	FUNCTIONAL TYPE: Meetinghouse
HISTORIC NAME: Site of the Town Meeting	PRESENT USE:
LOCATION: Town Center House	ARCHITECT/BUILDER:
OWNER: The Commons South Hampton	CONDITION: Exc. Good Fair Poor Ruins
ADDRESS: Town Half; Main St.; So. Hamita, M.H.	INTEGRITY: Original SiteMoved
MAP & PARCEL #: 2-22	(When:)
DATE:	Major alterations & date:
SOURCE:	
STYLE:	LEVEL/SIGNIFICANCE: Natl State Local
GENERAL DESCRIPTION: Structural System	
1. FOUNDATION: Stone Brick Concrete Co 2. WALL STRUCTURE: Wood Frame Post & Beam Load Bearing Masonry Stone Brick Metal Iron Steel Other Other 3. WALL COVERING: Clapboard Wood Shingle Novelty Stucco Stone Brick She Asphalt Sheeting Composite Board Concrete Asphalt Sheeting Composite Board Concrete Metal Rolled Asphalt Sheet Metal Rolled Asphal	Board & Batten Shiplap Aluminum et Metal Asphalt Shingles Vinyl ther ingle Standing Seam Tim Slate sphalt Other Dimensions at Shed Mansard Jerkinhead Bay Windows Ells Chimneys Other
MAP (Indicate North in circle):	РНОТО
'	
·	
·	
	Description of View:
	Photographer: Negative with: S.R.R.C.
	Negative File Number:

ADDITIONAL ARCHITECTURAL AND STR The South Hampton Meetir		in 1743 and	was torn down
in 1832 when the new Tov	wn Hall was built :	in the same y	ear. The Meeting
house was a multi-purpos ional Church Meetings to			
bolder now rests on the commons directly in from	site of the old Me	ectinghouse r	
		÷	
			•
		, J.	·
_	•		
-	J		,
DELATED CTRUCTURES AND CONTEXT			
RELATED STRUCTURES AND CONTEXT:			
		-	
BOUNDARY AND ACREAGE DESCRIPTION			
,42 Acres		•	
REFERENCES:			
STATEMENT OF SIGNIFICANCE (Evalu		•	
The bolder on the common house constructed c. 174			
the present townhall was			1000
			·
•	`		
•	•		
SURROUNDING ENVIRONMENT: Open La	nd Woodland Scatte	ered Bldas Moc	lerately Ruil+ Un
Densely Built Up Residential	Commercial Indus	trial Agricult	cural
Roadside Strip Development 0	ther		
Recorded By: Lance Bennett	4.	_	2/05/50
		. Dat	ce: 2/20/79

HISTORIC PRESERVATION PROGRAM - STRAF One Water Street, Exeter, New Hampsh	
TOWN: South Hampton COUNTY: Rockingham	UTM: Z /E /N
SURVEY NUMBER: Empty Lot "C"	USGS QUAD:
COMMON NAME:	FUNCTIONAL TYPE:
HISTORIC NAME:	PRESENT USE:
LOCATION: N. side of Hilldale, S. side of Main Ave., bounded by Site 159 and the	ARCHITECT/BUILDER:
OWNER: Jewell E. Currier old ceme-	CONDITION: Exc. Good Fair Poor Ruins
ADDRESS: Main Ave., RFD tery	INTEGRITY: Original Site Moved
So. Hampton, NH 03827	Date
MAP & PARCEL # : 2-39	Major Alterations & Date:
DATE:	
SOURCE:	
STYLE:	LEVEL/SIGNIFICANCE: NatlStateLocal
GENERAL DESCRIPTION: Structural System	
1. # Stories # Bays Approx. Dimensio	nsWindow Sash
Roof Style: GableHipGambrelFlat MonitorSawtoothOther	SnedmansardJerkinnead
Appendages: PorchesTowersDormers	_Bay WindowsEllsChimneys
WingsCupolasShedsGa Entry Location: CenterSidehallOther	rageOther
2. FOUNDATION: Random RubbleCut Granite_	
Other	DI POR DIONE COCCURRENCE DE L'OCK
3. WALL STRUCTURE: Wood Frame: Post & BeamBalloon FrameOther Load Bearing Masonry: StoneBrickConcrete BlockOther	
Metal: IronSteelOther	-
4. WALL COVERING: ClapboardWood Shingle_ AluminumNoveltyStuccoStone_ VinylAsphalt SheetingComposite	BrickSheet MetalAsphalt Shingles
5. ROOF SHEATHING: Wood ShingleAsphalt S	hingleStanding Seam TinSlate
Pressed MetalSheet MetalRolled AsphaltGravelOther 6. ENGINEERING STRUCTURE:	
G. ENGINEERING STRUCTURE.	
MAP (Indicate North in circle):	РНОТО
	Description of View:
	Negative File Number:
	Photographer:
	Negâtive on file with: SRRC

	;
ARCHITECTURAL OR STRUCTURAL DESCRIPTION:	1:
Empty lot. No built site feat	tures. Lightly wooded.
	<i>.</i>
RELATED STRUCTURES AND CONTEXT:	
STATEMENT OF SIGNIFICANCE (Evaluation &	Historical Associations):
	inuity of streetscape. Important to maintaining ity of the Town Center.
REFERENCES:	
	•
MAP DATA:	
CUDDOUNDANG FAMADONALE OF THE OWNER OWNE	
Densely Built UpResidentialComment Roadside Strip DevelopmentOther	oodlandScattered BldgsModerately Built Up ercialIndustrialAgricultural
BOUNDARY AND ACREAGE DESCRIPTION: 4 acres	
Recorded By:	Date:

Strafford Rockingham Regional Council

99 Water Street, Exeter, New Hampshire

Phone:	(603)	778-0	885
--------	-------	-------	-----

Intrusion

WN: South Hampton COUNTY: Rockingham	UTM: Z 19 /E 339330 /N 4749220
JRVEY NUMBER: 160	USGS QUAD: Exeter Quad 7.5' Series
	FUNCTIONAL TYPE: Dwelling
COMMON NAME: Hyla Brook HISTORIC NAME:	DEFORME HOS
LOCATION: .26 miles south of Bernard	1000.2202
Square	ARCHITECT/BUILDER: Unknown
OWNER: Feter Bryant Hilldale Avenue	CONDITION: Exc. Goody Fair Poor Ruins
ADDRESS: Hilldale Avenue South Hampton, NH.	INTEGRITY: Original Site X Moved (When:)
MAP & PARCEL #: 2-26	(when.
DATE: 1940	Major alterations & date: gambrel roofed
SOURCE: Mrs Bryant	eddition
STYLE: Cape	LEVEL/SIGNIFICANCE: Natl State Local
GENERAL DESCRIPTION: Structural System	 -
1. FOUNDATION: Stone Brick Concrete X Co	ncrete Block
2. WALL STRUCTURE: Wood Frame Y Post & Beam	Ballon Frame Other
Load Bearing Masonry Stone Brick Metal Iron Steel Other	_ concrete block_ other
Other_	
3. WALL COVERING: Clapboard Wood Shingle	_Board & BattenShiplapAluminum eet MetalAsphalt ShinglesVinyl
Asphalt Sheeting Composite Board C	ther
14. ROOF SHEATHING: Wood Shingle Apshalt Sh	ringle x Standing Seam Tim Slate
Pressed Metal Sheet Metal Rolled A 5. ENGINEERING STRUCTURE:	Asphalt_Other_
6. OTHER:	
# of Stories_116_ # of Bays_5x2Approx.	Dimensions 36' x 20'
Roof Style: Gable x Hip Gambrel Fl	at Shed Mansard Jerkinhead
Monitor Sawtooth Other Appendages: Porches X Towers Dormers	Bay Windows Ells Chimneys 2
wings cupotas sneas Garage	utner
Entry Location: Center Sidehall Ot	ner
MAP (Indicate North in circle):	РНОТО
1	
	Description of View: Front (northeast)
	Side (northwest)

Photographer: Lance Bennett Negative with: S.R.R.C. SH-79-A3/26A-27

ADDITIONAL ARCHITECTURAL AND STRUCTURAL DESCRIPTION:
ADDITION D
RELATED STRUCTURES AND CONTEXT:
BOUNDARY AND ACREAGE DESCRIPTION: 22 acres bounded by north-Hilldale Avenue, south-Unknown, East- G Buxto /E Buxton, west-Ross/Robinson
REFFRENCES: .
STATEMENT OF SIGNIFICANCE (Evaluation & Historical Associations):
SURROUNDING ENVIRONMENT: Open Land $\underline{\chi}$ Woodland $\underline{\chi}$ Scattered Bldgs Moderately Built Up Densely Built Up Residential Commercial Industrial Agricultural Roadside Strip Development Other
Recorded By: Jack Beard
Date: 2/12/79

Strafford Rockingham Regional Council

99 Water Street, Exeter, New Hampshire

Phone: (603) 778-0885

Intrusin

Photographer: Lance Bennett 28A-2 Negative with: S.R.R.C. SH_10_AZ/27A-

WN: South Hampton COUNTY: Rockingham	UTM: Z 19/E 239410 /N 4749110
JRVEY NUMBER: 161	USGS QUAD: Exeter Quad 7.5' Series
COMMON NAME: Buxton House	FUNCTIONAL TYPE: Dwelling
HISTORIC NAME:	PRESENT USE: Residential
LOCATION: .09 miles S of Barnard Square	ARCHITECT/BUILDER: Unknown
OWNER: G. C. Buxton	CONDITION: Exc. GoodX Fair Poor Ruins
ADDRESS: 'Hilldale Avenue South Hampton, NH	INTEGRITY: Original Site X Moved
MAP & PARCEL #: 2-25	(When:
DATE: c. 1968	Major alterations & date:
SOURCE: South Hampton Building permit	
STYLE: Cape	LEVEL/SIGNIFICANCE: Natl State Local
GENERAL DESCRIPTION: Structural System	—-
1. FOUNDATION: Stone Brick Concrete x Concre	Ballon Framey Other
Load Bearing Masonry Stone Brick	_Concrete Block Other
Metal Iron Steel Other Other	
3. WALL COVERING: Clapboard Wood Shingle	Board & BattenX Shiplap Aluminum
Novelty Stucco Stone Brick Sheet Asphalt Sheeting Composite Board O	et Metal Asphalt Shingles Vinyl '
. 4. ROOF SHEATHING: Wood Shingle Apshalt Sh	ingle x Standing Seam Tim Slate
Pressed Metal Sheet Metal Rolled A. 5. ENGINEERING STRUCTURE:	sphaltOther
6. OTHER:	
# of Stories 1½ # of Bays 3x2Approx.	Dimensions 32' x 20'
Roof Style: Gable X Hip Gambrel Fl. Monitor Sawtooth Other	at Sned Mansard Jerkinnead
Monitor Sawtooth Other Appendages: Porches Towers Dormers	Bay WindowsEllsChimneys
Wings Cupolas Sheds Garage Entry Location: Center Sidehall Otl	Uther
MAP (Indicate North in circle):	PHOTO
(character not an in circle).	111010
	Description of View: Front (north)
	C-1- ()

	ON.
ADDITIONAL ARCHITECTURAL AND STRUCTURAL DESCRIPT	ion.
	•
•	
	· ·
RELATED STRUCTURES AND CONTEXT:	
A barn with vertical board siding, 6/ roof with attaching sheds.	6 sash, and a wood shingled gable
a sour matter a statement bridge.	
BOUNDARY AND ACREAGE DESCRIPTION:	
16 acres bounded to the north-Hilldal	e Avenue, south-Hill/Loffin.
east-E. Buxton/Fraser/Atherton/Syvers	ton/Gracher, west-Bryant.
REFERENCES:	_
STATEMENT OF SIGNIFICANCE (Evaluation & Historia	Accorations).
STATEMENT OF SIGNIFICANCE (Evaluation & Historica	ASSOCIATIONS):
SURROUNDING ENVIRONMENT: Open Land www. Woodland ws. Densely Built Up_ Residential Commercial_ Roadside Strip Development_ Other_	Scattered BldgsModerately Built Up IndustrialAgricultural_X_Orchard
Recorded By: Jack Beard	
	Date: 2/12/79
o vietnika i na katalogija kan katalogija katalogija katalogija katalogija katalogija katalogija katalogija ka	L1 'L1 ()

99 Water Street, Exeter, New Hampshire

Phone: (603) 778-0885

Intrusion

WWN: South Hampton COUNTY: Rockingham	UTM: Z 19 /E 239545 /N 4749245		
GRVEY NUMBER: 162	USGS QUAD: Exeter Cuad 7.5' Series		
COMMON NAME: Company and the common name:	FUNCTIONAL TYPE: Dwelling		
HISTORIC NAME:	PRESENT USE: Residential		
LOCATION: .01 miles S of Barnard Square	ARCHITECT/BUILDER: Unknown		
OWNER: Joan Buxton	CONDITION: Exc. Good / Fair Poor Ruins		
ADDRESS: Hilldale Avenue South Hampton, NH.	INTEGRITY: Original Site X Moved		
MAP & PARCEL #: 2-24	(When:)		
DATE: c. 1970	Major alterations & date:		
SOURCE: Lance Bennett			
STYLE: Ranch	LEVEL/SIGNIFICANCE: Nat1 State Local		
GENERAL DESCRIPTION: Structural System			
1. FOUNDATION: Stone Brick Concrete C	Concrete Block x		
2. WALL STRUCTURE: Wood Frame Post & Bean Load Bearing Masonry Stone Brick			
Metal Iron Steel Other			
Other 3. WALL COVERING: Clapboard Wood Shingle	Board & Batten Shiplap Aluminum v		
NoveltyStuccoStoneBrickSh	neet Metal Asphalt Shingles Vinyl		
Asphalt Sheeting Composite Board 4. ROOF SHEATHING: Wood Shingle Apshalt S	OtherShingle y Standing Seam TimSlate		
Pressed Metal Sheet Metal Rolled	d Asphalt_ Other		
5. ENGINEERING STRUCTURE:			
# of Stories # of Bays_Zx2Approx. Roof Style: Gable X Hip Gambrel F	x. Dimensions 36' x 24'		
Roof Style: Gable <u>x</u> Hip Gambrel F Monitor Sawtooth Other	_FlatShedMansardJerkinhead		
Appendages: Porches Towers Dormer	Towers Dormers Bay Windows Ells Chimneys		
WingsCupolasShedsGarage_ Entry Location: Center_X Sidehall C	Other		
The state of the s	, one,		
MAP (Indicate North in circle):	РНОТО		
	Compared to the second		
	Description of View: Front (northwest)		
	Side (southwest)		
	Photographer: Lance Bennett		
	Negative With: S.R.R.C. SH-79-A3/29-30		

ABDITIONAL ARCHITECTURAL ARD	STRUCTURAL DESCRIP	FIUN.		. 1
•			į,	
•.				requirement.
	· ·	. •	·	-
•				
				7 7
			•	
RELATED STRUCTURES AND CONTEX	T: .			
	•			
BOUNDARY AND ACREAGE DESCRIPT				
2 acres bounded to the west-G. Buxton.	he north-Hilldal	e Avenue, sou	th-Fraser, e	ast-Fraser,
West of Barbons				
REFERENCES:	·			
•				
		•		
ZTATELIEUT OF OXOMETONIOS IS				
STATEMENT OF SIGNIFICANCE (EV	aluation & Histori	cal Association	s):	
	•	•	•	
		•		
	•	•		
Š			•	· ·
į.				
		·	·	
ين ريام العمين بيراً .	·			
•				
SURROUNDING ENVIRONMENT: Open	Land . Woodland	Scattered Bldo	s Moderately	Builf Un v
SURROUNDING ENVIRONMENT: Open Densely Built Up Resident Pondeide Strip Development	ial y Commercial	IndustrialA	gricultural_	
Roadside Strip Development_	_ utner			
Recorded By: Lance Bennett			Date: 2/12	/70
			Da (C. 7/1)	7779

Strafford Rockingham Regional Council

1 Water Street, Exeter, New Hampshire

Phone: (603) 778-0885

Contributing

Photographer: Lance Bennett

Negative File Number: Sh/79/C#4 5A-6 6A-7

Negative with: S.R.R.C.

4A-5

TOWN: South Hampton COUNTY: Rockingham UTM: Z 19 /E 339580 /N 4749240 SURVEY NUMBER: 163 USGS QUAD: Exteter 7.5: min FUNCTIONAL TYPE: Dwelling COMMON NAME: R. Fraser House HISTORIC NAME: Major Moses Eaton Jr. PRESENT USE: Residential LOCATION: Barnard Square ARCHITECT/BUILDER: Unknown CONDITION: Exc. X Good Fair Poor Ruins OWNER: Nr. & Mrs. Robert Fraser ADDRESS: Hilldale Avenue South Hampton, NH. INTEGRITY: Original Site X Moved (When: MAP & PARCEL #: 2-23 Major alterations & date: None c. 1830 DATE: SOURCE: Lance Bennett, Jack Beard STYLE: Federal LEVEL/SIGNIFICANCE: Natl Statey Localy GENERAL DESCRIPTION: Structural System FOUNDATION: Stone <u>x</u> Brick <u>Concrete Concrete Block</u>
 WALL STRUCTURE: Wood Frame <u>Post & Beam x</u> Ballon Frame <u>Other Load Bearing Masonry Stone Brick Concrete Block Other</u> Metal Iron Steel Other 0ther 3. WALL COVERING: Clapboardy Wood Shingle Board & Batten Shiplap Aluminum Novelty Stucco Stone Brick Sheet Metal Asphalt Shingles Vinyl Asphalt Sheeting Composite Board Other

4. ROOF SHEATHING: Wood Shingle Apshalt Shingle x Standing Seam Tim Slate Pressed Metal Sheet Metal Rolled Asphalt Other 5. ENGINEERING STRUCTURE: 6. OTHER: # of Stories 2 # of Bays_{5x2} Approx. Dimensions 481 x 241
Roof Style: Gable Hip x Gambrel Flat Shed Mansard Jerkinhead Monitor Sawtooth Other

Appendages: Porches X Towers Dormers Bay Windows Ells X Chimneys 3

Wings Cupolas X Sheds Garage Other Entry Location: CenterX Sidehall Other MAP (Indicate North in circle): РНОТО MAIN AVE · ILDALE AVE (B) (B) Description of View: Northeast, northeast northeast

A fine example of Federal residential architecture the main features of the Fraser home include: symetrical fenestration; two over two windows; with simple surrounds with architrave trim; a multi-paneled door, topped by a louvered semi-eliptical fan, flanked by sidelights and plain pilasters supporting an entabulature; a soffit-frieze molding; hip roof; and twin-inset chimneys. Features of the three-bay, gable roof ell include; a six paneled side entry above which is a transom with eight lights; six over six windows with architrave trim; a central chimney; and a small purch supported by simple columns. The west four by three enclosed sun porch has paneled outside walls, two over two windows, and a slightly hipped roof.

RELATED STRUCTURES AND CONTEXT: A gable roof barn whose main features include a bracketted cornice; wide pilasters. Long windows with shutters and semi-circular heads; an 8 sided cupola with cornice brackets; and a round, keystoned casement type wind in the gable.

BOUNDARY AND ACREAGE DESCRIPTION: 61/2 acres bounded to the north-Hilldale Avenue, south-G. Buxton, east - Town/Syverston, west- J. Buxton, G. Buxton.

REFERENCES: Interview with Mrs. R. Fraser 2/27/79

STATEMENT OF SIGNIFICANCE (Evaluation & Historical Associations):

Built c. 1827 the Major Moses Eaton Jr. house is one of the few examples of High-style Federal residential architecture in South Hampton. Located on the fringe of Barnard square the Eaton home is an important contributor to the aesthetic value and cohesiveness of the town center. The house was built on a tract of parsonage land which was "remised released, and quick claimed for 900 years to Major Moses Eaton Jr, "a prominent businessman known as a gentleman, harness-maker, Boston retailer, and chaise maker. He also held the public positions of; representative; selectman; post-master; and deputy sheriff. Major Eaton died in 1862 with an estate worth \$60,000.

SURROUNDING ENVIRONMENT: Open Land X Woodland X Scattered Bldgs Moderately Built Up X Densely Built Up Residential Commercial Industrial Agricultural Roadside Strip Development Other

Recorded By: Lance Bennett

Date: 2/20/79

Strafford Rockingham Regional Council

1 Water Street, Exeter, New Hampshire

Phone: (603) 778-0885

Contributing

Negative File Number: SH-79-B#4/7A-8

UTM: Z 19 /E 339610 /N 4749215
USGS QUAD: Exeter 7.5' Seroes
FUNCTIONAL TYPE: Town Hall
PRESENT USE: Town Hall, classroom, Library
ARCHITECT/BUILDER: Unknown
CONDITION: Exc. Good Fair Poor Ruins
INTEGRITY: Original Site X Moved
(When:)
Major alterations & date:
LEVEL/SIGNIFICANCE: Natl_State x Localx
·
Board & Batten Shiplap Aluminum Board & Batten Shiplap Aluminum Bet Metal Asphalt Shingles Vinyl Other ninglex_ Standing Seam Tim Slate asphalt Other Dimensions40' 58' at Shed Mansard Jerkinhead Bay Windows Ells Chimneysx Other her
Description of View: Front (north) Photographer: Lance Bennett Negative with: S.R.R.C.

The town hall, built in the Greek Revival style, was erected in the same period as the church and schoolhouse and is stylistically similar to both. Like the church the town hall has paired windows on the side walls, distinctively topped by louvered semi-circular fans. The town hall was originally capped by a large belfry which would have related its design even more closely to the church. Other architectural features include a pedimented gable oriented toward the street; a louvered attic vent; wide cornerboards; and modern fire doors beneath a flat hood supported by drop scroll bracketts. Appendages include the fire station; a garage like structure, attached to the southwest corner; a one story hip roofed ell; and a one story gable roofed wing extending from the southeast corner with an attached shed.

REL	ATED	STRUCTURE	S AND	CONTEXT:

BOUNDARY AND ACREAGE DESCRIPTION: Bounded to the north-Main Avenue, east-Barnard School, south and west-Fraser

REFERENCES:

STATEMENT OF SIGNIFICANCE (Evaluation & Historical Associations):

The town hall is important both visually and socially to the town center of South Hampton. Architecturally it is linked with the Barnard School and Baptist Church forming a nucleus of Greek Revival public buildings. Traditionally town halls have been the center of town activity throughout New England and it is important that the South Hampton town hall continue in its originnal function today.

SURROUNDING ENVIRONMENT: Open Landy Woodland Scattered Bldgs Moderately Built Upx Densely Built Up Residential Commercial Industrial Agricultural Roadside Strip Development Other

Recorded By: Lance Bennett

Date: 2/20/79

Strafford Rockingham Regional Council

1 Water Street, Exeter, New Hampshire

Phone: (603) 778-0885 Contributing

TOWN: South Hampton COUNTY: Rockingham	UTM: Z 19/E 339655 /N 4749210
SURVEY NUMBER: 165	USGS QUAD: Exeter 7.5' min.
COMMON NAME: Barnard School	FUNCTIONAL TYPE: School
HISTORIC NAME: Barnard Academy	PRESENT USE: School
LOCATION: Barnard Square	ARCHITECT/BUILDER:
OWNER: Barnard School Trust	CONDITION: Exc. Good x Fair Poor Ruins
	INTEGRITY: Original Site X Moved
ADDRESS: South Hampton, NH. MAP & PARCEL #: 2-2/A	(When:
DATE: c. 1832	Major alterations & date: Rear wing added,
SOURCE: Mr. Barnard	date unknown
STYLE: Greek Revival	LEVEL/SIGNIFICANCE: Natl State Local X
GENERAL DESCRIPTION: Structural System	
1. FOUNDATION: Stone X Brick Concrete Co 2. WALL STRUCTURE: Wood Frame Post & Beam Load Bearing Masonry Stone Brick Metal Iron Steel Other Other 3. WALL COVERING: Clapboard X Wood Shingle Novelty Stucco Stone Brick She Asphalt Sheeting Composite Board O 4. ROOF SHEATHING: Wood Shingle Apshalt Sheetsed Metal Sheet Metal Rolled A 5. ENGINEERING STRUCTURE: 6. OTHER: # of Stories 2½ # of Bays3x5 Approx. Roof Style: Gable Hip Gambrel Fl Monitor Sawtooth Other Appendages: Porches Towers Dormers Wings X Cupolas Sheds Garage Entry Location: Center Sidehall Ot	Ballon Frame Other Concrete Block Other Board & Batten Shiplap Aluminum et Metal Asphalt Shingles Vinyl ther ingle X Standing Seam Tim Slate sphalt Other Dimensions 36' x 80' at Shed Mansard Jerkinhead Bay Windows Ells Chimneys Other
MAP (Indicate North in circle):	РНОТО
main ave	
िष्ठ	
The state of the s	Photographer: Lance Bennett Negative with: S.R.R.C. Negative File Number: SH-79-64

Bar front ga Other fe panels o two othe story wi	wer three	l is a s imented lude cor short re tyled er he rear	simply sty; and container pilas ecessed paintrances, of the bu	led, headins a so ters, a nels) fl two-over ilding.	vily ma uare ve six-pan anked b -two wi	ssed, Gr ent and t eled mai y pilast endows, a	he Barnan n door (t ers risin nd a hood	rd School three bays ng to an (d shading	sign. s, recessed entablature, the second-
				-				-	
	t								
•	•		4 .		•				

RFI	ATFD	STRUCTURES	AND	CONTEXT:
116	NILU	JINUU I UNLU	nin D	00111

BOUNDARY AND ACREAGE DESCRIPTION: Bounded to the north by Hilldale Avenue, south by Syverston, east-Jewell Street, west by the Town Hall/Cemetery

REFERENCES: Amesbury Daily News, March 9, 1900

STATEMENT OF SIGNIFICANCE (Evaluation & Historical Associations):

Dating from the same era as the Town Hall and the Baptist Church, the Barnard School is an integral component of the Barnard Square streetscape. The school was founded by Benjamin Barnard, whose 1832 will established a permanent fund, the income from which was to be used for the support of a free school. To this day the school building is owned by the trustees of the Benjamin Barnard estate. The school was designed sympathetically with its surrounding structures and has been used as a school since it was built.

SURROUNDING ENVIRONMENT: Open Land \underline{x} Woodland Scattered Bldgs Moderately Built UpX Densely Built Up Residential Commercial Industrial Agricultural Roadside Strip Development Other

Recorded By: Lance Bennett

Date: 2/23/79

Strafford Rockingham Regional Council

99 Water Street, Exeter, New Hampshire

Phone: (603) 778-0885

Contributing

TOWN; South Hampton COUNTY: Rockingham	UTM: Z 19/E 338630 /N 4750085	
SURVEY NUMBER: 217	USGS QUAD: Exeter Quad 7.5	
COMMON NAME: Nettie Hellen House	FUNCTIONAL TYPE: Residential	
HISTORIC NAME: Unknown	PRESENT USE: Residential	
LOCATION: N side of Main Avenue, .7	ARCHITECT/BUILDER: Unknown	
OWNER: Nettie Hellen	CONDITION: Exc. Good x Fair Poor Ruins	
Appress. Main Avenue	INTEGRITY: Original Site & Moved	
MAP & PARCEL #: 5-29	(When:)	
DATE: c. 1850	Major alterations & date:	
SOURCE:		
STYLE: Greek Revival	LEVEL/SIGNIFICANCE: Natl State Local X	
GENERAL DESCRIPTION: Structural System		
1. FOUNDATION: Stone XBrick Concrete Co	ncrete Block	
2. WALL STRUCTURE: Wood Frame X Post & Beam	X Ballon Frame Other	
Load Bearing Masonry Stone Brick Metal Iron Steel Other	_ concrete Block Other	
. Other	Decul A Detter China	
3. WALL COVERING: Clapboard Wood Shingle Board & Batten Shiplap Aluminum Novelty Stucco Stone Brick Sheet Metal Asphalt Shingles Vinyl		
Asphalt Sheeting Composite Board X Other		
4. ROOF SHEATHING: Wood Shingle Apshalt Shingle X Standing Seam Tim Slate Pressed Metal Sheet Metal Rolled Asphalt Other		
5. ENGINEERING STRUCTURE:		
6. OTHER: # of Stories 1½ # of Bays 3x2 Approx. Dimensions 20' 30' M.B.		
Roof Style: Gable X Hip Gambrel Flat Shed Mansard Jerkinhead		
MonitorSawtoothOther Appendages: Porches1 TowersDormersBay WindowsElls Chimneys 1		
Wings Cupolas Sheds Garage Other		
Entry Location: CenterSidehall_XOt	ner	
MAD /7 /: + N + H · · · · · · · · · · · · · · · ·		
MAP (Indicate North in circle):	PHOTO	
SHED		
CIOSED STATE OF THE STATE OF TH		
CLOSED - 2	Marie Control of the	
WELL \	Description of View: S Elevation	
	. ·	
Main Avenue	Photographer: Gretchen Langheld Negative with: S.R.R.C.	

The house has its gable end facing the road. It has a plain box cornice and cornice returns and a corbeled chimney cap. A closed porch, a subsequent addition, runs the length of the south gable (facing the road) and the west side of the house. The north end of the west face of the porch has a gabled roof with a closed triangler pediment and box cornice.

RELATED STRUCTURES AND CONTEXT:

The shed in back has wooden shingles and a stone foundation.

BOUNDARY AND ACREAGE DESCRIPTION:
Thirty acres bounded on the N by Hellen E by Bonah, S by Main Avenue and W by Donald Hellen.

REFERENCES: *

STATEMENT OF SIGNIFICANCE (Evaluation & Historical Associations):

This house is a vernacular farmhouse built c. 1850 and as such is a significant part of the agricultural heritage of South Hampton.

SURROUNDING ENVIRONMENT: Open Land \underline{X} Woodland Scattered Bldgs \underline{X} Moderately Built UpDensely Built UpResidential Commercial Industrial Agricultural \underline{X} Roadside Strip Development Other

Recorded By: Gretchen Langheld

Date: 2/16/79

Strafford Rockingham Regional Council

99 Water Street, Exeter, New Hampshire

Phone: (603) 778-0885

Contributing

	P	
TOWN: South Hampton COUNTY: Rockingham	UTM: Z 19 /E 338740 /N 4749990	
SURVEY NUMBER: 219	USGS QUAD: Exeter Quad 7.5	
COMMON NAME: Bonah House	FUNCTIONAL TYPE: Farmhouse	
HISTORIC NAME: John L. Currier House	PRESENT USE: Residential	
LOCATION: N side of Main Avenue, .6 mile W of Town Common	ARCHITECT/BUILDER: John Currier (?)	
OWNER: Ernest Bonah	CONDITION: Exc.X Good Fair Poor Ruins	
ADDRESS: Main Avenue South Hampton, NH,	INTEGRITY: Original Site X Moved	
MAP & PARCEL #: 5-30	(When:	
DATE: c. 1860	Major alterations & date: Door repositioned	
SOURCE: Bernard Hight (Holimate)	Date unknown, Rear wing modernized,	
STYLE: Greek Revival	Date unknown. LEVEL/SIGNIFICANCE: Natl_State_XLocal_	
GENERAL DESCRIPTION: Structural System		
1. FOUNDATION: Stone_X_BrickConcreteCon	ncrete Block	
2. WALL STRUCTURE: Wood Frame Post & Beamy	Ballon Frame Other	
Load Bearing Masonry Stone Brick Metal Iron Steel Other	Concrete Block Other	
Other		
3. WALL COVERING: Clapboard Wood Shingle x Board & Batten Shiplap Aluminum		
Novelty Stucco Stone Brick Sheet Metal Asphalt Shingles Vinyl Asphalt Sheeting Composite Board Other		
4. ROOF SHEATHING: Wood Shingle Apshalt Shingle Standing Seam Tim Slate		
Pressed Metal Sheet Metal Rolled AsphaltX Other		
5. ENGINEERING STRUCTURE: 6. OTHER:		
# of Stories 2½ # of Bays 3x4Approx. Dimensions 25' x 35' M. B.		
Roof Style: Gable X Hip Gambrel Flat Shed Mansard Jerkinhead		
Monitor Sawtooth Other Appendages: Porches Towers Dormers Bay Windows Ells Chimneys		
Wings Cupolas Sheds Garage Other		
Entry Location: Center_ Sidehall X Oth	her	
MAP (Indicate North in circle):	РНОТО	
GARAGE BARN)		
BARH		
T	· · · · · · · · · · · · · · · · · · ·	

Description of View: Se and SW Elevations

Photographer: Negative with: S.R.R.C. Negative File Number: SH-79-4B/#11 &12

MAIN AVENUE

SE

Greek Revival elements of the house include the gable end facing the street, box cornice with returns, and interior detail typical of the period such as tapered door trim and four-panelled doors. The main entry, now located on the gable end, was originally located to the west, on a small porch that has been closed in, The window treatment is very simple, with six over six sash, thin muntins, and the original cylinder glass. A 1918 photograph shows shutters on the windows, a typical feature of the Greek Revival period. Wood shingles have been added to the house, date unknown.

RELATED STRUCTURES AND CONTEXT: Large shingled barn with shed attached at back. Barn is connected to the house by a long carriage shed, now used as garage. The barn, with a random rubble and brick foundation, seems to predate the house. Inside the barn is a brick vegetable cellar.

BOUNDARY AND ACREAGE DESCRIPTION:

Eighty-nine acres bounded on the N by East Kingston line, E by Cressy, S by Main Avenue and W by Hellen.

REFERENCES: Interview with Mrs Cyril Embree, 2/6/79, and Ernest Bonah, present owner, 2/16/79.

STATEMENT OF SIGNIFICANCE (Evaluation & Historical Associations):

In combination with its long carriage shed and massive barn, the Bonah House is an imposing presence on the landscape, and makes a strong historical statement about rural nineteenth century life. In spite of cosmetic alterations to the exterior of the house, its basic integrity remains intact. More serious alterations to the interior, particularly in the rear of the house, tend to confuse the original layout, but significant period detail has been well preserved, including mantel pieces, doors and door trim of the Greek Revival period.

SURROUNDING ENVIRONMENT: Open Land \underline{x} Woodland Scattered Bldgs Moderately Built UpDensely Built UpResidential \underline{x} Commercial Industrial Agricultural \underline{x} Roadside Strip Development Other

Recorded By: Bernard Hiatt

Date: 2/16/79

Strafford Rockingham Regional Council

99 Water Street, Exeter, New Hampshire

Phone: (603) 778-0885

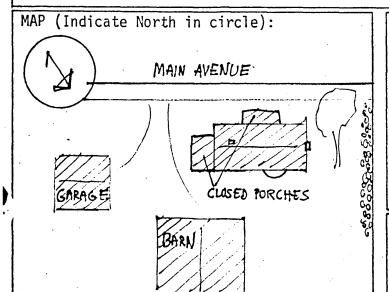
-0885 Contributing UTM: Z₁₉ /E 338900 /N47

COUNTY: Rockingham Z₁₀ /E 338900 /N4749915 TOWN: South Hampton UTM: USGS QUAD: Exeter Quad 7.5 SURVEY NUMBER: COMMON NAME: FUNCTIONAL TYPE: Farmhouse Cressy House HISTORIC NAME: Unknown PRESENT USE: Residential N side of Main Avenue, 1/2 LOCATION: ARCHITECT/BUILDER: Unknown mile W of Town Common CONDITION: Exc. Good x Fair Poor Ruins Horace T. Cressy OWNER: ADDRESS: Main Avenue South Hampton, NH. INTEGRITY: Original Site X Moved (When: MAP & PARCEL #: 5-32 Major alterations & date: Front portico c. 1770 DATE: SOURCE: Gretchen Langheld (Estimate) added: c. 1850. closed c. 1945. LEVEL/SIGNIFICANCE: Natl StateX Local STYLE: Georgian Cane GENERAL DESCRIPTION: Structural System FOUNDATION: Stone_XBrick__ Concrete__ Concrete_Block__
 WALL STRUCTURE: Wood Frame__ Post & Beam_X Ballon Frame__ Other_ Load Bearing Masonry Stone Brick Concrete Block Other Metal Iron Steel Other Other -3. WALL COVERING: Clapboard Wood Shingle Board & Batten Shiplap Aluminum Novelty Stucco Stone Brick Sheet Metal Asphalt Shingles Vinyl Asphalt Sheeting Composite Board Other X Alumimum Siding 4. ROOF SHEATHING: Wood Shingle Apshalt Shingle Standing Seam Tim Slate Pressed Metal Sheet Metal Rolled Asphalt X Other ENGINEERING STRUCTURE: 6. OTHER: # of Stories 1½ for Bays 5x3 Approx. Dimensions 35! x28! M. Roof Style: Gable X Hip Gambrel Flat Shed Mansard Jerkinhead Monitor Sawtooth Other

Appendages: Porches 2 Towers Dormers Bay Windows 1 Ells Chimneys 3

Wings Cupolas Sheds Garage Other Entry Location: Center X Sidehall X Other___

PHOTO





Description of View: S Elevation

Photographer: Gretchen Langheld Negative with: S.R.R.C. Negative File Number: SH-79-4B/#10

ADDITIONAL ARCHITECTURAL AND STRUCTURAL DESCRIPTION: The house has a small Greek Revival portico on the main facade which was added c. 1850 and closed c. 1947. The portico has a closed triangular pediment and a boxed cornice.
RELATED STRUCTURES AND CONTEXT:
There is a fine early barn with a foundation of rough-Cut granite blocks and random rubble. It is standard post and beam framed and clapboard-sided. The two-car garage is a recent addition.
BOUNDARY AND ACREAGE DESCRIPTION: Twenty-three acres bounded N by Michaud, E by Gosselin, S by Main Avenue and W by Bonah.
REFERENCES:
STATEMENT OF SIGNIFICANCE (Evaluation & Historical Associations): The Cressy House is a good example of an early New Hampshire farm-house which, although undergoing modifications and additions throughout its history, nevertheless maintains its identity and integrity as a part of the rural landscape.
SURROUNDING ENVIRONMENT: Open Land X Woodland X Scattered Bldgs X Moderately Built Up_Densely Built Up_Residential X Commercial_Industrial_Agricultural X Roadside Strip Development_Other_
Recorded By: Gretchen Langheld Date: 2/16/79

Strafford Rockingham Regional Council

99 Water Street, Exeter, New Hampshire

Phone: (603) 778-0885

TOWN: South Hampton COUNTY: Rockingham	UTM: Z19 /E 339030 /N 4749850
SURVEY NUMBER: 222	USGS QUAD: Exeter Quad 7.5
COMMON NAME: Gosselin House	FUNCTIONAL TYPE: Residential
HISTORIC NAME:	PRESENT USE: Residential
LOCATION: N side of Main Avenue .4 mile W of Town Common	ARCHITECT/BUILDER:
OWNER:	CONDITION: Exc. Good Fair Poor Ruins
ADDRESS:	INTEGRITY: Original SiteMoved
MAP & PARCEL #: 5-33	(When:
DATE: c. 1970	Major alterations & date:
SOURCE:	
STYLE: Modern "Cape" style	LEVEL/SIGNIFICANCE: Natl State Local
GENERAL DESCRIPTION: Structural System 1. FOUNDATION: Stone	
MAP (Indicate North in circle):	PHOTO



Description of View: S Elevation

Photographer: Gretchen Langheld Negative with: S.R.R.CH-79-4B/#8

ADDITIONAL ARCHITECTURAL AND STRUCTURAL DESC	RIPTION:
•	
RELATED STRUCTURES AND CONTEXT:	
BOUNDARY AND ACREAGE DESCRIPTION: Two acres bounded N by Bonah, E by W by Cressy.	Coffin, S by Main Avenue and
REFERENCES:	
STATEMENT OF SIGNIFICANCE (Evaluation & History	orical Associations):
SURROUNDING ENVIRONMENT: Open Land Woodlan	d Scattered Bldgs Moderately Built Up
Densely Built Up Residential Commercia Roadside Strip Development Other	I Industrial Agricultural
Recorded By: Bernard Haitt Gretchen Langheld	Date: 2/6/79

Date: 2/6/79

Strafford Rockingham Regional Council

99 Water Street, Exeter, New Hampshire
Phone: (603) 778-0885 Contributing

	200700000000000000000000000000000000000
TOWN: South Hampton COUNTY: Rockingham	UTM: Z19 /E339175 /N 4749780
SURVEY NUMBER: 224	USGS QUAD: Exeter Quad 7.5' Series
COMMON NAME: Coffin House	FUNCTIONAL TYPE: Farmhouse
HISTORIC NAME: Israel Sawyer House	PRESENT USE: Residential
LOCATION: N side of Main Avenue, .3	ARCHITECT/BUILDER: Israel Sawyer
miles W of Town Common OWNER: Peter Coffin	CONDITION: Exc. XGood Fair Poor Ruins
ADDRESS: Main Avenue South Hampton, NH.	INTEGRITY: Original Site X Moved
MAP & PARCEL #: 5-34	(When:)
DATE: c. 1765 Interview with Mrs.	Major alterations & date: Second half of
SOURCE: Cyril Embree, 2/6/79	linouse added, date diknown, possibly in
STYLE: Georgian	1840's. Rear ell added, possibly 1920 LEVEL/SIGNIFICANCE: Natl Statex Local
GENERAL DESCRIPTION: Structural System	
1. FOUNDATION: Stone X Brick Concrete Co	ncrete Block
2 WALL STRUCTURES WOOD Frame Post & Roamy	Rallon Framo Other
Load Bearing Masonry Stone Brick Metal Iron Steel Other	Concrete Block_ Other
Other	
3. WALL COVERING: Clapboard X Wood Shingle X	Board & Batten Shiplap Aluminum
Asphalt Sheeting Composite Board O	et MetalAsphalt ShinglesVinyl
4. ROOF SHEATHING: Wood Shingle Apshalt Sh	ingle Standing Seam Tim Slate
Pressed Metal Sheet Metal Rolled A	sphalt <u>X</u> Other
5. ENGINEERING STRUCTURE: 6. OTHER:	
# of Stories 2½ # of Bays 8x5Approx.	Dimensions <u>65' x 35' M.</u> B.
Roof Style: Gablex Hip Gambrel Flat Shed Mansard Jerkinhead Monitor Sawtooth Other	
Appendages: Porches Towers Dormers	Bay Windows Ells z Chimneysz
wings tupolas Sneds Garage	Uther
Entry Location: Center X Sidehall Ot	ner
MAP (Indicate North in circle):	DUOTO
ORCHARD	PHOTO
1 D V V ORGINES	
BARN	
PORCH	
<u> </u>	
	Description of View: SE elevation
MAIN AVENUE	1

Photographer: Gretchen Langheld Negative with: S.R.R.C. Negative File Number: Str. 46

The original, eastern half of the house is a typical two-story Georgian farmhouse with large center chimney and center entry facing the The western half of the house, a subsequent addition, creates a symmetrical format, with the exception of the small porch added to the west end. The only exterior differences between the two halves are the later, smaller chimney on the small porch on the west end. Both door surrounds are identical and features simple entablatures. The window are trimmed simply and have six over six sash, some with the original wide muntins. The interior detail is well preserved and includes, in the east side of the house, raised panelling and a bolection molding surrounding the fireplace, and in the west side of the house, detail typical of the Greek Revival period.

RELATED STRUCTURES AND CONTEXT:

A large barn attached to the house by a connecting ell. It is locally believed that this barn, now shingled, was moved to the site from across the road.

BOUNDARY AND ACREAGE DESCRIPTION:

Two acres bounded on the N by Bonah and Vozzella, E by Miller, S by Main Avenue and W by Gosselin.

REFERENCES: ·

Interview with Mrs. Cyril Embree and Mrs. Peter Coffin, present owner, 2/6/79.

STATEMENT OF SIGNIFICANCE (Evaluation & Historical Associations):
The Israel Sawyer House is historically, architecturally and aesthetically an outstanding South Hampton structure. A local landmark since it was built c. 1765, its architectural character is enhanced by the fact that the original structure was duplicated at the west side of the main block at a later period, possibly during the Greek Revival period as reflected in the interior trim of the second half of the double house. The present house is well preserved and retains its historical integrity and makes a strong aesthetic statement in the rural landscape. Local legend has it that Israel Sawyer built the house for his bride, Jemima Eastman, whom he married in 1763.

SURROUNDING ENVIRONMENT: Open Land x Woodland x Scattered Bldgsx Moderately Built Up Densely Built Up Residential X Commercial Industrial Agricultural X Roadside Strip Development Other

Recorded By: Bernard Hiatt

Date: 2/16/79

Strafford Rockingham Regional Council

99 Water Street, Exeter, New Hampshire

Phone:	(603)	778-0885
--------	-------	----------

Intrusion

TOWN: South Hampton COUNTY: Rockingham	UTM: Z 19 /E 339220 /N 4749745	
SURVEY NUMBER: 225	USGS QUAD: Exeter Quad 7.5	
COMMON NAME: Miller House	FUNCTIONAL TYPE: Residential	
HISTORIC NAME:	PRESENT USE: Residential	
LOCATION: N side of Main Avenue, .3 mile W of Town Common	ARCHITECT/BUILDER:	
OWNER: James Miller	CONDITION: Exc. Good Fair Poor Ruins	
ADDRESS: Main Avenue South Hampton, NH.	INTEGRITY: Original SiteMoved	
MAP & PARCEL #: 5-35	(When:	
DATE: c. 1970	Major alterations & date:	
SOURCE:	·	
STYLE: Ranch	LEVEL/SIGNIFICANCE: Natl State Local	
GENERAL DESCRIPTION: Structural System		
1. FOUNDATION: Stone Brick Concrete Concrete Block 2. WALL STRUCTURE: Wood Frame Post & Beam Ballon Frame Other Load Bearing Masonry Stone Brick Concrete Block Other Metal_Iron_Steel_Other_		
Other		
MAP (Indicate North in circle):	РНОТО	
	Description of View: S Elevation	
	Photographer: Gretchen Tangheld	

ADDITIONAL ARCHITECTURAL AND STRUCTURAL DESCRIPTION:	
RELATED STRUCTURES AND CONTEXT:	
	•
BOUNDARY AND ACREAGE DESCRIPTION:	6.2.26
Twenty-seven acres bounded N by Vozzella, E by Ker Avenue, W by Coffin.	nneson, S by Main
REFERENCES:	
STATEMENT OF SIGNIFICANCE (Evaluation & Historical Association	ns):
SURROUNDING ENVIRONMENT: Open Land Woodland Scattered Bldc Densely Built Up Residential Commercial Industrial F	gsModerately Built Up
Densely Built Up Residential Commercial Industrial AROadside Strip Development Other	agricultural
Recorded By: Bernard Hiatt	
Gretchen Langheld	Date: 2/67/9

HISTORIC PRESERVATION PROGRAM - STRAF One Water Street, Exeter, New Hampsh		
TOWN: South Hampton COUNTY: Rockingham	UTM: Z /E /N	
SURVEY NUMBER: Empty Lot "D"	USGS QUAD:	
COMMON NAME:	FUNCTIONAL TYPE:	
HISTORIC NAME:	PRESENT USE:	
LOCATION: N.side of Main Avenue	ARCHITECT/BUILDER:	
OWNER: Paul & Anne Kenerson	CONDITION: ExcGoodFairPoorRuins_	
ADDRESS: P.O. Box 82 East Kingston, NH 03827	INTEGRITY: Original Site Moved Date	
MAP & PARCEL # : 5-36	Major Alterations & Date:	
DATE:		
SOURCE:	LEVEL (CICNIETCANCE, National Charles Local	
STYLE:	LEVEL/SIGNIFICANCE: NatlStateLocal	
GENERAL DESCRIPTION: Structural System		
1. # Stories # Bays Approx. Dimensions Window Sash Roof Style: Gable Hip Gambrel Flat Shed Mansard Jerkinhead Monitor Sawtooth Other Appendages: Porches Towers Dormers Bay Windows Ells Chimneys Wings Cupolas Sheds Garage Other		
WingsLupolasSnedsGa Entry Location: CenterSidehallOther	rageOther	
2. FOUNDATION: Random RubbleCut Granite_ Other	BrickConcreteConcrete Block	
3. WALL STRUCTURE: Wood Frame: Post & BeamBalloon FrameOther Load Bearing Masonry: StoneBrickConcrete BlockOther Metal: IronSteelOther		
4. WALL COVERING: ClapboardWood ShingleBoard & BattenShiplap AluminumNoveltyStuccoStoneBrickSheet MetalAsphalt Shingles VinylAsphalt SheetingComposite BoardOther		
5. ROOF SHEATHING: Wood ShingleAsphalt ShingleStanding Seam TinSlate Pressed MetalSheet MetalRolled AsphaltGravelOther		
6. ENGINEERING STRUCTURE:		
MAP (Indicate North in circle):	РНОТО	
	Description of View:	
	Negative File Number: Photographer:	
	Negative on file with: SRRC	

ADDITIONAL ARCHITECTURAL AND STRUCTURAL DE	SCRIPTION;
Empty lot. No built structures o	on site.
	. 1
, ,	
RELATED STRUCTURES AND CONTEXT:	
•	
STATEMENT OF SIGNIFICANCE (Evaluation & Hi	storical Associations):
Contributes to continuity of the	streetscape.
•	-
	· · · · · · · · · · · · · · · · · · ·
REFERENCES:	
TEL ENERGEOV	
MAP DATA:	
SURROUNDING ENVIRONMENT. Open Land Wood	andScattered BldgsModerately Built Up
Densely Built UpResidentialCommerci	ialIndustrialAgricultural
Roadside Strip DevelopmentOther	· ·
DOUNDARY AND ASSESSED DESCRIPTION	
BOUNDARY AND ACREAGE DESCRIPTION: 6.2	acres
Recorded By:	Date:
necolueu by.	Date.

TITOTOTIC T NEDERATITION NOOTON NOC T NOOFO

Strafford Rockingham Regional Council 99 Water Street, Exeter, New Hampshire

Phone: (603) 778-0885

Intrusion

TOWN: South Hampton COUNTY: Rockingham	UTM: Z 19 /E 339420 /N4749525
SURVEY NUMBER: 228	USGS QUAD: Exeter Quad 7.5
COMMON NAME: Jewell Currier House	FUNCTIONAL TYPE: Residential
HISTORIC NAME:	PRESENT USE: Residential
LOCATION: N side of Main Avenue,	ARCHITECT/BUILDER:
	CONDITION: Exc. Good Fair Poor Ruins
OWNER: Jewell Currier Main Avenue	INTEGRITY: Original Site Moved
ADDRESS: South Hampton, NH. MAP & PARCEL #: 2-44	(When:)
DATE: c. 1930	Major alterations & date:
SOURCE:	
STYLE: "Cape" Style	LEVEL/SIGNIFICANCE: Natl State Local
GENERAL DESCRIPTION: Structural System	;
1. FOUNDATION: Stone Brick Concrete Co	oncrete Block
2. WALL STRUCTURE: Wood Frame Post & Beam	Ballon Frame Other
Load Bearing MasonryStoneBrick_ MetalIronSteelOther	_ Concrete Block Other
Other	
3. WALL COVERING: Clapboard Wood Shingle Novelty Stucco Stone Brick She	_ Board & Batten Shiplap Aluminum
Novelty Stucco Stone Brick Sheet Metal Asphalt Shingles Vinyl Asphalt Sheeting Composite Board Other	
4. ROOF SHEATHING: Wood Shingle Apshalt Shingle Standing Seam Tim Slate Pressed Metal Sheet Metal Rolled Asphalt Other	
5. ENGINEERING STRUCTURE:	
6. OTHER: # of Stories # of Pays Approx Dimensions	
# of Stories # of Bays Approx. Dimensions	
MonitorSawtoothOther Appendages: PorchesTowersDormersBay WindowsEllsChimneys	
Appendages: PorchesTowersDormersBay WindowsEllsChimneys WingsCupolasShedsGarageOther	
Entry Location: Center SidehallOt	her
MAP (Indicate North in circle):	РНОТО
	Description of View: S Elevation
	2 220.00201
	Photographer: Gretchen Langheld
	I Negative with: S.R.R.C.
	Negative File Number: SH-79-4B/#2

ADDITIONAL ARCHITECTURAL AND STRUCTURAL DESCRIPTION:					
	٠				
	-				
RELATED STRUCTURES AND CONTEXT:					
BOUNDARY AND ACREAGE DESCRIPTION: Three and a half acres bounded N by Vozzella, E by Vozzella, S . Avenue, W by Miller.	by Main				
REFERENCES:	·				
STATEMENT OF SIGNIFICANCE (Evaluation & Historical Associations):					
SURROUNDING ENVIRONMENT: Open Land Woodland Scattered Bldgs Moderately Endersely Built Up Residential Commercial Industrial Agricultural Roadside Strip Development Other	Built Up				
Recorded By: Bernard Hiatt Gretchen Langheld Date: 2/6	/79				

United States Department of the Interior National Park Service

National Register of Historic Places Inventory—Nomination Form

Continuation sheet

Item number

OMB NO. 1024-0018 EXP. 12/31/84

Page / 1/2/

Multiple Resource Area ...
Thematic Group

dnr-11

Na: Sta	me South Hampton Multip	ole Resource Area		
	mination/Type of Review			Date/Signature
<i>l</i> 1.	Town Center Historic Dist	rict Substantive Rev	_{Tew} Keeper	fram has Dough 4/11/83
			Attest	
ւշ.	Smith's Corner Historic I	Districtered in the National Register	Keeper	HelverByer 4/11
,	•	YEAR AND PROVINCES COMMON COMPON COMP	Attest	
⁷ 3.	Woodman Road Historic Dis	strict Substantive Mevie	Keeper	Some by Dry l 4/11/8
			Attest	•
4.	Highland Road Historic Di	strict Entered in the National Register	Reeper	Selver Byen afful
	•		Attest	
5.	Jewell Town District	Substantille Lovi	Keeper	Some bu Doil 4/11/
	•		Attest	
⁶ 6.	Currier, Capt. Jonathan,	Wntered in the	Keeper	Alous Byen 4/11/8
,		National Register	Attest	
7.			Keeper	
1			Attest	
8.		·	Keeper	
			Attest	
9.	• ·		Keeper	
			Attest	<u></u>
10.			Keeper	
			Attest	