Registration Form

National Register of Historic Places

OMB No. 10024-0018 **RECEIVED 413** AUG 1 7 1995

This form is for use in nominating or requesting determinations for individual properties and districts. See instructions in how to complete the National Register of Historic Places Registration Form (National Register Bulletin 16A). Complete each ATION Analysis (SERVICE appropriate box or business the information requested if an item does not apply to the property being documented, enter "NA" for "not applicable." For functions, architectural classification, materials, and areas of significance, enter only categories and subcategories from the instructions. Place additional entries and narrative items on continuation sheets (NPS Form 10-900a). Use a typewriter, word processor, or computer, to complete all items.

	perty		
historic name	Thomas, Amon Clar	ence, House	
other names/site	number A.C. Thom	nas House, 129-455-1620	4
2. Location			
street & number	503 West Street		N/A□ not for publication
city or town	New Harmony		N/A □ vicinity
state	Indiana code	_IN county _Posey	code <u>129</u> zip code <u>47631</u>
3. State/Federal	Agency Certification		
nationally [Register criteria. I recommend that this See continuation sheet for additional 8/1/95 Date	
"	ennying onicial/litie Department of Nat	- 4.0	
	al agency and bureau		
In my opinion, comments.)	al agency and bureau the property meets d	oes not meet the National Register c	riteria. (☐ See continuation sheet for additional
In my opinion, comments.)	al agency and bureau		riteria. (See continuation sheet for additional
In my opinion, comments.) Signature of ce	al agency and bureau the property meets d	oes not meet the National Register c	riteria. (See continuation sheet for additional
In my opinion, comments.) Signature of ce	al agency and bureau the property meets definition official/Title al agency and bureau	oes not meet the National Register cr	riteria. (See continuation sheet for additional
In my opinion, comments.) Signature of ce State or Federa 4. National Park	al agency and bureau the property meets definition de	oes not meet the National Register cr	Capper N Date of Action
In my opinion, comments.) Signature of control State or Federa 4. National Park hereby certify that the control of the cont	al agency and bureau the property meets definition official/Title al agency and bureau Service Certification	oes not meet the National Register co	
In my opinion, comments.) Signature of control State or Federal A. National Park hereby certify that the second control of the sec	the property meets deritifying official/Title al agency and bureau Service Certification the property is: the National Register. the property is: the National Register. the property is:	oes not meet the National Register cr	Seeper Date of Action
In my opinion, comments.) Signature of control State or Federal State or Federal A. National Park Hereby Certify that the Second Se	the property meets deritifying official/Title al agency and bureau Service Certification the property is: the National Register. the property is: the National Register. the property is: the option of the elegister continuation sheet. the elegister continuation sheet. the ot eligible for the	oes not meet the National Register cr	Seeper Date of Action
In my opinion, comments.) Signature of control State or Federal State or Federal A. National Park Hereby Certify that the Second Se	the property meets deritifying official/Title al agency and bureau Service Certification the property is: Per National Register. Continuation sheet. Iligible for the egister continuation sheet. Out eligible for the egister.	oes not meet the National Register cr	Seeper Date of Action

Ownership of Property (Check as many boxes as apply)	Category of Property (Check only one box)	Number of Re (Do not include pr	sources within Propert eviously listed resources in the	e count.)
private private	😾 building(s)	Contributing	Noncontributing	
□ public-local	☐ district	1	0	buildings
☐ public-State☐ public-Federal	☐ site ☐ structure	0	0	
·	□ object	1		structures
		0	0	
		2	0	_
Name of related multiple p (Enter "N/A" if property is not part	roperty listing of a multiple property listing.)	Number of co	ntributing resources pr	
N/A		0		
6. Function or Use				
Historic Functions (Enter categories from instructions)		Current Function (Enter categories from	•	
DOMESTIC: single dwe	11ing	DOMESTIC: ho	tel	
		DOMESTIC: single dwelling		
		 		
7. Description				
Architectural Classification (Enter categories from instructions)	<u> </u>	Materials (Enter categories fror	n instructions)	
Queen Anne		foundationSTO	NE: limestone	
Romanesque		walls BRI	CK	
Classical Revival		STO	NE: limestone	
		roofSTO	NE: slate	
			AL: cast iron	

Narrative Description (Describe the historic and current condition of the property on one or more continuation sheets.)

Posey County, Indiana County and State

8 S	tatement of Significance	
_	licable National Register Criteria	Areas of Significance
(Mark	"x" in one or more boxes for the criteria qualifying the property	(Enter categories from instructions)
	ational Register listing.)	
		ARCHITECTURE
	Property is associated with events that have made	
	a significant contribution to the broad patterns of	
	our history.	
	Donate to the second state of the state of the second seco	
	Property is associated with the lives of persons	
	significant in our past.	
TX C	Property embodies the distinctive characteristics	
of a type, period, or method of construction or		
*	represents the work of a master, or possesses	
	high artistic values, or represents a significant and	
	distinguishable entity whose components lack	Period of Significance
	individual distinction.	1899
	Property has yielded, or is likely to yield,	
	information important in prehistory or history.	·
<u> </u>	A. O. a. Maratha and a	
	ria Considerations "x" in all the boxes that apply.)	Significant Dates
(IVICI)	A Thair the boxes that apply.)	1899
Prop	erty is:	
•	,	
□ A	owned by a religious institution or used for	
	religious purposes.	
		Significant Person (Complete if Criterion B is marked above)
⊔ B	removed from its original location.	·
		N/A
	a birthplace or grave.	
	a cemetery.	Cultural Affiliation
_ U	a cemetery.	N/A
□ E	a reconstructed building, object, or structure.	
	.	
	a commemorative property.	
		A valuita at /Duilday
☐ G	less than 50 years of age or achieved significance	Architect/Builder
	within the past 50 years.	Unknown
N 1	Aire Chahamant of Cimilians	
Narra (Expla	ative Statement of Significance in the significance of the property on one or more continuation sheets.)	
	ajor Bibliographical References	
	ography	
(Cite t	he books, articles, and other sources used in preparing this form on one	e or more continuation sheets.)
Prev	ious documentation on file (NPS):	Primary location of additional data:
	preliminary determination of individual listing (36	☐ State Historic Preservation Office
	CFR 67) has been requested	☐ Other State agency
	previously listed in the National Register	☐ Federal agency
	previously determined eligible by the National	☐ Local government
	Register	☐ University
	designated a National Historic Landmark	☑ Other
	recorded by Historic American Buildings Survey	Name of repository: Workingmen's Institute
_	#	New Harmony
	recorded by Historic American Engineering	
	Record #	

Amon	Clarence	Thomas	House
Name of	Property		

Posey	County,	Indiana
County ar	nd State	

10. Geographical Data	
Acreage of Property Less than one acre.	
UTM References (Place additional UTM references on a continuation sheet.)	
1 1 6 4 1 7 8 7 0 4 2 2 0 4 0 0 Northing 2 1 Northing	3 Zone Easting Northing 4 Zone Continuation sheet
Verbal Boundary Description (Describe the boundaries of the property on a continuation sheet.)	
Boundary Justification (Explain why the boundaries were selected on a continuation sheet.)	
11. Form Prepared By	
name/title H. William Gaisser, Jr., Architect / Paul	Diebold
organization Bill Gaisser Designs/Architecture	date 1 October 1994
street & number 219 Oak Street	telephone 812/423-3777
city or town Evansville st	ate zip code _47713-1254
Additional Documentation	
Submit the following items with the completed form:	
Continuation Sheets	
Maps	
A USGS map (7.5 or 15 minute series) indicating the proper	ty's location.
A Sketch map for historic districts and properties having large	ge acreage or numerous resources.
Photographs	
Representative black and white photographs of the propert	ty.
Additional items (Check with the SHPO or FPO for any additional items)	
Property Owner	
(Complete this item at the request of SHPO or FPO.)	
name C. Scott and Nancy Ray McDonald	
street & number P.O. Box 566	telephone
city or town New Harmony st	ateIN zip code 47631

Paperwork Reduction Act Statement: This information is being collected for applications to the National Register of Historic Places to nominate properties for listing or determine eligibility for listing, to list properties, and to amend existing listings. Response to this request is required to obtain a benefit in accordance with the National Historic Preservation Act, as amended (16 U.S.C. 470 et seq.).

Estimated Burden Statement: Public reporting burden for this form is estimated to average 18.1 hours per response including time for reviewing instructions, gathering and maintaining data, and completing and reviewing the form. Direct comments regarding this burden estimate or any aspect of this form to the Chief, Administrative Services Division, National Park Service, P.O. Box 37127, Washington, DC 20013-7127; and the Office of Management and Budget, Paperwork Reductions Projects (1024-0018), Washington, DC 20503.

National Register of Historic Places Continuation Sheet

Section numbe	r	Page	1
---------------	---	------	---

RE	CEIVED 413			
	AUG 1 7 1995			
INTERAGENCY RESOURCES DIVISION NATIONAL PARK SERVICE				

The A.C. Thomas House is a two and one-half story brick structure located in New Harmony, Indiana. The house was built in 1899. The house lot is at the southwest corner of West and Church Streets and is level, as is most of the town. In addition to the house, the lot is surrounded by an iron fence on the south and west sides which once ran along the north and east sidewalk lines. A.C. Thomas' initials are still visible on the gates of this fence. The fence is counted as one contributing structure, the house as one contributing building. There are no other resources on the lot.

The building is constructed of flush jointed red brick laid in common bond with limestone sills and lintels. Some lintels have been painted over time. The visible foundation is of rock-faced limestone, however, it is brick below grade. Exterior walls are chamfered at the corners, giving the impression of four tower conjoined to form the bulk of the house. This contributes to the fortress-like massing of the house, as does the steep hip roof which is rectangular in plan (i.e., it overhangs at the corners rather than following the chamfered walls).

The east (main) elevation is complex but essentially symmetrical (photo 1). The first floor has a central transomed doorway flanked by projecting semi-octagonal bays. The wooden main entry door has an oval light and the stained glass transom spells "A.C. THOMAS" in its design. The inside face of each bay has a single double hung one-over-one window. The porch faces have wide fixed transomed windows. The corner bays have single windows. The second story has a flat wall surface across the facade, except for the chamfered outside corners. Centered is multiple-coursed round arch opening, the arch serving to frame a transom and the rectangular opening having a walk-out window to the second story porch. The arched transom is of stained glass. Flanking this are single windows, and single windows are in each chamfered corner bay. Also enriching the second story are engaged faceted piers which spring from decorative stone corbels at mid window height. Four of these engaged piers are arranged to flank the three main openings of the story and stringcourses visually connect entablature has a plain frieze board with finely scaled dentils and a broad built in gutter-cornice. The faceted piers seem to rise through the entablature and appear as angled corners on the symmetrically placed paired dormers. Each dormer has a brick front

National Register of Historic Places Continuation Sheet

Section	number	7	Page	2
000001	· · · · · · · · · · · · · · · · · · ·	***************************************	i ago	

Amon Clarence Thomas House Posey County, Indiana

with multiple coursed round arch surrounding an arched casement window. Stone sills are continuous across the dormer faces. Dormer cheeks are of pressed metal panels in the form of a blind Moorish arcade. Dormer eaves have modillions and each dormer has an individual hip roof. The steep hip roof itself is clad in slate. Attached to this elevation is a two level wooden porch. The porch has brick foundation walls and limestone coping. The porch floor is inlaid with mosiac, forming a green border and an off-white field. Unfluted Ionic columns support the hip roof. Railings were added c.1920. A pediment projects forward. Its tympanum has classical garland and wreath stucco ornamentation. The porch ceiling is coffered. A smaller second story porch is centered over the first story porch and consists of an Ionic hemicycle. Two Ionic columns support the garland and wreath enriched entablature. The roof of this small porch is nearly flat.

The north elevation is next in importance as it faces a side street (photo 5). The main section of the house forms two massive semi-octagonal bays with a recessed central section. The western bay has a single opening in each face of its bay on the first floor, as well as basement windows. The central section has a tall round arched window at an intermediate level. Its wooden keystone forms a bracket which rises to support the deeper eaves at this point. On the second story, the inner face of the east bay has a single window, and the angled faces of the western bay have windows. Centered above the tall round arched window is a French Gothic styled brick and limestone dormer with angled corner buttresses flanking a concave arched gable. Continuous stone lintel and sill frame the fixed rectangular light. Beside this dormer, just to the east, is a tall brick chimney with brick banding.

The section to the west is more utilitarian. The first floor has a recessed side porch with portiere screen. Two transomed doors lead into the house and a window is set east of the paired doors. A small one story pantry room projects forward to define the porch on the west (this room later became a bathroom when a portion of the south porch was enclosed for a pantry). It has a basement and

National Register of Historic Places Continuation Sheet

Section	number	7	Page	3

Amon Clarence Thomas House Posey County, Indiana

first floor window. Above the porch and pantry is a rooftop balcony with wood railings. One door on the back or west face of the main house section leads to the balcony, while one small fixed window and a standard window overlook the balcony. A chimney similar to the one beside the dormer rises from the ridge of the roof which is side gabled on this section.

The south elevation (photo 3) has less detail than the north elevation, but it becomes more utilitarian as one moves to the back of the house. A two story semi-octagonal bay divides this elevation roughly in half. To the east is a section with the chamfered corner bay and two vertically aligned windows which are placed close to the bay. The bay itself has basement and first floor windows on each face, but on the second floor, only the corners of the bay have windows. The bay is capped by a separate hip roof which merges with the main hip roof. To the west of the bay are single windows on each story. West of this section is frame construction, infilling a corner defined by brick walls. Square wood columns with vernacular capitals and necking moldings support the first story porch. The portiere screen and railing on the west edge are remnants of the original design. In about 1920, one bay of the first floor porch was enclosed with vertical board siding and a double hung window to create a pantry. The second floor porch was enclosed to create a sleeping porch. Wood railing similar to the other porches was removed from the second level at that time.

The west (rear) elevation has a central two story gabled section flanked by the sides of the various porches (photo 4). The gabled area has two basement windows, two first floor windows, a centered second floor window, and a multiple coursed round arched attic window. Metal sun screens have been added to the windows. The same cornice, without frieze and dentil course, define the gable roof and short returns.

The interior of the Thomas House has changed very little since construction in 1899; only utilities and the kitchen have been remodeled. The interior plan is organized around the four tower

National Register of Historic Places Continuation Sheet

Section	number	7	Page	4

Amon Clarence Thomas House Posey County, Indiana

bays visible on the exterior, with each "tower" comprising a room inside. A central hallway is implied through the arrangement of primary openings, but only partly defined by walls. The front door leads to an entry hall or stair hall occupying the northeast polygonal room and a portion of the center of the first floor. The ornate quarter-sawn oak staircase and inglenook combination immediately catch one's attention (photos 8 and 9). The entire is paneled in oak. The inglenook bench Moorish/Gothic ogee arched back capped with dentiled cornice upon which rest fluted Ionic columns. A portiere screen with flat rails and decorative wreath ornamentation runs between the columns. The open well, three flight stairs cascade out into the stair hall. A newel and baluster define the outside edge of the stairs. Newels relatively plain square posts with cornice and necking moldings, but the balusters are lathe-turned with a spiral motif. The end newel has a brass columnar light fixture with globe shade. Beside the inglenook bench was a fireplace; it was removed in c.1920 but the mantelpiece remains in storage in the house.

Although most woodwork throughout the house is relatively plain, consisting of plain vertical boards and entablature style headers, the column and portiere screen motif is repeated for openings between major rooms. Most walls and ceilings are plaster, floors have tongue and groove pine boards and some have been carpeted.

The front parlor, just off of the stair hall, has columns flanking each of its openings. The back parlor has a pocket door leading to the stair hall and a portiere screened elliptical arched opening into a small music room (photos 14 and 15). The music room was remodeled in c.1920; a door to the hall was closed off and a built-in cabinet was removed and partially reconstructed in the second floor bath. The chair rail and cornice were added to the room c.1920 as well. The dining room has a large pocket door leading from the stair hall. One feature of note is the built in china cabinet with Moorish/Gothic detailing on the south dining room wall. Finishes here are typical, except for the wood paneled and beamed ceiling with lighting fixtures built into the beam intersections. A Tiffany style central light fixture hangs in the

National Register of Historic Places Continuation Sheet

Section number	7	Page	5
----------------	---	------	---

Amon Clarence Thomas House Posey County, Indiana

center of the room as well. The kitchen has been remodeled several times, most recently in about 1958. Walls and ceiling have been covered in drywall, cabinets are modern natural birch finish, counters and appliances are modern. Evidence of a 42" high wainscot for the kitchen, now gone, has been located. The original pantry was converted into a bathroom in c.1920.

Two staircases lead to the second floor, the main stairs and the back stairs beside the kitchen. The second floor has a centrally placed hallway which opens to four major rooms, a bathroom, and a rear bedroom (originally the cook's quarters). Again, the major rooms correspond to the "towers" or polygonal bays. Woodwork for the second floor matches that of the first floor for door and window moldings, however, only the hall has oak, while the same pattern of woodwork in pine was used in the private rooms (photo 19 shows typical woodwork on the second floor). Ceilings in second floor rooms have been covered in drywall or fiberboard. Some ceiling work was done in the 1940s, and some after the 1969 earthquake. Several bedrooms have closets, while one closet and a hall linen closet were combined to make a bathroom in about 1920. The original bathroom was updated in about 1920, and it was modified to include a linen closet (photo 17).

The attic is mostly unfinished, except for a small room over the cook's quarters. The original water holding tank remains in the attic. The basement is concrete floored with exposed brick walls. It is very utilitarian in nature, although a temporary kitchen was built in the basement for use during the 1958 kitchen rehabilitation. Cistern holding tank and pumps remain in the basement. Radiators provided heat throughout the house and still function. Various removed fixtures or portions of woodwork remain in the basement.

With few exceptions, the Thomas House is remarkably intact.

National Register of Historic Places Continuation Sheet

Section	number	8	Page	6
36011011	HUHHDE		raye	

Amon Clarence Thomas House Posey County, Indiana

Section 8-Statement of Significance

An impressive combination of Queen Anne, Romanesque Revival, and Neo-Classical Revival influences, the A.C. Thomas House is a well detailed turn of the century mansion unique in the small town of New Harmony, Indiana. In addition to its significance under Criterion C, the Thomas House generally reflects a period of redevelopment in New Harmony spurred on by the discovery of oil in Posey County and the strength of agricultural industries such as milling.

The design of the A.C. Thomas House combines a number of significant domestic architectural trends which were popular in the 1890s. The overall massing and plan of the house reflect the Queen Anne style, while the use of heavy masonry and multiple round arch openings recall Romanesque architecture. The classically detailed porches are Neo-Classical Revival in style. Several elements, such as the Chateauesque north dormer, suggest Gothic influences as well. The level of detail is carried through to the interior, which has a stairhall/foyer combination with inglenook seat, a common plan element of the late Queen Anne period. Woodwork shows Queen Anne influences. consisting of a column and portiere screen motif for primary openings. Again, this woodwork style is Queen Anne in concept, but the details used combine classicism and Gothic/Moorish sources.

The Queen Anne style is thought to have originated with the Centennial Exposition of 1876, when the English built several pavilions in the manner of the early 18th century, or Queen Anne period. However, one could note Henry Hobson Richardson's design for the William Watts Sherman House (1874) as a nascent example of Queen Anne. A free American interpretation of the Queen Anne period substituted wood construction for masonry. Wood was plentiful in North America and with industrial age machinery, all manner of turnings and carvings could be mass produced. Exteriors were asymmetrical, often featuring curved or polygonal bays and a vertical emphasis. Plans were more open than the preceding Italianate style, with openings sometimes having no doors, but

National Register of Historic Places Continuation Sheet

Section	number	8	Page	7
OCCUOII	Halliber		i age	

Amon Clarence Thomas House Posey County, Indiana

rather screens between rooms. The Queen Anne style was most popular in Indiana from 1885 to about 1900.

Romanesque Revival architecture can be categorized into two periods, the first phase occurring before the Civil War and promulgated by German-trained architects. In the 1880s, however, the last and most enduring phase of the Romanesque Revival style was started by American architect Henry Hobson Richardson. In the 1870s and 80s, Richardson used the strength of Romanesque architecture to define landmark buildings. After his death in 1886, architects carried on his style and it became popular for public buildings until about 1900. Comparatively few homes were built in the style, but the influence of the style is sometimes seen in the use of masonry, especially heavy round arches or rockfaced stone details.

Neo-Classicism was rediscovered at the turn of the century. The Columbian Exposition of 1893 (Chicago), planned by Daniel Burnham, included grand Neo-Classical Revival buildings which became the model for urban development for years to come. These pavilions, and those of the 13 original colonies which were to be "colonial" formally acknowledged America's renewed interest in classicism. Classical motifs were easily added to Queen Anne homes by way of porch details and use of classical moldings.

The combination of these styles on the A.C. Thomas House may have been inspired by the various builder's pattern books of the time. The William Kerr House in Randolph County (NRHP, 10-1-87) was designed by George Barber and Company, a mail-order house design firm. Dating from about 1896, the Kerr House also combines Queen Anne and Romanesque Revival influences, although its massing is more clearly Queen Anne than the Thomas House. Other pattern books of the time show combinations of classical moldings applied to Queen Anne types.

Although no other New Harmony homes of the 1890s compare to the eclectic sources of the Thomas House, it may be compared to several larger homes of the period in Posey County. Several

National Register of Historic Places Continuation Sheet

Section	number	8	Page	8
OCCUOII	HUHHDCI		ı ayc	

Amon Clarence Thomas House Posey County, Indiana

outstanding examples of Queen Anne cited in the Indiana Historic Sites and Structures Inventory are the Chadwick House on Church Street and the Fitton House on South Main Street. Both are more typical examples of Queen Anne, although the porch of the Fitton proportions classical and columns. House on West Tavern Street has Stick Style Lichtenberger influences. During the 1880s and 90s, many commercial buildings on Main Street were built or rebuilt. The City Building, 1900, is Romanesque Revival in style, while others have Queen Anne influences. The Workingman's Institute is perhaps the best example of Romanesque Revival in town and dates from 1894. It is evident from this context that the various influences found in the design of the Thomas House were or would soon be visible in the community in a variety of sources. None of these other designs, however, combines these late 19th century trends into a successful statement in the same manner as the Thomas House.

The growth of New Harmony in the late 19th and early 20th centuries is also reflected in the above cited buildings. Most often noted for its role in early settlement, including the religion-based Rappite community and Robert Owen's utopian experiment, New Harmony developed into a commercial center in the late 1800s. Coal and oil deposits played a role in the resurgent economy of the area. The Wabash and Ohio River valleys had richer farmland than most of southern Indiana, contributing to the viability of small towns like New Harmony. Lastly, agricultural pursuits such as grain milling or timber harvesting anchored the economy.

The Thomas House reflects this period of new growth in New Harmony. Amon Clarence Thomas had this house built in 1899. Thomas was involved in many enterprises in Posey County. In 1886, Thomas was one of three incorporators of Corbin Milling Company, a New Harmony company dating back to 1846. He was made secretary-treasurer at the time. In 1899, the mill was overhauled, and in 1906, Thomas was made general manager. Thomas also served on the board of the (New Harmony) Workingmen's Institute, later becoming its longest-term and oldest member. Thomas was the director of the

National Register of Historic Places Continuation Sheet

Section	number	8	Page	9
OCCUOII	Halliboi		ı ayc	

Amon Clarence Thomas House Posey County, Indiana

New Harmony Banking Company. Although A.C. Thomas retired in 1913, he remained active in the community, serving as county chairman for the Council of Defense during World War I.

His fine home on West Street was said to be a center of social life in the community. Even though Thomas was a several term chair of the First District Democratic Party committee, his family entertained William Taft during a southern Indiana campaign tour. Long before the historic significance of New Harmony was widely understood, Thomas personally directed and guided tourists to the town's historic sites. The home remained in the Thomas family until 1994.

The current owners occupy the house while offering bed-and-breakfast lodging to visitors.

National Register of Historic Places Continuation Sheet

04!	9	D	10
Section number		Page	

Amon Clarence Thomas House Posey County, Indiana

BIBLIOGRAPHY

Henning, Lisbeth L. survey coordinator. *Posey County Interim Report, Indiana Historic Sites & Structures Inventory*. Indianapolis IN: Indiana Department of Natural Resources, Division of Historic Preservation and Archaeology, 1985.

Thomas Archives. New Harmony IN: Workingmen's Institute. (See Continuation Sheet, Section 8, pp. 2-5)

Posey County Deed Record Book 34. Mt. Vernon IN: Posey County Courthouse, 1898.

Posey County Deed Record Book 47. Mt. Vernon IN: Posey County Courthouse, 1898.

Posey County Deed Record Book 52. Mt. Vernon IN: Posey County Courthouse, 1937.

Posey County Deed Record Book 53. Mt. Vernon IN: Posey County Courthouse, 1939.

Posey County Record Book C-8. Mt. Vernon IN: Posey County Courthouse, 1881.

Posey County Record Book C-15. Mt. Vernon IN: Posey County Courthouse, 1927.

Posey County Record Book C-16. Mt. Vernon IN: Posey County Courthouse, 1916.

Posey County Record Book H-1. Mt. Vernon IN: Posey County Courthouse, 1887.

Posey County Record Book H-4. Mt. Vernon IN: Posey County Courthouse, 1894.

Posey County Record Book H-10. Mt. Vernon IN: Posey County Courthouse, 1911-1920.

Posey County Record Book 18. Mt. Vernon IN: Posey County Courthouse, 1927.

Posey County Will Record Book B. Mt. Vernon IN: Posey County Courthouse, 1927.

New Harmony Democrat. New Harmony IN: New Harmony Democrat, 15 September 1942.

National Register of Historic Places Continuation Sheet

Section number $\frac{9 \& 10}{}$ Page $\frac{11}{}$

Amon Clarence Thomas House Posey County, Indiana

Section 9-Bibliography-continued

Reece, Clyde Lee. Who's Who in Evansville. Evansville: Burkett-Walton Co., 1932. (p. 193 has bio of Thomas)

Section 10-Geographical Data-Verbal Boundary Description

Lot 9 of Arthur's Western Enlargement, town of New Harmony, Indiana.

Boundary Justification

This is the historic property boundary.

National Register of Historic Places Continuation Sheet

Section number PHOTOS Page 1 A. C. THOMAS HOUSE

PHO	TOGRAPH DIRECTORY:	Photo	4:
Photo	n 1:	1/	A. C. Thomas House
		ż/	New Harmony, Indiana
1/	A. C. Thomas House	<u>3</u> /	H. William Gaisser, Jr.
2/	New Harmony, Indiana	4/	1994
<u>-</u> , 3/	H. William Gaisser, Jr.	5/	Negative: H. William
4/	1994	•,	Gaisser, Jr.
5/	Negative: H. William Gaisser, Jr.		Evansville, Indiana
•	Evansville, Indiana	6/	Current rear (west) facade,
6/	Current front (east) facade,	•,	camera looking easterly. Show-
•	camera looking west.		ing enclosed and modified back
7/	Photograph no. 1		porches and arched attic win-
• •	. notograpii not i		dow.
		7/	Photograph no. 4
Photo	o 2:	- ,	· ···otog·ap··· ··ov
	-		
1/	A. C. Thomas House	Photo	5:
2/	New Harmony, Indiana		
<u>3</u> /	H. William Gaisser, Jr.	1/	A. C. Thomas House
4/	1994	2/	New Harmony, Indiana
5/	Negative: H. William Gaisser, Jr.	<u>3</u> /	H. William Gaisser, Jr.
٠,	Evansville, Indiana	4/	1994
6/	Current partial side (south)	5/	Negative: H. William
- ,	facade, camera looking north.		Gaisser, Jr.
7/	Photograph no. 2		Evansville, Indiana
• •	· ···········	6/	Current side (north) facade,
			camera looking south. Show-
Photo	o 3:		ing side porches, arched
			stained glass stair landing win-
1/	A. C. Thomas House		dow, and Gothic attic brick and
2/	New Harmony, Indiana		stone dormer.
3/	H. William Gaisser, Jr.	7/	Photograph no. 5
4/	1994		5
5/	Negative: H. William Gaisser, Jr.		
•	Evansville, Indiana		
6/	Current partial side (south)		•
· •	facade, camera looking north.		
	Showing enclosed and modified	,	
	back porches.		
7/	Photograph no. 3		
•	• .		

National Register of Historic Places Continuation Sheet

Section number PHOIOS Page ____ 2 A. C. THOMAS HOUSE

Photo	6:	Photo	8:
1/ 2/ 3/ 4/ 5/ 6/	A. C. Thomas House New Harmony, Indiana Unknown. 1899 Negative: Unknown View of front and north side of building shortly after construc- tion. It shows iron fence (currently on rear property lines) and porch prior to addition of rail- ings. Photograph no. 6	1/ 2/ 3/ 4/ 5/	A. C. Thomas House New Harmony, Indiana H. William Gaisser, Jr. 1994 Negative: H. William Gaisser, Jr. Evansville, Indiana Entry hall stair showing classic columns, turned spindles, Moorish arches, elongated finial on posts (typical inside and outside the house), paneled woodwork, and lighted newel post (the light has been changed
Photo	7:		since the building was constructed).
1/ 2/ 3/ 4/	A. C. Thomas House New Harmony, Indiana Homer Fauntleroy 1920	7/ Photo	Photograph no. 8
5/ 6/ 7/	Negative: Unknown View of front and north side of building showing iron fence having been removed, (currently on rear property lines) and porch railings added. Photograph no. 7	1/ 2/ 3/ 4/ 5/	A. C. Thomas House New Harmony, Indiana H. William Gaisser, Jr. 1994 Negative: H. William Gaisser, Jr.
		6/	Evansville, Indiana Entry hall stair showing fluted classic columns, turned spindles, Moorish arches, elongated finial on posts (typical inside and outside the house), and paneled wood built-in bench.
		7/	Photograph no. 9

National Register of Historic Places Continuation Sheet

Section number PHOTOS Page 3 A.C. THOMAS HOUSE

The stair bench is to the left of

the opening.

Photograph no. 12

7/

Photo 13: Photo 10: 1/ A. C. Thomas House 1/ A. C. Thomas House 2/ New Harmony, Indiana 2/ New Harmony, Indiana 3/ H. William Gaisser, Jr. 3/ 4/ Homer Fauntierov 1994 4/ 1902 5/ Negative: H. William 5/ Negative: Unknown Gaisser.Jr. View of entry stair built-in bench, side of fireplace, and 6/ Evansville, Indiana Wood-framed opening between 6/ original newel post lamp. front and back parlors, showing the same detailing as found in 7/ Photograph no. 10 the entry hall and at the stair. A similar opening can be seen Photo 11: through the this opening, between the front parlor and the 1/ A. C. Thomas House entry hall. 2/ New Harmony, Indiana 7/ Photograph no. 13 3/ H. William Gaisser, Jr. 4/ 1994 5/ Negative: H. William Photo 14: Gaisser, Jr. Evansville, Indiana 1/ A. C. Thomas House 6/ Entry hall stair detail showing 2/ New Harmony, Indiana wreathes and spindles on upper 3/ H. William Gaisser, Jr. screens/frill-work...a design that 4/ 1994 recurs throughout the house, Negative: H. William 5/ both inside and outside. Gaisser, Jr. Evansville, Indiana 7/ Photograph no. 11 6/ Looking through the opening between the two parlors (looking west) and into the Photo 12: music room with its arched 1/ A. C. Thomas House opening. 2/ New Harmony, Indiana 7/ Photograph no. 14 3/ H. William Gaisser, Jr. 4/ 1994 Negative: Η. William 5/ Gaisser, Jr. Evansville, Indiana 6/ Entry hall fireplace and hearth openings, rediscovered with some exploratory demolition.

National Register of Historic Places Continuation Sheet

Section number __PHOIOS Page __4 A.C. THOMAS HOUSE

Photo 15: Photo 17: 1/ A. C. Thomas House A. C. Thomas House 1/ 2/ New Harmony, Indiana 2/ New Harmony, Indiana 3/ H. William Gaisser, Jr. 3/ H. William Gaisser, Jr. 4/ 4/ 1994 1994 5/ Negative: Η. William 5/ Negative: H. William Gaisser, Jr. Gaisser, Jr. Evansville, Indiana Evansville, Indiana 6/ The arch between the music 6/ Typical wainscoting that is in a part of the main second floor room and the second parlor. The spindles in the screen match It matches rembathroom. the spindles of the front stair railnants and scars left in the kitchen and other portions of ing. the bathroom, being hidden during the ca 1920 renova-7/ Photograph no. 15 The small tub access Photo 16: door was taken from a dismantled built-in cabinet that 1/ A. C. Thomas House once stood in the music room, 2/ New Harmony, Indiana and matches an existing 3/ cabinet in the dining room. The H. William Gaisser, Jr. 4/ 1994 remainder of the cabinet is in 5/ William Negative: Η. the attic. 7/ Photograph no. 17 Gaisser, Jr. Evansville, Indiana 6/ The dining room, showing the wood-paneled ceilings and false Photo 18: Also shown is the A. C. Thomas House Tiffany-styled chandelier and 1/ New Harmony, Indiana two of the four minor chan-2/ deliers that occur at beam inter-3/ H. William Gaisser, Jr. The wall paper has 4/ sections. 1994 H. William been in the room since pre-5/ Negative: 1920. Gaisser.Jr. Evansville, Indiana 7/ Photograph no. 16 6/ The second floor railing of the main entry stair showing the turned spindles and the newel that occurs throughout the The stained glass, house. arched double-hung window occurs on the stair landing. 7/ Photograph no. 18

National Register of Historic Places Continuation Sheet

O	PHOTOS	n .	5	A.C.	THOMAS	HOUSE
Section number		Page				

Photo 19:

- 1/ A. C. Thomas House
- 2/ New Harmony, Indiana
- 3/ H. William Gaisser, Jr.
- 4/ 1994
- 5/ Negative: H. William Gaisser, Jr. Evansville, Indiana
- 6/ Typical six-panel door, wood trim, and transom found throughout the second floor of the house and in the service areas of the main floor of the house.
- 7/ Photograph no. 19

National Register of Historic Places Continuation Sheet

Section number _____ Page ____

DRAWINGS DIRECTORY:

Drawing 1: Existing Site Plan

Drawing 2: Existing Basement Plan

Drawing 3: Existing First Floor Plan

Drawing 4: Existing Second Floor Plan

Drawing 5: Existing Attic Floor Plan

Drawing 6: Existing East Elevation

(Front)

Drawing 7: Existing North Elevation

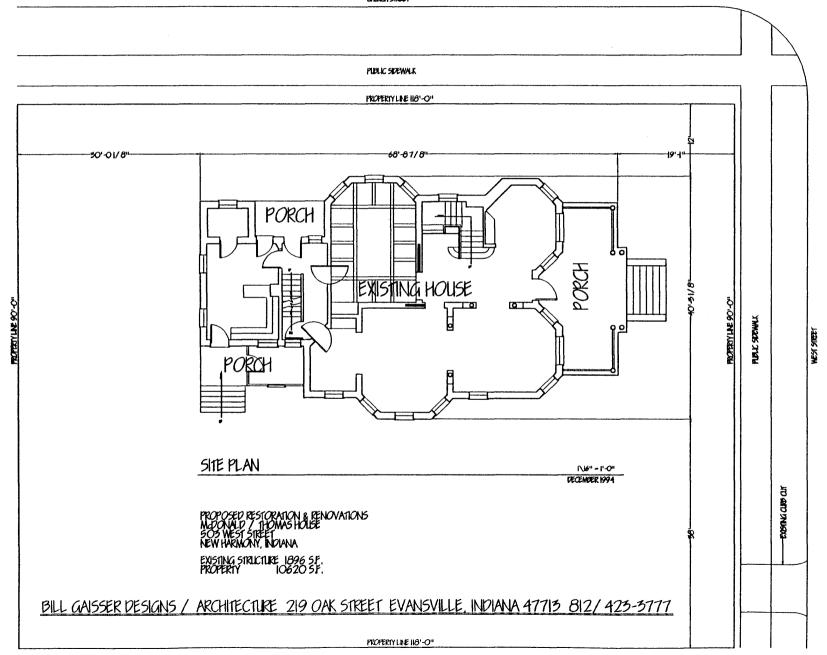
(Side)

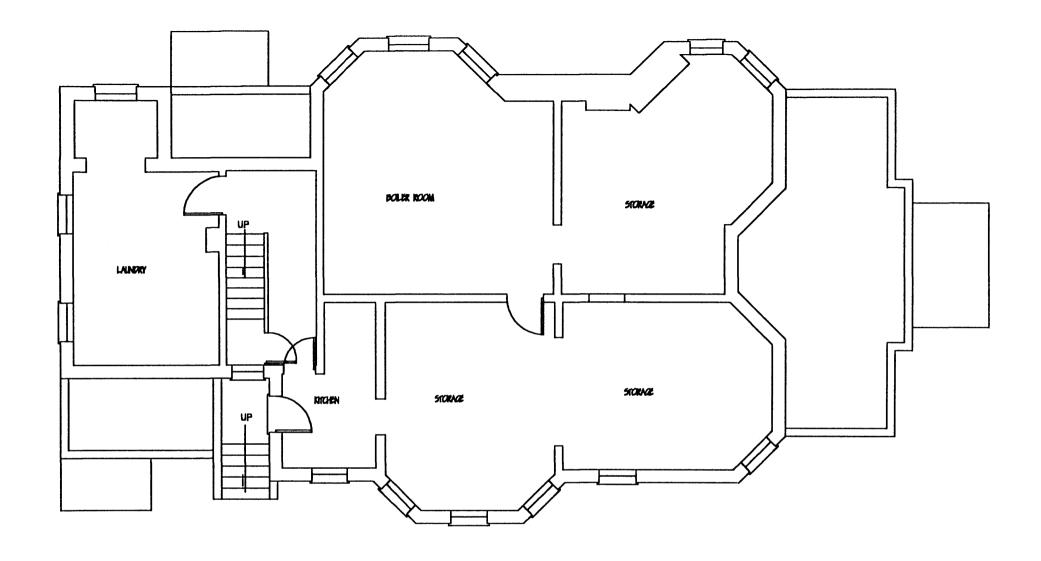
Drawing 8: Existing West Elevation

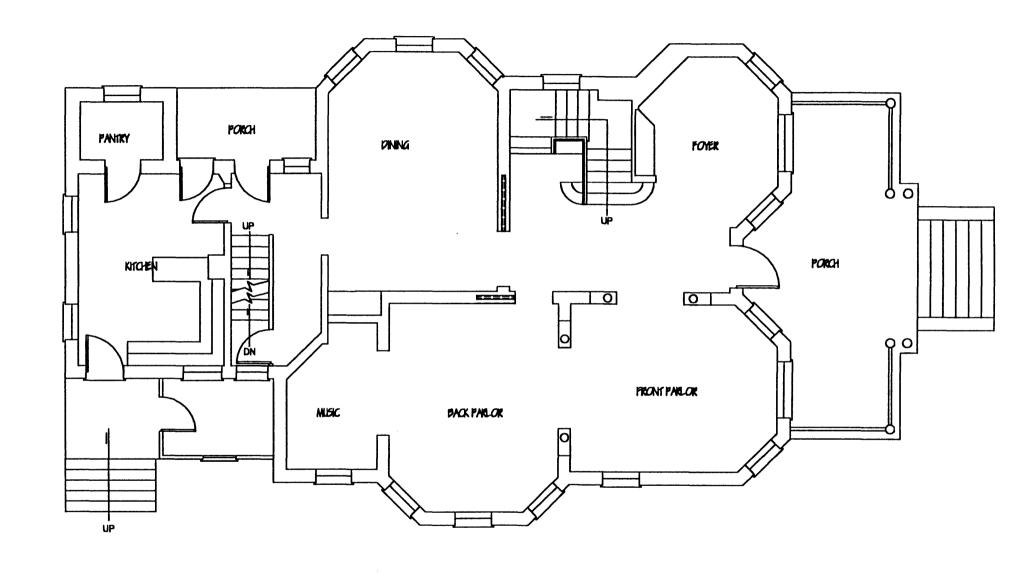
(Rear)

Drawing 9: Existing South Elevation

(Side)

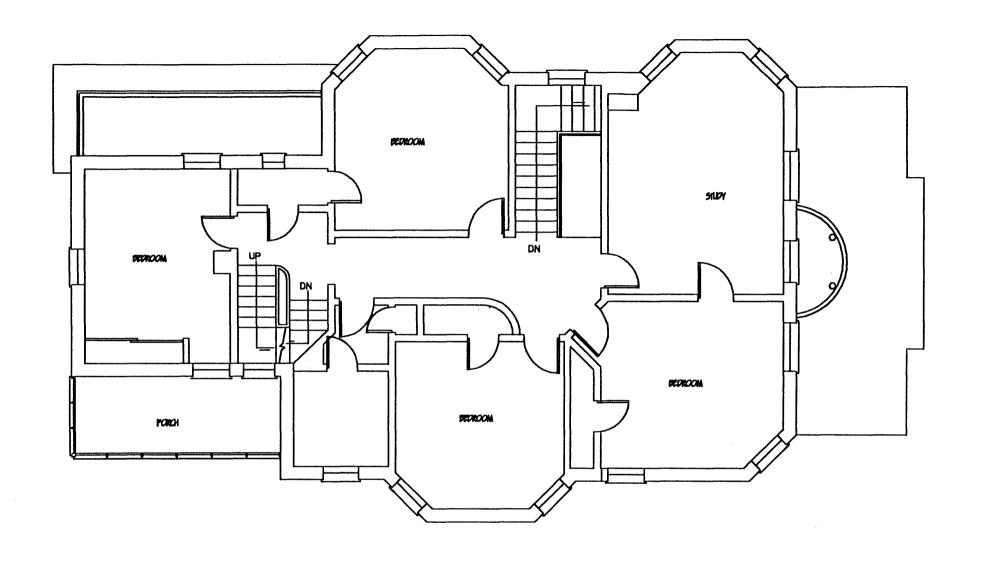




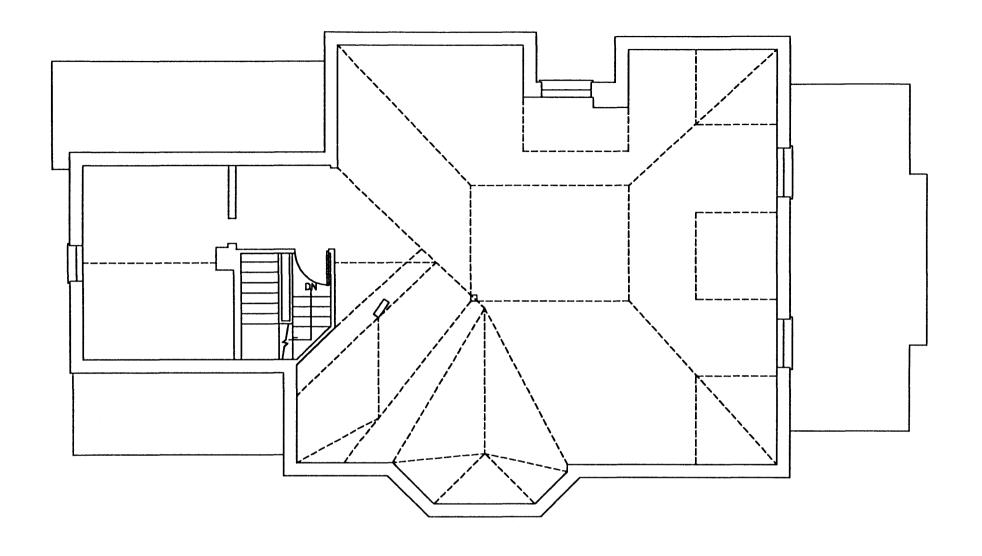


EXISTING FIRST FLOOR

1/8" - 1'-0"



EXISTING SECOND FLOOR



EXISTING ATTIC / THIRD FLOOR



EXISTING EAST ELEVATION

1/8" -1'-0"



EXISTING NORTH ELEVATION



EXISTING WEST ELEVATION

1/8"-1-0"



EXISTING SOUTH ELEVATION

1/8" - 1'-0"