Form 10-300		S DEPARTMENT O		NIERIUR	1	STATE:		
July 1969)	NA	TIONAL PARK SER	VICE		Ļ	Virginia		
1	NATIONAL REG	SISTER OF HIS	STOR	C PL A	1	COUNTY-	<b>.</b>	
		RY - NOMINAT			-	Arlingt		
				~ 12141	+	FOR NPS USE ONLY		
	(Type all entries	s – complete app	plicabl	e sectio	ns)	ENTRY NUMBER		
1. NAME				·····		•••••		1
COMMON:		Maria di Angela di An				<u></u>		
						)		
AND/OR H	ISTORIC:				TALLI			
	Fort M	yer Historic	Dist	rict	INHL.	l		
2. LOCATION	and the second secon				1 11 1			
STREET A	ND NUMBER:		<b>.</b> . 1		· ~ ··· ·			
CITY OR T		n Arlington	Blvd.	and U	I.S. High	way 50		
	Arling	ton						
STATE	ATTIN	<u>con</u>		CODE	COUNTY:			CODE
	Virgin	ia		<u> </u>	A A	rlington		
CLASSIFIC				•				
c	ATEGORY		OWNE	RSHIP		STATUS		CCESSIBLE
	Check One)						+	THE PUBLIC
X Distric	t 📋 Building	X Public	1	c Acquisit		🕻 Occupied		Yes: Restricted
Site	Structure	Private		🔲 In Pro		🔲 Unoccupied		Unrestricted
	🗋 Object	D Both		[] Deing	Considered	Preservation worl in progress		
		<u></u>				in progress		
PRESENT	USE (Check One or M	More as Appropriate)	)					
Agricu		overnment [	Park			Transportation	□c	omments
	rcial 🗌 In	overnment [ dustrial [	_ Park _ Priv	ate Reside		<ul> <li>Transportation</li> <li>Other (Specify)</li> </ul>		omments
	rcial 🔲 In tional 🕵 M	overnment [ dustrial [ ilitary [	_ Park _ Priv	ate Reside gious				omments
Comme Educa Educa	rcial 🗍 In tional 🕵 M ainment M	overnment [ dustrial [ ilitary [ useum [	Park	ate Reside gious				omments
Comme Educa Entert OWNER'S	rcial    In hional XX M alinment    M PROPERTY NAME:	overnment [ dustrial [ ilitary [ useum [	Park    Priv    Reli    Scie	ate Reside gious ntific		Other (Specify)		omments
Comme Educa Entert WNER'S U.S.	rcial   In tional XX M ainment   M PROPERTY NAME: Army (Comman	overnment [ dustrial [ ilitary [ useum [	Park    Priv    Reli    Scie	ate Reside gious ntific				omments
Comme Educa Entert OWNER'S U.S. STREET A	rcial In tional XX M ainment M PROPERTY NAME: Army (Comman ND NUMBER:	overnment [ dustrial [ ilitary [ useum [ ding Genera]	Park    Priv    Reli    Scie	ate Reside gious ntific		Other (Specify)		omments
Comme Educa Educa Entert WNER'S U.S. STREET A Fort	rcial In tional XX M ainment M PROPERTY NAME: Army (Comman ND NUMBER: Leslie J. Mcl	overnment [ dustrial [ ilitary [ useum [ ding Genera]	Park    Priv    Reli    Scie	ate Reside gious ntific	District	t of Washingtor		
Comme Comme Educa Entert COWNER'S U.S. STREET A Fort CITY OR T	rcial In tional XX M ainment M PROPERTY NAME: Army (Comman ND NUMBER: Leslie J. Mcl OWN:	overnment [ dustrial [ ilitary [ useum [ ding Genera]	Park    Priv    Reli    Scie	ate Reside gious ntific		t of Washingtor		
Comme Comme Educa Entert OWNER'S U.S. STREET A Fort City or t Washi	rcial In tional XX M alinment M PROPERTY NAME: Army (Comman ND NUMBER: Leslie J. Mcl OWN: ngton	overnment [ dustrial [ ilitary [ useum [ hding General Nair	Park    Priv    Reli    Scie	ate Reside gious ntific	District	t of Washingtor		
Comme Comme Educa Entert OWNER'S U.S. STREET A Fort City or t Washi S. LOCATIO	rcial In tional XX M ainment M PROPERTY NAME: Army (Comman ND NUMBER: Leslie J. Mcl OWN:	overnment [ dustrial [ ilitary [ useum [ hding General Nair CRIPTION	Park    Priv    Reli    Scie	ate Reside gious ntific	District	t of Washingtor		
Comme Comme Educa Entert OWNER'S U.S. STREET A Fort City or t Washi COURTHOU	rcial In tional XX M ainment M PROPERTY NAME: Army (Comman ND NUMBER: Leslie J. Mcl own: ngton I OF LEGAL DESC	overnment [ dustrial [ ilitary [ useum [ ding Genera] Nair CRIPTION DEEDS, ETC:	Park Priv Reli Scie	ate Reside gious ntific	District	D.C.		
Comme Comme Educa Entert WNNER'S U.S. STREET A Fort City or t Washi COURTHO COURTHO STREET A	rcial In tional X M ainment M PROPERTY NAME: Army (Comman ND NUMBER: Leslie J. Mcl OWN: .ngton I OF LEGAL DESC USE, REGISTRY OF I CY Clerk's Off: ND NUMBER:	overnment [ dustrial [ ilitary [ useum [ ding Genera] Nair CRIPTION DEEDS. ETC: ficeArling	Park Priv Reli Scie	ate Reside gious ntific	District	D.C.		
Comme Comme Educa Entert A. OWNER'S U.S. STREET A Fort CITY OR T Washi COURTHON COURTHON STREET A 1400	rcial In tional X M ainment M PROPERTY NAME: Army (Comman ND NUMBER: Leslie J. Mcl OWN: ngton OF LEGAL DESC USE, REGISTRY OF CY Clerk's Off: ND NUMBER: North Court I	overnment [ dustrial [ ilitary [ useum [ ding Genera] Nair CRIPTION DEEDS. ETC: ficeArling	Park Priv Reli Scie	ate Reside gious ntific	District	D.C.		
Comme Comme Educa Entert Washi COURTHO COURTHO COURTHO COURTHO COURTHO COURTHO COURTHO COURTHO COURTHO COURTHO	rcial In tional X M ainment M <b>PROPERTY</b> NAME: Army (Comman ND NUMBER: Leslie J. Mcl OWN: ngton IOF LEGAL DESC USE, REGISTRY OF I CY Clerk's Office ND NUMBER: NOTH Court I OWN:	overnment [ dustrial [ ilitary [ useum [ ding Genera] Nair CRIPTION DEEDS. ETC: ficeArling	Park Priv Reli Scie	ate Reside gious ntific	District	D.C.		
Comme Comme Educa Entert WNNER'S U.S. STREET A Fort City or t Washi COURTHON COURTHON STREET A 1400	rcial In tional X M ainment M <b>PROPERTY</b> NAME: Army (Comman ND NUMBER: Leslie J. Mcl OWN: ngton IOF LEGAL DESC USE, REGISTRY OF I CY Clerk's Office ND NUMBER: NOTH Court I OWN:	overnment [ idustrial [ ilitary [ useum [ ding Genera] Nair CRIPTION DEEDS. ETC: ficeArling	Park Priv Reli Scie	ate Reside gious ntific	District	D.C.		
Comme Comme	rcial In tional X M ainment M <b>PROPERTY</b> NAME: Army (Comman ND NUMBER: Leslie J. McN OWN: ngton IOF LEGAL DESC USE, REGISTRY OF CY Clerk's Office NOTH Court In OWN: NOTH COURT IN OWN: NO NO N	overnment [ dustrial [ ilitary [ useum [ Ading General Nair CRIPTION DEEDS, ETC: ficeArling House Road	Park Priv Reli Scie	ate Reside gious ntific	District	D.C.		
Comme Comme	rcial In tional X M ainment M PROPERTY NAME: Army (Comman ND NUMBER: Leslie J. McN OWN: ngton I OF LEGAL DESC USE, REGISTRY OF CY Clerk'S Office NO TH Court I OWN: NO NUMBER: NOTH COURT I OWN: NOTH COURT I	overnment [ dustrial [ ilitary [ useum [ Ading General Nair CRIPTION DEEDS, ETC: ficeArling House Road	Park Priv Reli Scie	ate Reside gious ntific	District	D.C.		CODE
Comme Comme	rcial In tional X M ainment M PROPERTY NAME: Army (Comman ND NUMBER: Leslie J. McN OWN: ngton I OF LEGAL DESC USE, REGISTRY OF CY Clerk'S Office NO TH Court I OWN: NO NUMBER: NOTH COURT I OWN: NOTH COURT I	overnment [ dustrial [ ilitary [ useum [ Ading General Nair CRIPTION DEEDS, ETC: ficeArling House Road	Park Priv Reli Scie	ate Reside gious ntific	District	D.C.		CODE
Comme Comme Comme Court Count	rcial In rional X M ainment M <b>PROPERTY</b> NAME: Army (Comman ND NUMBER: Leslie J. Mcl OWN: ngton I OF LEGAL DESC JSE, REGISTRY OF CY Clerk'S OF ND NUMBER: NOTH COURT IN OWN: ngton NTATION IN EXIST SURVEY:	overnment [ dustrial [ ilitary [ useum [ hding Genera: Nair CRIPTION DEEDS. ETC: ficeArling House Road TING SURVEYS	Park Priv Reli Scie	ate Reside gious ntific	District	<pre> □ Other (Specify) t of Washingtor D.C. se Virginia</pre>		CODE
Comme Comme Comme Court Count	rcial In rional X M ainment M <b>PROPERTY</b> NAME: Army (Comman ND NUMBER: Leslie J. Mcl OWN: ngton I OF LEGAL DESC JSE, REGISTRY OF CY Clerk'S OF NOTH Court IN OWN: ngton NTATION IN EXIST SURVEY:	overnment [ dustrial [ ilitary [ useum [ hding Genera: Nair CRIPTION DEEDS. ETC: ficeArling House Road TING SURVEYS	Park Priv Reli Scie	ate Reside gious ntific litary	District STATE Courthous STATE	<pre> □ Other (Specify) t of Washingtor D.C. se Virginia</pre>	n)	CODE
Comme Comme Comme Court Count	rcial In rional X M ainment M PROPERTY NAME: Army (Comman ND NUMBER: Leslie J. McN OWN: ngton I OF LEGAL DESC USE, REGISTRY OF CY Clerk'S Off ND NUMBER: NOTH COURT I OWN: ngton NTATION IN EXIST SURVEY: RY FOR SURVEY HE	overnment [ dustrial [ ilitary [ useum [ hding Genera: Nair CRIPTION DEEDS. ETC: ficeArling House Road TING SURVEYS	Park Priv Reli Scie	ate Reside gious ntific litary	District STATE Courthous STATE	<pre> □ Other (Specify) t of Washingtor D.C. se Virginia</pre>	n)	CODE
Comme Comme Comme Court Count	rcial In rional X M ainment M <b>PROPERTY</b> NAME: Army (Comman ND NUMBER: Leslie J. Mcl OWN: ngton I OF LEGAL DESC JSE, REGISTRY OF CY Clerk'S OF ND NUMBER: NOTH COURT IN OWN: ngton NTATION IN EXIST SURVEY:	overnment [ dustrial [ ilitary [ useum [ hding Genera: Nair CRIPTION DEEDS. ETC: ficeArling House Road TING SURVEYS	Park Priv Reli Scie	ate Reside gious ntific litary	District STATE Courthous STATE	<pre> □ Other (Specify) t of Washingtor D.C. se Virginia</pre>	n)	CODE
Comme Comme Comme Court Count	rcial In rcial In rional X M ainment M PROPERTY NAME: Army (Comman ND NUMBER: Leslie J. McN OWN: ngton OF LEGAL DESC USE, REGISTRY OF CY Clerk's Of: NO NUMBER: North Court I OWN: agton NTATION IN EXIST SURVEY: RY FOR SURVEY RE ND NUMBER: ND NUMBER:	overnment [ dustrial [ ilitary [ useum [ hding Genera: Nair CRIPTION DEEDS. ETC: ficeArling House Road TING SURVEYS	Park Priv Reli Scie	ate Reside gious ntific litary	District STATE: Courthous STATE STATE STATE	<pre> □ Other (Specify) t of Washingtor D.C. se Virginia</pre>	n)	
Comme Comme Comme Court Count	rcial In rcial In rional X M ainment M PROPERTY NAME: Army (Comman ND NUMBER: Leslie J. McN OWN: ngton OF LEGAL DESC USE, REGISTRY OF CY Clerk's Of: NO NUMBER: North Court I OWN: agton NTATION IN EXIST SURVEY: RY FOR SURVEY RE ND NUMBER: ND NUMBER:	overnment [ dustrial [ ilitary [ useum [ hding Genera: Nair CRIPTION DEEDS. ETC: ficeArling House Road TING SURVEYS	Park Priv Reli Scie	ate Reside gious ntific litary	District STATE Courthous STATE	<pre> □ Other (Specify) t of Washingtor D.C. se Virginia</pre>	n)	CODE

٠

	A		
ERIOD (Check One or More us [] Pre-Columbian [] 15th Century	Appropriate)	1   18th Century 19th Century	X 20th Centur,
SPECIFIC DATE(S) (If Applicable	le and Known) ca.1908-	-present	
REAS OF SIGNIFICANCE (Che	ck One or More as Appropr	iate)	
Abor iginal	Education	Political	Urban Planning
Prehistoric	Engineering	Religion Phi.	Other (Specify)
- Historic	🔲 Industry	losophy	
Agriculture	[] Invention	[] Science	
Architecture	Landscape	Sculpture	
Art	Architecture	Social/Human-	and the second sec
	Literature	itarian	
Communications	X Military	Theater	
Conservation	Music	Transportation	

The decade or so preceding the First World War, a period which saw the organizational reforms effected by Secretary of War Elihu Root and the incipient development of new weapons technology, marks the beginning of the modern American military. Because of its proximity to Washington, the installation at Fort Myer, Virginia, became during these years, and has remained, intimately associated with some of the main currents of American military history. Its parade ground was the site of the earliest experiments in American military aviation, in 1908 and 1909, and, beginning in the former year, Quarters 1 on "Generals' Row" became the home of the Army Chiefs of Staff. Occupants of this dwelling have included Generals Leonard Wood, Douglas MacArthur, George C. Marshall, Dwight D. Eisenhower, and, most recently, General William Westmoreland. Fort Myer is also the home of the Air Force Chief of Staff and the Chairman of the Joint Chiefs of Staff.

Ò

υ

≃

-

S

z

ш

Ľ

Today, a memorial plaque at the edge of the parade ground attests to the aeronautical significance of events at Fort Myer. Most of the structures composing the historic ambiance survive, and Quarters 1 itself remains outwardly little-changed. Piecemeal encroachment of new facilities however, and alteration of many of the older post structures, have somewhat despoiled the original post area.

# History

In 1861, United States government expropriated the land now occupied by Fort Myer from Mrs. Mary Custis Lee, wife of Confederate General Robert E. Lee. By virtue of its commanding position above the Potomac, the tract was considered a prime position for the defense of the capital city against the Southern forces, and in the spring of 1863, Fort Whipple was constructed on the site of the present-day Fort Myer North Area, as one of the bastions in the fortified perimeter around Washington.

For several years after the Civil War, the fort consisted only of the original earthworks and temporary buildings. In 1869, the Signal School of Instruction for Army and Navy Officers was established at Fort Whipple under Brigadier General Albert J. Myer. Permanent buildings were begun three years later. In addition to his contributions to the Army Signal Corps, Myer may also be credited with the founding of the United States

(continued)

20

7.	DESCRIPTION								
		[]] Excellent	[_] Good	<b>XX</b> Fair	•	ck One) eriorated	- Ruins	Unexposed	
	CONDITION		(Check Or		,		(Chec	ck One)	
		X Alter	ed	Unaltered			Moved	🕎 Original Site	

DESCRIBE THE PRESENT AND ORIGINAL (II known) PHYSICAL APPEARANCE

Situated on the rolling terrain which rises gradually behind Arlington Cemetery on the west side of the Potomac River, Fort Myer commands a sweeping view of Washington. As conceived and built in the massive development program which occurred at the turn of the century, the post was oriented upon a cross-axis of two main thoroughfares: Jackson Avenue, extending roughly from east to west--or from the promontory where was located the Civil War earthworks forming the genesis of Fort Myer to a point some 1800 feet distant near the present Route 50; and Sheridan Avenue, the location of the post headquarters, extending south approximately 1500 feet from its intersection with Jackson. Branching off Jackson Avenue were other streets lined with various post structures. All buildings were constructed of brick and, in keeping with their function, all were spartanly simple in design and appearance, with but restrained Victorian touches in the broad wooden galleries and the interiors. Fort Myer has expanded since that time, but the heart of the post--the original brick complex--survive in altered condition. Some fifty permanent structures, most of them pre-dating the First World War, make up the group today. The interposition of "temporaries," primarily two-story frame structures, has marred but not destroyed the district's historic integrity. Fortunately, the two most historicallysignificant areas, the parade ground and "Generals' Row," have not been subjected to the extensive physical alterations that have changed the appearance of some of the barracks and administration structures.

The post headquarters on Sheridan Avenue consists of six austere, two story structures overlooking the parade ground. Building No. 246 is the principal headquarters structure, while to the south are five former barracks (Buildings No. 247-251), now used for additional administrative offices. Prosaic brick stoops have replaced the long, double-tiered porches which once fronted the buildings, and although the fenestration is for the most part original, the interiors have been in large part gutted.

Immediately north of the post headquarters buildings, at the southwest corner of Sheridan and Jackson Avenues, is the large brick riding rink erected in 1932, the most significant permanent structural addition within the original post area. Since Fort Myer ceased to be an active cavalry post in 1942, the rink has been converted into a gymnasium.

Across Jackson Avenue from the former riding rink, to the north, lies the range of eight long, low brick stables. A small parking lot has replaced the corral once situated immediately opposite the riding rink, adjacent to the first of the stables. This is the only one of the group still used for its original purpose. The other stables have been variously converted, with minimal exterior change, into administrative offices, recreational facilities, and warehouses. Of commond-bond brick construction, the stables feature segmentally-arched openings. with

(continuously)

S

m

m

z

S

70

C

0

-

0

S

Zí

UNITED S ES DEPARTMENT OF THE INTERIOR TIONAL PARK SERVICE



# NATIONAL REGISTER OF HISTORIC PLACES

### INVENTORY - NOMINATION FORM

(Continuation Sheet)

#### Virginia COUNTY

Arlington

FOR NPS USE ONLY ENTRY NUMBER DATE

Number all entries)

Fort Myer Historic District (1)Description: 7.

with large doors at either end and equidistantly-spaced in the lateral walls. A shingle-covered clerestory along the gable ridge of each structure provides light and ventilation.

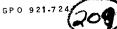
Perhaps the most arquitectonic of the original non-residential structures is the Post Exchange, which stands diagonally opposite the stables on the southeast corner of Jackson and Sheridan Avenues. A solidly-built edifice dating from about 1902, the Exchange is distinguished by massive rusticated brick pilasters supporting a plain brick architrave and a heavily-scaled white cornice, freely-adapted from the Doric order. A \* range of blind arches, emphasized by bold granite keystones, contains two tiers of sash windows. A low hip roof with skylight crowns the structure.

Opposite the Post Exchange is the small, single-story brick post office, fronted by a white porch and outwardly unchanged except for the removal of the louvered blinds that once flanked the windows. East of the post office on the north side of Jackson Avenue are a two-story administration building, the single-story provost marshal's office, and the two-story officers' mess all dating from about 1900.

The opposite side of the street is lined by a row of six brick doublehouses, unchanged and in a very fine state of preservation, which have always served as officers' quarters. These form part of the original group of 20 residences, built on the post in the decade or so after 1892. The others are situated on Lee and Grant Avenues, lying respectively and appropriately to the south and the north of the principal thoroughfare, Jackson Avenue. All are characterized by broad wooden porches. The first of the quarters, today Quarters 10A, was completed in 1892 by the Corps of Engineers. Nineteen other houses for senior officers were built before 1910. Between 1932 and 1935, six more houses, neo-Federal in style, were added to the complex, which has become known as "Generals' Row." Also located on Lee Avenue is the post hospital. Standing at the southeast corner of the parade ground, the two-story brick structure is five-bays in length, with a projecting four-bay wing. The wing is enclosed by a wooden double porch with iron railings.

From the standpoint of historical significance, the most outstanding group of officers' quarters is that on Grant Avenue, at the entrance to the original post. The group consists of six large residences, ranged along the street, with a vista of the Potomac and Washington to the east. Four of the houses stand on the west side of Grant Avenue, while two more, including "Quarters 1," the home of the Army Chief of Staff, are at the north end of the street.

(continued)



UNITED SESTIMATIONAL PARK SERVICE

# NATIONAL REGISTER OF HISTORIC PLACES

### INVENTORY - NOMINATION FORM

(Continuation Sheet)

s	
🗖 Virginia	
COUNTY	
Arlington	
FOR NPS USE ONL	Υ
ENTRY NUMBER	DATE

(Number all entries) 7. Description: (2)

Fort Myer Historic District

Quarters 1 was completed in May of 1899, and, since 1910, when General Leonard Wood first occupied it, the dwelling has been the home of all the Chiefs of Staff. Little changed since its construction, the house is two-and-a-half stories high and is built of pressed brick. The pedimented central portion projects slightly from the main bloc and is girdled by a broad, one-story porch. The porch balustrade, with its turned wooden balusters, and the slender, paired columns <u>en podia</u>, are original and are virtually identical to the porches of the other early residences. The porch extends beyond the main bloc of the house on the west side to form a <u>porte-cochere</u>. Except for the addition of a second-floor sunporch on this side of the house, the unobtrusive addition on the eastern side of an attic dormer, and the replacement of the original front door with one that is paneled, the facade of Quarters 1 is unaltered. The house contains 21 rooms, and interior changes have been for the most part superficial rather than structural.

Quarters 6 of the row of houses on the west side of Grant Avenue is the official residence of the Chairman of the Joint Chiefs of Staff. Once a 32-room double-house, it has been converted in recent years into a single-family dwelling, the front porch being enclosed and the original sashing replaced. Quarters 6, as well as Quarters 7, which stands adjacent, are the most altered of all the earlier residences at Fort Myer.

Immediately west of the homes of the Chiefs of Staff are a row of small non-commissioned officers' dwellings also dating from around 1900 and, externally at least, little-changed. Opposite them, to the south, lie the bachelor officers' quarters.

The historic parade ground lies on the south side of Jackson Avenue, to the rear of the Post Exchange, between Sheridan and Lee Avenues. Originally enclosed by garrison structures on the north, east, and west, the parade ground stretched southward toward open fields, with Arlington Cemetery beyond. Construction since the Second World War has completely encircled the parade ground. Now called Summerall Field, in honor of General Charles P. Summerall, Chief of Staff and occupant of Quarters 1 from 1926 to 1930, the parade ground contains on its western edge two bronze plaques placed there by the Early Birds of Aviation (those who flew solo before December 1916) to commemorate the advent of military aviation at Fort Myer in 1908-09. From the late 19th century until World War II, the parade ground was also the site of the crack cavalry drills, led by such figures as Patton and Wainwright, for which Fort Myer was nationally-noted.

Today, bounded by U.S. Highway 50 on the west and Arlington National Cemetery on the east, the original Fort Myer complex is included in Zones 1, 2, and 3 of the North Post Area.

GPO 921.724

UNITED ES DEPARTMENT OF THE INTERIOR

# NATIONAL REGISTER OF HISTORIC PLACES

### INVENTORY - NOMINATION FORM

(Continuation Sheet)

s Vincinio	
Virginia	
COUNTY	
Arlington	
FOR NPS USE ONL	.Y
ENTRY NUMBER	DATE

(Number all entries)

8. Significance: (1) Fort Myer Historic District

Weather Bureau during his tenure at Fort Whipple, and shortly after his death in 1880, the installation was commemoratively renamed Fort Myer.

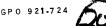
In 1887, Fort Myer became a cavalry post, and construction began on new barracks and stables. The land to the south of the garrison structures, now the Fort Myer South Area and the Pentagon, was utilized as an experimental farm by the Department of Agriculture. With the decision at the turn of the century that Fort Myer should become a permanent army post, the extensive building program to which may be attributed the present aspect of the older portion of the fort was initiated.

Commodious senior officers' quarters appeared along Grant, Jackson, and Lee Avenues, and in 1908, five years after the position of Chief of Staff of the Army was created, Major General J. Franklin Bell became the first Chief of Staff to make his home at Fort Myer. He was succeeded by General Leonard Wood, who resided there from 1910 to 1914.

In the summer of 1908, before high military officials and thousands of spectators who flocked to Fort Myer, Orville Wright demonstrated the use of his flying machine in an attempt to convince the Army of its combat possibilities. On September 3, Wright kept his craft aloft for a full minute and 11 seconds in the first test flight. But two weeks later, a second flight ended disastrously when the airplane, bearing Wright and Lieutenant Thomas Selfridge, crashed after a four minute flight, near one of the gates to Arlington Cemetery, about half a mile south of the take-off point on the parade ground. Selfridge was killed and Wright injured. In June of 1909, Wright returned with an improved model of his aircraft. On July 31, he completed more than a month of preliminary test flights at Fort Myer by flying from the parade ground to Alexandria, five miles away, with his passenger, Lieutenant Benjamin D. Foulois. Two days later, the Army accepted Wright's plan as the first American military aircraft.

Although Fort Myer hosted numerous dignitaries during the First World War, the post did not become the scene of major military activity. But it was there, in 1920, that General John F. Pershing was decorated by the Government of France in gratitude for his leadership in achieving an Allied victory. In the two decades between the wars, Fort Myer continued to function primarily as a cavalry post under such distinguished commanders as General George S. Patton and Jonathan M. Wainwright. The cavalry was discontinued at the beginning of World War II, and today Fort Myer houses several elite military units such as the 3rd Infantry Regiment ("The Old Guard")--a famous adjunct of official Washington, and the Army Band and Chorus.

(continued)



Form 10-300a (July 1969)	UNITED STEES DEPARTMENT OF THE INTERIOR	s virginia			
	NATIONAL REGISTER OF HISTORIC PLACES INVENTORY - NOMINATION FORM	COUNTY Arlington			
	INVENIORT - NOMINATION FORM	FOR NPS USE ONLY			
	(Continuation Sheet)	ENTRY NUMBER	DATE		
(Number all entri	es)				

8.

Significance: (2) Fort Myer Historic District

Today, a memorial plaque at the edge of the parade ground attests to the aeronautical significance of events at Fort Myer. Most of the structures composing the historic ambiance survive, and Quarters 1 itself remains outwardly little-changed. Piecemeal encroachment of new facilities however, and alteration of many of the older post structures, have somewhat despoiled the original post area.

ST	
Virginia	
COUNTY	
Arlington	
FOR NPS USE ON	_Y
ENTRY NUMBER	DATE

NATIONAL REGISTER OF HISTORIC PLACES

INVENTORY - NOMINATION FORM

(Continuation Sheet)

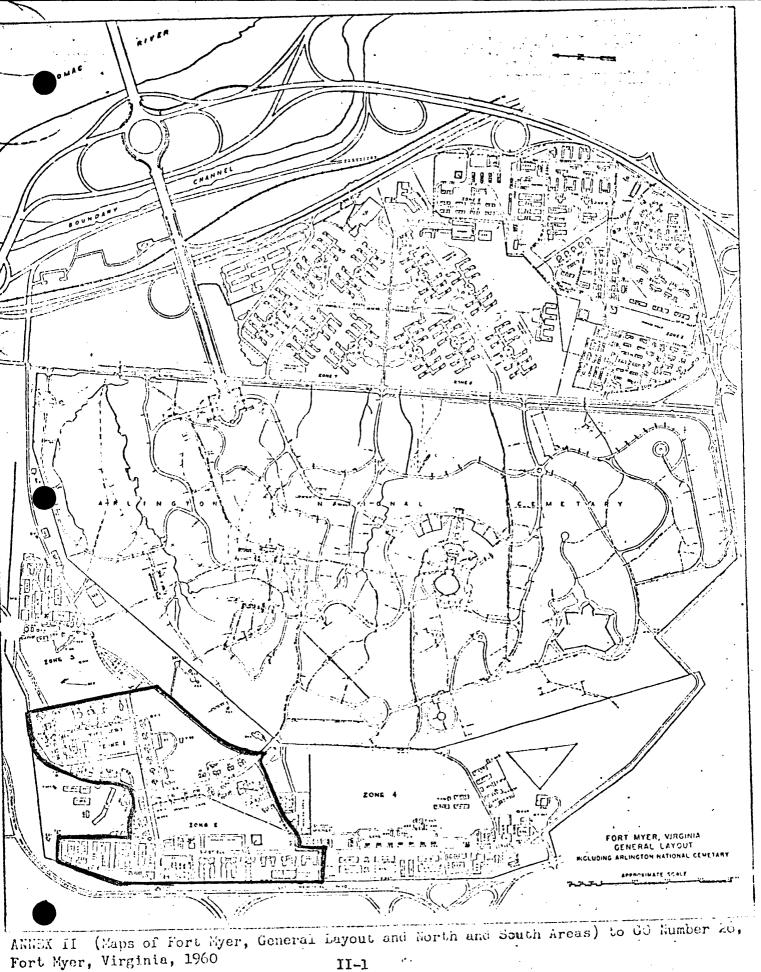
(Number all entries)

FORT MYER HISTORIC DISTRICT

Boundaries: Beginning at the intersection of Jackson and Grant Avenues. thence north along the east side of Grant Avenue to its juncture with Washington Avenue thence northeast along Washington to and including the Tassin Gates at the north end of the street; thence west and south along the north side of Custer Road to Building 201, and along the rear of this building and the others facing Custer Road, to Forrest Circle; thence north around the circle, circumscribing the stables and the firehouse, to the western boundary of the post; thence south along this boundary as far as the south side of Building 250 extended; thence east along the south side of Building 250 to Sheridan Avenue; thence north along Sheridan to its intersection with Pelham Road at the south end of the parade ground; thence east along Pelham to the southeast corner of the parade ground; thence along the south side of the old Radar Clinic to Lee Avenue; thence southeast on Lee Avenue to its intersection with McNair Road; thence northeast along McNair Road to Grant Avenue extended; thence north to the point of beginning.



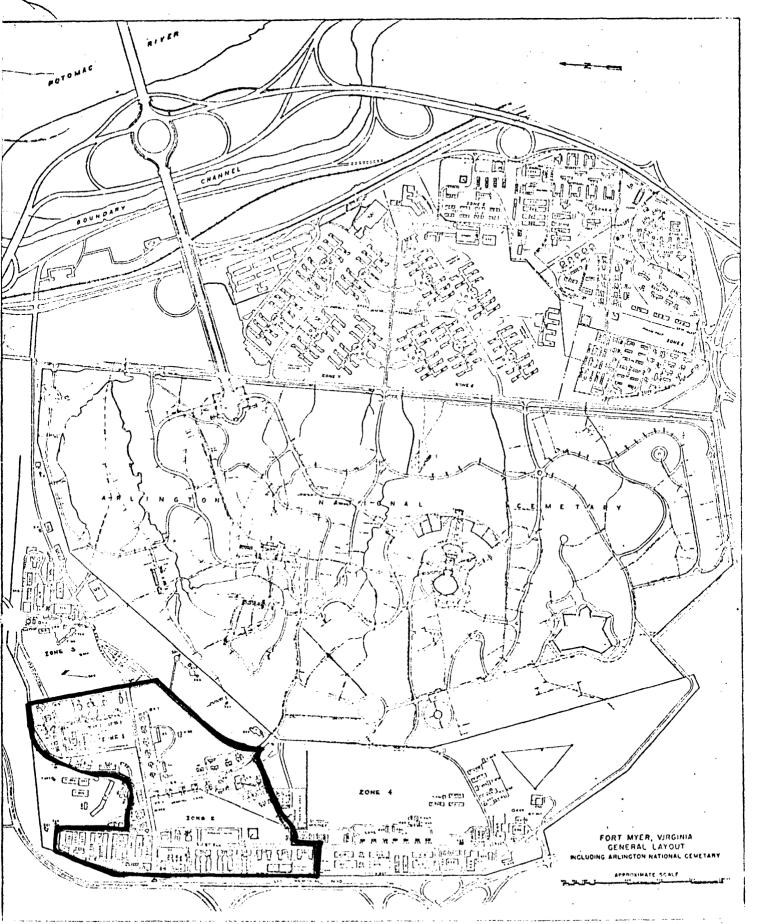
GPO 921-7



II-1

ųr	St	B. Ma	r DE USE	NC k	4 					
	LÜHE Leh In Fizh	18,500 - 20,00 - 20,00 5 - 8,600 (20,000 - 20,000 T 5 - 8,600 (20,000 - 20,000 - 20,000 - 20,000 - 20,000 - 20,000 - 20,000 - 20,000 - 20,000 - 20,000 - 20,000 - 20	1. w. w		: NE 3		·		ст. т	
	или нь из-тис жилт воот и	TU TRACT MER & VAU T MAR DUAR FRS OFFICERS	SE JARAGE DEFERS	1.7 - 1.75 Aurignal - Levis Charles 2. Artific (Amro) 2.4 - 12.12 - 12.12 - 12.12 - 12.12	L ALLER SC SJ BERNE LUR TH Eu Trade		· · · ·		•	.•
	1 - Jan Ali Yang, Shi Kasing Ali - Kanashi Tanggin, Mala, T Bi - Talangin, Janggin, Mala, T	& GUAPTERS, OFFICERS	N 35-1-164	216 F. P. & F. M. BACK 17 August - State	AN MARKAGE				· · ·	
64 64 1 91	C RANNER UNLER VALE D TRAINEY ORMER VALET E TRAINEY ORMER VALET	EA4 348 149 -	6 648448 63 6484786 (877-3288 63 668484684 343 9877684	82 870448 232 44484-0.48	ет Ха алибиска Ва аног к.танстур калет	من بعد ۲۰۰ جو بر ک	rationador una paratan are ar_			
N .	E	140	84	225 ***********************************	- 5	BLDG. USE	BLDG. USE NO. USE	BLDE USE		
ă,	TRANSFURNER HULT	8046	T BT DAY NO AND DRUGHLY NO T BE SAMACHE T BE SURDAY SCHOOL	22"	5-6 8-100 POL 646 878108, 546 64848	ZONE 4	442 HAMEHOURE 443 DRY OLEANING PLANT			B. and
\ :	TRANSFORMER WILLT	2248 2348	* TO BARRADES	236 F ( 9-37 23 - 90/0 -0.08	ING	T 408 07Pices 1408 1404 august12.16, 1606	444 BANERY "440 POIL" SCALE HOUSE 446 COAL BURNER			/ 👝
• \	O TRANSFORMER WALLT	244 8 - 2548 - 364 8 -	12 TENNIS COUNTS	222 ADW-845 "44" (88 222 WARD-3.02 236 2756 J.mrt 40002	" THE BANKACKE STEL AND COUNT NO	1.408 7.408 - 7.407 -	"447 ETEAM PLANT LAUNDA" "448 LEUNDAT 448 MATER TONER			
- <u>`</u> .\"	R TRANSPORT WALLT	The -		1288 - BARE 1 NE & ADBM 204 - ETABLE 215 - THE HOUSE	NEC APETERA NEC 17 milita - Aronent Brief Nec Madaztrat	400 SARADE 4 C - 4 WAREHOUDE	450 STORAGE 748. WARH RACK 7482. ROMINISTRATION			<b></b>
- *···** \		448 C GLINETE NE, NCD 47 43		236	THE C. AN POLL	4 7 QLAPTERS, BCO 4 3 BAREHOURE 414 GARAGE	1453 GARAGE 1468 BAROLINE STATION 1408 BARAGE		I A R	1 ×
· · · · · · · · · · · · · · · · · · ·		44 - 4846 -		Set Prevalues	128 128 210 22	Tell VAR-RURE TA/T	1-000 BALANE T-600 BHCH, AUTONOTIVE T-607 BHCH, AUTONOTIVE T-608 -		for the second	
		IT WARME, OFFICENE NG UTING BACHE, IN CATHOENE	ZUME 2	944 88 300002 2.38 242 882000 801	25 Martin (1965) + 5700	4rd +- 420 ADMINISTRATION	5483 MM1208 7484 OL BMED			No.
<b>"4</b>		7.49 50 6. BJÖANN PY 2.95	20 - "7.4 ve dy", 2 & 3 verse 207 - 124 - 8 storade " 205 - 147 - 15 storade "	294 ADMEN & SAMANDAR 247 Sambard 248 - 1	1988 1999 - Navel 1994 - Navel 1994 - Navel	42 9485-0348 422 473 - 442 5 - 447	446 446 STCRAGE 467			1 (1) (1)
. m.+		, az etne bacht in chridzen.	7.974 cm - 4.05 (2017) 8.800 - 1.4 (2017) - 1.52 - 1.4 (2017) 4.754	546 760 -	TT La la ETSFARE Fail at 11 BOOTH	α, α - 5μ. 3 καζ Φλ.Τζηλ - καλτ τζζ - μα <sup>-τι</sup> ττ τιζζ	ALS AND NUT AL & C.			*
		$\sim$	17 F R. T.O.M.	25% 84707 175 AR 1948 764		5 A B 1948	4 9-37 96 97 98 97 98 465398 47 70011641 ⊻ 744.2 412 7124649 00046118	· · ·		1 Martin
			210 641-020 2 2-164164 0102	296 200 - 207 Juli 1787/Ca		430	473 BAREBALL DIABOND 474 FACE			
	- 1. Se -		· · · · · · · · · · · · · · · · · · ·	<ul> <li>198 HOTOR PLO, JANNETSKI JPLOZ</li> <li>198 BPSAN HEROD, PLOZ, PLOZ HARON</li> <li>244 HOETBALL, DIABOND</li> </ul>		• 8.48 • 7.1 19930 85 -110, • 434 8476 1974	<b>.</b>	A CONTRACTOR OF	The I	`,
	A THE A			Lat administrative strate		-1644 3-1- 517 400 51646 63648	. Y	a series and a series of the s		
<u>`</u>	(***		the second se		-	445 ACRIMENT, RATION - 97	1			
• ``•.			and the second second	· • •	سري سري	ET-	1	1. A. A.		
$i(\lambda_{i})$		€ 9 ×		$\geq$			5		i sa pri	and 1
	A - 6 3	Bi				• • • •			1. Al	• • •
	. P.	TET BIL				<b>X</b> .	F0,-		in the second se	
	Con son	1 X . B	E A	• ]	tar s	Ma in	1.82.0			10
	All the	- 31		1				- 15	1.11	
<b>a</b> . <b>*</b> .	· · · · · · · · · · · · · · · · · · ·		7 . 6 . 6		1=		Tor tin	- 25		\ .
i		To the	The maintain the second			ال و متر مار . الا و متر مار .		15 11		La company
5		H STA	DATA						1 mm 1 mm	
	۲			12				11		
-	¥ - 4			ويرتبع المعالية المحادية		· _ • • • • • • • • • •				
۰ <i>۰</i>	· · · · · · · · · · · · · · · · · · ·			4. <b>k</b> . 1	-					-
<u>.</u> ,	1 N 1			•				A	-، <del>-</del>	-
			· · · · · · · · · · · · · · · · · · ·	,				V	4 <b>8</b> 3	2
		-						7	4 <b>4</b> 0)	التي أست ا

.



ANNEX II (Maps of Fort Myer, General Layout and North and South Areas) to GO Number 20, Fort Myer, Virginia, 1960

