orm No. 10-300 (Rev. 10-74)

UNITED STATES DEPARTMENT OF THE INTERIOR NATIONAL PARK SERVICE

NATIONAL REGISTER OF HISTORIC PLACES

INVENTORY -- NOMINATION FORM

PH0666025

FOR NPS USE ONLY

DAIN SILL

RECEIVED

MAR 2 9 1978

DATE ENTERED

JUL 3 1 1978

	SEE IN	NSTRUCTIONS IN HOW TO TYPE ALL ENTRIES 0				
1	NAME					
	HISTORIC					
	Forbes Mill A	Innex				
	AND/OR COMMON					
	"Forbes Mill"	<u> </u>				
2	LOCATION					
	STREET & NUMBER	CH17				
		west of Church and Ea	st Main Streets	NO	T FOR PUBLICATION	
	CITY, TOWN			co	NGRESSIONAL DISTRI	СТ
	Los Gatos		VICINITY OF State Hwy.	_17	#13	0005
	STATE California	_	CODE		Clara	CODE
2			<u> </u>	X	<u>Outur</u>	
3	CLASSIFICA	ATION				Y
	CATEGORY	OWNERSHIP	STATUS		PRESI	ENT USE
	DISTRICT	PUBLIC	_OCCUPIED		AGRICULTURE	MUSEUM
	BUILDING(S)	X PRIVATE	X_UNOCCUPIED		COMMERCIAL	PARK
	_STRUCTURE	вотн	WORK IN PROGRESS		EDUCATIONAL	PRIVATE RESIDENCE
	X_site	PUBLIC ACQUISITION	ACCESSIBLE		ENTERTAINMENT	RELIGIOUS
	OBJECT	IN PROCESS	YES: RESTRICTED		GOVERNMENT	SCIENTIFIC
		X BEING CONSIDERED	X YES: UNRESTRICTED		INDUSTRIAL	TRANSPORTATION
		•	NO		MILITARY	Lothervacant
4	OWNER OF	PROPERTY				
	NAME					✓
	Set-Ro Co.					
	STREET & NUMBER				······································	
	5660 Freeport	Blvd. P.O. Box 22607				
	CITY, TOWN				STATE	
	Sacramento		VICINITY OF		California	95822
5	LOCATION	OF LEGAL DESCR	IPTION			
	COURTHOUSE, REGISTRY OF DEEDS,E	ETC. D. 1 . 000.	0			
	STREET & NUMBER	Recorder's Office	, Santa Clara Cou	nty Co	urthouse	
		70 West Hedding S	treet			
	CITY, TOWN	1 10 10 110 110 1	V1.000		STATE	
		San Jose			Californi	a 95110
6	REPRESEN'	TATION IN EXIST	ING SURVEYS			
		Resources Inventory			1976	
	Z. Daliva	Clara County Heritag	e Resource Invent	ory -	- Oct. 1975	
_	DATE • C	of Los Gatos Landmark	Designation Inve	ntory .	- Fall 1973	
			- FEDERAL	STATE	COUNTY TLOCAL	
	DEPOSITORY FOR 3	. State Office of His	toric Preservation	n. Sacr	amento. Ca.	
	2	 Santa Clara County 	Planning Departmen	nt, Sar	Jose, Ça	
	3.11,7314,4	 Los Gatos Town Hall 	, ∪a.		SIAIE	



CONDITION

CHECK ONE

CHECK ONE

__EXCELLENT

X_DETERIORATED

__UNALTERED

X ORIGINAL SITE

__GOOD

__RUINS __UNEXPOSED __MOVED DATE____

DESCRIBE THE PRESENT AND ORIGINAL (IF KNOWN) PHYSICAL APPEARANCE

The present structure commonly known as Forbes Mill is actually the two story stone storage annex which was added to the original four story stone mill building in the fall of 1880. The original "Santa Rosa" Flour Mill building torn down between 1915 and 1929 was constructed in 1852-'54. W.H. Rogers, Dr. W.S. McMurtry and Dr. McMurtry's son, George, constructed the extant annex building. George S. McMurty, fifteen years old in 1880, used a horse and sled to haul stone for the annex from a quarry in Los Gatos Canyon. This quarry was possibly the same site from which the "Santa Rosa" Flour Mill's green quartzitic sandstone blocks were quarried.

Most extant pictures of the Mill feature the Annex rather prominently. The east, west and north walls date from November 1880. The Annex's south wall is composed of approximately the first two stories of the original north wall of the "Santa Rosa" Flour Mill. There are two buttresses, one at each end of the original remaining walls. These remnants of the original east and west walls were left to support the old section which became the south wall of the new annex.

UNITED STATES DEPARTMENT OF THE INTERIOR NATIONAL PARK SERVICE

NATIONAL REGISTER OF HISTORIC PLACES **INVENTORY -- NOMINATION FORM**

FOR NPS USE ONLY MAR 29 1978 RECEIVED DATE ENTERED JUL 3 1 1978

CONTINUATION SHEET

ITEM NUMBER

PAGE

7

2

The "Annex" and the mill proper were mostly vacant from 1887, when flourmilling suspended, to 1912, the year of purchase by the P.G. & E. The original 50'X 60', locally quarried stone mill building was first de-roofed, then taken down to the first story in 1915. The remainder of the first story and south wall were razed in 1929, excepting, of course, the two-story section of the original north wall included in the extant structure.

The P.G. & E. installed a thick, two-foot concrete partition about 8 to 10 feet from the east end of the annex. They cut a 4×7 foot opening at ground level, over which was installed a heavy sliding door. Three ceramic tile ducts were in were installed above this door, near the roof, for transmission lines. The room so-formed was to house electric power transformers.

P.G. & E. sold the property in 1955 and moved their facility to the other side of the new Highway 17 freeway being built. The next use for the annex was ca. 1961-62, as a Naval Museum by Admiral Lockwood, a WW II submarine commander. The building leaked and money and public interest were lacking, so the project failed. Next, youth groups were allowed to use the building with a minimum of change until the problem of earthquake vulnerability was raised to end that use (1971-72).

At the present time, much of the interior wood construction has been destroyed due to lack of surveillance and private ownership on somewhat secluded vacant land.

All land encompassed within the boundaries of this application are lands originally owned by the Los Gatos Manufacturing Company in 1892 upon which the mill and annex were sited. The original property has been reduced to the present configuration because of encroachments by development and freeway construction.

8 SIGNIFICANCE

PERIOD

PREHISTORIC	ARCHEOLOGY-PREHISTORIC	COMMUNITY PLANNING	LANDSCAPE ARCHITECTURE	RELIGION
1400-1499	ARCHEOLOGY-HISTORIC	CONSERVATION	LAW	SCIENCE
1500-1599	AGRICULTURE	ECONOMICS	LITERATURE	SCULPTURE
1600-1699	X ARCHITECTURE	EDUCATION	MILITARY	SOCIAL/HUMANITARIAN
1700-1799	ART	ENGINEERING	MUSIC	THEATER
y_ 1800-1899	COMMERCE	X_EXPLORATION/SETTLEMENT	PHILOSOPHY	TRANSPORTATION
1900-	COMMUNICATIONS	<u>X</u> INDUSTRY _INVENTION INVENTION	POLITICS/GOVERNMENT	OTHER (SPECIFY)
SPECIFIC DAT	(Original Mill, I	1854) BUILDER/ARCH	нитест (1854, J.A. Fo 1880, W.H. Rog	rbes) ers, W.S. McMurty

AREAS OF SIGNIFICANCE -- CHECK AND JUSTIFY BELOW

STATEMENT OF SIGNIFICANCE

The Forbes Mill Annex was constructed in November 1880 as an addition to the "Santa Rosa" Flour Mill built by James Alexander Forbes in 1852-'54. Forbes, a well-educated Scotchman who had come to California in 1831 by way of South America, was active as a tutor at the Mission Santa Clara; as British vice-consul to Alta California, 1842-'47, at Monterey and San Francisco; Hudson Bay Company sub factor and later as a factor at San Francisco. He was also resident manager of the New Almaden Quicksilver Mines in the early period of their exploitation by the Barron-Forbes Company of Tepic, Mexico, 1847-'48. By 1852 Santa Clara County had become a predominately wheat-producing area, and Forbes took advantage of the perenially abun ant waters of the Los Gatos Creek to supply the power to run his mill which by 1881 was distributing flour nationwide.

W.H. Rogers purchased the Forbes Mill' in 1866, and the Annex which he added in 1880 is today the only tangible remains of the original Forbes Mill. Forbes' "Santa Rosa" Flour Mill and its Annex became the nucleus for the beginnings of the present town of Los Gatos. The town was first referred to as "Forbes Mill" and later as "Forbestown". In early townsite subdivision mapping and planning, the "Old Stone Mill" area was considered to be the geographical center of town.

Architecturally, the Annex is significant as the last remaining rough-hewn local quartzitic sandstone block structure in Los Gatos, and 19th century stone flour mill building in Santa Clara County. The original mill was torn down between 1915 and 1929. Historically, it provides the only tangible link to Los Gaots' beginnings, having served originally as a storage facility for the Forbes Mill; and subsequently as an ice storage facility, P.G. & E. sub station, and in recent years as a youth center.

9 MAJOR BIBLIOGRAPHICAL REFERENCES Forbes, J.A., Letters, 1850-1879. Munro-Fraser, J.P., History of Santa Clara County, 1881. Foote, H.A., Pen Pictures of the Garden of the World, 1888. Bancroft, Hubert Howe, History of California, 1883-1890. Bruntz, Dr. George G., History of Los Gatos, 1971. MAD STEEL 3.11 FORES + **10**GEOGRAPHICAL DATA acres ACREAGE OF NOMINATED PROPERTY **UTM REFERENCES** ZONE D The McMurtry Homestead Map (Nov. 1892) shows the Los Gatos Manufacturing Company boundaries. This is superimposed over Santa Clara County Assessor's Parcel Map (March 1974) showing current parcel divisions. Numeric keys: (1) North-west Boundary arbitrarily used to coincide with the present Route 17 Freeway LIST ALL STATES AND COUNTIES FOR PROPERTIES OVERLAPPING STATE OR COUNTY BOUNDARIES STATE CODE COUNTY CODE _None STATE COUNTY CODE **III** FORM PREPARED BY NAME / TITLE Robert Elton Lee, Curator of History ORGANIZATION DATE Los Gatos Museum Association August 8, 1977 STREET & NUMBER P.O. Box #1904 - Main and Tait Streets TELEPHONE (408) 354-7760 CITY OR TOWN STATE Los Gatos California 95030 **ID**ISTATE HISTORIC PRESERVATION OFFICER CERTIFICATION THE EVALUATED SIGNIFICANCE OF THIS PROPERTY WITHIN THE STATE IS: LOCAL X NATIONAL ____ STATE As the designated State Historic Preservation Officer for the National Historic Preservation Act of 1966 (Public Law 89-665), I hereby nominate this property for inclusion in the National Register and certify that it has been evaluated according to the criteria and procedures set forth by the National Park Service. Those in Ellon STATE HISTORIC PRESERVATION OFFICER SIGNATURE 3/14/78 State Historic Preservation Officer TITLE

UNITED STATES DEPARTMENT OF THE INTERIOR NATIONAL PARK SERVICE

NATIONAL REGISTER OF HISTORIC PLACES INVENTORY -- NOMINATION FORM

FOR NPS USE ONLY
RECEIVED MAR 2 9 1978
DATE ENTERED JUL 3 1 1978

CONTINUATION SHEET ITEM NUMBER 9 PAGE

^{6.} Wulf, William A., Unpublished collected material, 1976. 7. Holdredge, Helen E., "MammyPleasant's Partner", 1954.

Many other references in newspapers, magazines and books.

UNITED STATES DEPARTMENT OF THE INTERIOR NATIONAL PARK SERVICE

NATIONAL REGISTER OF HISTORIC PLACES INVENTORY -- NOMINATION FORM

FOR NPS USE ONLY
RECEIVED MAR 2 9 1978

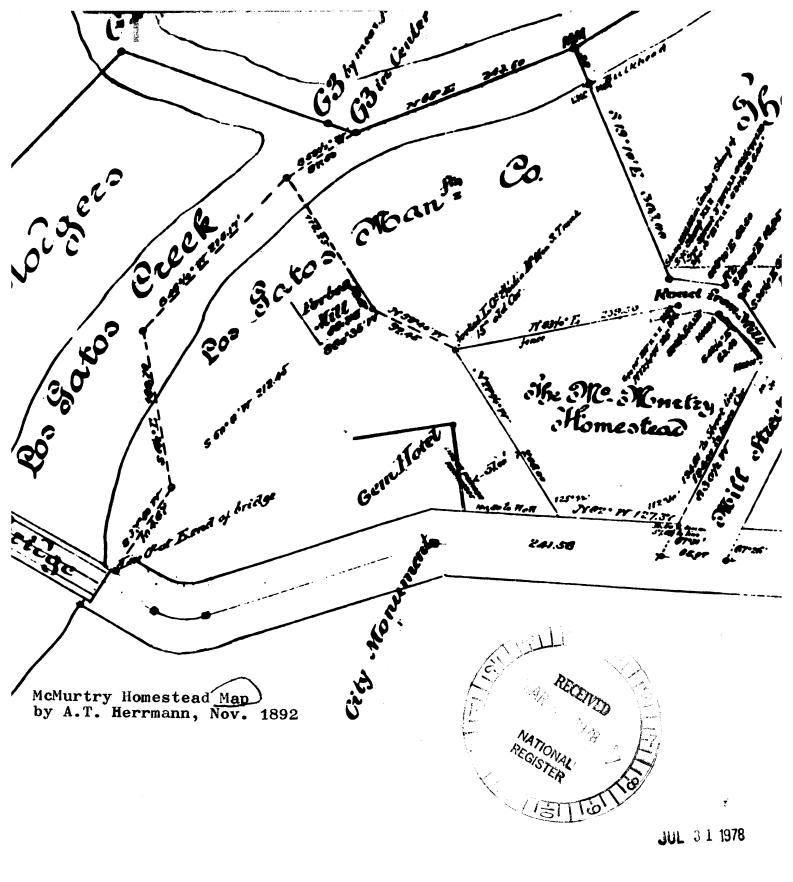
DATE ENTERED JUL 3 1 1978

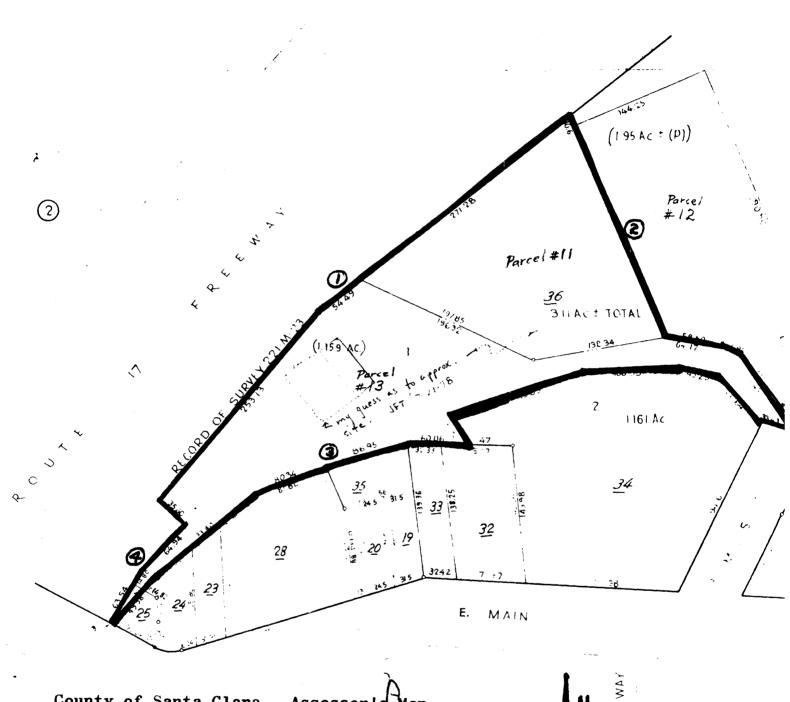
CONTINUATION SHEET

ITEM NUMBER 10 PAGE 2

boundary (former Los Gatos Creek boundary.)

- (2) North-east Boundary, identical;
- (3) Southern Boundary, arbitrarily used to coincide with base-of-cliff line. This is reflected on the Assessor's Parcel Map as the northern boundary of commercial parcels facing East Main Street;
- (4) South-west point boundaries drawn eliminating triangular piece to the west which is now owned by the State of California.





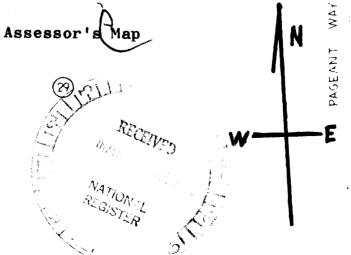
County of Santa Clara,
Book 529, Page 28

np has been Marachoy in Adequary of the Adequary of the County from data of record as the 1974. This map has been note in our county of the Revenue by the county of the county of the Revenue by the county of t

DWIGHT L MATHESON

Ŧ

COUNTY ARRESTA



JUL 3 1 1978