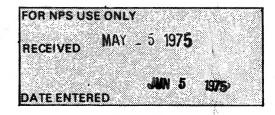


> UNITED STATES DEPARTMENT OF THE INTERIOR NATIONAL PARK SERVICE

### NATIONAL REGISTER OF HISTORIC PLACES PROPERTY PHOTOGRAPH FORM



SEE INSTRUCTIONS IN HOW TO COMPLETE NATIONAL REGISTER FORMS TYPE ALL ENTRIES ENCLOSE WITH PHOTOGRAPH

### 1 NAME


HISTORIC Rancocas Historic District

2	LOCATION				
	CITY, TOWN Rancocas	VICINITY OF	COUN	TY Burlington	n <sub>state</sub> New Jersey
3	PHOTO CREDIT Les Keating, 27	Third St. Rancocas	DAT	е ог рното Wi	nter 1975
	NEGATIVE FILED AT photographer	's Rancocas NJ			
4	IDENTIFICATION	PROFERTY O	F THE	NATIONAL	FRISTER
	DESCRIBE VIEW, DIRECTION, ETC. IF DISTRIC Bridge and Main Sts	T, GIVE BUILDING NAME & STREET			PHOTO NO. A
	Camera facing east	Houses #9 and 10			



> UNITED STATES DEPARTMENT OF THE INTERIOR NATIONAL PARK SERVICE

### NATIONAL REGISTER OF HISTORIC PLACES PROPERTY PHOTOGRAPH FORM



#### SEE INSTRUCTIONS IN HOW TO COMPLETE NATIONAL REGISTER FORMS TYPE ALL ENTRIES ENCLOSE WITH PHOTOGRAPH

1: NAI	ME
--------	----


HISTORIC Rancocas Historic District

2	LOCATI	ON		-						
	CITY, TOWN	Rancocas	VICINITY OF		co	UNTY	Burlington	STATE	New	Jerse
3.	РНОТО	REFERENCE								
	PHOTO CREDIT	Les Keating,	27 Third Street,	Rancocas	1	DATE OI	РНОТО Wi	nter 197	5	
	NEGATIVE FILED	A⊺ photographe	r's RAncocas,NJ							
4	IDENTIF	ICATION	PR	NPERTY	UL	TUS	NATIONAL	Droie		
	DESCRIBE VIEW.	DIRECTION, ETC. IF DISTR	ICT, GIVE BUILDING NAME	& STREET	UI	IIIC	NATIONAL	PHOTONO	TER	
	Bri	dge and Main S	ts.						B	
	can	era facing sou	th							
	Hot	ises #1144	and 43							



> UNITED STATES DEPARTMENT OF THE INTERIOR NATIONAL PARK SERVICE

# NATIONAL REGISTER OF HISTORIC PLACES PROPERTY PHOTOGRAPH FORM



#### SEE INSTRUCTIONS IN HOW TO COMPLETE NATIONAL REGISTER FORMS TYPE ALL ENTRIES ENCLOSE WITH PHOTOGRAPH

1 NAMI	•
--------	---

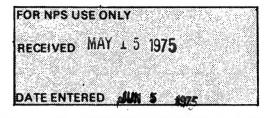
HISTORIC Rancocas Historic District

2	LOCAT	ION Rancoc	as	VI	CINITY OF		COUN	ITY Burl	ington	state New	Jersey
<b>,</b> 3₄	рното	REFE	RENCE								
	PHOTO CREDIT	<b>K</b> ES Ke	ating 27	Khird St.	Rancocas		DA	ТЕ OF PHOTO	Winte	er 1975	
	NEGATIVE FILE	DAT P	hotograph	ner's RAnc	ocas NJ			•			
4 ;	IDENTI	FICAT	TION		PROPERTY	OF	THE	NATION	AL RE	GISTER	
	DESCRIBE VIEW	V. DIRECTIO	N, ETC. IF DISTR		ING NAME & STREE					PHOTO NO.	
			d Bridge facing w		011565 <b>#</b> 24.2	3 970	4 22			С	



UNITED STATES DEPARTMENT OF THE INTERIOR NATIONAL PARK SERVICE

### NATIONAL REGISTER OF HISTORIC PLACES PROPERTY PHOTOGRAPH FORM



SEE INSTRUCTIONS IN HOW TO COMPLETE NATIONAL REGISTER FORMS TYPE ALL ENTRIES ENCLOSE WITH PHOTOGRAPH

### 1 NAME


HISTORIC Rancocas Historic District

2 LOCATION CITY, TOWN Rancoo			COUNTY	Burlingto	on STATE	New J <b>e</b> rsey
3 PHOTO REI PHOTO CREDIT LES I NEGATIVE FILED AT	<b>FERENCE</b> Keating, 27 Third St photographer's	. RAncocas Rancocas NJ	DATE (	ОF РНОТО	Winter 197	5
	ATION TION, ETC. IF DISTRICT, GIVE BUILD	PROPERTY	OF TH	e natio	PHOTO NO.	STER
Main S						D



> UNITED STATES DEPARTMENT OF THE INTERIOR NATIONAL PARK SERVICE

## NATIONAL REGISTER OF HISTORIC PLACES PROPERTY PHOTOGRAPH FORM



.

#### SEE INSTRUCTIONS IN HOW TO COMPLETE NATIONAL REGISTER FORMS TYPE ALL ENTRIES ENCLOSE WITH PHOTOGRAPH

1: I	NAME
------	------


HISTORIC Rancocas Historic District

2 LOCATION CITY. TOWN Rancocas	VICINITY OF	с	OUNTY	Burlington	state New	Jersey
NEGATIVE FILED AT	, 27 Third St, RAncocas her's, Rancocas,NJ		DATE O	ғрното Wint	er 1975	
4 IDENTIFICATION DESCRIBE VIEW, DIRECTION, ETC. IF DIST Main Street Houses #6,7, and COMERA FOCUS	8	OF	THE	NATIONAL	<b>REGISTER</b> E	ţ



> UNITED STATES DEPARTMENT OF THE INTERIOR NATIONAL PARK SERVICE

### NATIONAL REGISTER OF HISTORIC PLACES PROPERTY PHOTOGRAPH FORM



SEE INSTRUCTIONS IN HOW TO COMPLETE NATIONAL REGISTER FORMS TYPE ALL ENTRIES ENCLOSE WITH PHOTOGRAPH

## 1: NAME


HISTORIC RAncocas Historic District

2	LOCATION CITY, TOWN RANCOCAS	VICINITY OF		COUNTY	Burlington	state New Jersey
3	PHOTO REFERENCE PHOTO CREDIT Les Keating 27 Third NEGATIVE FILED AT photographer's		÷	DATE C	FPHOTO Winte	er 1975
4	IDENTIFICATION DESCRIBE VIEW, DIRECTION, ETC. IF DISTRICT. GIVE Main St. camera faking west House	BUILDING NAME & STREET			NATIONAL	REGISTER PHOTO NO. G



> UNITED STATES DEPARTMENT OF THE INTERIOR NATIONAL PARK SERVICE

### NATIONAL REGISTER OF HISTORIC PLACES PROPERTY PHOTOGRAPH FORM



#### SEE INSTRUCTIONS IN HOW TO COMPLETE NATIONAL REGISTER FORMS TYPE ALL ENTRIES ENCLOSE WITH PHOTOGRAPH

## 1 NAME

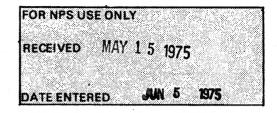
HISTORIC Rancocas Historic District

2 LOCATI	ON					
CITY, TOWN	Rancocas	VICINITY OF	COUN	Burlington	state New	Jersey
3 PHOTO		27 Third ST. Rancocas	DAT	е о <b>г</b> рното Wi	nter 1975	
NEGATIVE FILED	AT photogr	apher's Rancocas NJ	1			
4 IDENTIF	ICATION	PROPERTY	OF THE	NATIONAL	REGISTER	
	DIRECTION, ETC. IF DISTR idge and Second	ICT, GIVE BUILDING NAME & STREET	l gent stra		PHOTO NO.	I
ca	mera facing nor	th HOuses # 42,43,44 a:	nd 11			



> UNITED STATES DEPARTMENT OF THE INTERIOR NATIONAL PARK SERVICE

## NATIONAL REGISTER OF HISTORIC PLACES PROPERTY PHOTOGRAPH FORM




#### SEE INSTRUCTIONS IN HOW TO COMPLETE NATIONAL REGISTER FORMS TYPE ALL ENTRIES ENCLOSE WITH PHOTOGRAPH

1 NAME HISTORIC	Rancocas Historic District	
AND/OR COM	MON	
2 LOCAT	RancocasVICINITY OF	COUNTY Burlington STATE New Jerse
3 PHOTO PHOTO CREDI	1. to see all on the Decision of NT	DATE OF PHOTO Winter 1975
DESCRIBE VIE	IFICATION PROPERTY W. DIRECTION, ETC. IF DISTRICT, GIVE BUILDING NAME & STREET Second St. camera facing east Houses #30 and 31	OF THE NATIONAL REGISTER PHOTO NO.



> UNITED STATES DEPARTMENT OF THE INTERIOR NATIONAL PARK SERVICE

## NATIONAL REGISTER OF HISTORIC PLACES PROPERTY PHOTOGRAPH FORM



#### SEE INSTRUCTIONS IN HOW TO COMPLETE NATIONAL REGISTER FORMS TYPE ALL ENTRIES ENCLOSE WITH PHOTOGRAPH

E

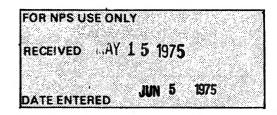
HISTORIC Rancocas Historic District

2	LOCATION CITY, TOWN Rancocas	VICINITY OF	COUNTY	Burlington	<sub>state</sub> New Jersey
3	PHOTO CREDIT Les Keating, 27 NEGATIVE FILED AT photogra	Third St. Rancocas pher's Rancocas NJ	DATE (	OF PHOTO Win	ter 1975
4	IDENTIFICATION DESCRIBE VIEW, DIRECTION, ETC. IF DISTRIM Main St. camera facing west	<b>PROPENTY OF</b> CT. GIVE BUILDING NAME & STREET t Houses #22 and 21	THE	and the state of t	EGISTER PHOTO NO. K



> UNITED STATES DEPARTMENT OF THE INTERIOR NATIONAL PARK SERVICE

### NATIONAL REGISTER OF HISTORIC PLACES PROPERTY PHOTOGRAPH FORM



#### SEE INSTRUCTIONS IN HOW TO COMPLETE NATIONAL REGISTER FORMS TYPE ALL ENTRIES ENCLOSE WITH PHOTOGRAPH

1) NAME HISTORIC <sup>RAncocas</sup> Historic District	
AND/OR COMMON	
2 LOCATION CITY, TOWN RancocasVICINITY OF	COUNTY Burlington STATE New Jersey
3 PHOTO REFERENCE PHOTO CREDIT Mrs. Robert Wilkins NEGATIVE FILED AT photographer's Rancocas,NJ	DATE OF PHOTO Spring 1973
4. IDENTIFICATION DESCRIBE VIEW, DIRECTION, ETC. IF DISTRICT, GIVE BUI DINDEADERS RED	F THE NATIONAL REGISTER

Ezra Haines House, 104 Main Rancocas camera facing west, side of house


CONTRACTOR IN State and TRACE NAME and they say out one had not T - T -----in which a And in case of the local division in which the local division in t Station Inc. date the and so its the photos typedo 100 B the substant comments on ALL SOL WE WE WE O 1000 844 1000 section in section Allin Al other the local division in which the local division in which the local division in the in marine sugar of other Description of surgers and COLUMN TWO

- internet

and the second second second second

> UNITED STATES DEPARTMENT OF THE INTERIOR NATIONAL PARK SERVICE

### NATIONAL REGISTER OF HISTORIC PLACES PROPERTY PHOTOGRAPH FORM



#### SEE INSTRUCTIONS IN HOW TO COMPLETE NATIONAL REGISTER FORMS TYPE ALL ENTRIES ENCLOSE WITH PHOTOGRAPH

# 1 NAME


HISTORIC RAncocas Historic District

. 94	LOCATION CITY, TOWN Rancocas		_VICINITY OF	cc	Burlingt	on state Ne	ew Jersey
3.	PHOTO REFE	RENCE					
	PHOTO CREDIT Mrs. R	obert Wilkins		i	DATE OF PHOTO	Spring 1973	
	NEGATIVE FILED AT	photographer s,	Rancocas,NJ				
4	IDENTIFICAT	ION	PROPERTY OF	TIT	NATIONAL	DECISTED	
	DESCRIBE VIEW, DIRECTION	, ETC. IF DISTRICT, GIVE BU	ILDING NAME & STREET	# E Star	INTIDIAL	uraisher	
	Friends S camera fa	ebool , Bridge a cing northeast,	and Main, Rancoca front of buildin	as,NJ		25	



> UNITED STATES DEPARTMENT OF THE INTERIOR NATIONAL PARK SERVICE

### NATIONAL REGISTER OF HISTORIC PLACES PROPERTY PHOTOGRAPH FORM



#### SEE INSTRUCTIONS IN HOW TO COMPLETE NATIONAL REGISTER FORMS TYPE ALL ENTRIES ENCLOSE WITH PHOTOGRAPH

1	N	AN	ИE


HISTORIC Rancocas Historic District

2 LOCATION CITY, TOWN RAncocasVICINITY OF	<sub>COUNTY</sub> Burlington <sub>STATE</sub> New Jersey
3 PHOTO REFERENCE PHOTO CREDIT Mrs. Robert Wilkins NEGATIVE FILED ATPhotographer's Rancocas,NJ	DATE OF PHOTO Spring 1973
IDENTIFICATION DESCRIBE VIEW, DIRECTION, ETC. IF DISTRICT, GIVE BUILDING NAME & SHAFE Quaker Meeting House, Main St. Rancocas commera facing west, side of building	OF THE NATIONAL REGISTER



> UNITED STATES DEPARTMENT OF THE INTERIOR NATIONAL PARK SERVICE

## NATIONAL REGISTER OF HISTORIC PLACES PROPERTY PHOTOGRAPH FORM



#### SEE INSTRUCTIONS IN HOW TO COMPLETE NATIONAL REGISTER FORMS TYPE ALL ENTRIES ENCLOSE WITH PHOTOGRAPH

1	NAME			5	
	HISTORIC Ranco	cas Historic CV	illage		
	AND/OR COMMON			·····	
2	LOCATIO	N			
	CITY, TOWN	lancocas	VICINITY OF	COUNTY Burlington	STATE New Jersey
.3	PHOTO RI	EFERENCE			
	PHOTO CREDIT	Mrs. Robert Wi	lkins	DATE OF PHOTO Sprin	ng, 1973
	NEGATIVE FILED AT	3 Main St. Rancocas, N	•J•		
4	IDENTIFIC	CATION	PROPERTY	OF THE NATIONAL	DECIOTED
	DESCRIBE VIEW, DIR	ECTION, ETC. IF DISTRICT.	GIVE BUILDING NAME & STREET	UT THE MATIONAL	


Rancocas Fire Company

Main Street camera facing North



> UNITED STATES DEPARTMENT OF THE INTERIOR NATIONAL PARK SERVICE

### NATIONAL REGISTER OF HISTORIC PLACES PROPERTY PHOTOGRAPH FORM




#### SEE INSTRUCTIONS IN HOW TO COMPLETE NATIONAL REGISTER FORMS TYPE ALL ENTRIES ENCLOSE WITH PHOTOGRAPH

1	NAME				
	HISTORIC Rancocas Historic District				
	AND/OR COMMON				
2	LOCATION				
	CITY, TOWN Rancocas	COUNTY	Burlington	STATE NEW	Jersey
3	PHOTO REFERENCE				
	PHOTO CREDIT Mrs. Robert Wilkins	DATE O	FPHOTO Spring	1973 <sup>t v</sup>	
	NEGATIVE FILED AT photographer's, Rancocas, NJ				
4	IDENTIFICATION PROPERTY (	OF THE	MATIONAL	REGISTED	
)	DESCRIBE VIEW, DIRECTION, ETC. IF DISTRICT, GIVE BUILDING NAME & STREET			PHONON LIN	
	Henry Hallowell Leeds House, 45 E. MainSt.	Rancoca	as,NJ		29
	camera facing west, side of house				



> UNITED STATES DEPARTMENT OF THE INTERIOR NATIONAL PARK SERVICE

### NATIONAL REGISTER OF HISTORIC PLACES PROPERTY PHOTOGRAPH FORM



#### SEE INSTRUCTIONS IN HOW TO COMPLETE NATIONAL REGISTER FORMS TYPE ALL ENTRIES ENCLOSE WITH PHOTOGRAPH

1	N	AN	ИE


HISTORIC Rancocas Historic District

2 LOCATION CITY, TOWN RAncocasVICINITY OF	COUNTY	Burlington	STATE New	v Jersey
3. PHOTO REFERENCE	,			
PHOTO CREDIT Mrs. Robert Wilkins	DATE O	FPHOTO Sprin	ng 1973	
NEGATIVE FILED AT photographer's Rancocas, NJ		NATIONAL	REGISTER	
4 IDENTIFICATION PROPERTY OF	THE	NATIONAL	WEDIOTE	
DESCRIBE VIEW, DIRECTION, ETC. IF DISTRICT, GIVE BUILDING NAME & STREET			PHOTO NO.	
Public School(Grange HAll), Green ST. Rancoc camera facing west	as			34



UNITED STATES DEPARTMENT OF THE INTERIOR NATIONAL PARK SERVICE

# NATIONAL REGISTER OF HISTORIC PLACES PROPERTY PHOTOGRAPH FORM




#### SEE INSTRUCTIONS IN HOW TO COMPLETE NATIONAL REGISTER FORMS TYPE ALL ENTRIES ENCLOSE WITH PHOTOGRAPH

1	NAME	· · · · · · · · · · · · · · · · · · ·		
	HISTORIC Rancocas Historic District			
<u></u>	AND/OR COMMON			
2	LOCATION CITY, TOWN RancocasVICINITY	OF COUN	<sub>TY</sub> Burlington	<sub>STATE</sub> New Jersey
.3.	PHOTO REFERENCE PHOTO CREDIT Mrs. Robert Wilkins		re of PHOTO Sprin	ng 1973
	NEGATIVE FILED AT photographers, Rancoc			
4 3	IDENTIFICATION DESCRIBE VIEW, DIRECTION, ETC. IF DISTRICT, GIVE BUILDING N David Woolman HOuse, 200 Bridge camera facing west	PROPERTY OF ]	THE NATIONAL	HIREGISTER



> UNITED STATES DEPARTMENT OF THE INTERIOR NATIONAL PARK SERVICE

### NATIONAL REGISTER OF HISTORIC PLACES PROPERTY PHOTOGRAPH FORM



SEE INSTRUCTIONS IN HOW TO COMPLETE NATIONAL REGISTER FORMS TYPE ALL ENTRIES ENCLOSE WITH PHOTOGRAPH

### 1: NAME

HISTORIC


Rancocas Historic Village

AND/OR COMMON

	CITY, TOWN	Rancocas	COUNTY Burlington	STATE New Jersey
3.	<b>PHOTO RE</b>	EFERENCE		Sector of any star dis
	PHOTO CREDIT	Mrs. Robert Wilkins 3 Main St/	DATE OF PHOTO	Spring, 1973
	NEGATIVE FILED AT	Rancocas, New Jersey		

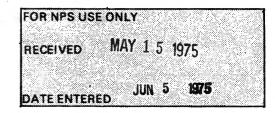
commercial building , Bridge St.

camera facing W



> UNITED STATES DEPARTMENT OF THE INTERIOR NATIONAL PARK SERVICE

### NATIONAL REGISTER OF HISTORIC PLACES PROPERTY PHOTOGRAPH FORM



#### SEE INSTRUCTIONS IN HOW TO COMPLETE NATIONAL REGISTER FORMS TYPE ALL ENTRIES ENCLOSE WITH PHOTOGRAPH

1	NAME HISTORIC		Histori	c District						
	AND/OR COM	IMON								
2	LOCA'	<b>FION</b> Ranco	cas	vic	CINITY OF	COUNT	<sub>y</sub> Bur	lington	STATENEW	Jersey
3	PHOTO CRED		RENCE Robert	Wilkins		DATE	ОГ РНОТС	) Sprin	ng 1973	
	NEGATIVE FIL		otogrpah	er's RAnco	cas,NJ					
4	DESCRIBE VI		ETC. IF DISTR	ICT, GIVE BUILD cksmith Sh				IAL RE	GISTER	44

camera facing northwest, front of building