


- 1.Gold Bug Park Hangtown's Gold Bug Park 2. Bedford Ave., Placerville, El Dorado County, Calif. 3. Photographer: Pat Cook 4. May 1984 5. City Hall, City of Placerville
- 5.City Hall, City of Placervi 6.Approach to Gold Bug Mine Facing south 7.Number: 1 of 37




1. Storage Shed (intrusion) Hangtown's Gold Bug Park 2. Bedford Ave., Placerville, El Dorado County, Calif. 3. Photographer: Pat Cook 4. May 1984 5. City Hall, City of Placerville 6.At entrance to Gold Bug Mine Facing west

7. Number: 2 of 37



1. Gold Bug Mine Hangtown's Gold Bug Park 2. Bedford Ave., Placerville, El Dorado County, Calif. 3. Photographer: Jim Mazzuchi 4,1978 5.3059 Cedar Ravine Placerville 6. Entrance to Gold Bug Mine Facing south 7. Number: 3 of 37



1. Gold Bug Mine Hangtown's Gold Bug Park 2. Bedford Ave., Placerville, El Dorado County, Calif. 3. Photographer: Jim Mazzuchi 4.1978 5.3059 Cedar Ravine Placerville 6. Interior of Gold Bug Mine Facing south 7. Number: 4 of 37




1.Gold Bug Mine Hangtown's Gold Bug Park 2. Bedford Ave., Placerville, El Dorado County, Calif. 3. Photographer: Pat Cook 4. May 1984 5. City Hall, Placerville 6.Origional excavation of Gold Bug Mine

Facing north
7.Number: 5 of 37




- 1.Priest Mine
 Hangtown's Gold Bug Park
 2.Bedford Ave., Placerville,
 El Donado County Calif
- El Dorado County, Calif. 3.Photographer: Pat Cook 4 May 1984
- 4. May 1984
 5. City Hall, Placerville
 6. Entrance to Priest Mine

Facing south
7.Number: 6 of 37




1.Excavation Hangtown's Gold Bug Park 2. Bedford Ave., Placerville, El Dorado County, Calif. 3. Photographer: Pat Cook 4. May 1984 5. City Hall, Placerville 6. Another mine opening 20' east of Priest Mine Facing east

7. Number: 7 of 37




1. Gold Bug and Priest Mines Hangtown's Gold Bug Park 2. Bedford Ave., Placerville, El Dorado County, Calif. 3. Photographer: Pat Cook 4. May 1984 5. City Hall, Placerville 6. Air shaft opening at top of hill above mines Facing north 7. Number: 8 of 37



1.Gold Bug and Priest Mines Hangtown's Gold Bug Park 2. Bedford Ave., Placerville, El Dorado County, Calif. 3. Photographer: Pat Cook 4. May 1984 5. City Hall, Placerville 6. Open troughing at top of hill above mines Facing north

7.Number: 9 of 37



1. Gold Bug and Priest Mines Hangtown's Gold Bug Park 2. Redford Ave., Placerville, El Dorado County, Calif. 3. Photographer: Pat Cook 4. May 1984 5. City Hall, Placerville 6. Air shaft opening at top of hill above mines Facing east 7. Number: 10 of 37



- 1. Gold Bug and Priest Mines Hangtown's Gold Bug Park 2. Bedford Ave., Placerville, El Dorado County, Calif. 3. Photographer: Pat Cook 4. May 1984 5. City Hall, Placerville 6. Open troughing at
- top of hill above mines Facing west 7.Number: 11 of 37




1. Gold Bug and Priest Mines Hangtown's Gold Bug Park 2. Bedford Ave., Placerville, El Dorado County, Calif. 3. Photographer: Pat Cook 4. May 1984 5. City Hall, Placerville 6. Open troughing at top of hill above mines

Facing north
7.Number: 12 of 37




1.8-Stamp Stamp Mill Bldg. Hangtown's Gold Bug Park 2. Bedford Ave., Placerville, El Dorado County, Calif. 3. Photographer: Conrad Montgomery 4.October 1983 5. City Hall, Placerville 6. South side of building Facing north 7. Number: 13 of 37



1.8-Stamp Stamp Mill Bldg. Hangtown's Gold Bug Park 2. Bedford Ave., Placerville, El Dorado County, Calif. 3.Photographer: Conrad Montgomery 4-October 1983 5. City Hall, Placerville 6. East side of building (printed backwards) Facing west

7. Number: 14 of 37




1.8-Stamp Stamp Mill Bldg. Hangtown's Gold Bug Park 2. Bedford Ave., Placerville, El Dorado County, Calif. 3. Photographer: Conrad Montgomery 4.October 1983 5. City Hall, Placerville 6. West side of building Facing west 7. Number: 15 of 37



1.8-Stamp Stamp Mill Bldg. Hangtown's Gold Bug Park 2. Bedford Ave., Placerville, El Dorado County, Calif. 3.Photographer: Conrad Montgomery 4.October 1983 5. City Hall, Placerville 6. Northwest side of building Facing south 7. Number: 16 of 37



1.8-Stamp Stamp Mill Bldg. Hangtown's Gold Bug Park 2. Bedford Ave., Placerville, El Dorado County, Calif. 3. Photographer: Conrad Montgomery 4.October 1983 5. City Hall, Placerville 6. Northeast side of building Facing south 7. Number: 17 of 37



1.8-Stamp Stamp Mill Bldg. Hangtown's Gold Bug Park 2. Bedford Ave., Placerville, El Dorado County, Calif. 3. Photographer: Jim Mazzuchi 4.1978 5.3059 Cedar Ravine Placerville

6.8-stamp stamp mill

Facing north

7. Number: 18 of 37




1. Dam and Holding Pond Hangtown's Gold Bug Park 2. Bedford Ave., Placerville, El Dorado County, Calif. 3. Photographer: Pat Cook 4. May 1984 5. City Hall, Placerville 6. Back of dam and holding pond Facing northwest

7. Number: 19 of 37



1. Dam and Holding Pond Hangtown's Gold Bug Park 2. Bedford Ave., Placerville, El Dorado County, Calif. 3. Photographer: Pat Cook 4. May 1984 5. City Hall, Placerville 6. Back of dam and holding pond Facing northwest 7. Number: 20 of 37




1. Dam and Holding Pond Hangtown's Gold Bug Park 2. Bedford Ave., Placerville, El Dorado County, Calif. 3. Photographer: Pat Cook 4. May 1984 5. City Hall, Placerville 6. Front of dam and holding pond

Facing southeast 7. Number: 21 of 37



- Dam and Holding Pond Hangtown's Gold Bug Park
 Bedford Ave., Placerville, El Dorado County, Calif.
 Photographer: Pat Cook
- 5. Photographer: Pat Cook4. May 19845. City Hall, Placerville6. Front of dam and holding pond

6.Front of dam and holding pond Showing stream and picnic area Facing southeast 7.Number: 22 of 37



1. Dam and Holding Pond Hangtown's Gold Bug Park 2. Bedford Ave., Placerville, El Dorado County, Calif. 3. Photographer: Pat Cook 4. May 1984 5. City Hall, Placerville 6. Front of dam and holding pond Showing picnic area

Facing northeast 7.Number: 23 of 37



1. Big Canon Creek Hangtown's Gold Bug Park 2. Bedford Ave., Placerville, El Dorado County, Calif. 3. Photographer: Pat Cook 4. May 1984 5. City Hall, Placerville 6.Stream bed upstread from pond Facing east 7. Number: 24 of 37



1.Big Canon Creek Hangtown's Gold Bug Park 2. Bedford Ave., Placerville, El Dorado County, Calif. 3. Photographer: Pat Cook 4. May 1984 5. City Hall, Placerville 6. Farther upstream showing comfort station (instrusion) Facing east

7. Number: 25 of 37



1.01d White House Hangtown's Gold Bug Park 2. Bedford Ave., Placerville, El Dorado County, Calif. 3. Photographer: Pat Cook 4. Mau 1984 5. City Hall, Placerville 6. South elevation of house

Facing north
7.Number: 26 of 37



1.01d White House Hangtown's Gold Bug Park 2. Bedford Ave., Placerville, El Dorado County, Calif. 3. Photographer: Pat Cook 4. May 1984 5. City Hall, Placerville 6. West elevation of house

Facing east 7. Number: 27 of 37



1. Metal Storage Garage Hangtown's Gold Bug Park 2. Bedford Ave., Placerville, El Dorado County, Calif. 3. Photographer: Pat Cook 4. May 1984 5. City Hall, Placerville 6. West elevation of garage Facing east

7. Number: 28 of 37



1.General Park View Hangtown's Gold Bug Park 2. Bedford Ave., Placerville, El Dorado County, Calif. 3. Photographer: Pat Cook 4. May 1984 5. City Hall, Placerville 6. View from trail above Gold Bug Park, showing picnic below dam

Facing north
7.Number: 29 of 37



1. General Park View Hangtown's Gold Bug Park 2. Bedford Ave., Placerville, El Dorado County, Calif. 3. Photographer: Pat Cook 4. May 1984 5. City Hall, Placerville 6. View of upper meadow, south west side of park Facing south 7. Number: 30 of 37



1.Other mining excavation Hangtown's Gold Bug Park 2. Bedford Ave., Placerville, El Dorado County, Calif. 3. Photographer: Pat Cook 4. May 1984 5. City Hall, Placerville 6. One of many types of mining areas in park Facing north

7. Number: 31 of 37




1.Other mining excavation Hangtown's Gold Bug Park 2. Bedford Ave., Placerville, El Dorado County, Calif. 3. Photographer: Pat Cook 4. May 1984 5. City Hall, Placerville 6. One of many types of mining areas in park Facing north

7. Number: 32 of 37



1. Other mining excavation Hangtown's Gold Bug Park 2.Bedford Ave., Placerville, El Dorado County, Calif. 3. Photographer: Pat Cook 4. May 1984 5. City Hall, Placerville 6. One of many types of mining areas in park Facing north 7. Number: 33 of 37



1.Other mining excavation Hangtown's Gold Bug Park 2. Bedford Ave., Placerville, El Dorado County, Calif. 3. Photographer: Pat Cook 4 May 1984 5. City Hall, Placerville 6. One of many types of mining areas in park Facing north 7. Number: 34 of 37



1. Silver Pine Mine Hangtown's Gold Bug Park 2. Bedford Ave., Placerville, El Dorado County, Calif. 3. Photographer: Pat Cook 4. May 1984 5. City Hall, Placerville 6. Entrance to Silver Pine Mine behind stamp mill showing rail Facing north 7. Number: 35 of 37



1. Silver Pine Mine Hangtown's Gold Bug Park 2. Bedford Ave., Placerville, El Dorado County, Calif. 3. Photographer: Pat Cook 4. May 1984 5. City Hall, Placerville 6. Entrance to Silver Pine Mine behind stamp mill, farther back Facing north 7. Number: 36 of 37



1-Silver Pine Mine Hangtown's Gold Bug Park 2. Bedford Ave., Placerville, El Dorado County, Calif. 3. Photographer: Pat Cook 4. May 1984 5. City Hall, Placerville 6. Entrance to Silver Pine Mine behind stamp mill, farther back Facing north 7.Number: 37