# United States Department of the Interior National Park Service

# National Register of Historic Places Registration Form

This form is for use in nominating or requesting determinations for individual properties and districts. See instructions in How to Complete the National Register of Historic Places Registration Form (National Register Bulletin 16A). Complete each item by marking "x" in the appropriate box or by entering the information requested. If an item does not apply to the property being documented, enter "N/A" for "not applicable." For functions, architectural classification, materials, and areas of significance, enter only categories and subcategories from the instructions. Place additional entries and narrative items on continuation sheets (NPS Form 10-900a). Use a typewriter, word processor, or computer, to complete all items.

1. Name of Property		
historic name Bell Ford Post Patented	d Diagonal "Combination Bridge"	1
other names/site number Bell Ford Covere	ed Bridge	071-581-30009
2. Location		
street & number SR 258 1.5 miles West jui	nction SR 258 and Community Drive	N/A not for publication
city or town	·	√ vicinity
Seymoul	county Jackson code	
3. State/Federal Agency Certification		
□ meets □ does not meet the National Register crite     □ nationally □ statewide □ locally. (□ See con     □ Signature of certifying official/Title     □ Indiana Department of Natural Register crite     □ State or Federal agency and bureau  In my opinion, the property □ meets □ does not me comments.)	Date	
Signature of certifying official/Title	Date	
State or Federal agency and bureau		
4. National Park Service Certification		
I hereby certify that the property is:  entered in the National Register.	Signature of the Keeper	Date of Action
<ul><li>See continuation sheet.</li><li>determined eligible for the</li></ul>	Tamue Apams	3/23/003
National Register		
See continuation sheet.		
<ul><li>determined not eligible for the National Register</li></ul>		
removed from the National Register other, (explain:)		

Bell Ford Post Patented Diagonal "Combination Bridge" Name of Property		Jackson IN County and State		
5. Classification				
Ownership of Property Check as many boxes as apply)	Category of Property (Check only one box)	Number of Resources within Property (Do not include previously listed resources in the count Contributing Noncontributing		
☐ private ⊠ public-local	☐ building ☐ district	0	Noncontributing 0	buildings
public-State	site			
public-Federal	⊠ structure ☐ object	01	0	sites
	andscape	0	0	structures
			0	objects
		1	0	Total
Name of related multiple property listing (Enter "N/A" if property is not part of a multiple property listing.)		Number of contributing resources previously listed in the National Register		
N/	Ά	N/A		
6. Function or Use	·			
Historic Functions (Enter categories from instructions)		Current Functions (Enter categories from instru	uctions)	
TRANSPORTATION: Road-Related		WORK IN PROGRESS		
7. Description				
Architectural Classificat (Enter categories from instruction		Materials (Enter categories from instructions)		
OTHER:	Combination Truss	foundation	STONE: Lir	nestone
		walls	WOOD: Wea	therboard
		roof	WOOD: S	Shake
		other	METAL:	iron
			WOOD:	

**Narrative Description** 

(Describe the historic and current condition of the property on one or more continuation sheets.)

Bell Ford	d Post Patented Diagonal	JacksonIN
lame of F	Property	County and State
8. Sta	atement of Significance	
(Mark "	cable National Register Criteria x" in one or more boxes for the criteria qualifying the property ional Register listing.)	Areas of Significance (Enter categories from instructions)
ΣA	Property is associated with events that have made a significant contribution to the broad patterns of our history.	ENGINEERING TRANSPORTATION
□В	Property is associated with the lives of persons significant in our past.	
⊠C	Property embodies the distinctive characteristics of a type, period, or method of construction or represents the work of a master, or possesses high artistic values, or represents a significant and distinguishable entity whose components lack individual distinction.	Period of Significance 1868
□ D	Property has yielded, or is likely to yield, information important in prehistory or history.	Significant Dates
Criter	ia Considerations	c.1885
(Mark "x	in all the boxes that apply.)  Property is:	
_ A	owned by a religious institution or used for religious purposes.	Significant Person (Complete if Criterion B is marked above)
□В	removed from its original location.	N/A
С	a birthplace or grave.	Cultural Affiliation
□ D	a cemetery.	N/A
E	a reconstructed building, object, or structure.	
□ F	a commemorative property.	
G	less than 50 years of age or achieved significance within the past 50 years.	Architect/Builder Blish, John (engineer) Pattison, Robert (builder)
	tive Statement of Significance the significance of the property on one or more continuation sheets.)	Hull, W. H. (designer)
9. Maj	or Bibliographic References	
Biblio	graphy	
(Cite the	e books, articles, and other sources used in preparing this form ous documentation on file (NPS):	
	liminary determination of individual listing (36	Primary location of additional data:  State Historic Preservation Office
ČFF	R 67) has been requested	_
pre	viously listed in the National Register	Other State agency
	viously determined eligible by the National gister	☐ Federal agency
des	signated a National Historic Landmark	☐ Local government
☐ rec #	orded by Historic American Buildings Survey	☐ University  ☑ Other
	orded by Historic American Engineering	
Re	cord #IN-46	, ,
		Jackson County Parks and Recreation Department

Bell Ford Post Patented Diagonal

Bell Ford Post Patented Diagonal Name of Property	Jackson IN County and State			
10. Geographical Data				
Acreage of Property  UTM References (Place additional UTM references on a continuation sheet)  1	Zone Easting  See continuation sheet	Northing		
Verbal Boundary Description (Describe the boundaries of the property on a continuation sheet.)  Boundary Justification (Explain why the boundaries were selected on a continuation sheet.)				
11. Form Prepared By				
name/title Barker Engineering; Fleeta K. Arthur, Angie R. k	Krieger and Dr. Loren No	bblitt		
organization Jackson County Park and Recreation Board	date	05-01-00		
street & number 6594 West State Road 58	telephone	812-497-2424		
city or town Brownstown	state IN	zip code 47220		
Additional Documentation Submit the following items with the completed form:				
Continuation Sheets				
Maps A USGS map (7.5 or 15 minute series) indicating the pro A Sketch map for historic districts and properties having	•	s resources.		
Photographs				
Representative black and white photographs of the proj	perty.			
Additional items (Check with the SHPO or FPO for any additional items)				
Property Owner (Complete this item at the request of SHPO or FPO.)				
name Jackson County Commissioners	·			
street & number Brownstown Courthouse	telephone	812/ 358-6121		
city or town Brownstown	state IN	zip code 47220		

Bell Ford Post Patented Diagonal

Paperwork Reduction Act Statement: This information is being collected for applications to the National Register of Historic Places to nominate properties for listing or determine eligibility for listing, to list properties and to amend existing listings. Response to this request is required to obtain a benefit in accordance with the National Historic Preservation Act, as amended (16 U.S.C. 470 et seq.).

Estimated Burden Statement: Public reporting burden for this form is estimated to average 18.1 hours per response including time for reviewing instructions, gathering and maintaining data, and completing and reviewing the form. Direct comments regarding this burden estimate or any aspect of this form to the Chief, Administrative Services Division, National Park Service, P.O. Box 37127, Washington, DC 20013-7127; and the Office of Management and Budget, Paperwork Reductions Projects (1024-0018), Washington, DC 20503.

United States Department of Interior National Park Service

National Register of Historic Places Continuation Sheet

Section 7 Page 1

Bell Ford Post Patented Diagonal "Combination Bridge", Jackson County, Indiana

#### **Narrative Description**

The Bell Ford Covered Bridge is located over the East Fork of the White River in rural Jackson County, about 20 feet above ordinary water level. This highway bridge connected Hamilton Township to Jackson Township on the Seymour and Cortland road, which eventually became State Road 258. The bridge is located in an agricultural area with few parcels less than .8 acre. It includes one abutment and two piers. There are two 160'0 spans (c-c of bearings). The West span blew down in 1999 during a freak windstorm. Most of the west span components have been saved. The East span remains in place. There are no nearby buildings. Upriver, within sight are piers from an abandoned railroad bridge. Down river 125 feet from Bell Ford is an 1969 concrete and steel bridge structure, which now carries SR 258. There is a DNR boat ramp to White River between the bridges with drainage and erosion control measures.

The Bell Ford Bridge is a parallel-chord, nineteenth century, two lane, two span through truss. The bridge's superstructure consists of wood, wrought iron eyebars and rods, and cast iron joint blocks. The wooden components consist of an oak deck, white pine upper chords and white pine kingposts. White pine, probably from New York, was utilized because of scientific theory, ease of construction and availability. The substructure consists of locally quarried limestone for two piers and one abutment placed upon oak grillage sunk in the riverbed, and surrounded with stone rip rap.

This bridge is a covered Post Patented Diagonal "Combination" Bridge with shake roof and yellow popular siding. The siding does not protect the lower chord members. There is a 2-foot gap between the siding and roof that allows light to filter into the bridge. At the center pier an opening thru siding exists on the North side to allow access to the center pier from the bridge. The Post truss is characterized as comprising wrought iron tension diagonals and non-vertical compression struts inclined towards midspan. In this "combination" truss all compression members are made from timber and all tension members are made from wrought iron.

The wooden struts of Bell Ford have an angle of about 19 degrees from vertical. The bridge length was 325 feet. Each span consists of fifteen I0-foot panels plus a half-length panel at each end for total span length of I60 feet from bearing to bearing. The oak deck width is I6 feet 2 inches wide, and 325 feet long. Vertical clearance is I3 feet. Construction depth will be 431 feet when rehabilitated including roadway approach.

A major alteration to this bridge is the gabled, shingled wooden roof and siding. When first built the top chords were individually covered with open sides. This is indicated by the original I868 contract that state's "the top chords to be covered", and by a newspaper account eight years later noting two bridges in Jackson County, one being "the Bell Ford Bridge was not covered." However, the top chords extended I8 inches past the end post at each corner of the bridge. When "enclosed" c. I885, the roof was extended to the end of the top chords, while the siding stopped at the portal posts.

Seymour Weekly Times, "Cover the Bridges", July 8, 1876, Col. 3, p. 1.

NPS Form I0-900 OMB No. 1024-0018

Rev. I0-90)

United States Department of Interior National Park Service

National Register of Historic Places Continuation Sheet

Section 7 Page 2

Bell Ford Post Patented Diagonal "Combination Bridge", Jackson County, Indiana

#### **Narrative Description**

The east pier of the Bell Ford Bridge is lacking the cutwater present on the center pier. Pier damage was reported in newspaper accounts in I893 and I9I3 but the exact damage and repair in both cases was not recorded. The original contract specifications indicated both piers were identical.

The bridge was constructed in I868. It was one of the first Post Patented "Combination" bridges built after the issuance of two bridge patents to Andrew J. Post. The September 1, I868, patent no. 8I, 8I7. (Exhibit B) improvement in wooden bridges by Andrew J. Post is almost identical to the Bell Ford Post Diagonal "combination" design. This patented design is patterned after the I863 iron bridge patent of Andrew's father, Simeon S. Post (Exhibit A) Andrew's patent specifies the wooden kingpost be rounded at the lower chord ends alleviating compression destruction of the wooden "vertical" timbers. This patent element is absent in the Bell Ford Bridge. Bell Ford has double portal members connected by H. M. Claflen's I865 (Exhibit E) patent for improved mode of splicing timbers at the portals of each span. The top chord, panel posts, and lower chord arrangement of Bell Ford is identical to the original patented design of Andrew J. Post. (Exhibit B) The inclined kingposts were not present in the I863 patent but the cast iron joint block and lower chord design arrangement appear identical to Bell Ford.

Bell Ford uses wrought iron eyebars for the lower chords, similar to an all-metal, pin connected truss. But in the one and a half panels at each end, Bell Ford possesses unique lower chords consisting of wrought iron straps on each side of a cast iron compression joint block. The abutment end is pinned to the portal struts. Each lower chord consists of four wrought iron eyebars in each panel, except near the ends of each span, where two eyebars per panel suffice.

Numerous replacement floors have been recorded. Reported bridge closings in I895 and I897 were due to structural approach repairs. Pictures indicate that some wooden "verticals" were reinforced during the Indiana Highway Commission's stewardship. It was closed due to structural bridge damage September 8, I967 and reopened November 1967 when two (2) sixteen inch wooden floor beams were replaced in junction with wooden wedges for structural support. It remained open from November 15, I967 until it was bypassed in I969. Mr. Robert Harrell, a former Seymour district IHC supervisor indicated no major alterations had been made to the bridge structure during Indiana Highway Commission's possession. The bridge was replaced due to its narrowness for modern traffic and the 3-ton load limit.

Repairs to siding and roof in the I980's by Jackson County Park and Recreation Board and application of turnbuckles in I998 helped preserve the remaining span. The park board has maintained the bridge as a historic transportation structure for pedestrian traffic since its return to the county. After the windstorm, the collapsed span was salvaged and iron repair of this span is presently nearing completion under the National Historic Covered Bridge Grant. Wood repair, partial replacement, and replacement of wooden members will follow when rehabilitation construction occurs. The standing span has a bow in the lower chord, which has to be repaired. Wooden "verticals' will be inspected for structural damage from age and repaired. Structural repair will include more lateral bracing, roof replacement, and replacement of hanger bolts and replacement of lower chord lateral bracing. Reconstruction of roadway approaches for vehicular traffic is planned.

United States Department of Interior National Park Service

### National Register of Historic Places Continuation Sheet

#### Section 8 Page 3

Bell Ford Post Patented Diagonal "Combination" Bridge, Jackson County, Indiana

#### **Narrative Description**

Ninety percent of the remaining timber will remain, except for lower end repair on the East span. All tension rods will be used and approximately 90% of the iron tension eyebars will be used. Floorbeams, stringers, & deck boards will be replaced. All of the cast iron connection joint blocks will be reused. Twenty-five percent of the original timbers will be repaired and reused on the West span. Ninety-five percent of the tension rods are repaired and will be reused. A portion of the eyebars will be used which meets the test load requirement. All of the cast iron joint blocks will be reused. All floorbeams, stringers, and deck boards will be replaced. Additional documentation will be submitted upon completion of the restoration of the collapsed East span of the Bell Ford Bridge.

The Park board will rehabilitate the bridge when we meet our required TE match to preserve the "combination" bridge as a historic structure and more importantly restore the bridge for light vehicular traffic. Future plans include a recreational site consisting of a grass/stone amphitheater, landscaping, and primitive restroom facilities for all recreational visitors. We will be seeking financial assistance from Indiana Department of Natural Resources for this site.

#### Statement of Significance

The Bell Ford Bridge Post Patented Diagonal "combination" bridge is being nominated to National Register of Historic Places under criterion C. Nationally significant, this bridge is the best representation of the American engineering "combination" bridge form as all tension members are metal while all compression members are wood. This bridge is the only remaining "combination" Post truss, and one of four Post trusses of any type of construction in the United States. Historically important, Bell Ford was the first fixed transportation structure that provided access across the East Fork of White River in Jackson County. It connected Hamilton Township and Jackson Township in the county. The bridge was officially opened January 1869 according to original company records, Commissioners' Record and newspaper accounts. Animal and vehicular transportation continued for about a century through this long span through truss bridge until 1970. It has continued as a historical structure with pedestrian access until 1999. The bridge is currently closed due to unsafe conditions. However, the one standing span of the bridge still represents a rare, transitional form of bridge building. The West collapsed span will retain its structural characteristics when rehabilitated.

Early settlement of Jackson County, established by territorial legislature in I815, was between the forks of White River and the Muscatatack River. To export agricultural products from Hamilton Township, a bridge to Seymour was necessary. The opening of the Ohio and Mississippi Railroad at the newly created village of Seymour, in I854; intersected with the Jeffersonville and Indianapolis Railroad created both a North and South transportation route, and an East and West transportation route. There are twelve bridges, which cross White River in Jackson County today, illustrating the division, which this river created in the development of the county. By I887, six of eight long span county bridges bordered Hamilton Township, illustrating the importance of this agricultural area to the development of the county. A good road is a necessity for any agricultural society.

An old farmer recalled, "farmers west of White River had to feed their produce into stock principally hogs because they could

NPS Form 10-900 (Rev. 10-90) OMB No. 1024-0018

United States Department of Interior National Park Service

### National Register of Historic Places Continuation Sheet

### Section 8 Page 4

Bell Ford Post Patented Diagonal "Combination" Bridge, Jackson County, Indiana

#### Statement of Significance

not afford to "wagon it to market". We then had to cross the river on ferryboats when not fordable, and the condition of the roads seldom admitted more than fifteen to twenty-five bushels of corn or wheat for a two-horse load. The ferry fees would cost forty cents for the round trip." <sup>2</sup> The bridge toll like the ferry fees depended upon the traveler's mode of transportation and was established by the county commissioners each year.

Bell Ford is significant in the context of mid-nineteenth economic growth in Seymour, Indiana. Seymour was platted in I852, late in the history of Jackson County. The town's development is directly linked to the construction of the Ohio & Mississippi Railroad. The prosperity of the city developed around the O & M machine shop, the mill, and the O & M railroad; which junctioned with the J, & I (J, M, I) railroad at Seymour. The O & M rail line was projected and located to link with all mill sites along the route to export agricultural products from the White River Valley and Wabash River Valley in Indiana. Heretofore, agricultural products had been left to waste due to an inadequate transportation infrastructure to available markets.

The Bell Ford Bridge derives its name from an early Hamilton Township settler and one of the first resident ministers in Hamilton Township who resided near a slate bottom ford half-mile (1/2) downstream from the Bell Ford Bridge. Early settlers crossed at this river ford by swimming, riding and finally by "ferryboat in I858" upon Meedy W. Shield's property on the east bank and Samuel Fearn's property on the west bank." On White River. The Seymour Bridge Company was authorized by commissioners to construct the White River Bridge July 7, I868. The Bell Ford Bridge "contract was signed July 23, I868 by the company and Robert Pattison for a Post's Patent Diagonal Combination Bridge."

Statewide, Bell Ford is one of ninety-one (91) remaining Indiana covered bridges. It was "enclosed" c. 1885 by the Seymour, Cortland and Freetown toll road company that provided maintenance for the bridge until I896 when it was returned to the county. Bell Ford became a transportation structure for the Indiana Highway Commission from "October, 1934" sa part of SR. 258 until it was returned to Jackson County Commissioners' in 1970. It was one of three; documented Indiana highway "Post" bridge structures manufactured by McNairy, Claflen & Co. of Cleveland, Ohio for Indiana highways. It is the one of two identified Post "combination" structure built in Indiana. Furthermore, it is one of ten documented "Post" trusses manufactured by the above company for Indiana railroads and highways. (Exhibit D) Due to pictorial information and preliminary research the Indiana railroad structures were primarily iron; although one "combination" structure existed at Aurora for the Ohio and Mississippi Railroad. Three of the O & M railroad structures were presumably built under the supervision of the Bell Ford contractor, Robert Pattison, O & M road master/contractor between 1868-1871.

It is the "only extant Post patented diagonal "combination" bridge in the United States representing the nineteenth century transitional engineering period between I840-I896. Today, there are only three iron extant Post trusses in the United States:"

<sup>&</sup>lt;sup>2</sup> Seymour Daily Democrat, "Then and Now", September 14, I886, Col. 3, p. 3.

<sup>&</sup>lt;sup>3</sup> Jackson County Commissioners' Records, May 22, 1858, p. 34 and June 10, 1858, p. 140.

Original contract of Seymour Bridge Company dated July 23, 1868.

<sup>&</sup>lt;sup>5</sup> Brownstown Banner, "Another County Road in State Highway System", October 31, 1934, Col. 2, p. 1.

NPS Form I0-900 (Rev. 10-90)

United States Department of Interior National Park Service

# National Register of Historic Places Continuation Sheet

### Section 8 Page 5

Bell Ford Post Patented Diagonal "Combination" Bridge, Jackson County, Indiana

#### Statement of Significance

the Atherton (I870, Massachusetts), the Ponakin (I871 Lancaster vicinity Massachusetts), and the Falling Rock (I872 Licking County, Ohio)." <sup>6</sup> Richard Sanders Allen has identified several highway Post trusses constructed after Bell Ford. One "iron highway structure was built in I867-I868 at Wheeling, West Virginia by the McNairy, Claflen & Co." <sup>7</sup> Many "Post" trusses were built upon the Erie railroad and some for the following identified railroad lines: Harlem Railroad, New York Central, Chicago & Alton, Chicago & Northwestern, "Lake Shore and Michigan, and Southern Railroad," <sup>8</sup> Ohio and Mississippi Railroad, Indianapolis and St. Louis Railroad, Mobile and Montgomery Railroad, Kansas, Atchison, and Santa Fe Railroad and the Union Pacific Railroad. The latter two rail lines recorded the longest iron Post Patent bridges constructed in the United States and presumably all rail structures are extinct in the United States, although there may be existing structures in Latin America and South America.

The Post" combination" bridge was built as through trusses, open deck, and trestle. Highway structures included the pony truss as exemplified by the Licking County, Ohio Bridge. One of the more interesting "combination" Post truss designs was the "1873 Baring Cross Post Truss bridge built across the Arkansas River" connecting Little Rock and Argenta, Arkansas. This was a deck wagon and through truss railroad bridge with a pivot span. The deck wagon roadway passed atop the top chords of the railroad bridge. The longest identified highway Post "combination" truss was over the "Connecticut River at Holyoke, Massachusetts spanning the river for I600 feet." Reportedly, the Post "combination" truss was constructed "out West" more frequently than in the East in the I870"s. Other identified "combination" Post designs were built at "Devil's Gate and Bear River both for the Union Pacific Railroad," New York & Midland Railroad I870-I872," Central Pacific Railroad over Long Ravine in California," Mobile bridge in Alabama for Mobile and Montgomery Railroad.

<sup>&</sup>lt;sup>6</sup> Letter from Eric Delony to Carter Keith 1995.

<sup>&</sup>lt;sup>7</sup> Letter of Cleveland Bridge and Car Works dated February 1, l868 from Richard Howe Papers, OHS, Box 4, folder 4. Courtesy of David A. Simmons.

Berg, Walter G. Ed. <u>American Railway Bridges & Buildings.</u> Official reports: <u>Association Railroad Superintendents, Bridges and Buildings.</u> 1898, p. 188.
Allen, Richard S. "Simeon S. Post's Patent Truss Bridges", <u>The North Jersey Highlander.</u> Ringwood: North Jersey Highlands Historical Society, 1995, p.

<sup>21.

10</sup> The Paterson Daily Press, "The iron Bridge Business," November 29, I870, Col. 3, p. 3. HAER No. MA-18, 1986, pp. 9-10. Courtesy of Lola Bennett, NPS. HAER documenter for Bell Ford Bridge verified that the Holyoke, Mass. Bridge was constructed.

<sup>&</sup>lt;sup>11</sup> Business papers of L. B. Boomer dated March 1869, Levi O. Leonard papers. Box 5. Courtesy of University of Iowa Libraries Special Collections of Iowa City, Iowa. Further investigations into these papers regarding the Omaha Post truss bridge are available. Other investigations into the UP division records should identify other Post trusses.

Post, Andrew J., "Criticism upon Bridge Designs," American Railway Times, June 1, 1872, p. 170.

<sup>&</sup>lt;sup>13</sup> Savage Photo-Central Pacific Railway-California-Long Ravine, No date.

<sup>&</sup>lt;sup>14</sup> The American Railway Times, from the "Mobile Register" entitled "The Mobile and Montgomery Bridges", March 16, 1872, p. 81.

<sup>&</sup>lt;sup>15</sup> Miller, Terry "Bell's Ford and the Post Truss," Indiana Covered Bridge Society, <u>Covered Bridge Topics</u> 1968 Photo by George Ball, 1870. Courtesy Colorado Highway Department.

<sup>&</sup>lt;sup>15</sup> Masteri, Arthur H. The History of Cohoes, New York from its earliest settlement to the present. P. 211.

NPS Form 10-900 (Rev. 10-90)

United States Department of Interior National Park Service

## National Register of Historic Places Continuation Sheet

Section 8 Page 6

Bell Ford Post Patented Diagonal "Combination" Bridge, Jackson County, Indiana

#### **Statement of Significance**

Simeon S. Post began his career with Vermont's leading civil engineer, John Johnson; soon associating with Johnson's son Edwin Ferry Johnson in the construction of the Auburn & Syracuse Railroad. Subsequently, both were employed with the New York & Erie Railroad. The development of the Post truss evolved from the practical experience, which Post received through this relationship as chief engineer of transportation probably traceable to the Rider iron bridge disaster. He left the NY & E for the O & M and served as the chief engineer and superintendent actually operating the "first excursion train to Seymour June 29, I854."

OMB No. 1024-0018

He returned east about February I856 and engaged in railroad construction projects associated with the Erie Railroad until I859. In I859, Simeon and his sons, Andrew J. Post and Levi W. Post established a civil engineering firm specializing in iron bridge building at Jersey City, New Jersey concentrating on iron bridge building. Andrew J. Post was trained as a machinist but apprenticed with his father adopting a civil engineering career. He continued with his father until Simeon's death. Andrew continued bridge engineering with the Watson Manufacturing Company of Paterson, New Jersey from I873-I877. He embarked upon structural engineering for fireproof buildings establishing the firm of Post and McCord of Greenpoint, New York until his death in I897. He also continued licensing the Post truss in association with Grant Wilkins of the Atlanta Bridge Works of Atlanta, Georgia through the I880's.

Simeon S. Post patented his iron bridge in I863. This design was for cast iron joint boxes for iron bridges. Reportedly, the first iron bridge was built upon the Newburgh branch of the New York and Erie Railroad at South Washingtonville, New York in I865. According to Theodore Cooper, an Erie superintendent in late nineteenth century, this bridge had upright "verticals".

At the conclusion of the Civil War, the Posts', Simeon and Andrew J., Simeon's son established the Atlantic Bridge Works firm in 1866 in New York City with D. C. McCallum, Andra Anderson (McCallum's aide-de-camp). William S. Smith was a western agent at L. B. Boomer's Chicago, Illinois bridge building company. This firm had advertised both an iron and combination Post bridge design promoting both L. B. Boomer and McNairy, Claflen & Co. as licensees of the Post truss. Subsequently, L. B. Boomer did complete the first iron Post patented diagonal bridge "out West" over the Kankakee River at Wilmington, Illinois for the Chicago and Alton Railroad." "McNairy, Claflen & Co. of Cleveland, Ohio provided the components for this bridge to L. B. Boomer." McNairy, Claflen & Co. were successors of Thatcher-Burt bridge company-a successful Ohio bridge building firm of Howe trusses (I851) for highways and railways which they continued to build.

On February, I868, McNairy, Claflen and Co. issued an advertising letter promoting an "Improved" Post truss. On May I868, the American Railway Times reported that "S. S. Post's "Improved" combination bridge was tested somewhere around Chicago, Illinois which gave satisfaction." <sup>20</sup> Afterward, on September 1, I868 Patent No. 81,817 Andrew J. Post was issued a patent for an improvement to wooden bridges. This patent is a configuration of Simeon's earlier lower iron chord and a

<sup>17</sup> Vincennes Gazette, August 5, 1854, via Cincinnati Daily Gazette, July 30, 11854 "Excursion on the Ohio and Mississippi Railroad to Seymour", p. unknown.

<sup>&</sup>lt;sup>18</sup> The American Railway Times, "Iron Bridge over the Kankakee River", January 18, I868. p. 23.

Letter of Cleveland Bridge and Car Works dated February 1, l868 from Richard Howe Papers, OHS Box 4, folder 4. Courtesy of David A. Simmons.

The American Railway Times, "Post's Combination Bridge," May I6, l868, p. 158.

NPS 10-900 Rev. 10-90) OMB No. 1024-0018

United States Department of Interior National Park Service

# National Register of Historic Places Continuation Sheet

#### Section 8 Page 7

Bell Ford Post Patented Diagonal "Combination" Bridge, Jackson County, Indiana

#### **Statement of Significance**

wooden upper chord clearly a "combination" bridge design. (Exhibit B)

This patented bridge truss illustrates "the innovations of early Americans, never formally trained as engineers yet contributed to American engineering advancements..." <sup>21</sup> Prior to I845, "wooden and iron bridges were built in the same manner as the ancient Roman bridges, in accordance with empirical rules, by practical men who had to depend upon their own resources and natural instincts, experimenting with (different) models and profiting by previous failures. Practice always preceded the science..." <sup>22</sup> "Simeon S. Post's patented design incorporated the modular arrangements of iron rods and struts. Like other (successful) patents, this was an improvement of art. Post's arrangements of the components allowed for expansion and contraction of iron so that traffic and temperature changes would not produce injurious effects upon the structure, and in this manner obliterate such bridges."

Bell Ford is representative of a later, more scientific era of bridge design. It illustrates the application of nineteenth century scientific engineering theory to bridge design. Referring to a collapsed Post "combination" bridge upon the New Jersey and Midland Railroad, Andrew J. Post, the patentee states "white pine was used in dimensions of Squire Whipple."

Bell Ford was one of four documented "combination" highway bridges built in Jackson County, but was the first long span built over White River and the only surviving "combination". J. J. Daniels built a wooden Howe truss at Ewing in 1869. The following year another iron "combination" bridge was built over White River at Rockford by D. H. & C. Morrison of Dayton, Ohio; another well-known nineteenth century Ohio bridge building firm. The fourth structure was built in 1883 in Salt Creek by Indianapolis Bridge Company. Bell Ford was the County Commissioners first authorized bridge project across White River. The Indiana General assembly restricted bridges on the river, beginning in 1819, until the railroads reached Indiana.

The transitional period of American bridge engineering began with the introduction of iron rods for upright members in the Howe truss and continued until the introduction of the steel bridge in the I890's. According to Edwards the "combination" bridge was American technological advancement necessary bridge engineering. "Seven patents were issued by the U. S. Patent Office for "combination" bridges." <sup>25</sup> Bell Ford represents this transitional period as the best extant "combination" example of the nineteenth century. Due to its rare patented design and the best representation of the "combination" form Bell Ford is nationally significant. Bell Ford is an extant transitional model of nineteenth century American civil engineers who contributed to America's transportation system utilizing the most economical creation they could devise for the period. Technological advances drove patent bridge designers.

Petroski, Henry, Engineers of Dreams-Great Bridge Builders and the Spanning of America, New York: Alfred A. Knopf, 1995, pp. 22-65.

<sup>&</sup>lt;sup>22</sup> Cooper, Theodore, "American Railroad Bridges," <u>American Wooden Bridges,</u> New York: ASCE Publication, I980, p. 5.

<sup>&</sup>lt;sup>23</sup> Petroski, Henry, Engineers of Dreams-Great Bridge Builders and the Spanning of America, New York: Alfred A. Knopf, 1995, pp. 22-65.

Post, Andrew J. "Criticism Upon Bridge Designs," American Railway Times, New York: Haven, June 1, 1872, p. 170.

Edwards, Llewellyn, "The Evolution of Early American Bridges," American Wooden Bridges, New York: American Society of Civil Engineers, 1876, p. 137.

NPS Form I0-900 OMB No. 1024-0018

United States Department of Interior National Park Service

# National Register of Historic Places Continuation Sheet

Section 8 Page 8

Bell Ford Post Patented Diagonal "Combination" Bridge, Jackson County, Indiana

#### **Statement of Significance**

Economics, heavier locomotives, and the necessity for crossing wider rivers encouraged patented bridge designs. The patented Post Diagonal truss bridge was designed as a railroad structure, addressing lateral movement problems associated with rail transportation. Railroad construction brought knowledgeable early American civil engineers and craftsmen along with a better transportation system, which increased the wealth of the White River Valley. Both John H. Blish and Robert Pattison were such representatives. John H. Blish had relocated from civil engineering on Vermont's Rutland and Burlington railroad locating the Jeffersonville and Indianapolis Railroad. Blish returned to the career stability of a third generation miller, becoming a leading Indiana miller in addition to his railroad pursuits. He served as civil engineer for and president of the Seymour Bridge Company, which built Bell Ford in association with the Jackson County Commissioners.

Robert Pattison was a first generation Irish immigrant carpenter who probably began with the O & M. He became a railroad contractor for the Louisville and Nashville Railroad from Fink's Green River Bridge to Gallatin, Tennessee, returning to the O & M at the beginning of the Civil War as an Ohio and Mississippi road master headquartered at Seymour, Indiana. The roadmaster was responsible for all permanent structures, including bridges for the railroad until 1869. He returned to railroad contracting in 1869 and remained in private business until his death.

The third figure in the construction of Bell Ford was W. L. Hull. He provided the design specifications for the Post truss over White River. "McNairy, Claflen & Co. provided the superstructure." Hull had built a "magnificent all iron railroad bridge at Rockford, Indiana for the Jeffersonville and Indianapolis Railroad in I864." He did independent bridge contracting for local governmental units in addition to his railroad employment as bridge superintendent as did most other bridge builders. Further information is sketchy on this individual although he continued bridge construction with various rail lines across the country until after the I880's.

While the last known "Post bridge was built at Pine Brook, New Jersey in I905," <sup>28</sup> Bell Ford is the only Post Diagonal "combination" survivor of the nineteenth century patented by Andrew J. Post. In this context, Bell Ford is an extant engineering model of the nineteenth century American civil engineer driven by technological advances, which developed as a result of railroad construction. The selection of the Post "combination" truss for the Bell Ford Bridge was a community's response to community progressiveness, necessity, and economic frugality.

<sup>26</sup> Seymour Democrat, December 30, l868. p. unknown.

<sup>&</sup>lt;sup>27</sup> Seymour Times, October 27, 1864.

Allen, Richard S., "Simeon S. Post's Patent Truss Bridges", <u>The New Jersey Highlander.</u> Ringwood, New Jersey Historical Society, 1995, p. 21. Courtesy of North Jersey Highlands Historical Society. Personal Correspondence between Mr. Allen and Fleeta K. Arthur 2003.

OMB No. 1024-0018

United States Department of Interior National Park Service

# National Register of Historic Places Continuation Sheet

#### **Section 9 Page 9**

Bell Ford Post Patented Diagonal "Combination" Bridge, Jackson County, Indiana

#### **Bibliography**

Advertisement and Business Letter Record, Office Cleveland Bridge and Car Works, Richard Howe Papers, Ohio Historical Society, Box 4, folder 4. Courtesy of David A. Simmons.

American Railroad Journal. Vol. 7, no. 1-10, no. 53, Vol. 23 no. 1 vo.24, no. 41; Vol. 24, no. 43, no.52 New York: J. H. Schultz. 1853-1856, 1863, 1865, 1867-1868.

American Society of Civil Engineers. January Proceedings. "Simeon S. Post, M. Am. Society of Civil Engineers died June 29<sup>th</sup>, I872. Vol. XIX. I893. p. 49. \* Note: 1972 ASCE material contains incorrect information.

Allen, Richard Sanders. Covered Bridges of the Middle West, New York: Bonanza. 1970. Pp.77-78.

Ibid. "Post Diagonal Truss". <u>Covered Bridge Topics.</u> 1995 includes I863 U. S. Patent design and advertisement. Courtesy of Victor C. Darnell via David A. Simmons.

Ibid op. cit. "Simeon S. Post's Patent Truss Bridges". <u>The New Jersey Highlander.</u> Ringwood: North Jersey Highlands Historical Society. 1995. P. 16-23. Courtesy of North Jersey Highlands Historical Society.

Baker's Cleveland Directory 1865-1865. Courtesy of David A. Simmons.

Barker, James A. "Inspection Report: Bell Ford Bridge, Jackson County, Indiana". Report submitted to Seymour Heritage Foundation. 1995. Technical information 2003-2004.

Berg, Walter Gilman. <u>American Railway Bridges & Buildings: Official Reports.</u> Official reports Association Railroad Superintendents Bridges and Buildings. Chicago: Roadmaster and Foreman. 1898. 706 pp.

"Biographical Sketch of Hon. Robert Pattison." Seymour Weekly Times. February 26, 1876. Vol. XX. Number 47. p. 6.

Blish, Ed. Sr. Telephone conversation between Fleeta K. Arthur and Marilyn Blish regarding the closing of the Blish Mill. November 8, 2003.

Brant & Fuller Publishers. "<u>Jackson County, Indiana: From the Earliest Time to the Present, with Biographical Sketches, Notes, etc., Together with an Extended History of the Northwest Indiana Territory, and the state of Indiana.</u> Chicago: Brant & Fuller. 1886.

Bushcroit, Robert. "The Coming of the Railroad". New York: Self-published. 1983. Courtesy of Rockland Historical Society.

OMB No. 1024-0018

United States Department of Interior National Park Service

### National Register of Historic Places Continuation Sheet

#### **Section 9 Page 10**

Bell Ford Post Patented Diagonal "Combination" Bridge, Jackson County, Indiana

#### **Bibliography**

Census of Dearborn County, Indiana 1850 & 1860

Census of Jackson County, Indiana 1860 & 1870

Census of Hart County, Kentucky 1860 heritagequestonline.com/prod/genealogy/census/index

City Directories of Cincinnati, Ohio 1852, 1853, 1854, 1855

City Directory of Cleveland, Ohio l863-l865. Courtesy of David A. Simmons.

City Directory of Jersey City, New Jersey I859-I861. Courtesy of Charlotte Sellers, Jackson County Historian.

Cole, Rev. David, D. D. "<u>History of Rockland County, New York with Biographical Sketches of its prominent men."</u> New York: J. B. Beers & Co. 1884. Courtesy of Rockland County Historical Society.

Commissioners' Records of Jackson County, Indiana Vol. 1 first I00 pages. Vol. 8, I848 to I934 as researched and documented by Fleeta K. Arthur January I998-2001 regarding the building and construction of the Bell Ford Bridge and the Seymour, Courtland (Cortland), Freetown Gravel Road Company I882-I897, I967, I968, I969, I970.

Condit, Carl W. American Building Art: The Nineteenth Century, New York: Oxford. 1960.

Contract of Seymour Bridge Company and Robert Pattison dated July 23, I868 and supporting documentation of the Seymour Bridge Company.

Cooper, James L. Potter's Ford Bridge and the Master Mechanic's Art. Indiana: Self-published. 1996.

Ibid, "A Note On McNairy, Claflen & Co. Bridge Trusses Erected in Indianapolis, Indiana in 1870." December 20, 2003. Presentation for Indiana Historical Society. Indiana: Self-published Courtesy of James L. Cooper.

Cooper, Theodore. "American Railroad Bridges", American Wooden Bridges. New York: ASCE Publication. 1976.

Davison, A. A. "From the address Delivered at Dedication of The Farmers Club." October 8, l914. <u>Seymour Times</u> October 8, l914.

Darnell, Victor C. <u>A Directory of American Bridge-Building Companies I840-1900.</u> Washington, D. C.: Society of Industrial Archeology. Occasional No. 4, Publication I984.

NPS Form 10-900 (Rev. 10-90)

United States Department of Interior National Park Service

### National Register of Historic Places Continuation Sheet

#### Section 9 Page 11

Bell Ford Post Patented Diagonal "Combination" Bridge, Jackson County, Indiana

#### **Bibliography**

Darnell, Victor C. Letter to David A. Simmons dated February 17, l996 regarding bridge building firm of McNairy, Claflen and Co. of Cleveland, Ohio. Courtesy of David A. Simmons.

Delony, Eric. <u>Landmark American Bridges.</u> New York: Published in association with the American Society of Civil Engineers. Boston: Little, Brown and Co. 1995.

lbid. Letter addressed to Mr. Carter Keith regarding the Bell Ford Bridge as the only Post "combination" in the United States dated April 30, 1999.

Edwards, Llewellyn N. A Record of History and Evolution of Early American Bridges. Maine: Orono University Press. 1859.

Ibid. "The Evolution of Early American Bridges", American Wooden Bridges. New York: ASCE Publication. 1976

"Excursion on the Ohio and Mississippi Railroad to Seymour." <u>Vincennes Gazette, via Cincinnati Daily Gazette, July 30, 1854.</u>

Gould, George E. <u>Indiana Covered Bridges Thru the Years.</u> Indianapolis: Indiana Covered Bridge Society. 1977. Second Printing.

Harrell, Robert-Seymour resident. Conversation regarding the alterations to Bell Ford during the Indiana State Highway's stewardship. 1999. Mr. Harrell was supervisor for the Seymour district for several years prior to retiring to private transportation engineering.

Haven, John A. and Vose, George L. Eds. American Railway Times. Boston: Haven. 1863, 1865, 1867-1872.

Historic American Engineering Record Document #13 Ponakin bridge in Massachusetts. Courtesy of Patrick Harshbarger.

Hungerford, Edward, Men of Erie: A Story of Human Efforts. New York: Random House. 1946.

Ibid. Letter regarding Post Truss to Fleeta K. Arthur.

Indiana Division of Historic Preservation and Archaeology, and Historic Landmarks Foundation of Indiana Eds. <u>Interim</u> Report: Indiana Historic Sites and Structure Inventory for Jackson County, Indianapolis: Department of Natural Resources. 1988.

Johnson, Crisfield comp. <u>History of Cuyahoga County, Ohio with portraits and biographical sketches of its prominent men</u> and pioneers. Philadelphia: D. W. Ensign. 1879. P. 387.

OMB No. 1024-0018

United States Department of Interior National Park Service

# National Register of Historic Places Continuation Sheet

#### Section 9 Page 12

Bell Ford Post Patented Diagonal "Combination" Bridge, Jackson County, Indiana

#### **Bibliography**

Lane, Oscar F. Ed. World Guide to Covered Bridges. The National Society for Preservation of Covered Bridges, Inc. 1972. p. J & 15.

Leonard, Levi papers of. Box 5. "Business papers of L. B. Boomer dated March 1869". Courtesy of University of Iowa Libraries-Special Collections. Iowa City, Iowa.

Loomis & Talbott's City Directory of Cleveland, Ohio l868. www.heritagequestonline.com/prod/genealogy.

McLean, Alexander. History or Jersey City, N. J.: A Record of its Early Settlement and Corporate Progress: sketches of the towns and cities that were absorbed in the growth of the present municipality: its business, finance, manufactures and form of government, with some notice of the men who built the city, Jersey City: Jersey City Printing Co., I895, p. 262. www. heritagequestonline.com/prod/genealogy

Mahan, D. H. <u>A Treatise on Civil Engineering</u> Revised with additions ed. by Devolson Wood. New York: J. Wiley & Son. 1873. Pp. 339-344.

Mansfield, E. P. and T. Wrightson Ed. <u>The Railroad Record and Journal of Commerce, Banking, Manufacturers and Statistics</u>. Cincinnati: Wrightson & Co. Vol. 1853-1857, 1862, 1863, 1865, 1867-1872.

Masten, Arthur H. The History of Cohoes, New York, from its earliest settlement to the present. New York: Albany. Junsell publisher. 1877. p. 211. www cdl.library.cornell.edu/cgi-bin/moa/pageviewer?

Miller, Terry. "Bell's Ford and the Post Truss." <u>Indiana Covered Bridge Topics.</u> Indianapolis: Indiana Covered Bridge Society. January 1968. p. 1. Courtesy of John Sechrist

New York highway Post "combination" truss bridge photo. Courtesy of Jim Cooper.

Noblitt, Loren M. Composite History of Jackson County. Vol. 2 Indiana: Turner. 1991.

Obit of "Andrew J. Post." New York Times. March 12, 1896. Jersey City News Items. P. unknown.

Obit of Andrew J. Post. <u>Iron Age.</u> 1896. Vol. 57. p.707. Courtesy of Ms. Green, Digital Image Archivist via phone call to Fleeta K. Arthur January 2003. Linda Hall Library of Science, Engineering and Technology. University of Missouri: Kansas City.

Obit of "Col. Robert Pattison." Evansville Courier. May 1, 1885. p. 4.

(Rev. 10-90)

**United States Department of Interior National Park Service** 

### **National Register of Historic Places Continuation Sheet**

#### Section 9 Page 13

Bell Ford Post Patented Diagonal "Combination" Bridge, Jackson County, Indiana

#### **Bibliography**

Opening of railroad from Cincinnati, Ohio to Seymour, Indiana. Broadside. Cincinnati Daily Times. June 29, 1854.

Petroski, Henry. Engineers of Dreams-Great Bridge Builders and the Spanning of America New York: Alfred A. Knopf. 1995.

Post, Andrew J. "Criticism upon Bridge Designs". American Railway Times. Ed. by John A. Haven, Mass. Boston. June 1.

Savage bridge photo. Long Ravine, California. Central Pacific Railroad Museum. No date. cprr.org/Museum?Archive?-97709017 nr.html.

Sechrist, John. Telephone conversation regarding Indiana Covered Bridges. November 7, 2003.

Simmons, David A. "The World's Only Post Truss Covered Bridge" Bridges and Byways, Journel of the Ohio Historic Bridge Association. Vol. XI. No. 3. Summer 1999.

Ibid. Op. cit. HAER: Ma. -17, OH. 89 Report of Falling Rock Boy Scout Camp McNairy, composite cast-wrought iron bridge. HAER. www/memory.loc.gov/cgi-bin/ammppage?co.

Simmons, Richard & Francis H. Parker. Railroad's of Indiana. Bloomington: Indiana University Press. 1997. p. 239.

Smith, Robert F. From the Ohio to Mississippi. Cincinnati: Mt. Airy Printing and Lithographing Co. 1965.

Taber, Thomas T. 111, Adm. Railroad Historical Center, Muncy, Pa. Various correspondences between Mr. Taber and Fleeta K. Arthur regarding various rail lines and railroad organization. 2002-2003.

Trow's Business Directory for New York City. 1860-1866, 1880-81. www/heritageuestonline.com/prod/genealogy

Tyrell, Henry. History of Bridge Engineering. Self-published. 1911.

- U. S. Patent Office. Simeon S. Post "Iron Bridge" Patent no. 38,910 June 16, 1863.
- U. S. Patent Office. Andrew J. Post "Truss Bridge Improvement" Patent no. 81,817 September 1, I868.
- U. S. Patent Office. H. M. Claflen "Improved Mode of Splicing Timbers." Patent no. 47,395 April 25, I865.

Weitzman, David. Traces of the Past: A Guide to Industrial Archaeology. New York: Charles Scriber's & Sons, 1980.

Wheeler, J. B. An Elementary Course of Civil Engineering for use of Cadets of the United States Military Academy. New York: John Wiley & Sons. 1876. pp. 363-364.

United States Department of Interior National Park Service

# National Register of Historic Places Continuation Sheet

### Section 9 Page 14

Bell Ford Post Patented Diagonal "Combination" Bridge, Jackson County, Indiana

#### **Bibliography**

White, John H. Historian Miami University, Oxford, Ohio regarding the Wason Manufacturing Company 2003.

Williams Ohio State Directory. 1866-1868. Courtesy of David A. Simmons.

Microfilm of the following newspapers:

Aurora Independent, (IN) 1853, I854, I863, I865, I867, I869 Courtesy of Indiana State Library

Brownstown Banner (IN) 1870, 1874, 1876, 1882-1887, 1890-1896, 1941, 1967, 1969, 1970

Cincinnati Gazette (Ohio) 1853, 1854, 1865

Cincinnati Daily Times (Ohio) 1854

Cleveland Daily Leader (Ohio) 1866-1867

Cleveland Herald (Ohio) 1866

Cleveland Moniter (Ohio) 1865-1866

Dearborn Independent (IN) 1868, 1869

Evansville Daily Courier (IN) 1885

Indianapolis Daily Sentinel (IN) 1869, 1870

Jackson County Democrat (IN) April 1854-April 1855

Madison Daily Times (IN) 1852, 1853 Courtesy of Indiana State Library

Missouri Democrat (Missouri) 1867-March 1868 Missouri Historical Society

Rockford Herald (IN) February I6, I856-July I0, I857

Seymour Weekly Democrat (IN) 1868

Seymour Times (IN) 1862-1874, 1876, 1882-1888, 1896. 1967. 1969, 1970

Seymour Weekly Times (IN) dated February 26, I876 ed. J. R. Monroe original copy owned by Fleeta K. Arthur

The Paterson Daily Press (NJ) November 1867-1872 Courtesy of New Jersey State Achieves

Vincennes Gazette (IN) 1854, 1857, 1869-1870 courtesy of Indiana State Library

All Indiana microfilmed newspapers Courtesy of Indiana Historical Society Newspaper Project.

OMB No. 1024-0018

NPS Form 10-900 (Rev. 10-90)

United States Department of Interior National Park Service

# National Register of Historic Places Continuation Sheet

Section 10 Page 15

Bell Ford Post Patented Diagonal "Combination" Bridge, Jackson County, Indiana

#### **Verbal Boundary Description**

An area of Hamilton Township and Jackson Township, Jackson County, Indiana centered on the above UTM point including the right of way of Bell Ford Covered Bridge, its superstructure, west abutment and wingwall; and east and west piers in White River. On West bank of White River, in a rectangle of ten feet (10) feet behind the wingwall and abutment: also include 30 feet of right-of-way. Include one hundred eleven feet of approaching right-of-way from the Bell Ford Bridge to the East side of White River.

#### **Boundary Justification**

The boundary will include the existing Post Diagonal "Combination" span and piers, the site of the restored collapsed span with the historic stone abutment and center pier, and the reestablishment of eastern and western roadway approaches to the Bell Ford Bridge.

S. S. Post. Iron Bridge Patented Irone 16.1863.

# United States Patent Office.

BIMEON S. POST, OF JERSEY CITY, NEW JERSEY.



Specification forming part of Letters Patent Xo. 38,910, dated June 16, 13

To all whom it may concern:

do hereby declare that the following is a full

structing an iron bridge in anch a manner as in Fig. 3, at R, and the bulk Pussoni throughly that the expansion and contraction of the use-stevil will not produce injurious effects apon the structure, and in this manner obvinting tone of the most serious objections to the native reveal use of such bridges.

To could either a skilled in the art to make tent Paient, Least the such serious of the such as the such

and noe my invention, I will proceed to deventible to construction more minutely.

Figure 1 shows a side elevation of two panels of one end of a trues or girder. Fig. 2 shows a plan of the chord and its attachment of the chord and its attachment of the chord and top plats. Fig. 3 shows a side view of a past with the attachment of the chord and top plats. Fig. 3 shows a side view of a past. Fig. 3 shows a side view of a past. Fig. 3 shows a side view of a past. Fig. 3 shows to dairy of expansion and contraction.

I fasten the preferat A by means of smitable to the measury or proper abatusent; ame payposes.

A The construction of the chord, when need in connection with the collimited joint and for the chord, which posts for municipal section with the collimited to the manufacture of the chord, when need in connections of the chord, which posts for municipal section with the collimited to be said.

which pedestal is made to receive the end past of the bridge, which past is rounded at the bettoen, as shown at B, and hold in the pedestal (which has a lip, s) by the bott s, passing through both, the pedestal and the slot e in the chord F, to which shord I attach the braces, which is fintened with the strater post II to the top chord or plate. J. by means post II to the top chord or plate, J, by means

' of a bolr, k, passing through the joint box L, He it known that I, S. S. Porr, of Jersey as shown in Fig. 5, h. The joint-box is used: City, county of liminou, State of New Jersey, have invented a new and Improved the top-churd or plate in such a manner that Mothad of Constructing Iron Birkings; and I by passing the bolt h through the strate and braces will allow buth to revolve upon said and exact description thereof, reference being bolt to un extent corresponding to the degree had to the accompanying drawings and the 'of the expansion or contraction. The jointletters of reference marked thereos.

Its nature of my invention consists in constructing an iron bridge in anch a manner as in Fig. 3, at II, and the built F measured through; that the expansion and contraction of the mass shown in Fig. 1 at P, after which the sec-

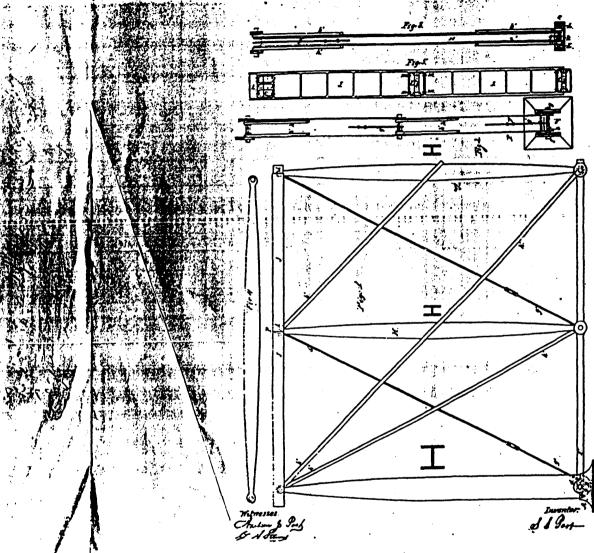
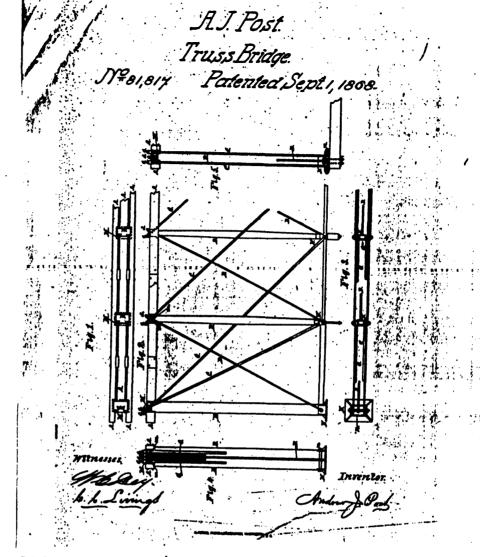


Exhibit A



81,817


as specified, and extending up to the upper surface thereof, having inclined surfaces forming fair bearings for the nuts on the diagonal ties, and recesses at the base adapted to receive the round ends of the struts B, all constructed, combined, and arranged substantially as and for the purposes herein set forth.

:: In testimony whereof I have hereunto set my name in presence of two subscribing witnesses.

ANDREW J. POST.

Witnesses: W. C. DEY, C. C. U. LIVINGS.

Chio & Mississippi Raitroad Company, R. Pattism Please pay J. B. Sheild twenty five dollars to be credited on freight bill of Me nainy Claffer In Kauten ligh Exhibit C



The Highway Bridge, Kentucky Ave., Indianapolis, Ind. Indiana. (Thos. T. Sweeny Landscape and Mechanical Photographer) The McNiry & Claffen Manufacturing Company, Cleveland Bridge and Car Works, Cleveland, Ohio. On back of stereoview list of bridges (1) Highway Bridge, Crawfordsville Road, Indianapolis, Indiana (2) Highway Bridge, Kentucky Ave. Indianapolis, Ind. (3) Indianapolis & St. Louis Ry., over White River (4) Vincennes Bridge, over Wabash River, O. & M.Ry. (5) O. & M.Ry., Jefersonville Branch over Big Creek. (6) O. & M. Ry., Jefersonville Branch, over Muscatitack River, (7) Carlyle Bridge, over Kaskaskia River, O. & M. Ry. (8) Lawrenceville Bridge, over Embarras River, O. & M. Railway. (9) Sholes Bridge, over White River, O. & M. Railway. (10) Aurora Bridge, Aurora, Ind. O. & M.Railroad. (11) O. & M.Railway Bridge, over Hogan River. Of interes also to Railways, railroads & railroad, Trains, cast and wrought iron bridges, advertising on back of stereo or stereos. Add \$2.00 to ship. Condition very good with small mark center by edge on left image and scratchon left image and corner wear to mount.

On Wed Jul 16 20:12:54 PDT 2003, seller added the following information:

Aprilogi.obey.com/m/oBay15APLdIITVlevelband.hom=0233973325

Page 1

...

*[*]

Jackso

ckson Co.,

# UNITED STATES PATENT OFFICE.

H. M. CLAFLEN, OF CLEVELAND, OHIO.

#### IMPROVED MODE OF SPLICING TIMBERS.

Specification forming part of Letters Patent No. 47,395, dated April 25, 1865.

To all whom it may concern:

Be it known that I, H. M. CLAFLEN, of Cleveland, in the county of Cuyahoga and State of Ohio, have invented certain new and structure, for, as the knobs may be so placed useful Improvements in Splicing Timber for Bridges, Roofs, &c.; and I do hereby declare no two of them in a direct line, and the grain that the following is a full and complete description of the same, reference being had to the accompanying drawings, making a part of this specification, in which-

Figure 1 is a perspective view of a section of a chord of a bridge. Fig. 2 is a longitudinal section. Figs. 3, 4, 5, and 6 are detached sections that will be referred to in the descrip-

Like letters of reference indicate like parts in the different views.

My improvement relates to the mode of joining or splicing timbers together, whereby the fiber of the wood is not injured or its strength impaired, making a safe and secure splice for any wood structure.

Fig. 1, representing a section of a chord of a bridge, shows the timbers as they are secured together with my improvement, the manner of which is clearly represented in the other figures, together with Fig. 1, and will be described as follows:

Fig. 2 is a section of timbers A and B of a chord. The timbers B are joined or spliced at B'. C is a link, formed at the ends into heads a a, represented detached from the timbers in Fig. 3. The link fits into a groove in the timber A and the heads fit into depressions in the timbers B, clasping round under one edge of the plates C', which are secured on the timbers, as will be described. A perspective view of both sides of these plates is shown in Figs. 4 and 5. b represents a groove on one side in which the link U fits, and the sides or flunges b' of the plate extend up on both sides of the link, as shown and indicated by the dotted lines in Fig. 3. The plate can be solid or recessed out, as at e, and there can be openings d for the bolts to pass through. On the other side of the plate are knobs c, that fit into the timbers so that the face of the plate is flush with the surface of the timber, as shown in Fig. 2. The knobs are some distance apart, and may or

may not be placed alternately with each other, so that the fiber or grain of the wood is not in relation to each other that there need be bers being entire, it is found by practical tests that the timber is not at all weakened by the use of these plates. Instead of these knobbed ribbed plates may be used, as represented in Figs. 1 and 6, H being the plate and h' the ribs projecting on each side; but the objection to this plate is that there has to be a groove entirely across the timber, which cuts the fiber off so as to materially weaken the structure, and, the strength of each timber being thus diminished, greatly impairs the strength of the chord.

When timbers are joined together, as at B', the knobbed plates C' fastened on the timbers, and the link C or its equivalent in place, there is a key, g, (seen in Figs. 2 and 3,) driven in at one end or head of the link on one side of the plate, which draws the timbers B still closer together and holds them more firm and securely in place.

In place of the link C one or more rods may be used and connected to the knobbed plates by screws, so arranged that by turning the rods the plates and timbers will be secured to-

G are bolt-heads, the bolts extending entirely through the section of timbers and plates, securing the structure together.

In some cases a knobbed plate may be used without the link by making the plate of sufficient length so as to lap over or extend across the joint of the timbers.

What I claim as my improvement, and desire to secure by Letters Patent, is-

1. The knobbed plates U', as and for the purpose set forth.

2. The knobbed plates C', in combination with the link C, or its equivalent, substantially as and applied to the purpose specified.

H. M. CLAFLEN.

Witnesses: W. H. BURRIDGE, J. HOLMES.

