

Photo #1 of 56

South Bottoms Historic District Lincoln, Nebraska

Photo by Janet Jeffries Spencer, 1986 Nebraska State Historical Society 8603/26:18

Cooper Park looking north-northeast toward Park School (C7-277). View shows terracing and shelters.



South Bottoms Historic District Lincoln, Nebraska

Photo #2 of 56

Nebraska State Historical Society 8603/26:15 View looking southwest from Cooper Park

toward residential area along 6th Street

between D and E Streets. Friedens Evangelical Lutheran Church at left.

Photo by Janet Jeffries Spencer, 1986



Photo #3 of 56

Lincoln, Nebraska

Photo by Janet Jeffries Spencer, 1986 Nebraska State Historical Society 8603/26:14

View looking north up 5th Street from alley between C and D Streets. Showing railroad tracks in center of roadway. Shows (left to right) sites C7-253, 252, 251; 502, 508 and 510 D Street.



Photo #4 of 56

Lincoln, Nebraska

Photo by Janet Jeffries Spencer, 1986
Nebraska State Historical Society

site C7-400: 300 C Street.

8603/25:27

View looking northwest toward 3rd Street.
Railroad crossing at C Streets. Shows



Photo by Janet Jeffries Spencer, 1986

Photo #6 of 56

Lincoln, Nebraska

Nebraska State Historical Society 8603/26:6

View looking southeast along south side of D Street from corner of 2nd and D Streets.

Shows (right to left) sites C7-423, 424,

425, 426, etc.; 209-227 D Street.



Photo #7 of 56

Lincoln, Nebraska

Photo by Janet Jeffries Spencer, 1986 Nebraska State Historical Society 8603/2:23a

View looking southwest along south side of G Street from corner of 1st and G. Shows (left to right) sites B7-44, 43, 42, etc.; 103-113 W. G Street.



Photo #9 of 56

South Bottoms Historic District
Lincoln, Nebraska

Photo by Janet Jeffries Spencer, 1986 Nebraska State Historical Society 8603/2:36a

View looking northeast along north side of J Street from corner of 1st and J Streets. Shows (left to right) sites C8-103, 104, 105, 106: 104-130 J Street.



Photo #10 of 56

Lincoln, Nebraska

Photo by Janet Jeffries Spencer, 1986 Nebraska State Historical Society 8603/3:7

View looking northeast along east side of 1st Street and north side of K Street.

Shows sites C8-87, 88, 89, 90, 91; 430 S. 1st, 104-120 K Street.



Photo #11 of 56

Lincoln, Nebraska

Photo by Janet Jeffries Spencer, 1986 Nebraska State Historical Society 8603/5:29

North (front) and east facades of site C7-193, Alles store building, 1119 S. 6th Street. Shows east facade of garage.




Photo #12 of 56

South Bottoms Historic District

Lincoln, Nebraska

site C7-335; 401 B Street

Nebraska State Historical Society 8603/6:32 Good example of frame board and batten barn, south and west (gable) facades,

Photo by Janet Jeffries Spencer, 1986



South Bottoms Historic District Lincoln, Lancaster County, Nebraska

Photo #13 of 56

Photo by Janet Jeffries Spencer, 1986 Nebraska State Historical Society 8603/26:11

View of Schissler-Stasheim barn, north and west (gable) facades, site C7-186; 502 C Street.



Lincoln, Lancaster County, Nebraska

Photo #14 of 56

Photo by Janet Jeffries Spencer, 1986 Nebraska State Historical Society 8603/2:10a

Excellent example of H. Schmall summer kitchen, rear view, south (gable) and west facades, site B7-18; 215 W. F Street.



Photo #15 of 56

South Bottoms Historic District

Lincoln, Lancaster County, Nebraska

Photo by Janet Jeffries Spencer, 1986 Nebraska State Historical Society 8603/25: 17

View of H. J. Amen barn and sheds south and east (gable) facades, site C7-522; 201 F



Photo #16 of 56

South Bottoms Historic District

Lincoln, Lancaster County, Nebraska

Photo by Janet Jeffries Spencer, 1986
Nebraska State Historical Society

8603/26:10

Chicken house, south (front) and west facades, site C7-346; 400 B Street.



Photo #17 of 56

South Bottoms Historic District

Lincoln, Lancaster County, Nebraska

Photo by Janet Jeffries Spencer, 1986 Nebraska State Historical Society

8603/5:30

H. J. Amen house, built ca. 1918, north (front) and west facades, site C7-15;

601 D Street.



Photo #18 of 56

Photo by Janet Jeffries Spencer, 1986 Nebraska State Historical Society 8603/3:29

Lincoln, Lancaster County, Nebraska

Park Elementary School, built ca. 1920, south (front) and east facades, site C7-277; 714 F Street.



Photo #19 of 56

South Bottoms Historic District

Lincoln, Lancaster County, Nebraska

B7-27, 100 W. F Street.

Photo by Janet Jeffries Spencer, 1986 Nebraska State Historical Society 8603/2:2a

8603/2:2a

First German Congregational Church, built 1920, south (front) and west facades, site




Photo #20 of 56 South Bottoms Historic District Lincoln, Lancaster County, Nebraska Photo by Janet Jeffries Spencer, 1986 Nebraska State Historical Society 8603/5:34 Friedens Lutheran Church, built 1907, south and east (front) facades, site C7-2; 6th and D Streets.



Photo #21 of 56

South Bottoms Historic District Lincoln, Lancaster County, Nebraska

Photo by Janet Jeffries Spencer, 1986 Nebraska State Historical Society 8603/4:18

Ebenezer United Church of Christ, built 1926, north (front) and west facades, site C7-81; 801 B Street.



Photo #22 of 56

South Bottoms Historic District

Lincoln, Lancaster County, Nebraska

Photo by Janet Jeffries Spencer, 1986 Nebraska State Historical Society 8603/4:2

German Evangelical Congregational Zion Church, built 1927. South (front) and east facades, site C7-25; 9th and D Streets.



Photo #23 of 56

South Bottoms Historic District
Lincoln, Lancaster County, Nebraska

Photo by Janet Jeffries Spencer, 1986

Nebraska State Historical Society 8603/2:28a Immanuel Evangelical Lutheran Church and school, built 1910, north (front) and east facades, site C7-21, 8th and D Streets.



Photo #24 of 56.

Street.

Lincoln, Lancaster County, Nebraska

Photo by Janet Jeffries Spencer, 1986
Nebraska State Historical Society

8603/5:5

J. J. Lebsack store building, built 1912, south (front) facade, site C7-102; 710 B




Photo #25 of 56

South Bottoms Historic District Lincoln, Lancaster County, Nebraska

Photo by Janet Jeffries Spencer, 1986 Nebraska State Historical Society 8603/25:7

John Floth commercial building, built ca. 1923, north (front) and east facades, site C7-532; 303 F Street. Now serves as a residence.



South Bottoms Historic District Lincoln, Lancaster County, Nebraska

Photo #26 of 56

Nebraska State Historical Society 8603/6:15 Supratype S.2 illustrated in the Jacob

Bauer house, built ca. 1900, view looking

Photo by Janet Jeffries Spencer, 1986

south, site C7-487; 429 E Street.



Lincoln, Lancaster County, Nebraska

Photo by Janet Jeffries Spencer, 1986

Photo #27 of 56

Nebraska State Historical Society 8603/2:21a Supratype S.8 illustrated in the Robert A. A. Luedtke house (1899), view looking

south toward First German Congregational Church, site B7-44, 103 W. G Street.



Photo #28 of 56

South Bottoms Historic District Lincoln, Lancaster County, Nebraska

Photo by Janet Jeffries Spencer, 1986 Nebraska State Historical Society

8603/2:33a
Suprature S 8 illustrated in the Jacob

Supratype S.8 illustrated in the Jacob Harres house (built between 1903-13), view looking south-southwest, site C7-525; 225 F Street.



Lincoln, Lancaster County, Nebraska

Photo #29 of 56

Photo by Janet Jeffries Spencer, 1986 Nebraska State Historical Society 8603/25:11

Supratype S.8 with gable door, shown in the P. Grass house (right) (ca. 1900), site C7-500; 332 E Street; note side opening S.8 to the left; the C. Peif house (left) site C7-501; 328 E Street, view looking northwest.



Photo #30 of 56

South Bottoms Historic District Lincoln, Lancaster County, Nebraska

Photo by Janet Jeffries Spencer, 1986 Nebraska State Historical Society 8603/4:14

(left to right)
Supratype S.11 illustrated in frame house at
left (pre.1891), site C7-162; 814 C Street;
supratype S.12 illustrated in the Swan
Holier house, center, (1907), site C7-161;
816 C Street; view looking north-northeast.



Photo #31 of 56

South Bottoms Historic District Lincoln, Lancaster County, Nebraska

Photo by Janet Jeffries Spencer, 1986 Nebraska State Historical Society 8603/4:16

Supratype S.12 illustrated in (pre. 1891) frame house at right, site C7-159; 824 C Street; view looking northwest along C Street showing left to right, sites C7-162, 161, 160, 159; 814-824 C Street.



Photo #32 of 56

South Bottoms Historic District

Lincoln, Lancaster County, Nebraska

Photo by Janet Jeffries Spencer, 1986 Nebraska State Historical Society 8603/5:33

Supratype S.18 illustrated by the H. J. Amen house #2, site C7-194 (1921); 611 D Street; shows the traditional house executed in Bungalow fashion; view looking southwest.



Lincoln, Lancaster County, Nebraska

Photo #33 of 56

Photo by Janet Jeffries Spencer, 1986 Nebraska State Historical Society 8603/5:15

Supratype S.18 shown in Wilhelm Weber house (1907), site C7-118; 536 B Street; view looking northwest.



Photo #34 of 56

South Bottoms Historic District

Lincoln, Lancaster County, Nebraska

Photo by Janet Jeffries Spencer, 1986 Nebraska State Historical Society 8603/25:19

Supratype S.18 illustrated by the G. Wiesk house (between 1903 and 1913), site C7-451, 322 D Street; view looking northeast.



Photo #35 of 56

South Bottoms Historic District

Photo by Janet Jeffries Spencer, 1986 Nebraska State Historical Society 8603/4:21

Lincoln, Lancaster County, Nebraska

Supratype S.22 shown in the John Lich house (1912), site C7-76, 731 B Street; view looking southwest.



Photo #36 of 56

South Bottoms Historic District

Lincoln, Lancaster County, Nebraska

Photo by Janet Jeffries Spencer, 1986 Nebraska State Historical Society 8603/3:35

Supratype S.25 as seen in the J. L. Kiser house (1905), site C7-218, 835 E Street; view looking southeast.



Photo #37 of 56

South Bottoms Historic District Lincoln, Lancaster County, Nebraska

Photo by Janet Jeffries Spencer, 1986 Nebraska State Historical Society 8603/4:31

Supratypes S.20; sites C7-17, 18 and 19; view looking southwest along south 7th Street just north of C Street; a distinct Old World feeling is imparted by the massing, and the stuccoed masonry incised to look like ashlar stone; see also photo 38.



Photo #38 of 56

South Bottoms Historic District Lincoln, Lancaster County, Nebraska

Photo by Janet Jeffries Spencer, 1986 Nebraska State Historical Society 8603/4:29

Supratype S.20 executed in Old World character, shown here in the Warren house (ca. 1900), site C7-18, 1137 South 7th Street; view looking west-northwest.



Lincoln, Lancaster County, Nebraska

Photo #39 of 56

Photo by Janet Jeffries Spencer, 1986 Nebraska State Historical Society 8603/4:9

Supratype S.20 illustrated in a Craftsman style in the J. Bruntz house (1925), site C7-209, 845 D Street; view looking southwest.



Photo #40 of 56

South Bottoms Historic District
Lincoln, Lancaster County, Nebraska

Photo by Janet Jeffries Spencer, 1986 Nebraska State Historical Society 8603/6:14

Supratype S.20 illustrated in the H. Bauer house (ca. 1904), site C7-491, 446 E Street; view looking northeast.



Photo #41 of 56 South Bottoms Historic District Lincoln, Lancaster County, Nebraska Photo by Janet Jeffries Spencer, 1986 Nebraska State Historical Society

8603/3:28

Supratype S.20 in a late nineteenth century version, shown here at 745 H Street, site C8-48; view looking southwest.



Photo #42 of 56

Photo by Janet Jeffries Spencer, 1986
Nebraska State Historical Society
8603/2:5a

Supratype S.36 shown at right in the Eck house (1917), site B7-15, 231 West F Street; also shown (left to right) are sites B7-18, 17 and 16; view looking southeast along West F Street in the 200 block.



Photo #43 of 56

Photo by Janet Jeffries Spencer, 1986 Nebraska State Historical Society 8603/5:22

Supratype S.36 shown in an early example, built of brick; the Schissler-Strasheim house (1880's), site C7-186, 502 C Street; view looking northeast.



Photo #44 of 56

South Bottoms Historic District Lincoln, Lancaster County, Nebraska

Photo by Janet Jeffries Spencer, 1986 Nebraska State Historical Society 8603/5:25

Supratype S.36 illustrated in the P. Scheidt house (between 1903-10), site C7-185, 510 C Street; view looking northwest; note the brick columns which mimic a predominant style usually built of wood in the district.



Photo #45 of 56

South Bottoms Historic District Lincoln, Lancaster County, Nebraska

Photo by Janet Jeffries Spencer, 1986

Nebraska State Historical Society 8603/5:13 Supratype S.39 illustrated by the John Ki

Supratype S.39 illustrated by the John Kiser house (1915), site C7-116, 546 B Street; view looking northwest; note the low masonry wall surrounding the property.



Photo #46 of 56

South Bottoms Historic District Lincoln, Lancaster County, Nebraska

Photo by Janet Jeffries Spencer, 1986 Nebraska State Historical Society 8603/5:9

Supratype S.39 shown here in the Casper Sell house (1911), site C7-48, 534 A Street; view looking northwest.



Photo #47 of 56

Photo by Janet Jeffries Spencer, 1986 Nebraska State Historical Society 8603/3:21

Supratype S.37 shown in the house at 744 South 8th Street (ca. 1890), site C7-296; view looking northeast, also shows the east boundary of the district at this point, directly behind the house.



Photo by Janet Jeffries Spencer, 1986

Lincoln, Lancaster County, Nebraska

Photo #48 of 56

Site # C7-22.

Nebraska State Historical Society 8603/2:31a

Supratype S.37 shown in its side-opening variation, the George Lismann house (ca. 1909-13), 1117 South 8th Street, rented

from the Immanuel German Evangelical Lutheran Church; view looking southwest.



Lincoln, Lancaster County, Nebraska

Photo #49 of 56

Photo by Janet Jeffries Spencer, 1986 Nebraska State Historical Society 8603/25:24

The front-extending, gabled wing, common in the district, illustrated on the Jacob Amend house (ca. 1901), 330 C Street; view looking northwest. Site # C7-397.



Photo #50 of 56

South Bottoms Historic District Lincoln, Lancaster County, Nebraska

Photo by Janet Jeffries Spencer, 1986 Nebraska State Historical Society 8603/2:11a

Supratype S.1 illustrated in its double-pen version at 218 West E Street (ca. 1900), site B7-10; view looking north-northeast.



Lincoln, Lancaster County, Nebraska

Photo #51 of 56

Photo by Janet Jeffries Spencer, 1986 Nebraska State Historical Society 8603/2:15a

Supratype S.7 shown here in the Becter house (1931), site B7-14, 242 West E Street; view looking northeast; note the frame garage at the rear.



Photo #52 of 56

Photo by Janet Jeffries Spencer, 1986 Nebraska State Historical Society 8603/6:27

Lincoln, Lancaster County, Nebraska

Supratype S.11 illustrated in the house at 343 B Street (between 1903-28), site C7-334; view looking southwest.



Photo #53 of 56 South Bottoms Historic District Lincoln, Lancaster County, Nebraska Photo by Janet Jeffries Spencer, 1986 Nebraska State Historical Society 8603/25:34 Supratype S.17 in the frame house (between 1920-28), site C7-406, 206 C Street; view looking northwest.



Photo #54 of 56

Photo by Janet Jeffries Spencer, 1986 Nebraska State Historical Society 8603/6:23

Supratype S.60 shown in the J. Eckhardt house (between 1896/1903), site C7-444, 424 D Street; view looking northwest.



Photo #55 of 56

South Bottoms Historic District Lincoln, Lancaster County, Nebraska

Photo by Janet Jeffries Spencer, 1986 Nebraska State Historical Society 8603/2:16a

Property showing loss of historic integrity due to changes material, windows, porches and scale, even though its historic massing (e.g. supratype S.12) is still clearly visible; Lewis Tresler house (ca. 1912), site B7-3, 245 West E Street; view looking southeast.



Photo #56 of 56 South Bottoms Historic District Lincoln, Lancaster County, Nebraska Photo by Janet Jeffries Spencer, 1986 Nebraska State Historical Society 8603/2:7a H. Schmall summer kitchen showing gable door into attic storage area, site B7-18: 215 W. F Street. See also photo 14, north (front) and east facades.