Form No. 10-300 (Rev. 10-74)

UNITED STATES DEPARTMENT OF THE INTERIOR
NATIONAL PARK SERVICE

PHOG92557 FOR NPS USE ONLY RECEIVED NOV 29 1978

NATIONAL REGISTER OF HISTORIC PLACES INVENTORY -- NOMINATION FORM

INVENTORY	NOMINATION I	FORM DATE	ENTERED	1 1979	
SEE IN	NSTRUCTIONS IN HOW T TYPE ALL ENTRIES (3	
1 NAME	TITE ALL CIVINICS (JOINT LETE ATTEICAD	LL SLCTIONS		
HISTORIC No. 4ho miol	I Dunn Hougo	Table 1.			
AND/OR COMMON	Dunn House				
Wilkinson	n Log House				
2 LOCATION	no of Micha	lasuelle off	U.S. 68		
STREET & NUMBER		U II	* .		
	ast of Rt. 68, $\frac{1}{2}$ mile No	orth Catnip Hill Rd.	NOT FOR PUBLICATION		
city, town Nicholasy	villo X	Mounty of	CONGRESSIONAL DISTR	ICT	
STATE		VICINITY OF CODE	5 COUNTY	CODE	
Kentucky	02	21	Jessamine	113	
3 CLASSIFICA	ATION				
CATEGORY	OWNERSHIP	STATUS	PRES	PRESENT USE	
DISTRICT	PUBLIC	OCCUPIED	AGRICULTURE	MUSEUM	
X_BUILDING(S)	X PRIVATE	X_UNOCCUPIED	COMMERCIAL	PARK	
STRUCTURE SITE	_BOTH	XWORK IN PROGRESS	EDUCATIONAL	PRIVATE RESIDENCE	
OBJECT	PUBLIC ACQUISITIONIN PROCESS	ACCESSIBLE X.YES: RESTRICTED	ENTERTAINMENT	RELIGIOUS	
	BEING CONSIDERED	YES: UNRESTRICTED	GOVERNMENT	SCIENTIFICTRANSPORTATION	
		NO	MILITARY	X_OTHER: (vacant	
4 OWNER OF	PROPERTY				
	t it of Ent i				
NAME Martha Γ	Davis Wilkinson (Mrs	lack R Jr.)	•		
STREET & NUMBER	•				
	an Mound Rd.		STATE		
·city, town Lexingto	n	VICINITY OF	Kentucky 505	n 2	
	OF LEGAL DESCR	IPTION	Remarky 505		
COURTHOUSE. REGISTRY OF DEEDS,E	TC. Jessamine Coun	tr. Counthouse			
STREET & NUMBER	Jessamme Coun	ty Courthouse			
CITY, TOWN	Nichology:11c		state Kentucky		
6 REPRESEN'	Nicholasville TATION IN EXIST	ING SLIPVEYS	Kenucky	····	
TITLE	IZITION IN EXICT	ING DUNVETO			
	of Historic Sites in Ken	tualer (Cumplamant)			
DATE	of Historic Sites in Ken	,			
1977		FEDERAL X	STATECOUNTYLOCAL		
DEPOSITORY FOR SURVEY RECORDS	Kentucky Heritage Com	mission			
CITY, TOWN			STATE		
<u> </u>	Frankfort,		Kentucky		



CONDITION

CHECK ONE

CHECK ONE

__EXCELLENT

__DETERIORATED

__UNALTERED

XORIGINAL SITE

__GOOD

__RUINS
__UNEXPOSED

__MOVED DATE_



DESCRIBE THE PRESENT AND ORIGINAL (IF KNOWN) PHYSICAL APPEARANCE

The Dunn House is located one-half mile east of U.S. 68 and one-half mile north of Catnip Hill Road in northern Jessamine County, Kentucky, approximately five miles from downtown Lexington. The structure is situated on a rise facing northward toward Sinking Creek.

Constructed during the first quarter of the nineteenth century, the Dunn House consisted of a two-bay, story and a half, weatherboarded log structure with a rather unique double porch sheltering the facade. The second level of the porch, enclosed in frame and pierced by two windows on the front, is a continuation of the upper level of the main structure itself. A frame breezeway connects this section with the story and a half log kitchen on the east. The kitchen unit has been covered with board and batten siding. Matching exterior brick chimneys with stepped shoulders are located on the east and west gable ends of the entire structure. Logs are V-notched in both sections. A single-story, brick ell of a slightly later construction date is appended to the south of the main block. A shed-roofed porch extends across the east side of the ell.

On the interior, the main block embodies a hall and parlor plan with the west room originally being the larger. In the east room, a window now replaces the original front door. The east wall of the main block has been removed, thereby combining the east room and the breezeway. Both of the original mantles remain on the log sections as do portions of the low, plain baseboard. Several rows of corbelled brick provide the effect of a cornice on both the interior and exterior of the brick ell.

Currently, the owners are in the process of restoring the structure with the intention of using it as a residence.

Southeast of the house is a three-pen log barn constructed by means of saddle-notching. The roof of this structure was destroyed during a severe storm; however, the owners plan to restore it also in the near future.

The nominated acreage includes the log house and barn and sufficient land including the spring to maintain the character of the setting.

8 SIGNIFICANCE

PERIOD	AF	REAS OF SIGNIFICANCE CH	IECK AND JUSTIFY BELOW	
—PREHISTORIC —1400-1499 —1500-1599 —1600-1699 —1700-1799 —X1800-1899 —1900-	ARCHEOLOGY-PREHISTORIC ARCHEOLOGY-HISTORIC AGRICULTURE XARCHITECTURE ART COMMERCE COMMUNICATIONS	COMMUNITY PLANNING CONSERVATION ECONOMICS EDUCATION ENGINEERING EXPLORATION/SETTLEMENT INDUSTRY	LANDSCAPE ARCHITECTURE LAW LITERATURE MILITARY MUSIC PHILOSOPHY POLITICS/GOVERNMENT	RELIGIONSCIENCESCULPTURESOCIAL/HUMANITARIANTHEATERTRANSPORTATIONOTHER (SPECIFY)
SPECIFIC DAT	ES ca. 1808-1820	BUILDER/ARCH	HITECT	

STATEMENT OF SIGNIFICANCE

The Nathaniel Dunn House is significant in being one of the most unique examples of log construction in Jessamine County, Kentucky. The most outstanding feature is the double porch on the main facade with its enclosed upper story. This porch is supported by chamfered posts visible on both stories. The porch, part of the original structure, is supported on the second level by the floor joists of the building. The addition of weatherboarding and board and batten siding has served to protect the well-executed log construction, and in effect, to preserve the entire structure.

The house is located in the Bluegrass region of Kentucky in Jessamine County, which was established in 1798, some six years after the founding of the state. The northern part of the county where the residence is situated is gently undulating with extremely rich soil and, understandably, was one of the county's earliest settled areas (Collins, p. 396). Within one mile of the Dunn House is the site of the famed Chaumiere des Prairie, built in 1796 for Colonel David Mead (listed on the National Register September 25, 1975).

The land on which the Dunn House was constructed was originally surveyed by Thomas Carland, who obtained the tract as "part of a settlement and preemption granted by the Commonwealth of Virginia to the said Carland" (Jessamine County Deed Book A, pp. 333-34). The property was sold in 1802 to James Bruster and, in 1808, came into the possession of Nathaniel Dunn, one of two executors of Bruster's estate and believed to be his son-in-law (Jessamine County Will Book A, pp. 206-08). It is most likely that the log structure was built by Dunn, who held title to the property until his death in 1847. He was apparently a local farmer who owned a considerable amount of land in the vicinity.

Although subject to disinterested neglect for many years, the Dunn House is now being restored for use as a residence by the present owners.

9 MAJOR BIBLIOG	RAPHICAL REF	ERENCES		•
Brookes-Smith, Kentucky: H	Joan., ed. <u>Index for</u> istorical Society, 197	or Old Kentucky S 75.	urveys & Grants. Frankfort,	
	and Collins, Richard prints, 1976 (o rigina		<u>tuck</u> y. Vol. II. Berea, Kentucky), p. 396–398.	:
Jessamine Coun	nty Deed Book A, pp.	333-334; B, pp.	359-60; P, p. 370.	
Jessamine Coun	ty Will Book A, pp.	206-208, 300-301	; G, pp. 358-361, 382; H, pp. 191 (continued)	-192.
10 GEOGRAPHICAI				
ACREAGE OF NOMINATED PRO	PERTY 11 acres			
UTM REFERENCES				
A $\begin{bmatrix} 1 & 6 \end{bmatrix}$ $\begin{bmatrix} 7 & 1 & 1 & 1 & 6 & 3 \\ 7 & 1 & 1 & 1 & 1 & 6 & 3 \\ 7 & 1 & 1 & 1 & 1 & 1 & 1 & 4 & 7 \\ 7 & 1 & 1 & 1 & 1 & 1 & 1 & 4 & 7 & 7 \end{bmatrix}$	NORTHING	B[1,6] [7] ZONE EA D[1,6] [7]	1 1 6 4 0 4 2 0 2 8 7 0 STING NORTHING 1 1 4 7 6 1 4 2 0 3 1 1 1 0	
VERBAL BOUNDARY DES		वस्य स	<u> </u>	
		S. G. S. map) on th	ne ridgeline approximately 2000 i	eet
•	_ `	- ·	0 feet to point B. Turning westw	
	-		at C and then turns northward for	
approximately 800	feet to point D. Fro	om point D, the bo	oundary follows the ridgeline east	ward
	600 feet returning to			
LIST ALL STATES AF	ND COUNTIES FOR PROPE	RTIES OVERLAPPING	STATE OR COUNTY BOUNDARIES	
STATE	CODE	COUNTY	CODE	
STATE	CODE	COUNTY	CODE	
11 FORM PREPARE	D BY			
NAME / TITLE				
Charlotte Schneide	er, Architectural His	torian; Gloria Mi	Ils, Historian DATE	
Kentucky Heritage	Commission		September 1978	
STREET & NUMBER	Commission		TELEPHONE	
104 Bridge Street			(502) 564-3741	
CITY OR TOWN			STATE	
Frankfort			Kentucky	
12 STATE HISTORI	C PRESERVATION OF THE PRES	ON OFFICER (CERTIFICATION	
THE EV	ALUATED SIGNIFICANCE	OF THIS PROPERTY WI	THIN THE STATE IS:	
NATIONAL	. ST	ATE V	LOCAL	
-	for inclusion in the Nationa	al Register and certify th	ervation Act of 1966 (Public Law 89-665), I nat it has been evaluated according to the	
criteria and procedures set forti	/ /		(Contraction	
STATE HISTORIC PRESERVATION	OFFICER SIGNATURE	dred Il). Theese	
TITLE State Historic	- · · · · · · · · · · · · · · · · · · ·	r). Thellow DATE 18-26-78	
FOR NPS USE ONLY	Preservation Officer			
I HEHEBY CENTIFY THAT IF				
^ A	Preservation Officer		REGISTER	
Mark			DATE 3./: 79	
DINEGROS/PITING OFFICE	HIS PROPERTY IS INCLUDE		DATE 3./. 79	R
DIRECTOR OFFICE OF AND ATTEST: MUSICA H	HIS PROPERTY IS INCLUDE		DATE 3./: 79	R
	HIS PROPERTY IS INCLUDE		DATE 3./. 79	R

Form No. 10-300a (Rev. 10-74)

UNITED STATES DEPARTMENT OF THE INTERIOR NATIONAL PARK SERVICE

NATIONAL REGISTER OF HISTORIC PLACES INVENTORY -- NOMINATION FORM

FOR NPS USE ONLY

RECEIVED NOV 2 9 1978

DATE ENTERED 1979

Nathaniel Dunn House

ITEM NUMBER

PAGE

9


2

Lipscomb, Alexander B. The Commercial History of the Southern States. Louisville: John P. Morton & Co., 1903, p. 75.

Young, Bennett H. A History of Jessamine County, Kentucky. Louisville: Courier-Journal Job Printing Co., 1898.

UNITED STATES DEPARTMENT OF THE INTERIOR NATIONAL PARK SERVICE

NATIONAL REGISTER OF HISTORIC PLACES INVENTORY -- NOMINATION FORM



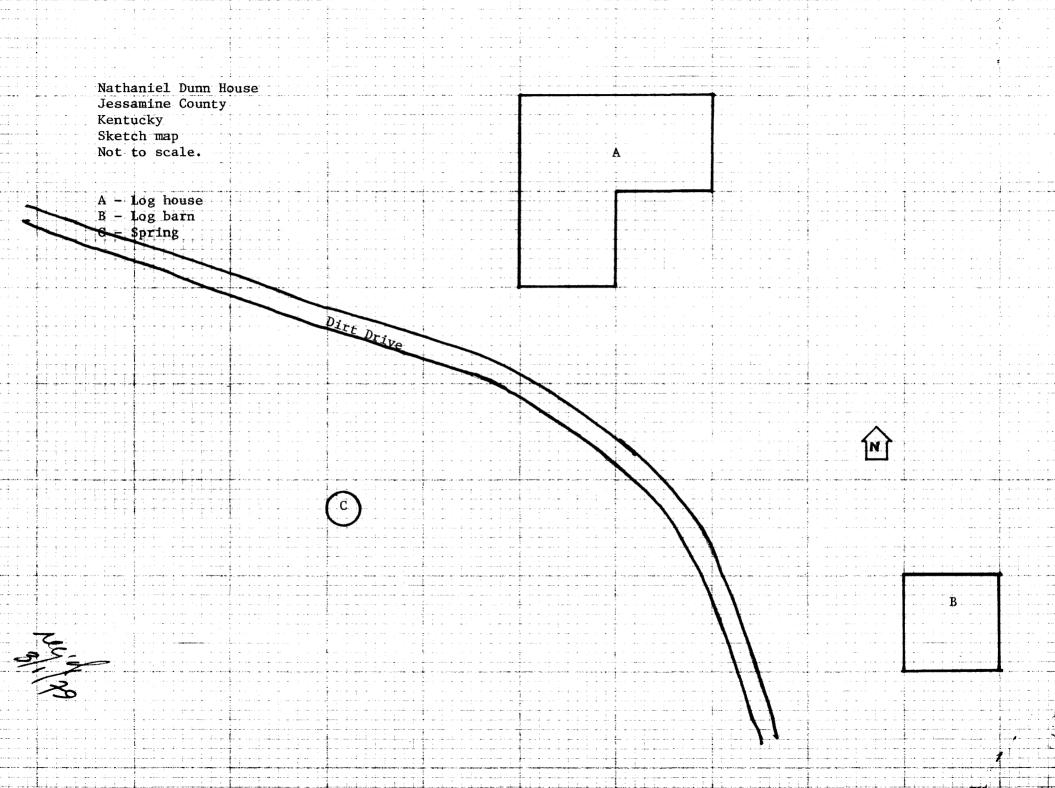
CONTINUATION SHEET Dunn House ITEM NUMBER

PAGE

Boundary Justification:

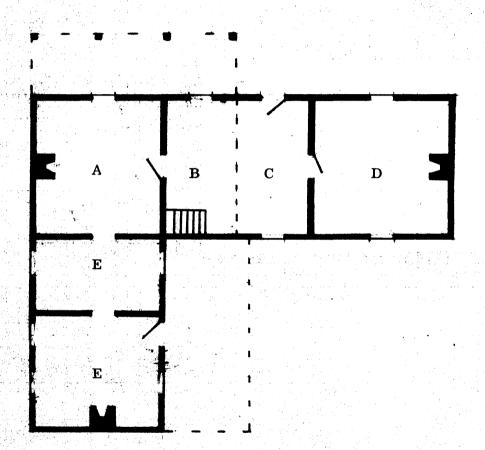
The boundaries for the Nathaniel Dunn House have been established to incorporate the log house, log barn, and the spring, located southwest of the house(see sketch map). Furthermore, the boundaries encompass a significant portion of the site to the north of the house, extending approximately 500 feet to the ridgeline, which visually complements the rural setting.

Due to the fact it had been neglected for several years, the owners are currently in the process of making basic improvements to the house, i.e. re-wiring and plumbing, to again make the structure habitable.



Nathaniel Dunn House Jessamine County Kentucky Sketch map MAR 1

Not to scale. Charlotte Schneider Kentucky Heritage Commission Frankfort, Kentucky January 25, 1979



Nathaniel Dunn House
Jessamine County
Kentucky
Floor plan
Not to scale:



A - Parlor

B - Hall

C - Breezeway

D - Kitchen

E - Brick ell

