al Register of Historic Places Continuation Sheet		Name of Property
		County and State
umber Page		Name of multiple property listing (if applicable
SUPPLEME	NTARY LISTING R	ECORD
NRIS Reference Number: 10000289	Date List	ed: 7/28/2010
Property Name: Sylvan Hills Country Cl	lub Golf Course	
Country Pulcels		
County: Pulaski This property is listed in the National Re	_	ces in accordance with the attache
	egister of Historic Place following exceptions ce certification includ	ces in accordance with the attaches, exclusions, or amendments,
This property is listed in the National Renomination documentation subject to the notwithstanding the National Park Service documentation.	egister of Historic Place following exceptions ce certification includ	ces in accordance with the attaches, exclusions, or amendments, ed in the nomination
This property is listed in the National Renomination documentation subject to the notwithstanding the National Park Service documentation. Signature of the Keeper	egister of Historic Place following exceptions ce certification includ	ces in accordance with the attaches, exclusions, or amendments, ed in the nomination
This property is listed in the National Renomination documentation subject to the notwithstanding the National Park Service documentation. Signature of the Keeper Amended Items in Nomination:	egister of Historic Place following exceptions ce certification included D	ces in accordance with the attaches, exclusions, or amendments, ed in the nomination

DISTRIBUTION:

National Register property file Nominating Authority (without nomination attachment)

The Arkansas State Historic Preservation Office was notified of this amendment.

289

National Register of Historic Places Registration Form



Registration Form

NAT. REGISTER OF HISTORIC PLACES
NATIONAL PARK SERVICES
This form is for use in nominating or requesting determinations for individual properties and districts. See instructions in How to Complete the National Register of Historic Places Registration Form (National Register Bulletin 16A). Complete each item by marking "x" in the appropriate box or by entering the information requested. If an item does not apply to the property being documented, enter "N/A" for "not applicable." For functions, architectural classification, materials, and areas of significance, enter only categories and subcategories from the instructions. Place additional entries and narrative items on continuation sheets (NPS Form 10-900a). Use a typewriter, word processor, or computer, to complete all items.

1. Name of Property	
historic name Sylvan Hills Country Club Golf Course other names/site number Resource # PU8500	
2. Location	
street & number 7400 North Highway 107 city or town Sherwood state Arkansas code AR county Pulaski code 119	not for publication vicinity zip code 72120
3. State/Federal Agency Certification	
As the designated authority under the National Historic Preservation Act, as amended, I hereby certify that this noming request for determination of eligibility meets the documentation standards for registering properties in the National Regist Places and meets the procedural and professional requirements set for in 36 CFR Part 60. In my opinion, the property does not meet the National Register criteria. I recommend that this property be considered significant nationally statewide peally. (See continuation sheet for additional comments.) Signature of certifying official/Title	ter of Historic meets
Signature of certifying official/ little	
State or Federal agency and bureau 4. National Park Service Certification I hereby certify that the property is: entered in the National Register. See continuation sheet determined eligible for the National Register. See continuation sheet determined not eligible for the National Register. removed from the National Register. other, (explain:)	Date of Action 7/28/2010

Sylvan Hills Country Club Golf Course Name of Property		Pulaski County, Arkansas County and State		
5. Classification				
Ownership of Property Check as many boxes as apply) Category of Property (Check only one box)		Number of Resources (Do not include previously lis		
☐ private ☐ public-local	building(s)district	Contributing	Noncontributing	
public-State	⊠ site		6	buildings
public-Federal	structure	2		sites
	☐ object			structures
				_ objects
		2	6	_ Total
Name of related multiple property listing (Enter "N/A" if property is not part of a multiple property listing.)		Number of Contribution in the National Register		listed
6. Function or Use				
Historic Functions (Enter categories from instructions)		Current Functions (Enter categories from instruc	tions)	
Recreation and Culture/outd	oor recreation	Recreation and Culture/	outdoor recreation	
	,			
	· · · · · · · · · · · · · · · · · · ·			
	<u> </u>			
7. Description				

Materials

foundation

walls

roof other

(Enter categories from instructions)

Grass, Dirt

Concrete

Brick, Glass, Metal, Concrete Block

Tar, Composite Shingles, Metal

Narrative Description

Architectural Classification

(Enter categories from instructions)

Modern Movement

Other: Plain-Traditional

N/A

(Describe the historic and current condition of the property on one or more continuation sheets.)

National Register of Historic Places Continuation Sheet

Name of Property- Sylvan Hills Country Club Golf Course		
County a	nd State - Pulaski County, Arkansas	
Name of	multiple property listing (if applicable)	

Section number 7

Page 1

DESCRIPTION

Summary

The Sylvan Hills Country Club is located in Pulaski County, in the central region of the state. The Sylvan Hills Country Club encompasses approximately 106 acres located in the Sylvan Hills subdivision. The Sylvan Hills Country Club provided sport and recreation to the Little Rock/North Little Rock and Sherwood area at the time when golf was beginning to go mainstream in 1927. The Sylvan Hills Country Club consists of one contributing golf course, one contributing site and six noncontributing buildings. The central feature of the Country Club is the Sylvan Hills Country Club Golf Course, which was constructed c.1927. The Plain-Traditional style of architecture influences four buildings within the boundary, the Golf Cart Storage Building, the Maintenance Shed, and two pump houses. The building that was originally constructed to be the North Hills Country Club Clubhouse was designed in the Modern architectural style known as Googie. The Superintendent's House was erected in c.1980. The final contributing resource is the tennis courts located along Highway 107, which were part of the Country Club's social and recreational décor as people began to wish for an experience, which was considered better, outside of their everyday lives.

Elaboration

Sylvan Hills Golf Course-Contributing

The land used in the creation of the Sylvan Hills Country Club Golf Course looks like much of the land in the region and consists of gently undulating hills and valleys. On three of the four sides, surrounding the golf course there is residential development, which was spurred by the establishment of the course. The idea of having the golf course spur residential development area was a new concept when dealing with golf and is currently called a "golf community." The original plat map for the subdivision shows the layout of the proposed golf course and the lots which were to be used in the development of the residential subdivision surrounding the course. This plat and the development of the course and surrounding residential property was designed by Justin Matthews.

The property's original development was set up as "The Sylvan Hills Country Club" using a three-year obligation at 7 percent Real Estate Bonds to be secured through the Sylvan Hills Improvement Corporation. The advertisement for investment in the Sylvan Hills Country Club from the Metropolitan Trust Company states "the club property consist[s] of a 120-acre plot of ground and a magnificent field stone clubhouse and swimming pool, four other buildings and an 18-hole golf course which is pronounced one of the best in the state." Justin Matthews, a land developer and home builder, truly understood that such an attraction would benefit home development in the North Little Rock area. The Justin Matthews Co. advertisement stated that "in five years nearly seven million dollars have been put into homes, schools, country club and the installation of city conveniences" in Park Hill and Sylvan Hills. The Park Hill area, bordering the south perimeter of the golf course, was a development rival of The Heights with the Little Rock Country Club. Justin and Agnes Matthews transferred ownership of the Sylvan Hills property, consisting of land and a clubhouse, to the Sylvan Hills Improvement Corporation for \$132,500.³ This deed was a land transfer transaction and contained no mention of a land restriction for a golf course. Nevertheless, Mr. Matthews reportedly developed the golf course.

¹ Robert L.A. Adams, and John F. Rooney, Jr, "Evolution of American Golf Facilities"

² Metropolitan Trust Company, "We Recommend for Investment" In the files of the Arkansas Historic Preservation Program.

³ Pulaski County: Warranty Deed #51109; 3-19-1927.

National Register of Historic Places Continuation Sheet

Name of Property-Sylvan Hills Country Club Golf Course	
County and State - Pulaski County, Arkansas	
Name of multiple property listing (if applicable)	

Section number 7 Page 2

Each hole and the direction of play is briefly described below. A small paved cart path winds its way through the landscape. The total length of the course is 6,048 yards.⁴ Note that each tee box contains both men's and women's tee's. The original tees all remain on the course; though some additional back tees and intermediate tees have been added for longer hitters and intermediate players. The tees continue to use nearly 80 percent of the original tee boxes, though it is guessed that Robert Trent Jones changed three tee boxes in the redesign of the course in 1978.

Play begins at Hole 1, which has a tree lined straight fairway heading east from the elevated tee box, located just south of the clubhouse, to a green with two bunkers located to the right of the green and one bunker located to the left of the green. There are two valleys located throughout this hole with the first valley coming right off of the red tee box and the second is located just before the green. The green is slightly elevated compared to the valley. The Hole 2 tee box is located to the northeast of the Hole 1's green. The two holes combine to make a T-shape. Hole 2 is another long straight tree-lined fairway that has a small stream running between the red tee box and the gold tee box.5 The fairway becomes slightly elevated toward the middle of fairway before leveling toward the green. The Hole 2 green is surrounded by two large sand bunkers located at the front of the green. Hole 3 is a tree lined, slight dogleg left to the green with bunkers located in the middle of the fairway, one large bunker, and two other larger bunkers located to the right and left of the green. The Hole 4 tee is immediately to the south of Hole 3 green and is a relatively straight fairway. There are three bunkers located throughout this hole with one located in the middle of the fairway and the other two are located to the right and left of the green. A large water hazard, lake, is located to the south/southwest of the slightly elevated green. A short fifty-yard walk southeast from the Hole 4 green is the Hole 5 tee box. Hole 5 is a short, par 3 at 150 yards. The hole contains straight fairways with two small bunkers located to the right of the green and one large bunker located to the left. The same large water hazard also plays a large role in navigating this hole. The water hazard is offset to the right of the fairway but is located half way between the tee boxes and the green. The Hole 6 tee boxes are located to the southwest of Hole 5 green. Hole 6, a par 5, is a tree-lined large dogleg left with two bunkers situated on the front of the green with a small entrance to the green between the two bunkers. There is a row of small fir trees, which are aligned along the backside of the green. Hole 7 is located just west of the Hole 6 green. Hole 7, a short par 3, consists of a narrow fairway that runs parallel to Hwy 107. Five bunkers surround the green with the exception of a small area at the very front of the green. Hole 8 is located to the north of the Hole 7 green. Hole 8 is a long par 5 that runs back southeast with a small stream located just in front of the tee boxes. There are two large bunkers located to the right and left of the green, while the large water hazard is located just behind, east of, the green. Hole 9, the final hole in the regulation front nine holes, proceeds northwest toward the clubhouse. The Hole 9 tee box is located to the north of Hole 8 green. Hole 9 is a par 4 consisting of a tree-lined straight fairway with four bunkers located throughout. The first two small bunkers are located roughly halfway between the tee box and the green but are offset to the right in the fairway. The final two large bunkers are located along either side of the green.

Hole 10 has a fairway that contours to the vastly hilly landscape found in this area of the course. The tee boxes are located to the north of the clubhouse and can be found situated around a large water hazard, or retention pond. The easterly facing fairway actually zigzags twice before arriving at the green. Along the zigzags is a small stream that runs from the retention pond on the west side of the course to the east side and parallels the hole, while a large hillside runs parallel to the north side of the fairway. There are two large, long bunkers located on the right and left of the elongated and elevated green which sits along the ridge of the large hillside. Hole 11, located to the east of Hole 10, is a short, straight, and narrow par 3. There are three bunkers located around the green, with a small bunker located toward the northwest, one large bunker to the north/northeast, and one large bunker on the

⁴ North Hills Country Club, scorecard.

⁵ The red tee box is for women, the gold tee box is for intermediate play, white is for men, and blue is for the pros.

National Register of Historic Places Continuation Sheet

Name of Property- Sylvan Hills Country Club Golf Course	
County and State - Pulaski County, Arkansas	
Name of multiple property listing (if applicable)	

Section number 7 Page 3

south/southwest. The Hole 12 tee box is located just to the north of Hole 11 green. Hole 12 is a large dogleg right toward the end of the hole at the green. However, the green can be reached through the fact that no landscape features force the dogleg. There are four bunkers located on all four corners of the green. Hole 13 is a long, sharp dogleg left that plays downhill to a small stream before coming to an elevated green. The reason for the dogleg is the residential development that took place around the golf course at the time Sylvan Hills was developed as well as when the course was constructed. This section of the course is oddly shaped due to this residential development along the edge of the golf course property as well as the residential property that separates Holes 13 and 14. However, Hole 13 contains five bunkers. The first two bunkers are located at the point where the dogleg goes from facing east to going north. The other three bunkers are located around the green, with one large bunker located to the left and the other two smaller bunkers located to the right of the green. To access Hole 14 a small cart path leads through one block of the residential development before accessing the Hole 14 tee boxes. The residential development has been cut out of the boundary for the sake of the course. Hole 14 runs from the far north to the south with straight, narrow fairways. Two bunkers are situated on the north and south sides of the green. Hole 15 is located to the west of Hole 14 green. This short par 3 hole contains straight fairways and two large bunkers situated at the front of the green. The Hole 16 tee boxes are located to the southwest of the Hole 15 green. This large dogleg right contains two bunkers located on either side of the front of the green. The Hole 17 tee box is located to the south of the previous hole green and the hole is oriented in a west/southwest direction. The hole consists of two bunkers, one located on the south and the other located on the northwest side of the green. The small stream previously mentioned comes back into play as a small water hazard, as it juts through the center of the fairway and then continues to the right of the green. The Hole 18 tee boxes are located back toward the east as the hole is again oriented in a zigzag design toward the west. A single large bunker located on the southeast side of the significantly large green, typifies this hole, as it is a long par 5. The small stream continues to run parallel to the hole as it passes past the green of Hole 17. The green located on Hole 18 brings the golfer back to the north side of the clubhouse.

Country Club Clubhouse- Noncontributing

The Country Club Clubhouse is centrally located along the western boundary of the golf course. This two story, concrete block, glass, and cast concrete constructed clubhouse began construction in 1962 and finished in 1963 in the Googie style of architecture with no basement or cellar. The building sits upon a continuous concrete block foundation and is topped with an accordion or folded-plate roof. The roof shape and design was held over into the construction of the porte-cochère. These are a few elements that are characteristic of the Googie style.

The clubhouse was constructed in 1963 following the construction of two previous clubhouse structures. The first clubhouse was constructed as part of the 1927 development of the Sylvan Hills subdivision. This first building remained on the site until 1935. It was during this period, known as the Depression, that the Country Club was closed and briefly became a nightclub. On January 3, 1935, a fire destroyed the building except for the field-stone foundation. The second clubhouse was constructed c.1946 but only lasted fifteen years before it burned on May 15, 1961. Following the fire of the second clubhouse, the members of what was then the North Hills Country Club began formulating plans for a new "modern" clubhouse. While new plans were being made for the "modern" clubhouse, the club operated out of a pool house known as the "Teen Building." The pool and the pool house have since been removed in 2008, citing the fact that the city did not need another pool.

The modern clubhouse was under construction from October 1962 to December 1963. The architect of the Googie style building was Raymond Branton, a local North Little Rock architect, who mainly worked in the areas of church and school architecture. The construction contract was bid out to N.P. Alessi, Inc. while the superintendent in charge of the clubhouse was Mr. A.C. Ballentine. The clubhouse was completed in December 1963 and looks identical today as the day it was finished.

National Register of Historic Places Continuation Sheet

Name of Property- Sylvan Hills Country Club Golf Course	
County and State - Pulaski County, Arkansas	
Name of multiple property listing (if applicable)	

Section number 7 Page 4

The front façade of the Country Club Clubhouse faces west and only reveals the second floor as the building is built into a hillside. However, the building is fronted by a circle drive and parking lot to the west. A sidewalk leads from the parking lot through the circle drive up to what is known as a porte-cochère, or a porch projecting over a driveway at the entrance to a building and sheltering those getting in and out of vehicles, which is offset to the right of the center of the building. This porte-cochère is the main architectural element on the main facade and is accented by the accordion shaped roof typical of the Googie style of architecture. The roofline of the porte-cochère is actually lower then the roofline of the rest of the building. Beneath the porte-cochère is a set of nine steps leading to the front entrance, which is located on the second floor of the clubhouse. The steps are open-air steps. as they traverse a small "moat" located along the west elevation and reveal the large faced concrete block. The recessed, front entrance is similar to the rest of the façade through the glass curtain wall. On either side of the recessed entrance and on either side of the aluminum-framed, glass, double-door is part of the glass curtain wall. To the right of the entranceway, is another portion of the glass curtain wall. The glass curtain wall is divided into sections made up of three smaller rows of glass divided into two sections. The lower section consists of three long panes of glass, while the upper section the glass is shaped to contour to the roofline. This arrangement of glass is consistent on the right side of the entranceway and is repeated nine times. The only exception is the first set located to the right of the entranceway where in the bottom right corner of the panel, which is only accessible from the "moat," there is a small single-action, hollow-core, aluminum doorway. The moat is accessed through a set of small steps located on the northwest corner of the building. The steps are partially concealed by the landscaping along the front facade.

The north elevation carries the glass curtain wall with it around to this elevation. The first floor of this elevation again reveals the faced concrete block. A small retaining wall runs perpendicular to the northwest corner along this elevation. A larger faced concrete block wall, roughly seven feet tall, makes an L-shape off the foundation wall. The wall originated after coming off the foundation in a perpendicular manner before turning and running back toward the northwest corner of the building. The arrangement of these walls creates an area, which is used to conceal the mechanical systems of the building, such as the a/c units. To the right of the L-shaped wall is a small one-over-one, stationary window. This stationary window is separated from three other one-over-one, stationary windows which are located to the left of a small area of faced concrete block. Located to the left of the three, one-over-one, stationary windows is a black, aluminum framed, single-action glass doorway with a single light transom window located above the door. The second floor carries much of the same elements; the glass curtain walls are separated into two sections, with each section containing six long glass panes. The two sections are separated by a small stucco covered structural pier, which supports the weight of the roof. Also located between the first and second floors along the north, east, and south elevations is a cast-concrete deck with ironwork around the outer edge that is supported by a variation of a steel floor jacks. Along the north elevation there are two supports; the first support being the L-shaped wall, while the second support is located at the northeast corner.

The east elevation is divided into eight visual bays on both the first and second floors. The first six bays continue to show use the element of the glass curtain. A structural support column separates each bay. On each of the structural columns is a wall light. The bays consist of two black, aluminum framed, one-over-one, stationary windows. The only degree of difference between these bays is that the third and sixth bays contain a black, aluminum framed, single-action glass doorway with a single light transom window located above the door. The seventh bays contains a small long, single stationary window which is adjacent to the columns separating the sixth and seventh bays. Separating the window from a single-action, aluminum door, located on the let side of the bay, is another area of faced concrete block. The eighth bay is similar to the seventh bay but lacks the doorway along the left side of the bay. In place of the doorway is another long, single stationary window before the elevation ends with a structural column located on the southeast corner of the building. The second floor is also divided into eight bays. Each bay is separated into two sections of windows similar to the front façade, with a top and bottom section. The bottom section contains three large, rectangular, stationary windows, while the top section contains

National Register of Historic Places Continuation Sheet

Name of Property- Sylvan Hills Country (Golf Course	Club
County and State - Pulaski County, Arka	nsas
Name of multiple property listing (if appl	icable)

Section number 7 Page 5

three large trapezoidal stationary windows, which match the contour of the accordion roofline that is cantilevered over the concrete deck on all elevations.

The south elevation is again divided into two bays. The first bay on the first floor contains a long, single stationary window in the southwest corner of the building. To the left of the long window is another area of faced concrete block which separates the long slender stationary window from a pair of stationary windows. A structural column centrally located on the elevation again separates the bays. The second bay is a mirrored image of the first bay. The second floor on the south elevation is identical to the second floor on the north elevation.

Tennis Courts- contributing

During the initial phase of construction for the Sylvan Hills subdivision, Justin Matthews remarked that there was not only a golf course, but also a tennis court. Though the entrance to the tennis courts may date from the period of significance, the chain link fence and possibly the court surface have been added or changed since that period. It is believed that the fieldstone constructed entrance has been left unaltered since the 1927 construction. This fieldstone and concrete porch area is covered by a small shed roof, which is supported by six Y-shaped posts. Ten concrete steps allow players to access the porch area while a chain link fence surrounds the two full-length courts with the only access on to the playing surface, coming from beneath the shed roof of the fieldstone porch.

Golf Cart Storage Building-Noncontributing

The Golf Cart Storage Building was added to the property in c. 1968. It was during this time that a local company known as the Ketterjohn Concrete Company, supplied the materials and built the concrete block building with a flat roof. Though the building reveals little ornamentation, the low profile of the building helps blend itself into the surrounding. The ground for the placement of the storage building was dug out of the hillside located right along Highway 107. Due to the height of the roadway the storage building is not visible by the passerby since the building is located below the road grade.

The front façade of the building is located to the north. Since the building's construction, the entire concrete block building has been covered with off white colored stucco. Surrounding the façade of the building is a concrete pad for easier access to and from the storage building. There are two aluminum, rolling, overhead garage doors both of which are offset from the center of the façade. The east elevation contains limited ornamentation. There are four ventilation spaces evenly spaced throughout this elevation. There is a single-action, aluminum door located on the southeast corner of the building. The south elevation contains no ornamentation and reveals only the stuccoed wall surface. The west elevation again contains only limited ornamentation. There are roughly 16 decorative ventilation ports located throughout this elevation. Before the building was covered with stucco these ports were probably decorative concrete blocks that once covered with stucco remained visible.

Maintenance Shed-Noncontributing

The Maintenance Shed is centrally located within the boundary of the golf course. This one story, metal shed was constructed c.1980 in the Plain-Traditional style of architecture with no basement or cellar. The building sits upon a continuous cast-concrete foundation and is topped with a metal gable roof. It is said that an earlier metal shed once stood in this location though dates of demolition and construction are not known.

The front façade of the building is located on the north side. The façade of the Plain-Traditional metal building contains little ornamentation with the exception of a large aluminum, rolling, overhead garage door that is centrally located on the façade. Located between the large garage door and the northwest corner of the building is a single-action, aluminum door. A metal downspout comes down from the roofline and is located between the garage door and the doorway. An aluminum-boxed cornice can be found along all four sides of the maintenance

National Register of Historic Places Continuation Sheet

	e of Property- Sylvan Hills Country Club Course
Coun	ty and State - Pulaski County, Arkansas
Name	e of multiple property listing (if applicable)

Section number 7 Page 6

shed. The east elevation contains only a large aluminum, rolling, overhead garage door that is centrally located on the elevation. The south elevation contains a small boarded-up window and a large, eleven-over-eleven stationary window with a storm window over top of it at the southwest corner of the building. Located between the windows and the southeast corner of the building there are two metal downspouts that come down from the roofline.

The west elevation also contains a large, eleven-over-eleven stationary window with a storm window and it is also located on the southwest corner. A small cluster of electrical boxes are centrally located just below the ridgeline if the building, while a small chimney is located just to the left of the electrically boxes.

Pump House #1- Noncontributing

Pump House #1 is located along Country Club Road located on the north side of the golf course. The small, Plain-Traditional building has an unknown date of construction but was built using concrete blocks. The front façade of the small building contains an aluminum, single-action door. The other three elevations consist of a blank concrete block wall surface. There is a small flat roof that covers the building.

Pump House #2 - Noncontributing

Pump House #2 is located along Club Road located on the south side of the golf course. The small, Plain-Traditional building has an unknown date of construction but was built using concrete blocks. The front façade of the small building contains an aluminum, single-action door located on the southeast corner. Located to the right of the aluminum door are two small vents located along the roofline. The other three elevations consist of a blank concrete block wall surface. A small flat roof covers the building.

Superintendent's House-Noncontributing

The Superintendent's House is located on the south side of the boundary of the golf course. This one and one half story, Ranch style brick veneered home was constructed c.1985 with no basement or cellar. The building sits upon a continuous cast concrete foundation and is topped with a multi-gabled roof. Tommy Eanes, Jim Rodgers, and P.E. Monnerlin built this home in the mid-1980s following the purchase of the property. The house was constructed for Mr. Jim and Betty Rodgers. The Rodger's family lived in the home until July 2008 when the City of Sherwood bought the property.

The front façade located on the south side of the Superintendent's House reveals three gable rooflines over each portion of the home. The first gabled roof covers the three-car garage, while the second and third gabled roof cover the front entrance and the main body of the home. The house can be accessed from a small concrete driveway leading from the golf course parking lot. The driveway leads to the three-car garage located on the southwest corner of the building. A small sidewalk leads from the concrete driveway to the recessed entranceway. The front entranceway door is centrally located in the main portion of the home and contains an aluminum, single-action door with a pair of side lights. Located on the right wall of the recessed entranceway are three, long, slender, casement windows, which can be opened from the inside of the home, using a roto operator. The windows are located on a beveled corner of the home. Another beveled edge is located at the southeast corner of the garage and the southwest corner of the recessed entrance. To the right of the front entrance is a pair of long, slender, casement windows. All of the windows throughout the house all are set with a header brick sill beneath the window opening. To the left of the front entrance is the large garage portion of the home. The front façade of the garage contains two garage doors. The first garage door located along the southeast corner of the garage consists of one

National Register of Historic Places Continuation Sheet

Name of Property- Sylvan Hills Country Club Golf Course	
County and State - Pulaski County, Arkansas	
Name of multiple property listing (if applicable)	

Section number 7 Page 7

large two car aluminum, rolling, overhead garage door. Another smaller aluminum, rolling, overhead garage door is located to the left of the larger garage door and is for the storage of a small golf cart. A small column of brick separates the two garage doors. There is a small octagonal window located below each of the ridgelines on all three of the gables. A small-boxed cornice with a aluminum cornice return can be found along this elevations roof edges. The cornice also contains aluminum fascia and soffit below the eaves.

The west elevation contains two visual bays with the first bay being incorporated by the garage. Located along the top of the wall and adjoining the eave, there are two sets of one-by-one, folding casement windows. These windows are off set to either side of the central portion of the garage. The second bay also consists of two, one-by-one folding casement windows. The first folding casement window is located toward the south end of the bay, while the second folding casement window is centrally located on the elevation. There are also two roof ventilation pipes rising from the roof on the second bay.

The north elevation continues the use of the folding casement windows. On this elevation alone, there are four sets of folding casement windows. The first window is located on the northwest corner of the home and is again a one-by-one folding casement window. Located between the window and the corner of the home, there is an electrical meter box. The second one-by-one folding casement window is centrally located on the elevation. The third and fourth folding casement windows are located to the left of the central window. These two sets of windows are one-by-one-by-one, folding casement windows. Two header bricks used in combination with a single stretcher brick is used continuously throughout this small separation and separates these two sets of windows. Located between the central window and the first one-by-one-by-one casement window is a small brick pillar used to hold a small metal fence in place as it wraps around the northeast corner and all along the east elevation. The metal fence and the brick pillars come out perpendicular from the house nearly ten feet on this elevation before turning to the east using the metal fence in combination with six brick pillars. The half story of the home contains only a bay window. The front of the bay window contains a one-by-one folding casement, while the window on either side of the bay window is a single casement window. The eaves located on this elevation contain the same elements found on the front façade including the small-boxed cornice with a aluminum cornice return, aluminum fascia and aluminum soffit located below the eaves.

The east elevation again carries many of the same elements and materials over from the previous elevations. The metal fence and brick pillars continue along this elevation using six more brick pillars. Located in the northeast corner on the east elevation is another one-by-one folding casement. Located to the left of this window is a set of glass, double doors. The door on the right is inactive, while the door on the left is the active door. To the left of these glass, double doors is another pair of folding casement windows. To the left of these folding casement windows is another set of double doors, where the door on the right is the active door and the door on the left is the inactive door. To the left of these double doors is a large brick chimney. Halfway up the chimney the brick begins to step up and inward before continuing to move upward in a continuous pattern. Located to the left of the chimney, is a single-action, glass doorway. To the left of the single doorway is another set of glass, double doors, where again the door on the right is the active door, while the door in the left is inactive. A small brick area separates the double doors from the next set of one-by-one folding casement windows. The first folding casement window is much small than the other windows located along this elevation and sits nearly three to four feet off the ground. The second small folding casement window is separated by the first window by another small area of exterior brick wall. Yet, the second small folding casement window is located at the southeast corner of the home. Directly below the second small folding casement window is where the metal fence reattaches to the building using another small brick pillar. Two small brick pillars align where the metal fence moves back west toward the home.

National Register of Historic Places Continuation Sheet

Golf Co	of Property- Sylvan Hills Country Club ourse
County	and State - Pulaski County, Arkansas
Name o	of multiple property listing (if applicable)

Section number 7 Page 8

Integrity

Overall, the Sylvan Hills Golf Course retains remarkable integrity for a course that has gone through a tough period of time in the world of entertainment and sports facilities in Arkansas and the United States. Only small changes have taken place in the golf course's 83 years of history. The golf course and the tennis courts appear almost exactly as they did when constructed in 1927. The alterations that have occurred over the last 83 years consist of a redesign of the golf course in 1977. In looking through the plat map of the course in 1927 to the arrangement of the course today, only two holes have been altered in their arrangement. These two holes can be found along the north boundary of the course around the area where development cut between Holes 13 and 14. The only other major addition to the course is the addition of the Superintendent's House located between Holes 6 and 7, though the course has always played around this area of the course. The surrounding area looks very similar to the way it did when the golf course was constructed. This is in part because the golf course the central attraction for the development of the Sylvan Hills subdivision and housing and development was meant to taken place around the perimeter of the course.

Sylvan Hills Country Club Golf Course Name of Property	Pulaski County, Arkansas County and State
8. Statement of Significance	County and Santo
Applicable National Register Criteria (Mark "x" in one or more boxes for the criteria qualifying the property for National Register listing.)	Levels of Significance (local, state, national) Local
A Property is associated with events that have made a significant contribution to the broad patterns of our history.	Areas of Significance (Enter categories from instructions) Entertainment/Recreation
☐ B Property is associated with the lives of persons significant in our past.	
C Property embodies the distinctive characteristics	
of a type, period, or method of construction or represents the work of a master, or possesses high artistic values, or represents a significant and distinguishable entity whose components lack individual distinction.	Period of Significance c. 1927-1960
□ D Property has yielded, or is likely to yield, information important in prehistory or history.	
Criteria Considerations (Mark "x" in all the boxes that apply.)	Significant Dates c. 1927, 1946
Property is: A owned by a religious institution or used for religious purposes.	
☐ B. removed from its original location.	Significant Person (Complete if Criterion B is marked)
 C. birthplace or grave of a historical figure of outstanding importance. D a cemetery. 	Cultural Affiliation (Complete if Criterion D is marked)
☐ E a reconstructed building, object, or structure.	
☐ F a commemorative property	
☐ G less than 50 years of age or achieved significance within the past 50 years.	Architect/Builder Robert Trent Jones Sr. Justin Matthews
Narrative Statement of Significance (Explain the significance of the property on one or more continuation sheets.)	
9. Major Bibliographical References	
Bibliography (Cite the books, articles, and other sources used in preparing this form on one	or more continuation sheets.)
Previous documentation on file (NPS): preliminary determination of individual listing (36 CFR 67) has been requested previously listed in the National Register Previously determined eligible by the National Register designated a National Historic Landmark	Primary location of additional data: State Historic Preservation Office Other State Agency Federal Agency Local Government University Other
designated a National Historic Landmark	Other Name of repository:

recorded by Historic American Engineering Record #

National Register of Historic Places Continuation Sheet

Name of Property- Sylvan Hills Country Club Golf Course		
Cour	nty and State - Pulaski County, Arkansas	
Nam	e of multiple property listing (if applicable)	

Section number 8 Page 1

SIGNIFICANCE

The Sylvan Hills Country Club Golf Course is being nominated for inclusion in the National Register of Historic Places under Criterion A, with local significance, for its association with entertainment and recreation, through golf, in the subdivision of Sylvan Hills and the City of Sherwood. At the time when the Sylvan Hills Country Club was developing in the middle of the 1920s, the sport of golf was also beginning to develop and become popular with the public. It is also during this time that golf course design was in its "goldern era" which ended in 1931. The history of this golf course also represents a significant contribution to the growth of recreation and entertainment in Sherwood, Arkansas, dating from its construction in 1927.

Elaboration

Prior to 1888, golf was a sport that was talked about throughout the United States but was still not a common recreational activity. It was not even until the middle of the nineteenth century that the game of golf took its current shape with the standardization of a typical round of eighteen holes.⁶ "Golf underwent rapid growth in [the] northeastern United States between 1888 and 1900, and then dispersed throughout the country by 1920."7 It is during this disbursement of golf throughout the country that the sport entered into the social and recreation avenues for the people of Arkansas. In 1915, the Arkansas State Golf Association was established. The President was Mr. J. E. England of Little Rock and seven Arkansas country clubs with golf courses were present at the first meeting: the Little Rock Country Club, the Pine Bluff Country Club, the Jonesboro Country Club, the Hot Springs Country Club, the Texarkana Country Club, the Ft. Smith Country Club, and the Helena Country Club. It was following this meeting that golf continued to expand into the larger populated and higher income areas bringing with it the mantra of an elitist image. It was during the early years of the 1900s that golf continued to grow in its popularity until the advent of World War I. Consequently, the popularity for the sport waned little during this brief period, as it marked "an unparalleled growth in the sport during the 1920s." 8 It was shortly after this meeting that the Sylvan Hills Country Club was built and it is among the oldest golf courses in Arkansas. With the construction of the Sylvan Hills Golf Course in 1927, the course fell into one of the busiest times for the construction of golf courses, which fell between 1923 and 1929, when "more than 600 new golf courses were built annually." It is also unique to the period and style in which the golf course and subdivision grew up around the golf course. It is stated in the article entitled "Evolution of American Golf Facilities that for the last fifteen years, starting roughly in 1970, that there was a rise in a "golf-focused community-the resort and residential development built around newly constructed golf courses."10 In the case of Sylvan Hill Country Club, they were ahead of the times with regard to the development of the subdivision around the golf course.

The property's original development was as "The Sylvan Hills Country Club" using a three-year obligation at 7% with Real Estate Bonds dated January 1, 1927, secured though the Sylvan Hills Improvement Corporation. The Advertisement for Investment in this development described the property as follows: "The club property consists of a 120-acre plot of ground and a magnificent field stone clubhouse and swimming pool, four other buildings, and an 18-hole golf course which has been pronounced one of the finest in the state." 11

⁶ Adams, Robert.L.A. and John F. Ronney, Jr., "Evolution of American Golf Facilities," Geographical Review 75 (Oct. 1985): 420.

⁷ Ibid. 419.

⁸ Ibid, 423.

⁹ Ibid.

¹⁰ Ibid. 420.

¹¹ Metropolitan Trust Company, "We Recommend for Investment" In the files of the Arkansas Historic Preservation Program.

National Register of Historic Places Continuation Sheet

Name of Property- Sylvan Hills Country Club Golf Course		
County	and State - Pulaski County, Arkansas	
Name	of multiple property listing (if applicable)	

Section number 8 Page 2

It was Justin Matthews, a land developer and homebuilder, who truly understood that such an attraction would benefit home development in the North Little Rock area. The Justin Matthews Co. advertisement as a builder of fine homes stated that "in five years nearly seven million dollars have been put into homes, schools, country club and the installation of city conveniences" in Park Hill and Sylvan Hills. Having already platted the area and constructed the clubhouse, golf course and tennis courts, much of the design work had already been completed. It is believed that Justin Mattews was the designer of the golf course since it was his plat map that illustrates both the golf course and residential arrangement.

Justin and Agnes Matthews transferred ownership of the Sylvan Hills property, consisting of land and a clubhouse, to the Sylvan Hills Improvement Corporation for \$132,500. This deed was a land transfer transaction and contained no mention of a land restriction for a golf course. The deed survey data contained three exceptions, the commercial lot 224, the Park Hill Addition Block 320 and the north commercial/residential land block. The financial information contained in this deed was interesting because future deed transactions reveal the impact of the 1930's Depression on this property. The deed transactions consisted of a cash-in-hand down payment of \$70,500, a note of \$19,800 to be paid at the rate of \$150 each month for 11 years beginning January 1, 1928, and ending January 1, 1938. A second note of \$12,200 to be paid on or before January 1, 1930, and three notes of \$10,000 each payable on or before January 1, 1933. 12 For the state of Arkansas, often regarded as a slow developing rural state with limited finances, this investment in the future of the property north of the river was truly noteworthy. It is obvious that Justin Matthews believed in this area and considered the golf course property worth the financial risk. One could say that the construction of the course was economically viable in part because of the property value that the course creates for the residential lots. In doing so, the Sylvan Hills Country Club Golf Course became the second oldest golf course in the greater Little Rock area. The oldest golf course is still the Country Club of Little Rock, which was founded in 1902. Other historic golf courses include the Camp Robinson Golf Course (1940) and the Fort Roots Golf Course, known as Emerald Park today which was built in the 1940s. All other golf courses in the area were built after 1960, with the majority of them constructed in the 1990s.

The Club and golf course operated successfully until the effect of the 1930's Depression resulted in the sale of the property to a group of executives who operated it as a nightclub. It was a rough several years for both private and public golf courses throughout the Untied States. The lack of income brought in by both the general public and the members played heavily into the amount of recreation that a person was willing to do. This was a nationwide problem that effected almost every recreational opportunity, especially golf. However, on January 3, 1935, a fire destroyed the clubhouse building except for the field-stone foundations. Following the fire the United States was consumed with the Depression of the 1930's and World War II. Older members said they occasionally saw cows grazing on the neglected fairways. The golf course was closed during the years of World War II, 1941- 1945, and Mr. R. J Ratcliff operated the land for quail and bird hunting.

Following the conclusion of World War II much was needed in the rehabilitation of the golf course. It is also at this time, that the City of Sherwood took the next step into becoming an entitiy all to its own, when it became incorperated in 1948¹³. A group of the original members of the Club, returning as war veterans, lead by M.S. McCord, reorganized the Club and made plans to repurchase the land. Life in the U.S. was beginning again for our soldiers and the club—they needed each other for rebuilding of both the club and the golf course. As part of the rebuilding that needed to take place, a new one story club house building was constructed on the original stone foundation that was left following the fire in 1935. The golf course was rehabilitated due to the years of neglect that had all but destroyed the greens and fairways. The original golf course of 1927 was listed at 7,400 yards and

¹² Pulaski County: Warranty Deed #51109; 3-19-1927.

¹³ Cary Bradburn, On the Opposite Shore: The Making of North Little Rock (Marceline, MO: Walsworth Publishing Company, 2004), 228.

National Register of Historic Places Continuation Sheet

Name of Property- Sylvan Hills Country Club Golf Course		
County and State - Pulaski County, Arkansas		
Name of multiple property listing (if applicable)		

Section number 8 Page 3

the re-designed course of 1946 was shortened to 6,400 yards in length. Again, citizens of the area of North Little Rock/Sherwood demonstrated their belief in the value of this property. Though the property values of the lots sold for residential development never became a tried and true investment for the club, it helped gather patrons which would continue to fight to keep the club open in the following years.

Though the time period directly following World War II was slow in helping to finance the Country Club and golf course, the Country Club turned to a different method in acquiring money to keep the golf course up and running. Many churches and politicians, because of the crime that followed this activity in other states, disapproved of gambling in Arkansas. However, money was tight and financing of a country club and its operation of the golf course was not easy to manage. It was known, at the time, that country clubs could support their overhead with slot machines and that the Sylvan Hills Country Club was no exception to this form of generating money. It is stated that members paid an expensive initial joining fee but there were no dues. The slot machines quietly generated enough income to cover expenses and also create a little profit. This practice worked for years but trouble began when Governor Winthrop Rockefeller took action to clean up the gambling in Hot Springs and also began to clean up other areas of the state. With a tip that the Club was to be raided, a few individuals took the slot machines to a wooded area in the middle of the golf course and buried them. The machines were discovered, confiscated, and future financing of club expenses was modified. A couple of machines remained in the club basement until the second clubhouse fire in 1961. Firefighters broke the remaining machines and with newspaper coverage of their existence, the use of gambling at North Hills to generate revenue was stopped and the "gamblers" of the Club were back to golf, cards, and the risks required to develop this area with their businesses.

The July 14, 1950, Pulaski County Court House Special Warranty Deed showed there was "a land swap" between Metropolitan Trust Company (Matthews) and Sylvan Hills Development Corporation (Club) to plat lots on the south side of the golf course. He is noted that Dr. Richard Hardin was the first to purchase property for his residence, Lots 3 & 4. At the same time, the Metropolitan Trust Company gave \$10 plus \$10,000 to the Club for a strip of land 40' x 659' on the north of the previously noted Park Hill Addition survey exception in exchange for Club property with frontage on Club Road. This land swap allowed Metropolitan Trust Company to plat three additional residential lots (Lots 1-3) to make 9 lots from the Park Hill Addition Block 320. This block of lots allowed for the first homes along the perimeter of the golf course to be built.

The Little Rock Air Force Base was established in Jacksonville during the 1950s and area housing was in demand as hundreds of new people moved to the area. Until that time, Sherwood was considered a small farming town with a population below 700 people. During these years, the Club and the town grew and the building was remodeled several times to make improvements to the dining room and bar facilities. In the early 1950s the golf course was renovated to allow play of the fairways on level ground. In 1956 the club name was changed from "Sylvan Hills Country Club" to "North Hills Country Club". It was another sad day in the history of the property when the clubhouse burned for the second time on May 15, 1961. The cause of the fire was never determined but many believed that it was due to sparks from the large fireplace feature of the building. Within weeks, Mr. G. M. Rozzell, Club President, formulated plans for the rebuilding of the Club House.

With insurance money, the Club constructed the "Teen Building" immediately behind the swimming pool. The Club operated out of this smaller building as the new "modern" clubhouse, designed by the architect Raymond Branton, was under construction. N.P. Alessi, Inc. was contracted to construct the building while Mr. A.C. Ballentine was the superintendent in charge of the clubhouse construction. Construction began in October 1962 and the building was completed December 1963. The "modern" clubhouse was expensive to build. The clubhouse cost approximately \$300,000 and approximately \$100,000 was in the roof construction.

¹⁴ Pulaski County Deed Record Book 324, pg. 497.

National Register of Historic Places Continuation Sheet

Name of Property- Sylvan Hills Country Club Golf Course		
County and State - Pulaski County, Arkansas		
Name of multiple property listing (if applicable)		

Section number 8 Page 4

The cart paths evolved as the Club grew. The paths were originally rock and compacted dirt eventually getting paved with an asphalt slurry surface. As money became available for improvements, the cart paths were upgraded with asphalt or concrete surfacing. Another improvement that evolved was the addition of sprinkler lines for watering the greens and fairways. Natural springs exist under several parts of the property and this water was used to keep the golf course green during the hot summer days in Arkansas.

In 1977 Robert Trent Jones, Sr. of New Jersey, known as one of the leading golf course architects in the world, was contacted to consider a re-building of the existing greens from the base up to the playing surface with new sand traps and tee boxes on the club's golf course. Other than the 1950's improvements, much of the original course built in the 1920s could no longer sustain the tremendous golfing activity of the members. The original greens did not have a base for good drainage and the most extensive work was planned for the north nine holes, with the new sprinkler system becoming completely automated. The total cost of the project was to be approximately \$800,000, when the project was completed. There were no another Robert Trent Jones, Sr. designed golf courses in Arkansas and this was a great honor to North Hills to be first.

Everything was progressing for the Club until time to finalize the loan for the golf course improvements. Costs for the project had over run the original estimate for the improvements. Another real financial problem was the interest rates in Arkansas during the 1970s—the rates increased to 18% due to inflation in the economy. This extremely high rate was quoted to the Club Board members by the bank when the Club tried to obtain permanent financing. The U.S. was in a recession and it had its effect on the Club debt and membership. The governing Club Board struggled to keep the property out of foreclosure, yet even during these tough economic times the course was able to keep the doors open thanks to the dedicated patrons of the golf course.

The members sold the club property in 1983 to Club Properties, Inc., a wholly owned subsidiary of Club Corporations of America with headquarters in Dallas, Texas. This organization operated the Club until the U.S. experienced another recession due to high oil prices in the 1980s. Club Corporations of America determined that it would be in the best interest of the company to downsize by selling off club properties that were in the lower range of profit.

Club Properties, Inc., purchased the club March 13, 1987. Jim Rodgers, Tommy Eanes, and P.E. "RIP" Munnerlyn owned Club Properties, Inc. They operated the Club until it was closed in the summer of 2007. Club Properties, Inc., announced the pending closure of the North Hills Country Club on May 6, 2007, due to a statement of "Debt versus Income" and an unsolicited offer for \$5.1 million from Ron Campbell to purchase the property for development as a residential neighborhood.

Many interested citizens in Sherwood actively worked to save this beautiful green space and golf course in the middle of the city with such a long history. On July 21, 2008, the Sherwood City Council approved an ordinance authorizing the settlement of all litigated claims related to the property and structures commonly referred to as North Hill Country Club thereby facilitating the purchase of this property for the City of Sherwood. The Greens at North Hills Municipal Golf Course is scheduled to open in the spring of 2010.

The idea that the once private country club would become utilized as a public course fits into the general trend set throughout the United States. Public golf facilities have made a large jump in number the last three decades as the demand for golf has again risen. Yet, the same can be said during the Club's private ownership days as it was commonly shown that in the south, in particular Arkansas, there was a higher number of private golf course compared to public. This is in part because Arkansas has seen higher golf course numbers because of the building of golf courses for resort and residential communities similar to that found at Sylvan Hills. Though the residential

¹⁵ Adams, 427.

National Register of Historic Places Continuation Sheet

Name of Property- Sylvan Hills Country Clu Golf Course		
County a	nd State - Pulaski County, Arkansas	
Name of	multiple property listing (if applicable)	

Section number 8 Page 5

development grew around the golf course and brought the course notoriety, the idea that the residential lots would bring money to the club or course never really came to fruition, in part because of the national epidemics that plagued the country. Yet, what the residential lots did contribute was community that is willing to fight to see an early golf course remain open and available for the public to see and taken part in.

Even with the development of golf courses following the construction of the Sylvan Hills Country Club, the oldest golf course in the area is still the Country Club of Little Rock, which was founded in 1902. Other historic golf courses include the Camp Robinson Golf Course (1940) and the Fort Roots Golf Course, known as Emerald Park today which was built in the 1940s. These three older golf courses (Camp Robinson, Fort Roots, and the Little Rock Country Club) were all private courses and restricted the use of the course. This is especially true for the Fort Roots and Camp Robinson courses, which were set aside for military and Veteran Affairs personel only. All other golf courses in the area were built after 1960, with the majority of courses being constructed in the 1990s due to the advent of the resort golf course development.

STATEMENT OF SIGNIFICANCE

The Sylvan Hills Country Club Golf Course is being nominated for inclusion in the National Register of Historic Places under Criterion A, with local significance, for its association with entertainment and recreation, through golf, in the subdivision of Sylvan Hills and the City of Sherwood. At the time when the Sylvan Hills Country Club was developing in the middle of the 1920s, the sport of golf was also beginning to develop and become popular with the public. It is also during this time, that golf course design was in its "golden era" which ended in 1931. The history of this golf course also represents a significant contribution to the growth of recreation and entertainment in Sherwood, Arkansas, dating from its construction in 1927.

National Register of Historic Places Continuation Sheet

Name of Property- Sylvan Hills Country Club Golf Course

County and State - Pulaski County, Arkansas

Name of multiple property listing (if applicable)

Section number 9 Page 1

BIBLIOGRAPHY

Bradburn, Cary. On the Opposite Shore: The Making of North Little Rock. Marceline, MO: Walsworth Publishing Company, 2004.

Robert.L.A Adams, and John F. Ronney, Jr., "Evolution of American Golf Facilities," Geographical Review 75. Oct. 1985.

Metropolitan Trust Company, "We Recommend for Investment" In the files of the Arkansas Historic Preservation Program.

Pulaski County Deed Record Book 324, pg. 497

Pulaski County: Warranty Deed #51109; 3-19-1927.

Name of Property		County ar	nd State	
10. Geographical Data				
Acreage of Property 106				
UTM References (Place additional UTM references on a continuation sheet.)				
		3		
Zone Easting Northing		Zone	Easting	Northing
		4 🖂	See continuation sh	_
Verbal Boundary Description Describe the boundaries of the property on a continuation sheet.)			see continuation sn	eet
Boundary Justification Explain why the boundaries were selected on a continuation sheet.)				
1. Form Prepared By				
name/title Linda Gunn / Edited by: Travis Ratermann, Survey Historian	1			
rganization Arkansas Historic Preservation Program		date	June 30, 2010)
				7.4
	t	elephone	501-324-987	4
	state	elephone AR	zip code	72201
treet & number 323 Center Street 1500 Tower Building ity or town Little Rock		•		
treet & number 323 Center Street 1500 Tower Building ity or town Little Rock Additional Documentation		•		
treet & number 323 Center Street 1500 Tower Building ity or town Little Rock Additional Documentation ubmit the following items with the completed form:		•		
treet & number 323 Center Street 1500 Tower Building ity or town Little Rock Additional Documentation ubmit the following items with the completed form:		•		
treet & number 323 Center Street 1500 Tower Building ity or town Little Rock Additional Documentation ubmit the following items with the completed form: Continuation Sheets		•		
treet & number 323 Center Street 1500 Tower Building ity or town Little Rock Additional Documentation ubmit the following items with the completed form: Continuation Sheets	state	•		
treet & number 323 Center Street 1500 Tower Building ity or town Little Rock Additional Documentation ubmit the following items with the completed form: Continuation Sheets	state	AR	zip code	
ity or town Little Rock Additional Documentation ubmit the following items with the completed form: Continuation Sheets A USGS map (7.5 or 15 minute series) indicating the property's A Sketch map for historic districts and properties having large acceptance.	state	AR	zip code	
Additional Documentation Submit the following items with the completed form: Continuation Sheets A USGS map (7.5 or 15 minute series) indicating the property's	state	AR	zip code	
Additional Documentation ubmit the following items with the completed form: Continuation Sheets A USGS map (7.5 or 15 minute series) indicating the property's A Sketch map for historic districts and properties having large acceptation of the property. Representative black and white photographs of the property.	state	AR	zip code	
Additional Documentation about the following items with the completed form: Continuation Sheets A USGS map (7.5 or 15 minute series) indicating the property's A Sketch map for historic districts and properties having large action of the property. Chotographs Representative black and white photographs of the property. Additional items Check with the SHPO or FPO for any additional items.)	state	AR	zip code	
Additional Documentation about the following items with the completed form: Continuation Sheets A USGS map (7.5 or 15 minute series) indicating the property's A Sketch map for historic districts and properties having large acceptative black and white photographs of the property. Additional items Check with the SHPO or FPO for any additional items.)	state	AR	zip code	
A USGS map (7.5 or 15 minute series) indicating the property's A Sketch map for historic districts and properties having large achotographs Representative black and white photographs of the property. Additional items Check with the SHPO or FPO for any additional items.)	state	AR	zip code	
Additional Documentation Submit the following items with the completed form: Continuation Sheets Maps A USGS map (7.5 or 15 minute series) indicating the property's A Sketch map for historic districts and properties having large at Photographs Representative black and white photographs of the property. Additional items Check with the SHPO or FPO for any additional items.) Property Owner Complete this item at the request of SHPO or FPO.)	state	AR	zip code	

Pulaski County, Arkansas

Sylvan Hills Country Club Golf Course

Paperwork Reduction Act Statement: This information is being collected for applications to the National Register of Historic Places to nominate properties for listing or determine eligibility for listing, to list properties, and to amend existing listing. Response to this request is required to obtain a benefit in accordance with the National Historic Preservation Act, as amended (16 U.S.C. 470 et seq.)

Estimated Burden Statement: Public reporting burden for this form is estimated to average 18.1 hours per response including time for reviewing instructions, gathering and maintaining data, and completing and reviewing the form. Direct comments regarding this burden estimate or any aspect of this form to the Chief, Administrative Services Division, National Park Service, P. O. Box 37127, Washington, DC 20013-7127; and the Office of Management and Budget, Paperwork Reductions Projects (1024-0018), Washington, DC 20303.

National Register of Historic Places Continuation Sheet

Nam	ne of Property- Sylvan Hills Country Club Golf Course
Cour	nty and State - Pulaski County, Arkansas
Nam	ne of multiple property listing (if applicable)

Section number 10 Page 1

GEOGRAPHICAL DATA

UTM

- 1. Zone 15 Easting 570129 Northing 3853284
- 2. Zone 15 Easting 570599 Northing 3853189
- 3. Zone 15 Easting 570869 Northing 3853182
- 4. Zone 15 Easting 570867 Northing 3853988
- 5. Zone 15 Easting 570702 Northing 3853988
- 6. Zone 15 Easting 570351 Northing 3853869
- 7. Zone 15 Easting 570298 Northing 3853706

VERBAL BOUNDARY DESCRIPTION

All that part of the NW ½ of Section 7, Township 2 North, Range11 west, east of Arkansas and Missouri Highway, except the NW ½, NW1/4, NE1/4, NW1/4; N ½, NW ½, NW ¼, SW ¼, SW ¼, NW ¼; Lots 1 to 9, inclusive Block 320, Park Hill Addition to North Little Rock, Arkansas, and except 25 foot strips off the North, East, and South sides used as public roads, and except Lots 1 to 8, inclusive, block 6, County Club Park Addition to the City of Sherwood in Pulaski County, Arkansas.

Less and Except the Following Described:

A tract of land lying in the NW ½, NE ¼, NW ¼ of Section 7, Township 2 North, Range 11 West in the City of Sherwood, Pulaski County, Arkansas, more particularly described as follows: Beginning at the Northeast corner of Lot 18, Fairway Park Addition in the City of Sherwood and being on the South right of the way line of Club Road (50 foot right of way); Thence south 89 degrees 45 minutes east along the said south right of way line of Club Road for 218.0 feet to a point; Thence south 36 degrees 12 minutes 25 seconds west for 82.14 feet to a point; Thence south 37 degrees 37 minutes 50 seconds west for 282.90 feet to a point on the east line of Lot 16 of said Fairway Park Addition; Thence north 00 degrees 38 minutes 25 seconds east along the east line of Lots 16, 16-a, 17, 17-a, and 18 of said Fairway Park Addition for 291.30 feet to the point of the beginning. (This tract includes Lots 1 and 2 North Hills Club Addition to the City of Sherwood.

And

A tract of land lying in the NE ½, NW ¼, of Section 7, Township 2 North, Range 11 West in the City of Sherwood, Pulaski County, Arkansas more particularly described as follows: Starting at the Northwest corner of Lot 1, Block 6, Country Club Park, Sherwood, Arkansas; Thence North 89 degrees 45 minutes west along the south right of way line of Club Road (50 foot right of way) for 104.44 feet to the point of beginning; Thence south 23 degrees 53 minutes 50 seconds west for 294.67 feet to a point; thence south 01 degree 48 minutes 50 seconds west for 88.6 feet to a point; Thence south 05 degrees 39 minutes 30 seconds east for 275.10 feet to a point; Thence north 74 degrees 32 minutes 45 seconds west for 550.60 feet to a point on the said south right of way line of Club Road; Thence south 89 degrees 45 minutes east along the said south right of way line of Club Road for 332.87 feet to the point of beginning. (This tract includes Lots 9 through 25, 25a and the public street dedicated as Club Circle, North Hills Club Addition to the City of Sherwood).

And

National Register of Historic Places Continuation Sheet

Name o	of Property- Sylvan Hills Country Club Golf Course
County	and State - Pulaski County, Arkansas
Name o	of multiple property listing (if applicable)

Section number 10 Page 2

A tract of land lying in the SE 1/4, SE 1/4, NW 1/4, of Section 7, Township 2 North, Range 11 west in the City of Sherwood, Pulaski County, Arkansas, more particularly described as follows: Beginning at the Southwest corner of lot 35, block 320, Park Hill Addition to the City of Sherwood and being on the North right of way line of Country Club Road lying 25 feet north of the center of said Section 7, Township 2 North, Range 11 west; thence north 00 degrees 30 minutes 30 seconds east along the east line of said SE 1/4, SE 1/4, NW 1/4, for 253 feet to a point; Thence north 88 degrees 54 minutes 25 seconds west for 185.09 feet to a point; thence south 17 degrees23 minutes 40 seconds east for 268.72 feet to a point on the said north right of way line of Country Club Road; thence south 89 degrees 57 minutes east along the said north right of way line of Country Club Road for 102.48 feet to the point of beginning (This tract is platted as lots 6,7, and 8 North Hills Club Addition to the City of Sherwood.)

And

A tract of land lying in the SW ¼, SE ¼, NW ¼ of Section 7, Township 2 North, Range 11 west, in the City of Sherwood, Pulaski County, Arkansas, more particularly described as follows: Starting at the Southeast corner of Lot 1, Block 320, Park Hills Addition to the City of Sherwood, Arkansas; thence south 89 degrees 57 minutes east along the north right of way line of Country Club Road (50 foot right of way) for 506.5 feet to the point of the beginning; thence continuing south 89 degrees 57 minutes east along the said north right of way line of Country Club Road for 112 feet to a point; thence north 04 degrees 20 minutes 40 seconds west for 135 feet to a point; thence south 72 degrees 00 minutes 25 seconds west for 101.84 feet to a point; thence south 02 degrees 43 minutes 40 seconds west for 103.17 feet to the point of beginning. (This tract is platted as Lot 5 North Hills Country Club Addition to the City of Sherwood.)

And

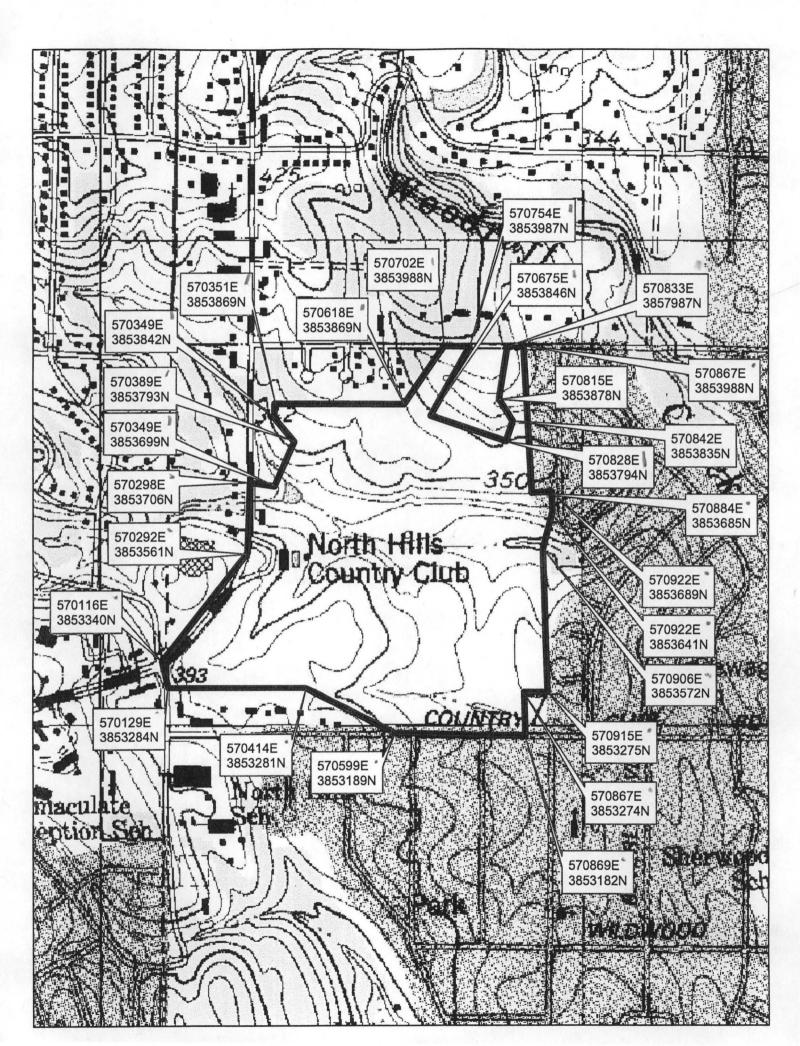
A tract of land lying in the S ½, S ½, of NW ¼ of Section 7, Township 2 North, Range 11 west in the City of Sherwood, Pulaski County Arkansas, more particularly described as follows: beginning at the southeast corner of Lot 1, Block 320, Park Hill Addition to the City of Sherwood, Arkansas; thence south 89 degrees 57 minutes east along the north right of way line of County Club Road (50 foot right of way) For 342 feet to a point; thence North 62 degrees 40 minutes 40 seconds west for 179.52 feet to a point; thence north 75 degrees 10 minutes 10 seconds west for 187.09 feet to the northeast corner of said lot 1, block 320, Park Hill addition; thence south 00 degrees 43 minutes 30 seconds west along the east line of said lot 1, block 320, Park Hill Addition for 130 feet to the point of beginning. (This tract includes lots 3 and 4 North Hills Club Addition to the City of Sherwood)

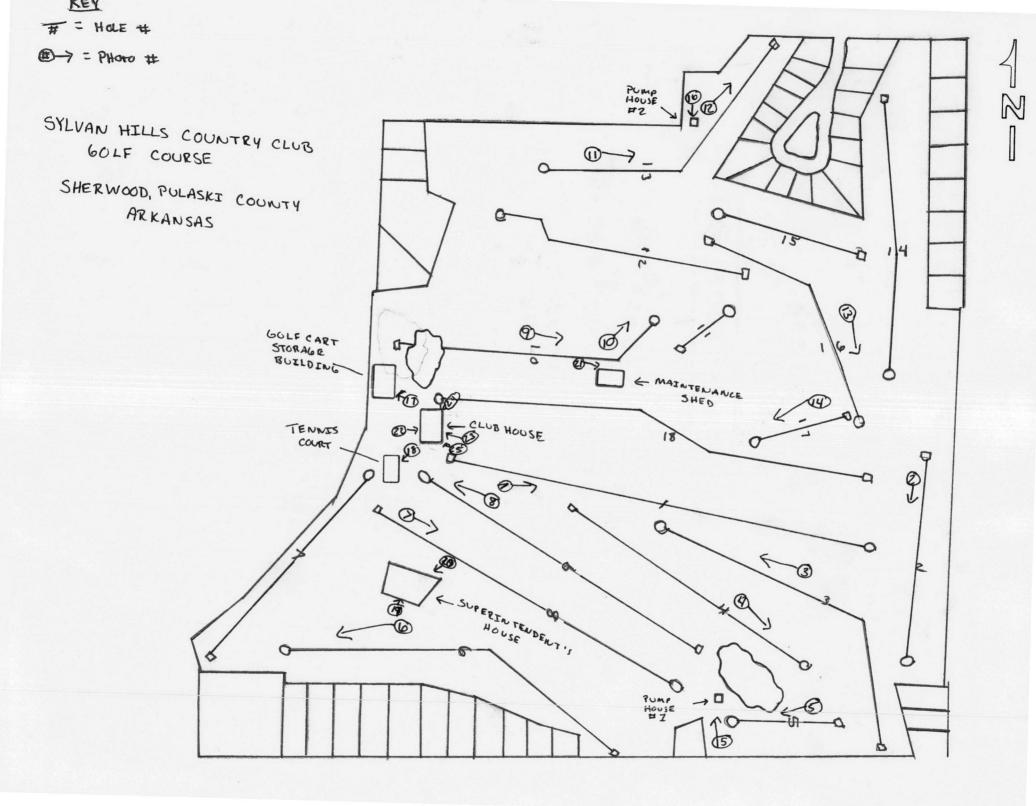
And

A tract of land lying in the NW ¼, NW1/4 of Section 7, Township 2 North, Range 11 west, in the City of Sherwood, Pulaski County, Arkansas, more particularly described as: Starting at the intersection of the east right of way line of Arkansas State Highway 107 (60 foot right of way) and the south right of way line of Club Road (50 foot right of way); thence south along the east right of way line of state Highway 107 for 307.90 feet to eh point of beginning; thence continuing south along the said east right of way line of State Highway No. 107 for 597.32 feet to a point; thence north 84 degrees 26 minutes 10 seconds east for 185.55 to a point; thence north 13 degrees 22 minutes 10 seconds east for 276.22 feet to a point; thence north 50 degrees 50 minutes 50 seconds west for 110.19 feet to a point; thence north 01 degrees 52 minutes 50 seconds west for 240.50 feet to a point; thence north 89 degrees 45 minutes 35 seconds west for 152.20 feet to the point of beginning. (This tract is platted as lots 26 through 29 North Hills Club Addition to the City of Sherwood.)

BOUNDARY JUSTIFICATION

The boundary contains the core of the golf course and the surrounding buildings and their immediate settings.







- 1) SYLVAN HILLS COUNTRY CLUB GOLF COURSE
- 2) PULASKI COUNTY, ARKANSAS
- 3) TRAVIS RATERMANN
- 45 11/17/2009
- 5) ARKANSAS HISTORIC PRESERVATION PROGRAM, LITTLE ROCK, ARRANSAS
- 6) PHOTO OF THE IST HOLE FATRWAY FROM THE WHITE TEE BOX. CAMERA FACENO SOUTH.
- 7) #1



- IS SYLVAN HILLS COUNTRY CLUB GOLF COURSE
- 2) PULASKI COUNTY, ARKANSAS
- 3) TRAVIS RATERMANN
- POOS 11/11/64
- S) ARKAWSAS HISTORIC PRESERVATION PROGRAM, LITTLE ROCK, ARKAWSAS
- b) PHOTO OF HOLE #2 FROM THE TEE BOX NOTICING THE ALTEGNMENT OF THE TREES AROUND THE FATRWAY.
- 7) #2




D'SYLVAN HILLS COUNTRY CLUB GOLF COURSE

- 2) PULASKI COUNTY, ARKANSAS
- 3) TRAUTS RATERMANN
- \$ 11/17/2009
- 5) ARKANSAS HISTORIC PRESERVATION PROBRAM, LITTLE ROCK, ARKANSAS
- 6) PHOTO OF HOLE #3 APPROACH TO THE GREEN, NOTICE THE SAND TRAP LOCATED TO THE LEFT
- 7) #3



DSYLVAN HILLS COUNTRY CLUB GOLF COURSE

- 2) PULASKI COUNTY, ARKAWSAS
- 3) TRAVIS RATERMAN
- 4) 11/17/2009
- 5) ARKANSAS HISTORIC PRESERVATION PROGRAM, LITTLE ROCK, AKANSAS
- ADDS A TOUCREASED MARGIN FOR ERROR FOR THE HOLE.
- 7) # 4



SYLVAN HILLS COUNTRY CLUB GOLF COURSE

- PULASKI COUNTY, ARKANSAS
- TRAVES RATERMANN
- 11/17/2009
- AREANSAS HISTORIC PRESERVATION PROGRAM, LITTLE ROCK, ARKAN SAS
- THE GREEN.
- 7) ± 5



SYLVAN HILLS COUNTRY CLUB GOLF COURSE

) PULASKI COUNTY, ARKAN SAS

STRAUTS RATERMANN

1) 11/17/2009

SS ARKANSAS HISTORIC PRESERVATION PROGRAM, LITTLE ROCE, ARKANSAS

6) PHOTO OF THE GREEN AND SAND TRAPS SURROUNDING THE GREEN ON HOLE IT IS



- SYLVAN HILLS COUNTRY CLUB GOLF COURSE
- PULASKI COUNTY ARKANSAS
- TRAVES RATERMANN
- 11/17/2009
- ARKANSAS HISTORIC PRESERVATION PROGRAM, LITTLE ROCK, ARKANSAS
- S PHOTO OF THE FAIRWAY ON HOLE #8, NOTICE THE BRIDGE CRUSING THE SMALL STREAM
- 15 # 7



PULASKI COUNTY, ARKANSAS


TRAVIS RATERMANN

11/17/2009

ARKANSAS HISTORIC PRESERVATION PROGRAM, LITTLE ROCK, ARKAWSAS

PHOTO OF THE APPROACH TO THE GREEN ON HOLE #9 . HIDBENBEHIND THE TREE IN THE FORE FRONT IS THE CLUB HOUSE.

75 #8



-) SYLVAN HILLS COUNTRY CLUB GOLF COURSE
- D PULASKI COUNTY, ARKANSAS
- S TRAVIS RATERMANN
- 13 11 117 1 2009
- ARKANSAS HISTORIC PRESERVATION PROGRAM, LITTLE ROCK, ARKANSAS
- PHOTO OF THE FATRWAY ON HOLE # 10. ALSO NOTICE THE MAINTENANCE SHED TO THE RIGHT.
- 71 #9



- SYLVAN HILLS COUNTRY CLUB GOLF COURSE
- D PULASKI COUNTY, ARKANSAS
- TRAUTS RATERMANN
- P005/11/11/6
- S ARKANSAS HISTORIC PRESERVATION PROGRAM LITTLE ROCK, ARKANSAS
- OF THE LANDSCAPE ON HOLE # 10 LEADING TOWARD THE ELEVATED
- 75 # 10



- 1) SYLVAN HILLS COUNTRY CLUB GOLF COURSE.
- 2) PULASKI COUNTY, ARKANSAS
- 33 TRAUTS RATERMANN
- 4) 11/17/2009
- S) ARKANSAS HISTORIC PRESERVATION PROGRAM, LITTLE ROCK, ARKANSAS.
- 6) PHOTO OF THE FAIRWAY ON HOLE #13



> PULASKI COUNTY, ARKANSAS

STRAVIS RATERMANIN

11/17/2009

ARKANSAS HISTORIC PRESER VATION PROGRAM, LITTLE ROCK, ARKANSAS

0) PHOTO OF THE GREEN ON HOLE H B

沙世尼



PULASKE COUNTY, ARKAWSAS


TRAVIS RATERMANN

111112509

AREANSAS HISTORIC PRESERVATION PROGRAM, LITTLE ROCK, ARKANSAS

PHOTO OF THE GREEN ON HOLE # 16 NOTICE THE REST OF THE VALLERS THROUGHOUT THE COURSE.

75 th 13



PULASKI COUNTY, ARKAWSAS


TRAVIS RATERMANN

11/17/2009

) ARKANSAS HISTORIC PRESERVATION PROBRAM, LITTLE ROCK, ARKANSAS

S PHOTO OF THE GREEN ON HOLE #17. NOTICE THE SMALL STREAM AND THE STONE RETAIN ING WALL

7.) # 14




PULASKI COUNTY, ARKANSAS

STRAVIS RATERMANN

S ARKANSAS HISTORIC PRESERVATION PROGRAM, LITTLE ROCK, ARKANSAS

D) PHOTO OF PUMP HOUSE #] ALONG COUNTRY CLUB ROAD. THIS PUMP HOUSE CONTAINS A TURBINE PUMP FOR THE TRRIGATION SYSTEM.

75 # 15



-) PULASKE COUNTY, ARKANSAS
- TRAUIS RATER MANN
- 2002 1 21111 61
- ARKANSAS HISTORIC PRESERVATION PROBRAM, LITTLE ROCK, ARKANSAS
- BACKFLOW EQUIPMENT FOR THE IRRIGATION SYSTEM.
- 7) \$16



> PULASKI COUNTY, ARAANSAS

TRAVIS RATERMANN

1) 11/17/2009

ARKANSAS HISTORIC PRESERVATION PROGRAM, LITTLE ROCK, ARKANSAS

PHOTO OF THE EAST ELEUATION OF THE GOLF CART STORAGE BUILDING

7) # 17



PULASEI COUNTY, ARKANSAS

TRAUTS RATERMANN

11/17/2009


) AREAWSAS HISTORIC PRESERVATION PROGRAM, LITTLE ROCK, AREANSAS

MEMBERS.

7.) = 18



- SYLVAN HILLS COUNTRY GLUB GOLF COURSE
-) PULASKI COUNTRY ARKANSAS
- STRAUTS RATERMANN
- 1) 11/17/2009
- S) ARKANSAS HISTORIC PRESERVATION PROGRAM, LITTLE ROCK, ARKANSAS
- PHOTO OF THE SOUTH ELEVATION OF THE SUPERINTENDENT'S HOUSE.
- 75 # 19



PULASKI COUNTY, ARKANSAS

TRAVIS RATERMANN

1111712009

ARKANSAS HISTORIC PRESERVATION PROGRAM, LITTLE ROCK, ARKANSAS.

PERSPECTIVE OF THE WORTH AND EAST ELEVATIONS OF THE SUPERINTENDENT'S HOUSE

7) # 20



- SYLVAN HILLS COUNTRY CLUB GOLF COURSE
- PULASKI COUNTY, ARKANSAS
- TRAUSS RATERMANN
- 11/17/2009
-) ARKANSAS HISTORIC PRESERVATION PROGRAM, LITTLE ROCK, ARKANSAS
- PHOTO OF THE NORTH ELEVATION OF THE MAINTENANCE SHED.
- 15# 55



- 1) SYLVAN HTLLS COUNTRY CLUB GOLF COURSE
- 2) PULASKI, COUNTY, ARKANSAS
- 3) HOLLY HOPE
- 1) 7/23/2008
- 5.) ARKANSAS HISTORIC PRESERVATION PROBRAM LITTLE ROCK, ARKANSAS
- 2) PHOTO OF THE FRONT FACADE OF THE CLUBHOUSE.
- 7.)#22



- SYLVAN HILLS COUNTRY CLUB GOLF COURSE
-) PULASKI COUNTY, ARKANSAS
-) HOLLY HOPE
- 1 7/23/2008
- ARKANSAS HISTORIC PRESERVATION PROBLAM LITTLE ROCK, ARKANJAS
- S PHOTO OF THE EAST ELEVATION
- 7) # 23



- IS SYLVAN HILLS COUNTRY CLUB GOLF COURSE
- 2) PULASKI COUNTY, ARKANSAS
- 3.5 HOLLY HOPE
- 43 4/23/2008
- S.) ARKANSAS HISTORIC PRESERVATION PROGRAM LITTLE ROLK, ARKANSAS
- 6) Photo OF THE WORTH EAST CORNER OF THE BUILDING
- 75 #24



- IS SYLVAN HILLS COUNTRY CLUB GOLF COURSE
- D. PULASKI COUNTY, ARKAWSAS
- 1.) HOLLY HOPE
- 13 4/26/2008
- 5) ARKAWSAS HISTORIC PRESERVATION PROGRAM LITTLE ROCK, ARKANSHS
- () Photo of THE SOUTH ELEVATION OF THE CLUB HOUSE.
- 75 # 25

National Register of Historic Places

Note to the record

Additional Documentation: 2016

Sylvan Hills Country Club Golf Course
Additional Documentation

Pulaski County, Arkansas

County and State

United States Department of the Interior

Section number 5 Page 1

National Park Service

National Register of Historic Places Continuation Sheet

5. Classification				
Ownership of Property (Check as many boxes as apply)	Category of Property (Check only one box)	Number of Resourc (Do not include previously list Contributing		
[] private [X] public-local [] public-State	[] building(s) [] district [X] site	1	6	buildings
[] public-State	[] structure	1	0	sites
	[] object	0	0	structures
		0	0	objects
		2	6	Total
Name of related multi (Enter "N/A" if property is not part of a n			ributing resource I in the National	

Sylvan Hills Country Club Golf Course	
Additional Documentation	

Pulaski County, Arkansas

County and State

United States Department of the Interior

National Park Service

National Register of Historic Places Continuation Sheet

Section number	7	Page	1
----------------	---	------	---

DESCRIPTION

This amendment seeks to add a single contributing building and remove a site form the existing Sylvan Hills Country Club Golf Course National Register Nomination and increase the nomination's period of significance from c.1927-1960 to c.1927-1963. Due to the removal of the Tennis Courts due to demolition, the number of contributing buildings within the district will remain the same.

Country Club Clubhouse- Contributing

The Country Club Clubhouse is centrally located along the western boundary of the golf course. This two story, concrete block, glass, and cast-concrete constructed clubhouse began construction in 1962 and finished in 1963 in the Googie style of architecture with no basement or cellar. The building sits upon a continuous concrete-block foundation and is topped with an accordion or folded-plate roof. The roof shape and design was held over into the construction of the porte-cochère. These are a few elements that are characteristic of the Googie style.

The clubhouse was constructed in 1963 following the construction of two previous clubhouse structures. The first clubhouse was constructed as part of the 1927 development of the Sylvan Hills subdivision. This first building remained on the site until 1935. It was during this period, known as the Depression, that the Country Club was closed and briefly became a nightclub. On January 3, 1935 a fire destroyed the building except for the field-stone foundation. The second clubhouse was constructed c.1946 but only lasted fifteen years before it burned on May 15, 1961. Following the fire of the second clubhouse, the members of what was then the North Hills Country Club began formulating plans for a new "modern" clubhouse. While new plans were being made for the "modern" clubhouse, the club operated out of a pool house known as the "Teen Building." The pool and the pool house were removed in 2008, citing the fact that the city did not need another pool.

The modern clubhouse was under construction from October 1962 to December 1963. The architect of the Googie style building was Raymond Branton, a local North Little Rock architect, who mainly worked in the areas of church and school architecture. The construction contract was bid out to N.P. Alessi, Inc. while the superintendent in charge of the clubhouse was Mr. A.C. Ballentine. The clubhouse was completed in December 1963 and looks identical today as the day it was finished.

The front façade of the Country Club Clubhouse faces west and only reveals the second floor as the building is built into a hillside. However, the building is fronted by a circle drive and parking lot to the west. A sidewalk leads from the parking lot through the circle drive up to what is known as a porte-cochère, or a porch projecting over a driveway at the entrance to a building and sheltering those getting in and out of vehicles, which is offset to the right of the center of the building. This porte-cochère is the main

Sylvan Hills Country Club Golf Course

Pulaski County, Arkansas

Additional Documentation

Name of Property County and State

United States Department of the Interior National Park Service

National Register of Historic Places Continuation Sheet

Section number	7	Page	2

architectural element on the main façade and is accented by the accordion shaped roof typical of the Googie style of architecture. The roofline of the porte-cochere is actually lower than the roofline of the rest of the building. Beneath the porte-cochère is a set of nine steps leading to the front entrance, which is located on the second floor of the clubhouse. The steps are open-air steps, as they traverse a small "moat" located along the west elevation and reveal the large-faced concrete block. The recessed, front entrance is similar to the rest of the façade through the glass curtain wall. On either side of the recessed entrance and on either side of the aluminum-framed, glass, double-door is part of the glass curtain wall. To the right of the entranceway, is another portion of the glass curtain wall. The glass curtain wall is divided into sections made up of three smaller rows of glass divided into two sections. The lower section consists of three long panes of glass, while the upper section the glass is shaped to contour to the roofline. This arrangement of glass is consistent on the right side of the entranceway and is repeated nine times. The only exception is the first set located to the right of the entranceway where in the bottom right corner of the panel, which is only accessible from the "moat," there is a small single-action, hollow-core, aluminum doorway. The moat is accessed through a set of small steps located on the northwest corner of the building. The steps are partially concealed by the landscaping along the front façade.

The north elevation carries the glass curtain wall with it around to this elevation. The first floor of this elevation again reveals the faced concrete-block. A small retaining wall runs perpendicular to the northwest corner along this elevation. A larger faced concrete-block wall, roughly seven feet tall, makes an L-shape off the foundation wall. The wall originated after coming off the foundation in a perpendicular manner before turning and running back toward the northwest corner of the building. The arrangement of these walls creates an area, which is used to conceal the mechanical systems of the building, such as the a/c units. To the right of the L-shaped wall is a small one-over-one, stationary window. This stationary window is separated from three other one-over-one, stationary windows which are located to the left of a small area of faced concrete block. Located to the left of the three, one-over-one, stationary windows is a black, aluminum framed, single-action glass doorway with a single light transom window located above the door. The second floor carries much of the same elements; the glass curtain walls are separated into two sections, with each section containing six long glass panes. The two sections are separated by a small stucco covered structural pier, which supports the weight of the roof. Also located between the first and second floors along the north, east, and south elevations is a cast-concrete deck with ironwork around the outer edge that is supported by a variation of a steel floor jacks. Along the north elevation there are two supports; the first support being the L-shaped wall, while the second support is located at the northeast corner.

The east elevation is divided into eight visual bays on both the first and second floors. The first six bays continue to use the element of the glass curtain. A structural support column separates each bay. On each of the structural columns is a wall light. The bays consist of two black, aluminum-framed, one-over-one, stationary windows. The only degree of difference between these bays is that the third and sixth bays contain a black, aluminum framed, single-action glass doorway with a single light transom window located above the door. The seventh bay contains a small long, single stationary window which is adjacent to the columns separating the sixth and seventh bays. Separating the window from a single-action, aluminum door, located on the left side of the bay, is another area of faced concrete block. The eighth bay is similar to the seventh bay but lacks the doorway along the left side of the bay. In place of the doorway is another long, single stationary window before the elevation ends with a structural column located on the southeast corner

Sylvan Hills Country Club Golf Course Additional Documentation Pulaski County, Arkansas

Name of Property County and State

United States Department of the Interior National Park Service

National Register of Historic Places Continuation Sheet

Section number	7	Page	3
----------------	---	------	---

of the building. The second floor is also divided into eight bays. Each bay is separated into two sections of windows similar to the front façade, with a top and bottom section. The bottom section contains three large, rectangular, stationary windows, while the top section contains three large trapezoidal stationary windows, which match the contour of the accordion roofline that is cantilevered over the concrete deck on all elevations.

The south elevation is again divided into two bays. The first bay on the first floor contains a long, single stationary window in the southwest corner of the building. To the left of the long window is another area of faced concrete block which separates the long slender stationary window from a pair of stationary windows. A structural column centrally located on the elevation again separates the bays. The second bay is a mirrored image of the first bay. The second floor on the south elevation is identical to the second floor on the north elevation.

Tennis Courts- Non-contributing (Demolished 2015)

During the initial phase of construction for the Sylvan Hills subdivision, Justin Matthews remarked that there was not only a golf course, but also a tennis court. Though the entrance to the tennis courts may date from the period of significance, the chain link fence and possibly the court surface have been added or changed since that period. It is believed that the fieldstone constructed entrance has been left unaltered since the 1927 construction. This fieldstone and concrete porch area is covered by a small shed roof, which is supported by six Y-shaped posts. Ten concrete steps allow players to access the porch area while a chain link fence surrounds the two full-length courts with the only access on to the playing surface, coming from beneath the shed roof of the fieldstone porch. However. Because the tennis courts were demolised in 2015 they no longer contribute to the Sylvan Hill Country Club National Register Nomination.

Sylvan Hills Country Club Golf Course
Additional Documentation

Pulaski County, Arkansas

County and State

United States Department of the Interior

National Park Service

National Register of Historic Places Continuation Sheet

SIGNIFICANCE

Criterion A, local significance

In 1956 the club name was changed from "Sylvan Hills Country Club" to "North Hills Country Club". It was another sad day in the history of the property when the clubhouse burned for the second time on May 15, 1961. The cause of the fire was never determined but many believed that it was due to sparks from the large fireplace feature of the building. Within weeks, Mr. G. M. Rozzell, Club President, formulated plans for the rebuilding of the Club House.

With insurance money, the Club constructed the "Teen Building" immediately behind the swimming pool. The Club operated out of this smaller building as the new "modern" clubhouse, designed by the architect Raymond Branton, was under construction. N.P. Alessi, Inc. was contracted to construct the building while Mr. A.C. Ballentine was the superintendent in charge of the clubhouse construction. Construction began in October 1962 and the building was completed December 1963. The "modern" clubhouse was expensive to build. The clubhouse cost approximately \$300,000 and approximately \$100,000 was in the roof construction. Branton's design would become a great example of the Googie style of architecture.

The construction of the Googie style clubhouse would become the first construction project in a series of projects to modernize the golf course to the newer game of golf. Following the construction of the clubhouse, the golf course followed other golf courses by adding paved cart paths between each hole. Though the clubhouse had been replaced twice, due to fire, the clubhouse and pro shop are the hub of golf course design and layout. Though the current clubhouse is located on the same ground as the previous two clubhouses, there are very specific reasons to keep the clubhouse in this location. For most golf courses, the clubhouse should be set within in the proximity of two starting tees, usually the 1st and 9th hole, and the two finishing greens, which this clubhouse is able to do. The location is also important due to the need for ample parking nearby. In this instance, the parking is located out-front and to the west of the clubhouse. Another very important aspect of clubhouse location is the view. In most cases, the view from the clubhouse provides a wonderful vista of the course and is usually a view down the straight-away of the last hole. All of these aspects are essential in locating the clubhouse on the property, and how it would be used by the patrons.³ By having a great location from the initial inception of the golf course, the current clubhouse retains the most significant aspects associated with the golf course. By extending the period of significance of the Sylvan Hills Country Club Golf Course to 1963, it will be possible to recognize this period of history and development of the golf course and the need for a wonderful clubhouse to meet the needs of the golf of yesterday and into the future.

³ Robert Muir Graves, and Geoffrey S. Cornish, *Golf Course Design* (New York: J. Wiley, 1998), 59-60

Sylvan Hills Country Club Golf Course
Additional Documentation

Pulaski County, Arkansa	ıs
-------------------------	----

County and State

United States Department of the Interior

National Park Service

National Register of Historic Places Continuation Sheet

Section number 9 Pa	age 1
---------------------	-------

BIBLIOGRAPHY

Graves, Robert Muir, and Geoffrey S. Cornish. Golf Course Design. New York: J. Wiley, 1998.

Sylvan Hills Country Club Golf Course
Additional Documentation

Pulaski County, Arkansas

County and State

United States Department of the Interior

National Park Service

Section number

National Register of Historic Places Continuation Sheet

11 Page 1

Form Dronowod Dr	
Form Prepared By	
name/title: _Travis Ratermann (Survey	Historian)
organization: Arkansas Historic Preser	vation Program
street & number: _323 Center St. Suite	
city or town: Little Rock	state: Arkansas zip code: 72201
e-mail_Travis@arkansasheritage.org_	
telephone:_501-324-9874	
date:_April 4, 2016_	

Additional Documentation

Submit the following items with the completed form:

- Maps: A USGS map or equivalent (7.5 or 15 minute series) indicating the property's location.
- **Sketch map** for historic districts and properties having large acreage or numerous resources. Key all photographs to this map.
- Additional items: (Check with the SHPO, TPO, or FPO for any additional items.)

Photographs

Submit clear and descriptive photographs. The size of each image must be 1600x1200 pixels (minimum), 3000x2000 preferred, at 300 ppi (pixels per inch) or larger. Key all photographs to the sketch map. Each photograph must be numbered and that number must correspond to the photograph number on the photo log. For simplicity, the name of the photographer, photo date, etc. may be listed once on the photograph log and doesn't need to be labeled on every photograph.

Photo Log

Name of Property: Sylvan Hills Country Club Golf Course Additional Documentation

City or Vicinity: Sherwood

County: Pulaski State: Arkansas

Photographer: Travis Ratermann

Date Photographed: October 13, 2012 and November 2, 2015

Description of Photograph(s) and number, include description of view indicating direction of camera:

Photo #1 (AR_Pulaski County_ Sylvan Hills Country Club Golf Course Additional Documentation 0001)

Photo of the "Butterfly" roof and the iron railing. Photo taken 2015. Camera facing Southwest.

Photo #2 (AR_Pulaski County_ Sylvan Hills Country Club Golf Course Additional Documentation 0002)

Photo of the cantilevered "Butterfly" roof and the seating area for the clubhouse. Photo taken 2015. Camera facing Northwest.

Photo #3 (AR_Pulaski County_ Sylvan Hills Country Club Golf Course Additional Documentation 0003)

Photo of the rear or East elevation. Photo taken 2015. Camera facing West.

Photo #4 (AR_Pulaski County_ Sylvan Hills Country Club Golf Course Additional Documentation _0004)

Photo of the West and South Elevations. Photo taken 2012. Camera facing Northeast.

Photo #5 (AR_Pulaski County_ Sylvan Hills Country Club Golf Course Additional Documentation _0005)

Photo of the West and North Elevations. Photo taken 2012. Camera facing West.

Photo #6 (AR_Pulaski County_ Sylvan Hills Country Club Golf Course Additional Documentation 0006)

Photo of the North Elevation. Photo taken 2012. Camera facing South.

Photo #7 (AR_Pulaski County_ Sylvan Hills Country Club Golf Course Additional Documentation _0007)

Photo of the lower level of the North and East Elevations. Photo taken 2012. Camera facing West.

Photo #8 (AR_Pulaski County_ Sylvan Hills Country Club Golf Course Additional Documentation _0001)

Photo of the lower level of the East and South Elevation. Photo taken 2012. Camera facing Northwest.

Paperwork Reduction Act Statement: This information is being collected for applications to the National Register of Historic Places to nominate properties for listing or determine eligibility for listing, to list properties, and to amend existing listings. Response to this request is required to obtain a benefit in accordance with the National Historic Preservation Act, as amended (16 U.S.C.460 et seq.).

Estimated Burden Statement: Public reporting burden for this form is estimated to average 100 hours per response including time for reviewing instructions, gathering and maintaining data, and completing and reviewing the form. Direct comments regarding this burden estimate or any aspect of this form to the Office of Planning and Performance Management. U.S. Dept. of the Interior, 1849 C. Street, NW, Washington, DC.

















UNITED STATES DEPARTMENT OF THE INTERIOR NATIONAL PARK SERVICE

NATIONAL REGISTER OF HISTORIC PLACES EVALUATION/RETURN SHEET

REQUESTED ACTION: ADDITIONAL DOCUMENTATION
PROPERTY Sylvan Hills Country Club Golf Course NAME:
MULTIPLE NAME:
STATE & COUNTY: ARKANSAS, Pulaski
DATE RECEIVED: 4/16/10 DATE OF PENDING LIST: DATE OF 16TH DAY: DATE OF 45TH DAY: 6/01/10 DATE OF WEEKLY LIST:
REFERENCE NUMBER: 10000289
REASONS FOR REVIEW:
APPEAL: N DATA PROBLEM: N LANDSCAPE: N LESS THAN 50 YEARS: N OTHER: N PDIL: N PERIOD: N PROGRAM UNAPPROVED: N REQUEST: Y SAMPLE: N SLR DRAFT: N NATIONAL: N
COMMENT WAIVER: N
ACCEPT RETURN REJECT 6-8-2014 DATE
ABSTRACT/SUMMARY COMMENTS:
Accept AD
Accept AD Changes PCS Adds Clubbouse as Cont. bldy Removes Now demolished Termis (with
RECOM./CRITERIA/CLEPT AD - Cit A
REVIEWER DISCIPLINE
TELEPHONE DATE 6-8-2016
DOCUMENTATION see attached comments Y/M see attached SLR Y/M
If a nomination is returned to the nominating authority, the nomination is no longer under consideration by the NPS.

National Register of Historic Places Memo to File

Correspondence

The Correspondence consists of communications from (and possibly to) the nominating authority, notes from the staff of the National Register of Historic Places, and/or other material the National Register of Historic Places received associated with the property.

Correspondence may also include information from other sources, drafts of the nomination, letters of support or objection, memorandums, and ephemera which document the efforts to recognize the property.

UNITED STATES DEPARTMENT OF THE INTERIOR NATIONAL PARK SERVICE

NATIONAL REGISTER OF HISTORIC PLACES EVALUATION/RETURN SHEET

REQUESTED ACTION: RESUBMISSION
PROPERTY Sylvan Hills Country Club Golf Course NAME:
MULTIPLE NAME:
STATE & COUNTY: ARKANSAS, Pulaski
DATE RECEIVED: 7/15/10 DATE OF PENDING LIST: DATE OF 16TH DAY: DATE OF 45TH DAY: 8/29/1 DATE OF WEEKLY LIST:
REFERENCE NUMBER: 10000289
DETAILED EVALUATION:
ACCEPTRETURNREJECTDATE
ABSTRACT/SUMMARY COMMENTS: The revised monimum addresses Concerns indicated in Return Comments.
Early golf verse in Little Rock Area.
RECOM./CRITERIA Accept Crit A REVIEWER - Galden DISCIPLINE
REVIEWER DISCIPLINE
TELEPHONE DATE 7/28/2010
DOCUMENTATION see attached comments Y/N see attached SLR Y/N



The Department of Arkansas Heritage

Mike Beebe Governor

Cathie Matthews Director

Arkansas Arts Council

Arkansas Natural Heritage Commission

Delta Cultural Center

Historic Arkansas Museum

Mosaic Templars Cultural Center

Old State House Museum



Arkansas Historic Preservation Program

1500 Tower Building 323 Center Street Little Rock, AR 72201 (501) 324-9880

fax: (501) 324-9184 tdd: (501) 324-9811

e-mail:

info@arkansaspreservation.org

website:

www.arkansaspreservation.com

An Equal Opportunity Employer



June 30, 2010

Ms. Carol Shull
Chief of Registration
United States Department of the Interior
National Register of Historic Places
National Park Service
8th Floor
1201 Eye Street, NW
Washington, DC 20005

RE: Sylvan Hills Country Club Golf Course – Sherwood, Pulaski County, Arkansas

Dear Ms. Shull:

We are enclosing for your review the above-referenced **revised** nomination. The Arkansas Historic Preservation Program has complied with all applicable nominating procedures and notification requirements in the nomination process.

If you need further information, please call Travis A. Ratermann of my staff at (501) 324-9874. Thank you for your cooperation in this matter.

Sincerely.

Cathie Matthews

State Historic Preservation Officer

Calho Marches

CM:tar

Enclosure



NPS Form 10-900 (Oct. 1990)

United States Department of the Interior National Park Service

229



National Register of Historic Places Registration Form

This form is for use in nominating or requesting determinations for individual properties and districts. See instructions in *How to Complete the National Register of Historic Places Registration Form* (National Register Bulletin 16A). Complete each item by marking "x" in the appropriate box or by entering the information requested. If an item does not apply to the property being documented, enter "N/A" for "not applicable." For functions, architectural classification, materials, and areas of significance, enter only categories and subcategories from the instructions. Place additional entries and narrative items on continuation sheets (NPS Form 10-900a). Use a typewriter, word processor, or computer, to complete all items.

1. Name of Property	
historic name Sylvan Hills Country Club Golf Course other names/site number Resource # PU8500	
other names/site number Resource # 1 08300	
2. Location	
street & number 7400 North Highway 107	publication
city or town Sherwood	vicinity
state Arkansas code AR county Pulaski code 119 zip code	72120
3. State/Federal Agency Certification	-5.7
As the designated authority under the National Historic Preservation Act, as amended, I hereby certify that this nomination request for determination of eligibility meets the documentation standards for registering properties in the National Register of Historic Places and meets the procedural and professional requirements set for in 36 CFR Part 60. In my opinion, the property meets does not meet the National Register criteria. I recommend that this property be considered significant nationally statewide locally. (See continuation sheet for additional comments.) Signature of certifying official/Title Date In my opinion, the property meets does not meet the National Register criteria. (See Continuation sheet for additional comments.) Signature of certifying official/Title Date State or Federal agency and bureau	
4. National Park Service Certification I hereby certify that the property is: — entered in the National Register. — See continuation sheet — determined eligible for the — National Register. — See continuation sheet — determined not eligible for the — National Register. — removed from the National — Register.	Date of Action
other, (explain:)	



United States Department of the Interior

NATIONAL PARK SERVICE 1849 C Street, N.W. Washington, D.C. 20240

The United States Department of the Interior National Park Service

National Register of Historic Places Evaluation/Return Sheet

Property Name:

Sylvan Hills Country Club, Pulaski County, AR

Reference Number:

10000289

Reason for Return

Although the Sylvan Hills Country Club Golf Course appears to be eligible for inclusion in the National Register of Historic Places, the nomination is being returned for substantive revision.

The nomination was submitted under Criterion A, for the golf course's local significance in Entertainment/Recreation, with a period of significance from c. 1927 to 1960. However, the nomination does not place this golf course within a recreational context nor does it adequately defend the significance of the property in that context.

In order to evaluate the significance of this property in terms of the recreational context of the area, we would need to know more about this context. Is Sherwood a cohesive community, or more of a bedroom community for Little Rock? How many other venues are there? Are there other golf courses in the North Little Rock/Sherwood area? If so, how many? When did they come into existence? Are there other private clubs? Public courses? What were the membership levels of Sylvan Hills/North Hills during the period of significance? Does the fact that the course closed in the 1930s ("cows grazing on fairways") or its near failure in the 1970s indicate that this was a significant property in the community's recreational history?

The development of the golf course itself is vague. Is there no designer attributed to the original course? You note that Robert Trent Jones, Sr. as "architect" on page 3 of the form, but in the narrative its appears that his plans for rebuilding the tees and greens

Property Name:

Sylvan Hills Country Club, Pulaski County, AR

Reference Number:

10000289

never came to fruition due to financial problems. Unless his design was implemented, please remove his name from that part of the form.

Suggestions:

The clubhouse for this property seems to be a very good example of Modernist architecture. Has there been any consideration of evaluating it? It would seem that in the local context, this may have the potential for meeting the exceptional threshold.

When there is a detailed verbal boundary description, there is no need to use UTM points at every angle of a property border. You may use a polygon that encompasses the whole property, but includes areas not within hte property boundaries. The UTM boundary for this property could easily have been accomplished with only 5 points. Unless the property is of such a size and complexity that a verbal boundary description is impossible or impractical, and the use of the USGS topo map is necessary for determining and demonstration boundaries (for example, a Traditional Cultural Place where contour lines serve as a boundary marker) please refrain from using complicated sequences of UTM points.

We appreciate the opportunity to review this nomination and hope that you find these comments useful. Please feel free to contact me if you have any questions. I can be reached at (202) 354-2275 or email at < James Gabbert@nps.gov>.

Sincerely,

Jim Gabbert, Historian

National Register of Historic Places

5/27/2010

Recommendation: SLR_Return Action: SLR_Return_None

Documentation Issues-Discussion Sheet

Reference No. 10	Multiple Name
Solution:	
Problem: No /	st of UTM's in nomination. Coded from Illustration
and Uses. Mab	data. De Number 1 @ top right Humbered clockwise
Zon: # 15	
<u></u>	
Resolution:	
SLR: Yes No	

UNITED STATES DEPARTMENT OF THE INTERIOR NATIONAL PARK SERVICE

NATIONAL REGISTER OF HISTORIC PLACES EVALUATION/RETURN SHEET

EVALUATION/RETURN SHEET
REQUESTED ACTION: NOMINATION
PROPERTY Sylvan Hills Country Club Golf Course NAME:
MULTIPLE NAME:
STATE & COUNTY: ARKANSAS, Pulaski
DATE RECEIVED: 4/16/10 DATE OF PENDING LIST: 5/12/10 DATE OF 16TH DAY: 5/27/10 DATE OF WEEKLY LIST: 5/31/10
REFERENCE NUMBER: 10000289
REASONS FOR REVIEW:
APPEAL: N DATA PROBLEM: N LANDSCAPE: N LESS THAN 50 YEARS: N OTHER: N PDIL: N PERIOD: N PROGRAM UNAPPROVED: N REQUEST: Y SAMPLE: N SLR DRAFT: Y NATIONAL:
COMMENT WAIVER: N ACCEPT RETURN REJECT 5/27/2010 DATE
ABSTRACT/SUMMARY COMMENTS: See attached Comments
1 Return

RECOM./CRITERIA

REVIEWER

DISCIPLINE

DATE

5/27/2016

DOCUMENTATION see attached comments Y/N see attached SLR Y/N

If a nomination is returned to the nominating authority, the nomination is no longer under consideration by the NPS.



April 6, 2016

RECEIVED 2280

APR 2 2 2016

Nat. Register of Historic Places
National Park Service

Asa Hutchinson Governor

> Stacy Hurst Director

Arkansas Arts Council

Arkansas Natural Heritage Commission

Delta Cultural Center

Historic Arkansas Museum

Mosaic Templars Cultural Center

Old State House Museum

J. Paul Loether, Deputy Keeper and Chief
National Register and National Historic Landmark Programs
National Register of Historic Places
1201 Eye St. NW, 8th Fl.
Washington D.C. 20005

Sylvan Hills Country Club Golf Course Additional

Dear Mr. Loether:

RE:

We are enclosing for your review the above-referenced nomination. The enclosed disk contains the true and correct copy of the documentation for the Sylvan Hills Country Club Golf Course Additional Documentation. The Arkansas Historic Preservation Program has complied with all applicable nominating procedures and notification requirements in the nomination process.

Documentation- Sherwood, Pulaski County, Arkansas

If you need further information, please call Travis Ratermann of my staff at (501) 324-9874. Thank you for your cooperation in this matter.







323 Center Street, Suite 1500 Little Rock, AR 72201

> (501) 324-9880 fax: (501) 324-9184 tdd: 711

> > e-mail:

info@arkansaspreservation.org website:

www.arkansaspreservation.com

An Equal Opportunity Employer

Stacy Hurst

Sincerel

State Historic Preservation Officer

SH:rsw

Enclosure