/)	
Z		
_)	
_		
_)	
)	
	-	
	- ว	
2	<u>-</u>	
	_	
ı	ı	

Form 10-300 (July 1969)

UNITED STATES DEPARTMENT OF THE INTERIOR NATIONAL PARK SERVICE

NATIONAL REGISTER OF HISTORIC PLACES

PHO0 769	173
STATE:	
California	·
Santa Clara	
FOR NPS USE ONL	Y
ENTRY NUMBER	DATE

	INVENTOR	Y - NOMINAT	ION EORU		Santa Clara				
	INVENTOR	I - NUMINAI	ION FORM	<u></u>	FOR NPS US			1	
	(Type all entries	- complete ann	licable section	(s)	ENTRY NUMBER		ATE	1	
				3)		oct b	973		
1.	COMMON:			(\)2					
l	Port of Alviso	(San Jose)			PECELLEN !				
ŀ	AND/OR HISTORIC:	(Dail 605C)		A May	31 1972			1	
	Embarcadero de	Santa Clara		<u> </u>	31 1972				
9	OCATION			T NA	7/0-				
(a)	STREET AND NUMBER:			TOUS REG	WAL (S)				
1	"District"				O ER				
Ī	CITY OR TOWN:			1	201				
}	Alviso (San Jo	se)							
Ì	STATE		CODE	COUNTY:	*************************************	T	CODE	1	
Ì	California		06	Santa Cl	ara)85		
3. 0	LASSIFICATION								
	CATEGORY		OWNEDSHID		STATUS	ACCESSI	BLE	}	
1	(Check One)		OWNERSHIP		317103	TO THE PL	JBLIC		
	🗓 District 🔲 Building	☐ Public	Public Acquisitio	on:	A Occupied	Yes:			
}	Site Structure	☐ Private	☐ In Proce	ess	☐ Unoccupied	1 =			
}	Object	D Both	🕅 Being C	Considered	Preservation work		icted	Ì	
					in progress	∐ No			
Ì	PRESENT USE (Check One or M	ore as Appropriate)				L			
Ţ	Agricultural Go	evernment	Park		Transportation	(X) Comment	•	1	
1	- -		Private Residen		•		_		
		litary	-						
Ì		-	Scientific			*******			
	WHED HE PROPERTY								
	OWNER'S NAME:							· ·	1
1	Public and priv	vate ownershi	ip				Ca	TAT	1
ı	STREET AND NUMBER:					······································	ㅡ;;	Ë.	
	"District"						l o		
ļ	CITY OR TOWN:			STATE:		COD	E 3		
	Alviso (San Jos	se)		Califo	ornia	06) la		
5. 1	OCATION OF LEGAL DESC	RIPTION							
							S	S	
1	Santa Clara Co	unty Courthou	ıse Maps A-	45			ar	A.H.	
	STREET AND NUMBER:	T 3.					က်	γá	ĺ
į		James Streets	5 	···				"	
Ì	CITY OR TOWN:			STATE		COL	E		
}	San Isaa			Calif	omnio CElla		. L_		_
				Calli	JIII14 9JIIJ	1 06			
6. F	EPRESENTATION IN EXIST	ING SURVEYS	2 111		1 1			_	
}						_		Z	ĺ
							9	깋	F
-	DEPOSITORY FOR SURVEY RE	- D. 10-11/7	/ L Federal	State	L County	Local	_¥	Z	D
i			Minutes of	900	Uiot Tondwo	also Cul	**	N N	PS
}	a. Planning Dept.,	J.U. UU., D.	ritiutes of	3.0. 00.				띩	S
}		reet			COL	wurt ceee	973		E 0
ł	CITY OR TOWN:	1000		STATE:		COD		\sqcup	Z
Ì	San Jose Califo	"District" OR TOWN: Alviso (San Jose) TE California SIFICATION CATEGORY (Check One or More as Appropriate) Generation Museum Scientific Status Museum Museum Museum Status Museum Mus							
L	San Cose, Carrio.	/ / 1.10		1 001110					

	_	
•	•	•
ſ	T	1
ſ	T	1
_		
2	2	•
ţ	/	1
-		ĺ
7		
•	١	•
C	-	
(-	١
-	•	١
_		
_		
C	_)
7	Z	
L		•

	 			(Check	One)			
CONDITION	☐ Excellent	☐ Good	☐ Fair	🛣 Deter	i orated 🗀	Ruins	Unexposed	
CONDITION		(Check O	ne)			(Che	ck One)	
	☐ Alter	red	☐ Unaltered		M	oved	XX) Original Site	
ESCRIBE THE PR	ESENT AND OR	GINAL (if kn	own) PHYSICAL	APPEAR	ANCE	_		
PRESEN	T - Alviso	remains	a typical	∞íd S	an Franci	sco Ba	y port lying	
							lands, from	
Catherine S								
virtually u				CPI CSC	nos ene i	01 0 01	HIVIDO	
vii cualiy u	nenanged I	10m C 100	30-70					
The area	inius? man	1050 0	- 2 - 2 - Da	S	C	. да . т	Daniel I. 1.	
	iginal pre							
Town was joined to a nearby/slough by means of a channel dug in 1858.							g in 1858.	
	See "slough" on USGS Milpitas, Calif. 7.5 Min. Map.							
	on agas i							
	. On upgs i				****			
See "slough					-	ገ		
See "slough		offer	1.15	04344	enaroho]		
See "slough		attac	hed 5	parae	gnajohs.)		
See "slough	won usus i	attae	hed 5	parae	jnajohs.			
See "slough		attac	hed 5	parae	graphs.			



RIOD (Check One or More as	☐ 16th Century	🔀 18th Century	20th Century
☐ 15th Century	☐ 17th Century	19th Century	_ ,
ECIFIC DATE(S) (If Applicat	le and Known)		
EAS OF SIGNIFICANCE (Ch.	eck One or More as Appropri	ate)	
Abor iginal	□ Education	Political	Urban Planning
Prehistoric	Engineering	Religion/Phi-	Other (Specify)
Historic	Industry	losophy	La admis la la
Agriculture	☐ Invention	Science	77 71 1 (()
Architecture	Landscape	Sculpture	No. 34 1812 .
☐ Art	Architecture	Social/Human-	
	Literature	itarian	NEW YORK
Communications	Military	Theater .	, Reconstruction

18TH CENTURY - One of the earliest ports on the U. S. West Coast preceding San Francisco itself. The Alviso District was known as early as 1792 when English explorer George Vancouver noted at Santa Clara Mission a shallow rivulet nearby at the southeast end of Port of San Francisco "with the confines of a port". A virtually unchanged, unsuburbanized old California port town. The slough is still undeveloped by modern technology. It possesses that intangible feeling that age and mood create to give a town historical integrity.

19TH CENTURY - Alviso was the major north-south passenger and freight link between San Francisco and the southern bay area. The stage roads were virtually impassible in wet weather. It was also the major commercial shipping depot for the entire Santa Clara Valley. In Richard Henry Dana's "Two Years Before the Mast", C. 1828, he mentioned on page 222 that Mission Santa Clara does a greater business in hides and tallow than any other in California from its creek on the bay. The local Indians manned the boats for the padres.

The Embarcadero was an important Bay port by 1841 when Commodore Charles Wilkes visited it.

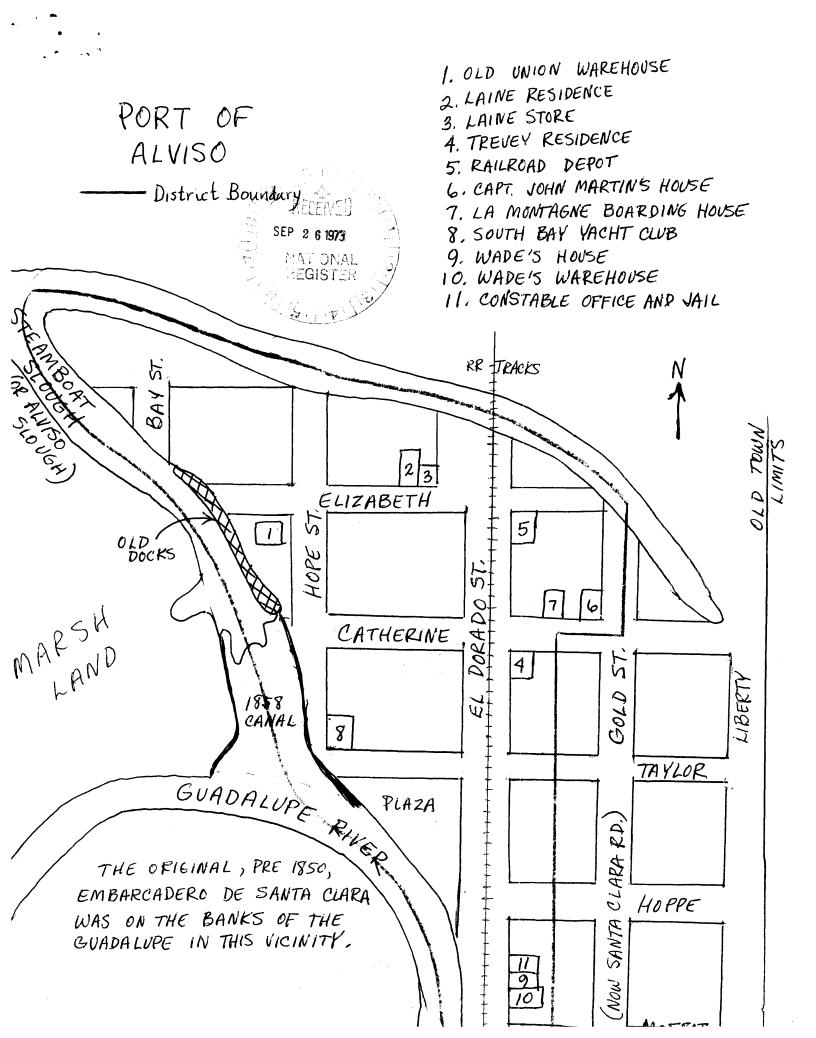
In the Mexican War, Colonel Fremont and Captain Hinckley sailed from Yerba Buena (San Francisco) to the Embarcadero at Alviso on January 21, 1846.

By 1849, three argonauts had purchased the land of two local ranchos--"Embarcadero de Santa Clara" (Barcelia Bernal Martin" and "Rincon de los Esteros from the heirs of Ignacio Alviso, a D'Anza settler, soldier and Mission Santa Clara official after whom the town was named. See Map A-45 (Santa Clara County records) plat of Town of Alviso 1850. filed 1869.

By 1851 there were several warehouses along the slough. One of these very early warehouses still stands at Hope and Elizabeth Streets. The whole town still looks very much as it did in 1880-90 when the port activity slowed due to the railroad competition.

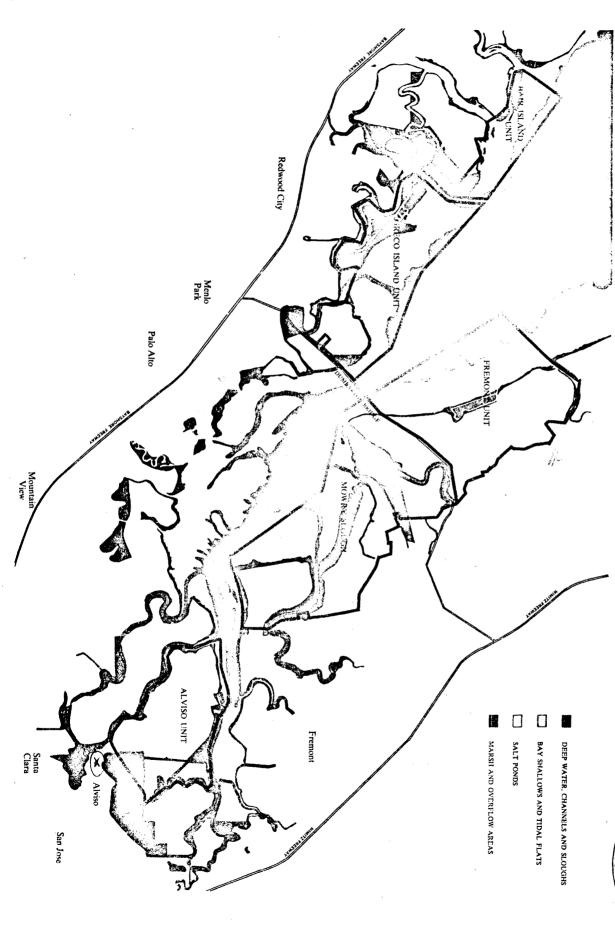
MAJOR	BIBLIOGE	RAPHIC	L RI	FERENCES							
Richard H. Dana "Two Years Before the Mast", p. 22, p. 450;											
"Charles Wilkes Explorations", p. 90;											
"History of Santa Clara County", Alley Bowen Pub. (1881), p. 106;											
"Thr	"Three Years in California", by Colton (1850)										
"Var	"Vancouver in California", p. 48.										
{											
io GEOG	GEOGRAPHICAL DATA										
1			NGITU	DE COORDINATE	Es		LATITUDE AND LONG	SITUDE COORDINA	TES		
DEFIN	IING A REC	TANGLE	LOC	ATING THE PROF	PERTY	0	OF LESS THE	POINT OF A PROP	ERTY		
CORNER	LA.	TITUDE		LONGITUE	DE	R	LATITUDE		ONGITUDE		
	Degrees Mi	nutes Sec	onds	Degrees Minutes	Seconds		Degrees Minutes Seconds	Degrees Minutes	Seconds		
NW	°	•	•	,	*		37. 25. 30.	121. 58.	0 ,		
NE	°	•	•	• •	,,						
SE	٥	•	•	•	*						
APPROX	MATE ACE	FAGE	F NOM	INATED PROPER	* 1		anos ·				
 							CPES PPING STATE OR COUNTY BO	DUNDARIES			
STATE:					CODE		COUNTY		CODE		
None	;					7					
STATE:					CODE	1	COUNTY:		CODE		
1						٦					
STATE:					CODE	1	COUNTY:		CODE		
						1					
STATE:					CODE	Ţ	COUNTY:		CODE		
					<u> </u>						
1. FORM	***************************************	DBY									
	Dherila	a Dast	٦	Mambaa S			.		į		
ORGANIZ		LS DUL	Ter,	Member, Si	ubcomm	111	ttee	DATE			
1			Hict	orical Land	dmonlec	. /	Advisom	4/7/72	}		
	AND NUMB		1115	Orical Lan	Jilla I'KS		Advisory	4/1/2			
			Stra	et, Room 5	2lı				1		
CITY OR		id Tilg	D 01 6	ie c, moom ja	24	s	TATE		CODE		
San	Jose						California 95110		06		
		OFFICE	RCE	RTIFICATION	•	1	NATIONAL REGIST	ER VERIFICATION	V .		
						1					
A = 41-		d Canan 1	T inim	on Officer for the	. No	-					
	_			ct of 1966 (Publ			I hereby certify that this pr	operty is included	in the		
{				s property for inc			National Register.		ļ		
ł	-			ertify that it has		-	A A A				
1		-		eria and procedu		ļ.	Sunt a land				
- (_		vice. The recom		Junus a Junuary			Щ_		
1	•			omination is:			Associate I		TOL VICTOR		
ł	ational [tate	Local		Associate Director / Professional Services					
		7//)	222 1		0 4072					
	1/1/	K		1/1/			Date OCT 9	1313			
Name*		2-		·			ATTEST:	1			
				4			/	[
Title	State	ici.I e	son :	Officer			/1	\.	-		
- Clyn I mulae								<u> </u>			
						Keeper of The National Register					
Date							Date 10 . 4	() 3'			
						11					

(MAPS 4-45 SUP. (") FROM 1876 ATLAS
TROMPSON &WEST 1869 COPY OF LYMAU MAPISSO (PLAT OF) (PART OF SHERMAN DAY'S COPY OF ORIGE MAP) WASHINGTON 110 111 P RECEIVED SEP 2 6 1973 NATIONAL REGISTER SI HIE

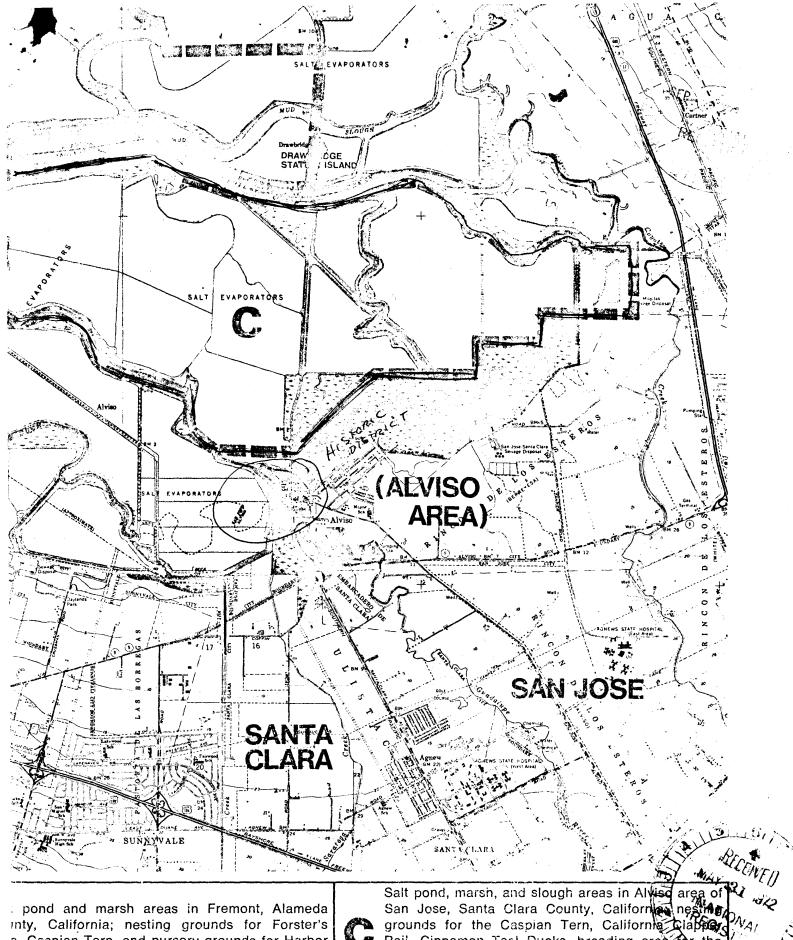


a partial answer... San francisco bay

national wildlife refuge



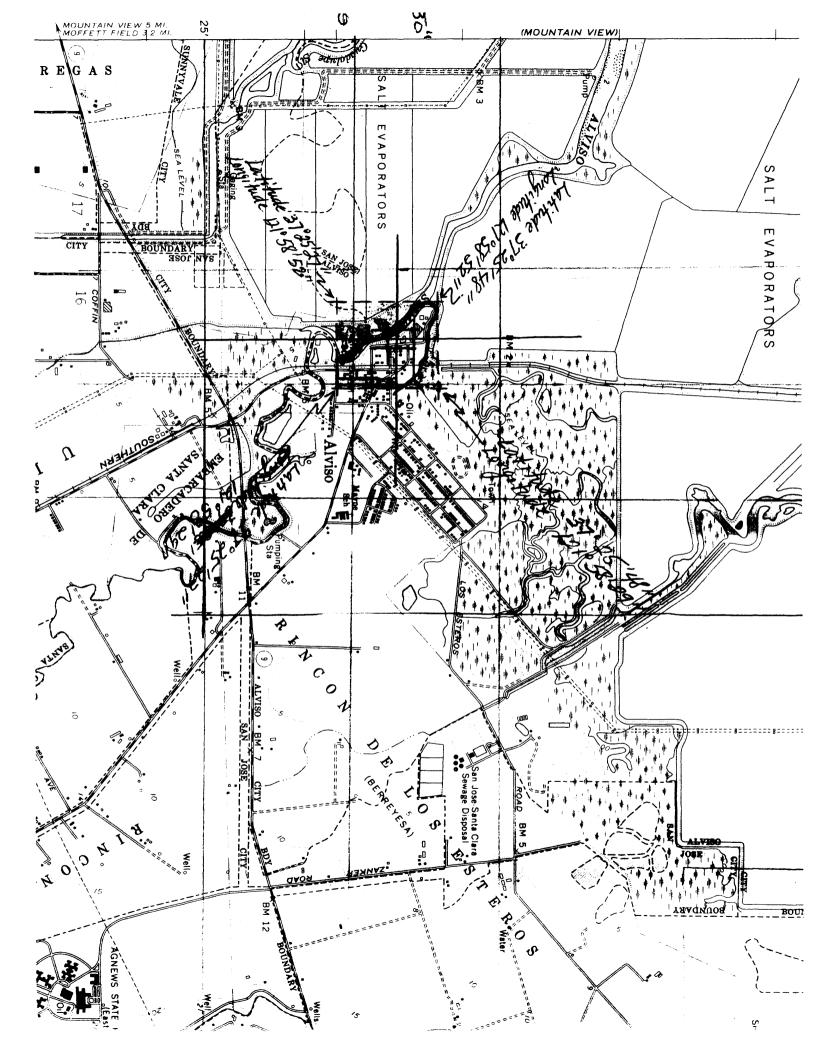


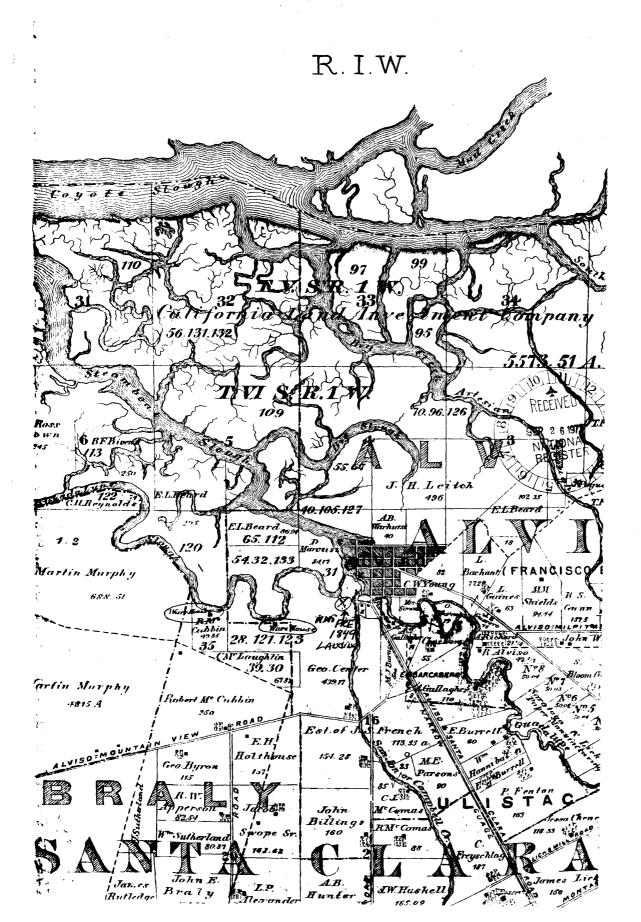


n, Caspian Tern, and nursery grounds for Harbor

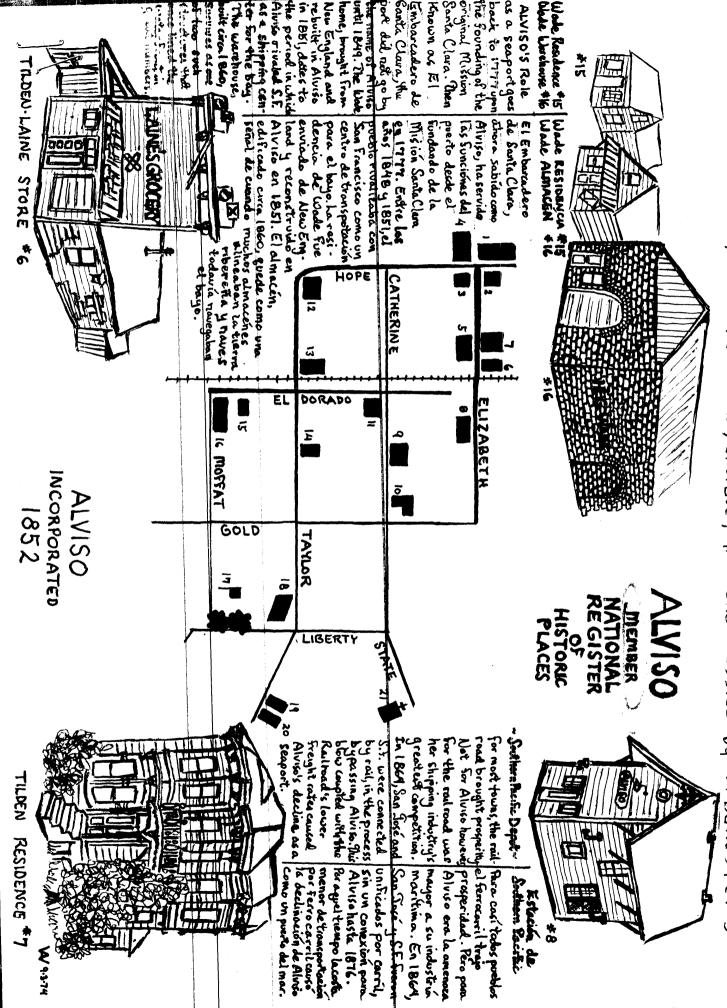


Rail, Cinnamon Teal Ducks, breeding area for the Red-bellied Harvest Mouse, marine nursery of Striped Bass and White Sturgeon.





Frinted by J. Aldana, G. Brave, C. Aldana, J. Brave, R. Aldana Assisted by D. Ballesteros



- 1. Alviso Boat Works-Formerly in use by Thomas Chow Foon's Bayside Cannery during the first three decades of this century.
 - 2. Oberon Marina Supply- one time Cannery. Note roos-top cupolas. Chinese cook house for Bayside
- office for Bayside Cannery from 3. Gresham Realty- Served as 1900 through the 193018.
- Warehouse Ships once pulled up such buildings that years ago uned to this structure, built errea 1860. 4. John Jacob Ortley's Union Today it remains as one of two the water Front.
- today has undergone extensive remodelhoused J.J. Pipes Alviso Hotel, built many as six hotels that have disapmy and survives as the last of as 5. Marina Sea Food-Originally
- Tilden's store built during the 1870's peared through the years. 6. Laine's Groceries-Formerly Also served as a saloon and

- Italianate architecture, home of prominent Alviso merchant Family Tilden Residence, ornate Built 1887.
- Century, now a private residence 9. La Montgne, Residence, First constructed in the 18401s, Boarding House For PG&E employ. Depot-built near the turn of the remodled in 1904 to serve as B. Southern Pacific RailRoad gs.
 - possibly deating back to 1843. Martin, arriving from Scotland was the First Foriegner (Non-Mexican), to settle in Alviso. 10. Alleged John O. Martin Residence
 - 11. Trevey Residence, built in 1900, eirea 1905. The building as it stands merchant from 1897 to 1940; store Home of Robert Trevey, Alviso Stood across the street.
- hall built eirca 1905, still serving 12. South Bay Yacht Club meeting original purpose.
- Depression '30's, when Alviso 13. Chinese Casino, dating to the was considered anything but a law and order town.

- in the late 1860's or early 1870's. Bricked in archways indicate where stagecoaches were drawn inside for repairs, in the days when did service as Town-Hall, constructed in the 1920's. Wells Fargo & Co. occupied the building. 15. Wade Residence-brought from 16. Wade Warehouse - constructed Site Where the Alviso Grammar School Stood From 1900 to 1968. 18. Arc Welding Shop-originally W. Roubidoux's Black smith shop New England by Sailing Ship and reconstructed in Alviso In 1851. 17. Two palm trees mark the 14. San Jose Branch Library- once
- tecture to the John O. Martin 19. Unidentified early settler's residence, similar in archihome.

built eirca 1900

- 20. Unidentisied early settler's residence
- Methodist, bour in the 18901. Presbyterian now, one time, 21. Alviso Community Church,