#### United States Department of the Interior National Park Service

# National Register of Historic Places Registration Form

RECEIVED

2721

NOV 1 **1988** 

## NATIONAL

This form is for use in nominating or requesting determinations of eligibility for individual properties or districts. See instructions in *Guidelines* for *Completing National Register Forms* (National Register Bulletin 16). Complete each item by marking "x" in the appropriate box or by entering the requested information. If an item does not apply to the property being documented, enter "N/A" for "not applicable." For functions, styles, materials, and areas of significance, enter only the categories and subcategories listed in the instructions. For additional space use continuation sheets (Form 10-900a). Type all entries.

1. Name of Property				
historic name Cranor School				
other names/site number Cranor Sch	ool (HK-96)	<u></u>		
			<u></u>	
2. Location			for publication	
street & number On the west side	of Buttermilk Road, 2/1	0 mile south region		
city, town St. Charles state Kentucky code Ky	<u>county</u> Hopkins	with Hamby Rd <sup>X</sup> vicin code 107	zip code 42453	
state Kentucky code Ky	county Hopkins	code 107	<b>ZIP COUB</b> 4/2453	
3. Classification				
Ownership of Property Category	gory of Property	Number of Resources wi	thin Property	
x private x b	uilding(s)	Contributing Nonco	ontributing	
public-local d	istrict	_2 * *0*	buildings	
public-State si	ite	<u> </u>	sites	
public-Federal st	tructure	1	structures	
	bject		objects	
		_30	Total	
Name of related multiple property listing:		Number of contributing r	esources previously	
Hopkins County Multiple Proper	ties_Listing	listed in the National Reg	gister	
4. State/Federal Agency Certification			· · · · · · · · · · · · · · · · · · ·	
X       nomination       request for determination of eligibility meets the documentation standards for registering properties in the National Register of Historic Places and meets the procedural and professional requirements set forth in 36 CFR Part 60.         In my opinion, the property       X       meets       does not meet the National Register criteria.       See continuation sheet.         Signature of certifying official       David L. Morgan       Date         State Historic Preservation Officer, Commonwealth of Kentucky       Date				
In my opinion, the property meets d	loes not meet the National Registe	er criteria. 🗌 See continuati		
	ives not meet the Mational Megiste	See continuation See continuation		
Signature of commenting or other official	· · · · · · · · · · · · · · · · · · ·	Dat	θ	
NA				
State or Federal agency and bureau				
5. National Park Service Certification			······	
<ul> <li>I, hereby, certify that this property is:</li> <li>entered in the National Register.</li> <li>See continuation sheet.</li> <li>determined eligible for the National Register.</li> <li>See continuation sheet.</li> </ul>	Patick Andru	)	3   8   89	
determined not eligible for the				
National Register.				

removed from the National Register. other, (explain:)

Historic Functions (enter categories from instructions)	Current Functions (enter categories from instructions	
EDUCATION/school	SOCIAL/meeting hall	
7. Description		
Architectural Classification (enter categories from instructions)	Materials (enter categories from instructions)	
Other: Catalogue House	foundation <u>Brick</u> walls <u>Wood/weatherboard</u>	
	roofMetal/tin	

The Cranor School is a one-story frame, gable front building constructed in a rectangular plan in 1914. The school is located on a rural lot adjacent to Buttermilk Road and to the northeast of the school is a large cemetery.

On the main (north) facade is the entrance with a replacement ca.1950 door and original single-light transom. The windows are original four-over-four sash with plain surrounds. In the gable field is a small vent. The building rests on brick piers, has a gable metal standing seam roof, weatherboard siding and a plain soffit. In the center of the roof is a small brick chimney. The interior has the original wooden floor, but the walls are covered with new wood paneling and a dropped acoustical tile ceiling has been added. At the rear are an original coal shed and privy with vertical siding and a shed roof.

NOV	1988
-----	------

8. Statement of Significance				
Certifying official has considered the significance of this property in relation to other properties:				
Applicable National Register Criteria	D 🗌 D			
Criteria Considerations (Exceptions)	D DE F G NA			
Areas of Significance (enter categories from instructions) Education	Period of Significance	Significant Dates		
		· · · · · · · · · · · · · · · · · · ·		
· · · · · · · · · · · · · · · · · · ·	Cultural Affiliation			
Significant Person N/A	Architect/Builder Unknown			

State significance of property, and justify criteria, criteria considerations, and areas and periods of significance noted above.

The Cranor School is a significant example of an early 20th century rural schoolhouse. The building was constructed in 1914 to replace an earlier log school at this location. The Cranor family donated land for the construction of the school which was named in their honor. In the late 19th and early 20th centuries many such school buildings were constructed across the county to educate children in the rural areas. These schools were the centers for primary education in the county until the 1940s when the consolidation of schools began. The Cranor School is the only extant reflection of early public education in rural Hopkins County. As such it is also the only remaining example of an unaltered frame schoolhouse. Since it was sold by the school system in the 1940s, the building has been used as a community meeting hall and church. The exterior of the building has not been significantly altered and it retains its original design.

The years 1914-1938 have been selected as a period of significance for the Granor School to conform with the National Register requirements relative to the age of listed resources. Obviously, the significance of the property as an educational resource in the county continues until the 1940s when it ceased to serve as a school. However, its period of significance has not been defined to cross the 50-year mark to reflect the building's function as a school into the 1940s since criteria to evaluate exceptional significance were not developed in the context statement nor independent of the context for this submission.

### 9. Major Bibliographical References

	,
	See continuation sheet
Previous documentation on file (NPS): NA	
preliminary determination of individual listing (36 CFR 67)	Primary location of additional data:
has been requested	State historic preservation office
previously listed in the National Register	Other State agency
previously determined eligible by the National Register	Federal agency
designated a National Historic Landmark	Local government
recorded by Historic American Buildings	University
Survey #	Other
recorded by Historic American Engineering	Specify repository:
Record #	
· · · ·	
10. Geographical Data	
Acreage of property Less than 1 acre	
UTM References A   1, 6  4 4 7 9 , 6, 0    4, 1  0, 9  1, 9, 0	
	B
Zone Easting Northing	Zone Easting Northing
Considered ( <u>produced produced produ</u>	
	See continuation sheet
Saint Charles Quad	
Verbal Boundary Description	
•	
	X See continuation sheet
Boundary Justification	
Boundary oustineation	
	See continuation sheet
11. Form Prepared By	
name/titlePhilip Thomason	
organization Thomason and Assoc.	date
	ualo// <u>20/88</u>
street & number <del>P.0Box 121225</del>	telephone615-383-0227
Nashville	telephone615=383=0227 state zip code37212

United States Department of the Interior National Park Service


### National Register of Historic Places Continuation Sheet

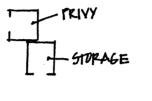
Section number \_\_\_\_10\_\_ Page \_\_\_\_

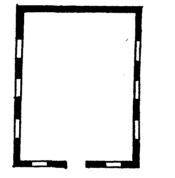
Hopkins County Multiple Properties Listing

Verbal Boundary Description: The boundary for the Cranor School is illustrated on accompanying Hopkins County tax map # 60, lot 10 which is drawn at a scale of 1" = 400' and the accompanying sketch map. The boundary includes all of lot 10 which includes the school and two associated outbuildings. The boundary is defined by the Buttermilk Road on the west, a driveway on the north and east and a tree line on the south which follows the legal boundary.

Verbal Boundary Justification: The boundary for the Cranor School includes the school building and two small adjacent outbuildings which are associated with its period of significance.



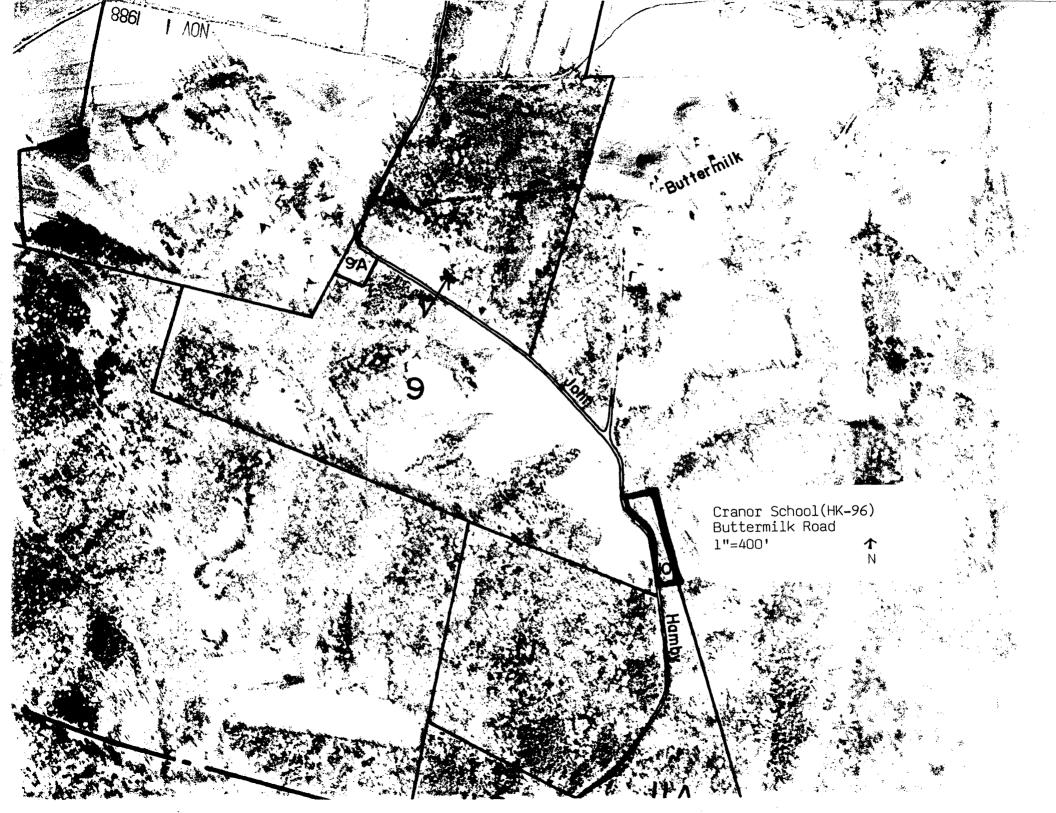




ЧV

**19**88

NON



NOV 1 1988

#### United States Department of the Interior National Park Service

## National Register of Historic Places Continuation Sheet

Section number Photo KeyPage \_\_\_\_

Hopkins County Multiple Properties Listing

#### Photo Key

Cranor School (HK-96)
 Location: Buttermilk Road, vicinity of Saint Charles.
 Photos: Thomason and Associates
 Neg: KY Heritage Council
 Date: February 1988
 View: South, of main (north) facade.
 Photo #: 1 of 4

2. Cranor School (HK-96)
View: Southwest, of north and east facades.
Photo #: 2 of 3

3. Cranor School (HK-96) View: Northeast, of south and west facades. Photo #: 3 of 3

4. Cranor School (HK-96)
View: Southwest, outbuildings.
Photo #: 4 of 4