National Register of Historic Places Inventory—Nomination Form

For NPS use only received JUN 1 8 1984 date entered AUG 1 6 1984

See instructions in How to Complete National Register Forms

1. Nam	le			
historic We	eisenberger Mills	and Related Buildings	5 (7,57)	
and/or common			,	
2. Loca	ation	16 us 421		
		, V		
street & number	Weisenberger Mi Craig's Mill Pik	<u>ll Pikeor Payne's De</u> e	pot Pike and NA	not for publication
city, town (P.O.) Box 215, Midway	· バーク・、 <u>×</u> vicinity of		
state Kentucky	т сс	ode county	Scott & Woodford	code
3. Clas	sification			
Category X district building(s) structure site object	Ownership public private both Public Acquisition in process being considered	Status X occupied unoccupied work in progress Accessible X yes: restricted yes: unrestricted	Present Use X agriculture X commercial educational entertainment government industrial	museum park private residence religious scientific transportation
·	NA XX	no	military	other:
4. Own	er of Prope	erty		
name Phil	J. Weisenberger a	nd Ernest Collins "Ma	ac" Weisenberger (S	ee Continuation Shee
	P.O. Box 215	,		# 5 Ior otnes)
street & number				
city, town Mids		_x_ vicinity of		Centucky 40347
5. Loca	ition of Leg	gal Description	on	
courthouse, regis	stry of deeds, etc.1. $S_{ m C}$	ott County Courthous	e Woodford Cour	nty Courthouse
street & number	Ea	ast Main Street	Versailles, K	Centucky 40383
city, town	Ge	eorgetown, Kentucky 4	0324 state k	Centucky
	esentation	in Existing	_	terroucky
oi iichi	Cocination	in Exioning	Juli reys	
itle Survey o	f Historic Sites i	n Kentucky has this pro	perty been determined elig	gible? ' yes _x no
date 1971			federal _X_ state	county local

depository for su	irvey records $- \mathrm{Kentuc}$	ky Heritage Council		

7. Description

Condition excellent deteriorated X good : ruins fair unexposed	Check one unaltered _x_ altered	Check oneX_ original site moved date	NA	
--	---------------------------------	--------------------------------------	----	--

Describe the present and original (if known) physical appearance

Weisenberger Mills and Related Buildings is a complex of industrial, agricultural, and residential buildings located on 87 acres in Scott and Woodford Counties three miles east of Midway, 10 miles northwest of Lexington, and 7 miles southwest of Georgetown. The mill property and a small frame millers' cottage are located on the north side of South Elkhorn Creek which forms the county line between Scott and Woodford. South of the creek is the former farm of the Weisenberger family on which are the frame 2-story residence of August Weisenberger, a wooden 2-car garage with hipped roof, an early concrete/truck garage with machine shop, a small wooden barn, two small residences constructed from boxcar grain doors, and a large 2-story Craftsman style brick dwelling, the home of Augustus Weisenberger. Within a horseshoe bend of the creek where there were an older house and barns is a new horse barn. The dam which has undergone numerous reconstructions and the one-lane county bridge are also included in the district. Bluegrass farms surround the small mill district.

Nearby National Register properties include: in Scott County, Audubon, Dec. 4, 1973; Edge Hill Farm, March 1, 1984; Payne's Depot Multiple Resources Area, Aug. 28, 1979; Levi Prewitt House, Nov. 1, 1974; John W. Bradley House, Nov. 5, 1974; Antebellum, Nov. 7, 1976; and George W. Johnson Slavequarters, Nov. 19, 1974. Woodford County properties are John Graham House, Nov. 13, 1978; Offutt-Cole Tavern, Nov. 23, 1977; Stone House at Fisher's Mill Road, June 23, 1983; Midway Historic District, Nov. 17, 1978; and Pinkerton Hall, Nov. 20, 1974.

Two mills occupied sites on either side of the dam across South Elkhorn Creek when August Weisenberger bought the core of the property in 1866. A saw mill stood in Woodford, fed by a millrace, remnants of which survive, and a grist mill (photo 1-a) in Scott. The original mill Was a three-story structure with a gambrel roof providing additional storage room in the upper level. This mill was torn down in 1913 and and the stone was ground up and included in the poured concrete composition of the new and modern mill constructed in 1913-1914 by Philip J. Weisenberger, the second generation miller. (See Woodford, Scott Census Maps.)

The original 1913 mill (photos 1, 2) measures 50 by 32 feet with a 20-square foot wheel house into which water can be let for grin ding whole wheat flour by water power, the force of which spins duo-turbines with grinding being done between vertical millstones (see diagram). The mill rises to a height of 52 feet, while the wheel house is 20 feet high (photo 7). Pilasters rise the height of the mill to a cornice and low gable roof. The ground floor (photo 38) once was used for grinding corn, but its use was rendered impractical with repeated floodings.

Appended to the mill on the west end nearest the road is a one-story warehouse with office and laboratory of similar design of the mill. It was built in 1935 by third-generation family miller Augustus Weisenberger.

The first floor of the combined warehouse and mill contains engines, office space, testing laboratory, filler head and pouch machines and elevator legs designed to move products through the 17 processes required in refining grain to flour. In the first floor of the mill proper is a bran packer and the corn mill, and the wheel house with its turbines. Wooden stairs in the north end lead to upper stories. Views 15 and 16 show packing machinery and sifter on first floor.

On the second floor one can observe moes bringing grain from the elevator to product bins. Here also are the corn scoure and wheat cleaner and double roll stands. Photos 13 and 14 show second floor flour vats, and flywheels and pulleys.

8. Significance

Period prehistoric 1400–1499 1500–1599 1600–1699 1700–1799 1800–1899 1900–	Areas of Significance—C archeology-prehistoric archeology-historic agriculture architecture artx commerce communications		landscape architectur law literature military music philosophy politics/government	re religion science sculpture social/ humanitarian theater transportation other (specify)
Specific dates	1913,1935	Builder/Architect Augu	stus. Phil J. Weiser	nberger

Statement of Significance (in one paragraph)

Weisenberger Mill, a three-story structure of poured concrete, and its related facilities, along with the/residential and agricultural properties of the Weisenberger family, bears the significance as the oldest continuously operating mill in Kentucky. A mill has stood on this site since 1818; and the Weisenberger family has operated it since 1866. Built of a concrete composition which includes the ground-up stone of the older Robert Risk mill, the 1913 structure has a number of additions which complement the structure and the older-by-9-years ironclad grain elevator standing a few feet northeast of the mill itself. The other buildings which appeared on the approximately 85-acre spread acquired by August Weisenberger in the years after his purchase of the 21-acre mill tract core relate to the miller's industrial, agricultural, and residential life.

The Risk family was among the first to locate in the South Elkhorn area. In 1856 Robert Risk sold his mill and 21 acres to William Craig, but Craig, after giving his name to the road leading into Midway three miles away, defaulted on payment and Risk repurchased the mill. He sold it in 1864 to Napoleon B. Carpenter, who sold it the next year to John McCourt; and the next year, on November 1, August Weisenberger bought it for \$2,500.

August Weisenberger was born in Baden, Germany in 1820, a son of Paul and Anna Maria Meyer Weisenberger. In 1842 he was given a "Certification of Homeland" by the Council of Weiswel so that he could go to France as a constructor of mills. In 1845 he came to America, working in Cincinnati and St. Louis constructing steamboat engines. Surviving is a membership certificate indicating his good standing with The Machinists and Engineers Association of Cincinnati, dated 1851. He then opened his own shop in Louisville. In 1846 he married Cecilia Spitznagel, also a native of Baden. In 1850 he leased Big Spring Mill at Spring Station in Woodford County and served as machinist for the Alexander farm. (Stones from this mill were later hauled by wrecker truck to the present Weisenberger mill and mounted for display.) In 1866, buying the stone buhr system mill then known as Payne's Depot Flouring Mills, Weisenberger began the first of a long series of improvements. He put in "2 run of wheat buhrs and 1 for middlings and 1 for corn meal." In 1884 he replaced the older system with the roller process, increasing output from 35 to 50 barrels a day to a new capacity of 75 barrels a day. Water power was used to move the rollers. Within a few years capacity had increased to 100 barrels, brands carrying names of Ten Broeck, Longfellow, and Maud S., horses well known to Central Kentudy customers. An interesting and industrious miller, Weisenberger also managed to serve as a Master Mason and continue as a member of the Catholic Church. His children were Louis, Charles, Mary, Alexander, Frances, and Philip Joseph. Alexander, who died in 1899, and Philip Joseph, joined their father in the milling queration. August Weisenberger died in 1902 at the age of 82.

Philip J. Weisenberger (1868-1936) took over the mill in 1902. In 1904 he constructed the 20,000 bushel ironclad elevator; and in 1913, he chose to build a new mill rather than repair the old stone one which had developed a large crack. Equipped with Nordyke and Norman machinery from Indianapolis, it had 5 sets of rolls and was operated by diesel power. All grain was bought locally, Weisenberger spending \$100,000 securing it from regional farmers. His new mill was set up at a cost of \$15,000. Weisenberger was committed to the concept of providing homes and

9. Majo	r Bibliogr	aphical	Refe	renc	es		
	of Homeland, is Germany; copy					C by Weiswel C	ouncil,
Kerr, Charle York:	s, W.E. Connell American Histor	y and E.M. Crical Society	Coulter. 7, 1922.		y of Kentuck 595, 596.	y. Chicago a contin	
10. Geo	graphica	I Data					
	nted property8 Midway , Vers				Quadrang	le scale 1:24,	000
	7 3 0 0 4 2 2 Northing	2 5 4 0	_	1 ₁ 6 [7	7 0 7 2 4 0 asting	4 ₁ 2 2 ₁ 2 3 ₁ 8 Northing	0.
	7 4 10 10 4 12 2 7 0 14 10 4 12 2 6 8 1 2 10 4 12 2		F	1161 161 7	7 0 17 2 10 10 7 10 16 17 16 10 10 17 1 14 10	4 12 2 12 6 10 1	<u>പ</u> ഠ
Verbal boundary	description and j	ustification	<u> </u>	6 1 17	07200	4 2 2 2 6 4	<u>e</u>
S	EE CONTINUATION	SHEET			· 7 -	7	
List all states a	nd counties for pro	perties overla	pping state	or coul	nty boundaries		
state Kentucky	·	code	county	Scott		code	
state Kentucky		code	county	Woodf	'ord	code	
11. Form	n Prepare	ed By					
name/title Ann	Bolton Bevins						
	Kentucky Her	ritage Counci			April 20,	1084	
organization				date			
street & number	Capital Plaza	Uffice Towe	er 	telep	ohone (502)	564-7005	
city or town Fr	ankfort			state	• Kentucky		
12. Stat	e Histori	c Prese	rvatio	<u>n 0</u>	fficer C	ertificat	ion
The evaluated sign	ificance of this prop	erty within the st	ate is:				
	national	_ state	local				
665), I hereby nomaccording to the cr	State Historic Preseinate this property for iteria and procedure ervation Officer sign	or inclusion in the s set forth by the	e National Re	gister an	d certify that it h		aw 89-
title /	Intoin Si	ment	in Ol	In the	date 2	Man.31.1	984
For NPS use or	하나 아이는 얼마나 아니는 이 모든 사람이 없다.						
I hereby cert	Ify that this property		e National Re Entered 1:			elii Isi	1
Keeper of the N	lational Register		Nestilenes i	.c 318 †8	date	0/16/07	
Attest:					date		
Chief of Regist	ration			57 - 17 - Ent			

National Register of Historic Places Inventory—Nomination Form

Weisenberger MIlls & Related Properties

Continuation sheet 5 Scott & Woodford, KY Item number 4

For NPS use only received (10/14) date entered

Page 2

other owners in addition to Weisenberger Mills given on page 1, item 4:

Kenneth R. and Joan Hagan, Route , Midway, Kentucky 40347

Thomas P. Alexander, 1900 Esperso n Building, Houston, TX 77002

National Register of Historic Places Inventory—Nomination Form

Weisenberger Mills & Related Buildings

Continuation sheet 1 Scott & Woodford Co. KY Item number 7

Page 2

On the third floor sifting, mixing, and weighing are done, along with the cleaning of corn. Photos 10, 11, and 12 show sifters. Appended to the east of the mill is a brick engine house and machine shop (photo 17).

Painted black and located north-northwest of the mill is the 1904 ironclad elevator with pipes carrying corn and wheat into the mill (photos 3,4,5). It stands three stories high and has a cupola. A tool shop and central vacuum cleaner are appended to the southwest end of this building. At its rear in the headhouse are two grain tanks 15 feet in diameter and 32 feet high (photo 18). Lined up north of these are three later grain tanks 15 feet wide and 29 feet 12 inches tall. A modernistic painted steel cleaner house (photo 5) rises above this complex.

Two concrete block buildings were added in 1950 and 1956 (photos 3 and 4). The feed mill with its gable to the west measures 40 by 60 feet. Connecting it with the 1935 warehouse addition of poured concrete is a 32 by 60 foot concrete block building also used for warehousing. Loading doors face the Payne's Depot Pike side (photo 3). There is also a loading dock in front of the 1950 feed mill (photos 3 and 4). The scale house (photo 8) is a block structure located north of the feed mill. (See plat for location of buildings).

The dam (photo 19) which has washed out numerous times was originally constructed of cut stone; later repairs have been accomplished with poured concrete. Abuttments for the bridge over South Elkhorn were also built of cut stone; the Scott County side retains the older support while the Woodford County abuttment has been replaced recently with poured concrete (photo 20).

Several old millstones or buhrs believed to have been imported from Europe are displayed at the mill and along the fence of the August Weisenberger residence on the south side of the creek (photos 6, 21, 22). (Mill owner Phil Weisenberger tells of visiting a quarry in the mountains of Kentucky where this rare type of rock has been quarried.) Stones on display at the mill came from Weisenberger's/mill on the Big Spring in Woodford County. They were brought in by tow truck. The seven stones along the yard fence came from the displaced buhr system when the mill underwent conversion to the roller system in 1884.

Also on the Scott County site is the frame miller's house with a dry stone foundation (photo 23). ABy it is a concrete block garage with wooden eaves and roof; and at the rear is a small house or cabin constructed of vertical boards atop a dry stone foundation. There is a dry stone fence lining the front yard of this house, which has the appearance of being late 19th or early 20th century in construction. The weather-boarding is covered by an asbestos tile weneer. The addition has an aluminum siding veneer. Photo 24 shows the building in back of the house.

The Woodford County property associated historically with the Weisenberger family includes the 2-story L-shaped house of frame construction which faces the Weisenberger Mill Road from the west. There is a short 2-story ell to which is appended a pair of one-story rooms. The three-bay house has two end chimneys as well as one at the end of the 2-story ell and between the rooms in the 1-story ell. Southwest of the house is a small frame barn which has recently been modernized. Photos 25 through 27 show the house and barn. Across the road is a small wooden garage (photo 26) and a two-truck garage with machine shop built of early 20th century concrete blocks (photo 28).

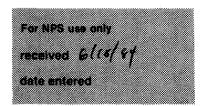
NPS Form 10-900-a (3-82)

United States Department of the InteriorNational Park Service

National Register of Historic Places Inventory—Nomination Form

Weisenberger Mills & Related Properties

Continuation sheet 2 Scott, Woodford Counties, KY Item number 7



Page 3

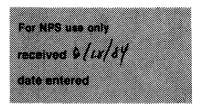
A prominent landmark in the area is the craftsman style dwelling on the hill at the western end of this small district. Built by Augustus Weisenberger in two stages (first floor, 1926-28; second, 1936-38), the cubic design with wide eaves with long narrow brackets and rectangular projection on the ease side recalls the American prairie style. There is a frame addition (L-shaped, one story, at the back with a large brick chimney. (Photos 29 through 31 show the house). In the back yard is a diminuitive board and batten shotgun style house with a stone terrace; the house was built by Augustus Weisenberger for his daughters? Itst east of it is a three-car garage of cut and chiseled stone matching that of the foundation of the house (photo 32 and 33). In the field back of the house is a wooden shed with 2 stalls (photo 34).

The Weisenberger family's solicitousness for mill employees is revealed in the tenant houses associated with the property. Two houses survive which were built between 1913 and 1926 from grain doors used in shipping grain by boxcar. This framework system was weatherboarded and fitted with roofs. The westernmost of these houses is three bays wide and ell shaped and has a shed roof supported by turned posts. The other has a hipped roof and shed roofed attachment to the back. Both are situated on foundation of large blocks of concrete which appear to have been poured by hand (photos 35, 36).

The section of the Weisenberger property embraced within the horseshoe bend of South Elkhorn Creek, in addition to the garages and shop, has a new 9-stalls-in-length horse barn (photo 37). An older dwelling and barn once located here have been removed. Plank fences line the 73 acres of the property acquired in 1976 by Thomas P. Alexander, now of Houston, Texas.

National Register of Historic Places Inventory—Nomination Form

Weisenberger Mill and Related Buildings
Continuation sheet 3 Scott & Woodford Canties, Kytem number 8



Page

looking after his employees and their families. At his death in 1936 the Knights of Columbus drafted a resolution also noting his "generous contributions to the charitable work of the order."

In 1918 P.J. Weisenberger's son Augustus became a partner in the mill. Augustus Weisenberger (1893-1955) led in supplanting diesel power of the mill with electricity in the 1930s. He developed a truck service which visited all towns in the area delivering flour, meal, and feed. At this time there were 6 employees all of whom were supplied with homes near the mill. Weisenberger and his father constructed three of the houses using/framework grain doors from railroad boxcars. Two of these survive, facing Craig Mill Road. The large brick house on the western end of the district was built by Augustus Weisenberger for his own home. The lower story was built circa 1926, and second circa 1936.

Philip Joseph Weisenberger, the present miller, was born in 1927, and began working in the mill as a high school student. A 1949 graduate of the University of Kentucky, he has continued the tradition of expanding the operation by adding warehouse and shipping facilities, and developed the old mill's modern technique of selling meal-size packages of a variety of mixes -- spoon bread, corn bread, hush puppies, seasoned flouring mix, whole wheat muffins, and biscuits. The mill continues to package flour for institutional and home cooking and has a large meal business. We isenberger and his son, "Mac" who was born in 1951 and joined the firm full-time in 1974, employ 7 persons in the operation, process 3,000 tons of grain a year, are known nation-wide for their product, and encourage their Central Kentucky neighbors to stop by the mill and replenish their flour and meal needs.

Weiserberger Mills' product list includes hard and soft unbleached wheat flour in 5 and 25 pound bags, rye flour, whole wheat flour, plain white flour, wheat berries, wheat bran, wheat germ, white and yellow cornmeal, high gluten flour, pizza dough mix, biscuit mix, pancake mix, spoonbread mix, cornbread mix, corn muffin mix, hughpuppy mix, seasoned flour, Red Star Yeast, Nugget Yeast, wheat gluten, cracked wheat flour, rice flour, buckwheat flour, grits, sorghym, bran muffin mix, fish batter, soy flour, potato flour, and pumpernickel rye.

National Register of Historic Places Inventory—Nomination Form

Weisenberger Mills and Related Properties

Continuation sheet Scott & Woodford Counties Item number

For NPS use only received date entered

Page ²

Obituary Notice of August Weisenberger, undated, circa September 1, 1902.

Perrin, W. H., J. H. Battle, and G. C. Kniffin. <u>Kentucky: A History of the State:</u>
Biographical Sketches of Anderson, Franklin, Jessamine and Woodford Counties,
Easley, S. D.: Southern Historical Press, 1979, reprint of 1887 work, 859.

Resolution on death of Philip Weisenberger, 1936, Bluegrass Council #762, Knights of Columbus. Copy in possession of Phil J. Weisenberger.

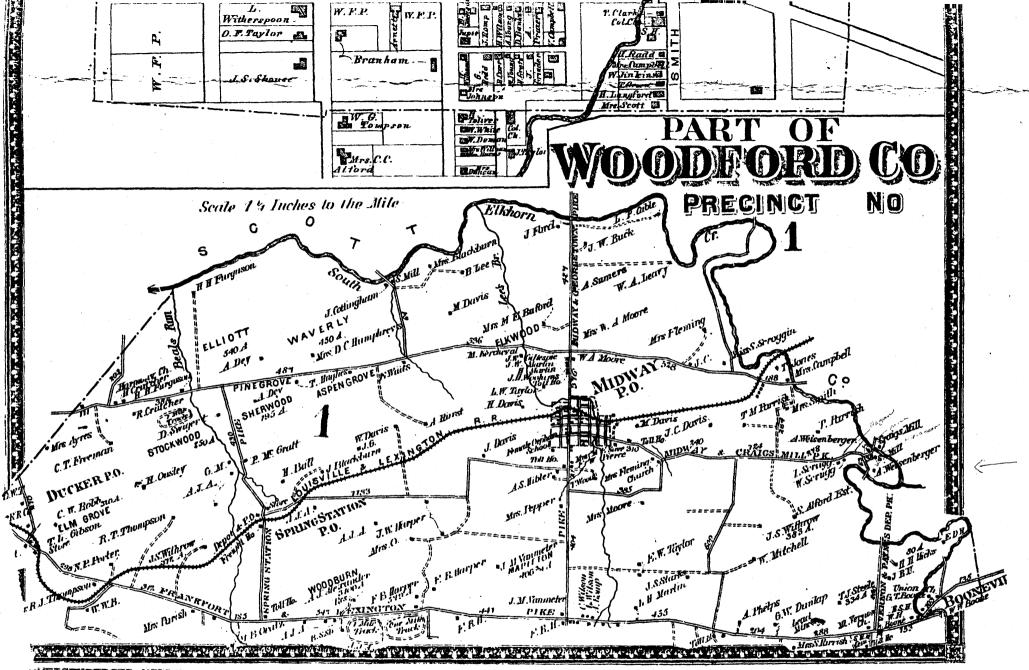
VERBAL BOUNDARY DESCRIPTION & JUSTIFICATION

Item 10

9

Page 2

Boundary A, B, H, & I as shown on accompanying U.S.G.S. map, on north side of Elkhorn Creek, in Scott County, includes the mill and miller house, 2.3 acres. A-B and F-G are property lines; B-C, C-D, D-E and G-H follow Elkhorn Creek; line E-F follows the road right-of-way. Boundary E-F-G, on south side of South Elkhorn Creek, in Woodford County includes Weisenberger House I, the "Grain Door" Houses, and Weisenberger House II, about 87 acres.



WWEISENBERGER MILLS & RELATED BUILDINGS Scott & Woodford Counties, Kentucky Historic Properties map of Woodford County,

