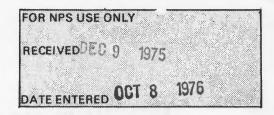


> UNITED STATES DEPARTMENT OF THE INTERIOR NATIONAL PARK SERVICE

NATIONAL REGISTER OF HISTORIC PLACES PROPERTY PHOTOGRAPH FORM



SEE INSTRUCTIONS IN HOW TO COMPLETE NATIONAL REGISTER FORMS TYPE ALL ENTRIES -- ENCLOSE WITH PHOTOGRAPH

1 NAME

HISTORIC Wright, Captain James, House and Cabin

AND/OR COMMON Rocclicgan (Ardery House); Hopewell

2 LOCATION

CITY. TOWN Paris	VICINITY OF	COUNTY Bourbon	state Kentucky	
3 PHOTO REFERENCE				
PHOTO CREDIT		DATE OF PHOTO	ca. 1975	

NEGATIVE FILED AT Chester C. Grimes

4

IDENTIFICATION

DESCRIBE VIEW, DIRECTION, ETC. IF DISTRICT, GIVE BUILDING NAME & STREET


PHOTO NO. 5

The log cabin from the southeast, showing the stone chimney. The mill stone in the foreground is said to have come from Wright's nearby mill. Note the board-and-batten smokehouse at the far left.



UNITED STATES DEPARTMENT OF THE INTERIOR NATIONAL PARK SERVICE

NATIONAL REGISTER OF HISTORIC PLACES PROPERTY PHOTOGRAPH FORM



SEE INSTRUCTIONS IN HOW TO COMPLETE NATIONAL REGISTER FORMS TYPE ALL ENTRIES -- ENCLOSE WITH PHOTOGRAPH

1 NAME

HISTORIC

Wright, Captain James, House and Cabin

AND/OR COMMON Rocclicgan (Ardery House); Hopewell

2 LOCATION

CITY, TOWN Paris	VICINITY OF	COUNTY Bourbon	state Kentucky	
3 PHOTO REFERENC	CE			
PHOTO CREDIT		DATE OF PHOTO	ca 1970	

NEGATIVE FILED AT Chester Grimes (owner)

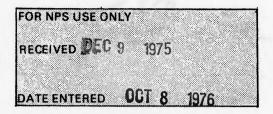
IDENTIFICATION

DESCRIBE VIEW, DIRECTION, ETC. IF DISTRICT, GIVE BUILDING NAME & STREET PHOTO NO. 1 Overview of the house from the southwest. The stone wall (or fence) in the foreground is probably old, although the steps were added in the twentieth century.



> UNITED STATES DEPARTMENT OF THE INTERIOR NATIONAL PARK SERVICE

NATIONAL REGISTER OF HISTORIC PLACES PROPERTY PHOTOGRAPH FORM



SEE INSTRUCTIONS IN HOW TO COMPLETE NATIONAL REGISTER FORMS TYPE ALL ENTRIES -- IENCLOSE WITH PHOTOGRAPH

1 NAME

HISTORIC

Wright, Captain James, House and Cabin

AND/OR COMMON Rocclicgan (Ardery House); Hopewell

2 LOCATION

CITY, TOWN Paris	VICINITY OF	county Bourbon	STATE Kentucky	
3 PHOTO REFERENCE				
PHOTO CREDIT		DATE OF PHOTO	c. 1975	

NEGATIVE FILED AT Chester C. Grimes (owner)

IDENTIFICATION

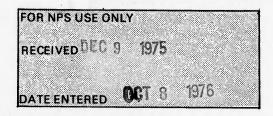
DESCRIBE VIEW, DIRECTION, ETC. IF DISTRICT, GIVE BUILDING NAME & STREET View of the house from the southwest. The 1792 brick portion is at the left; the ca. 1824 frame wing at the right. The portico dates from the late 1930s. The triple window partially hidden by the second pier is not original.

INT: 2983-75



UNITED STATES DEPARTMENT OF THE INTERIOR NATIONAL PARK SERVICE

NATIONAL REGISTER OF HISTORIC PLACES PROPERTY PHOTOGRAPH FORM



SEE INSTRUCTIONS IN HOW TO COMPLETE NATIONAL REGISTER FORMS TYPE ALL ENTRIES -- ENCLOSE WITH PHOTOGRAPH

1 NAME				
HISTORIC Wright, Captai n James, House and Ca	bin			
AND/OR COMMON Rocclicgan (Ardery House); Hopewell		and the second		
2 LOCATION	•			
CITY, TOWN	VICINITY OF	COUNTY	STATE	
Paris		Bourbon	Kentucky	
3 PHOTO REFERENCE				
PHOTO CREDIT		DATE OF PHOTO Ca. 1975		
NEGATIVE FILED AT Chester Grimes		A. Carlos and		

4 IDENTIFICATION

DESCRIBE VIEW, DIRECTION, ETC. IF DISTRICT, GIVE BUILDING NAME & STREET PHOTO NO. View of the log cabin from the house (west). A 20th-century lean-to shed was recently removed from the left (west) side. The window on the south side is not original. Mb

4

