

Photo #1 of 10
St. Martin's Church (CY00-2)

Clay County, Nebraska

Photo by Joni Gilkerson, Nebraska State Historical Society (NSHS 8504/2: 10)

South and east (front) facades



Photo #2 of 10 St. Martin's Church (CY00-2) Clay County, Nebraska

Photo by Joni Gilkerson, Nebraska State Historical Society (NSHS 8504/2: 5)

East facade.




Photo #3 of 10

St. Martin's Church (CY00-2)
Clay County, Nebraska

Photo by Joni Gilkerson, Nebraska State Historical Society (NSHS 8504/2: 18)

Door detail, looking west.



Photo #4 of 10
St. Martin's Church (CY00-2)

Clay County, Nebraska

Photo by Joni Gilkerson Nebraska State Historical Society (NSHS 8504/2: 16)

West (rear) and south facades.




St. Martin's Church (CY00-2)
Clay County, Nebraska

Photo #5 of 10

Photo by Joni Gilkerson, Nebraska State Historical Society (NSHS 8504/2: 14)

Reduced version of the original Loucky Chapel, now used for storage. East (front) and north facades.




St. Martin's Church (CY00-2)

Photo #6 of 10

Clay County, Nebraska

Photo by Janet Jeffries Spencer Nebraska State Historical Society (NSHS 8504/3: 4)

Chancel area, looking west.



St. Martin's Church (CY00-2) Clay County, Nebraska

Photo #7 of 10

Photo by Janet Jeffries Spencer Nebraska State Historical Society (NSHS 8504/3: 15)

Looking southwest toward chancel area from balcony.



Photo #8 of 10

St. Martin's Church (CY00-2)
Clay County, Nebraska

Photo by Janet Jeffries Spencer Nebraska State Historical Society (NSHS 8504/3:5)

Altar, looking west.



St. Martin's Church (CY00-2)

Clay County, Nebraska

Photo #9 of 10

Photo by Janet Jeffries Spencer, Nebraska State Historical Society (NSHS 8504/3: 6)

Base of a Low Altar showing a statue of Christ in the tomb, looking west.



Photo #10 of 10

St. Martin's Church (CY00-2) Clay County, Nebraska

Photo by Janet Jeffries Spencer Nebraska State Historical Society (NSHS 8504/3: 18)

Looking east from chancel toward vestibule and balcony.