

UNITED STATES DEPARTMENT OF THE INTERIOR
NATIONAL PARK SERVICE

## NATIONAL REGISTER OF HISTORIC PLACES PROPERTY PHOTOGRAPH FORM

FOR NPS USE ONLY

RECEIVED

APR 2 1976

DATE ENTERED NOV 1 3 1976

| SEE INSTRUCTIONS IN HOW TO COMPLETE NATIONAL REGISTER FORMS | S |
|---|---|
| TYPE ALL ENTRIES FNCLOSE WITH PHOTOGRAPH                    |   |

#### 1 NAME

HISTORIC

Jefferson Historic District

AND/OR COMMON

Jefferson Historic District

#### **2 LOCATION**

CITY, TOWN

\_VICINITY OF

COUNTY

STATE

Jefferson

Marengo

Alahama

#### 3 PHOTO REFERENCE

PHOTO CREDIT Ellen Mertins

DATE OF PHOTO 1975

NEGATIVE FILED AT Alabama Historical Commission

#### 4 IDENTIFICATION

DESCRIBE VIEW, DIRECTION, ETC. IF DISTRICT, GIVE BUILDING NAME & STREET

PHOTO NO.



UNITED STATES DEPARTMENT OF THE INTERIOR NATIONAL PARK SERVICE

# NATIONAL REGISTER OF HISTORIC PLACES PROPERTY PHOTOGRAPH FORM

FOR NPS USE ONLY

RECEIVED APR 2 1976

DATE ENTERED MOV 1 8 1976

| SEE INSTRUCTIONS IN HOW TO COMPLETE NATIONAL REGISTER FORM. | S |
|---|---|
| TYPE ALL ENTRIES FNCLOSE WITH PHOTOGRAPH                    |   |

#### 1 NAME

HISTORIC

Jefferson Historic District

AND/OR COMMON

Jefferson Historic District

#### 2 LOCATION

CITY, TOWN
Jefferson

\_VICINITY OF

COUNTY

STATE

Alabama

#### 3 PHOTO REFERENCE

PHOTO CREDIT Ellen Mertins

DATE OF PHOTO

1975

NEGATIVE FILED AT Alabama Historical Commission

#### 4 IDENTIFICATION

DESCRIBE VIEW, DIRECTION, ETC. IF DISTRICT, GIVE BUILDING NAME & STREET

PHOTO NO.

2

Facing east along Highway 28, showing Jefferson Baptist Church (15) and Lock Store and Post Office (13).



# NATIONAL REGISTER OF HISTORIC PLACES PROPERTY PHOTOGRAPH FORM

FOR NPS USE ONLY

RECEIVED APR 2 1976

DATE ENTERED NOV 1 8 1976

SEE INSTRUCTIONS IN HOW TO COMPLETE NATIONAL REGISTER FORMS

TYPE ALL ENTRIES -- ENCLOSE WITH PHOTOGRAPH

#### 1 NAME

HISTORIC

Jefferson Historic District

AND/OR COMMON

Jefferson Historic District

#### 2 LOCATION

CITY, TOWN Jefferson

\_\_VICINITY OF

COUNTY

STATE Alabama

#### 3 PHOTO REFERENCE

PHOTO CREDIT Ellen Mertins

DATE OF PHOTO

1975

NEGATIVE FILED AT Alabama Historical Commission

#### 4 IDENTIFICATION

DESCRIBE VIEW, DIRECTION, ETC. IF DISTRICT, GIVE BUILDING NAME & STREET

Seabrook-Simmons Store (16).

PHOTO NO.

3



#### UNITED STATES DEPARTMENT OF THE INTERIOR NATIONAL PARK SERVICE

#### NATIONAL REGISTER OF HISTORIC PLACES PROPERTY PHOTOGRAPH FORM

FOR NPS USE ONLY RECEIVED APR 2 1976 NOV 13 1976 DATE ENTERED

#### SEE INSTRUCTIONS IN HOW TO COMPLETE NATIONAL REGISTER FORMS TYPE ALL ENTRIES -- ENCLOSE WITH PHOTOGRAPH

#### **NAME**

HISTORIC

Jefferson Historic District

AND/OR COMMON

Jefferson Historic District

#### LOCATION

CITY, TOWN Jefferson VICINITY OF

COUNTY Marengo

STATE Alabama.

#### **PHOTO REFERENCE**

PHOTO CREDIT Ellen Mertins

DATE OF PHOTO

1975

PHOTO NO.

.Alabama Historical Commission **NEGATIVE FILED AT** 

#### **IDENTIFICATION**

DESCRIBE VIEW, DIRECTION, ETC. IF DISTRICT, GIVE BUILDING NAME & STREET

Facing east along Highway 28, showing James Lindsey House (9) and Billy Rhodes House.



# NATIONAL REGISTER OF HISTORIC PLACES PROPERTY PHOTOGRAPH FORM

FOR NPS USE ONLY

RECEIVED APR 2 1976

DATE ENTERED NOV 1 3 1976

## SEE INSTRUCTIONS IN HOW TO COMPLETE NATIONAL REGISTER FORMS TYPE ALL ENTRIES -- ENCLOSE WITH PHOTOGRAPH

#### 1 NAME

HISTORIC

Jefferson Historic District

AND/OR COMMON

Jefferson Historic District

#### **2 LOCATION**

Jefferson

\_\_VICINITY OF

county Marengo STATE

Alabama

#### **3 PHOTO REFERENCE**

PHOTO CREDIT

Ellen Mertins

**DATE OF PHOTO** 

1975

NEGATIVE FILED AT Alabama Historical Commission

#### 4 IDENTIFICATION

DESCRIBE VIEW, DIRECTION, ETC. IF DISTRICT, GIVE BUILDING NAME & STREET Simmons Tenant House (2).

PHOTO NO.



#### NATIONAL REGISTER OF HISTORIC PLACES PROPERTY PHOTOGRAPH FORM

FOR NPS USE ONLY RECEIVED APR 2 1976 MOV 1 3 1976 DATE ENTERED

SEE INSTRUCTIONS IN HOW TO COMPLETE NATIONAL REGISTER FORMS TYPE ALL ENTRIES -- ENCLOSE WITH PHOTOGRAPH

**NAME** 

HISTORIC

Jefferson Historic District

AND/OR COMMON

Jefferson Historic District

**LOCATION** 

CITY, TOWN Jefferson

VICINITY OF

COUNTY Marengo

STATE Alabama

**PHOTO REFERENCE** 

PHOTO CREDIT

Ellen Mertins

**DATE OF PHOTO** 

1975

**NEGATIVE FILED AT** Alabama Historical Commission

**IDENTIFICATION** 

DESCRIBE VIEW, DIRECTION, ETC. IF DISTRICT, GIVE BUILDING NAME & STREET

Hildreth-Simmons House (7).

PHOTO NO.

6



UNITED STATES DEPARTMENT OF THE INTERIOR NATIONAL PARK SERVICE

# NATIONAL REGISTER OF HISTORIC PLACES PROPERTY PHOTOGRAPH FORM

RECEIVED APR 2 1976

DATE ENTERED NOV 1 3 1976

| SEE INSTRUCTIONS IN HOW TO COMPLETE NATIONAL REGISTER FORMS |
|---|
| TYPE ALL ENTRIES FINCLOSE WITH PHOTOGRAPH                   |

#### 1 NAME

HISTORIC

Jefferson Historic District

AND/OR COMMON

Jefferson Historic District

#### 2 LOCATION

city. town Jefferson \_\_\_VICINITY OF

county Marengo STATE

Alahama

#### 3 PHOTO REFERENCE

**PHOTO CREDIT** 

Ellen Mertins

DATE OF PHOTO

1975

NEGATIVE FILED AT Alabama Historical Commission

#### 4 IDENTIFICATION

DESCRIBE VIEW, DIRECTION, ETC. IF DISTRICT, GIVE BUILDING NAME & STREET

PHOTO NO.

Westbrook House (1).



# NATIONAL REGISTER OF HISTORIC PLACES PROPERTY PHOTOGRAPH FORM

FOR NPS USE ONLY
RECEIVED APR 2 1976

DATE ENTERED 1976

## SEE INSTRUCTIONS IN HOW TO COMPLETE NATIONAL REGISTER FORMS TYPE ALL ENTRIES -- ENCLOSE WITH PHOTOGRAPH

#### 1 NAME

HISTORIC

Jefferson Historic District

, AND/OR COMMON

Jefferson Historic District

#### **2 LOCATION**

city, town Jefferson \_\_VICINITY OF

COUNTY Maren go STATE Alabama

#### 3 PHOTO REFERENCE

PHOTO CREDIT

Ellen Mertins

DATE OF PHOTO

1975


NEGATIVE FILED AT Alabama Historical Commission

#### 4 IDENTIFICATION

DESCRIBE VIEW, DIRECTION, ETC. IF DISTRICT, GIVE BUILDING NAME & STREET

**РНОТО NO.** 8

Facing east toward Joel Lipscomb House (3).



# NATIONAL REGISTER OF HISTORIC PLACES PROPERTY PHOTOGRAPH FORM

FOR NPS USE ONLY

RECEIVED

APR 2 1976

DATE ENTERED NOV 1 3 1976

## SEE INSTRUCTIONS IN HOW TO COMPLETE NATIONAL REGISTER FORMS TYPE ALL ENTRIES -- ENCLOSE WITH PHOTOGRAPH

#### 1 NAME

HISTORIC

Jefferson Historic District

AND/OR COMMON

Jefferson Historic District

#### **2 LOCATION**

city, town
Jefferson

\_\_VICINITY OF

COUNTY Marengo state Alabama

#### 3 PHOTO REFERENCE

PHOTO CREDIT

Ellen Mertins

DATE OF PHOTO

1975


NEGATIVE FILED AT Alabama Historical Commission

#### 4 IDENTIFICATION

DESCRIBE VIEW, DIRECTION, ETC. IF DISTRICT, GIVE BUILDING NAME & STREET

Jefferson Methodist Church (14).

PHOTO NO.



## UNITED STATES DEPARTMENT OF THE INTERIOR NATIONAL PARK SERVICE

#### NATIONAL REGISTER OF HISTORIC PLACES PROPERTY PHOTOGRAPH FORM

RECEIVED APR 2 1976

DATE ENTERED NOV 1.3 1976

SEE INSTRUCTIONS IN HOW TO COMPLETE NATIONAL REGISTER FORMS
TYPE ALL ENTRIES -- ENCLOSE WITH PHOTOGRAPH

1 NAME

HISTORIC

Jefferson Historic District

AND/OR COMMON

Jefferson Historic District

2 LOCATION

CITY, TOWN

\_\_VICINITY OF

county Marengo

STATE

Alabama

Jefferson
PHOTO REFERENCE

**PHOTO CREDIT** 

Ellen Mertins

DATE OF PHOTO

1975

NEGATIVE FILED AT

Alabama Historical Commission

4 IDENTIFICATION

DESCRIBE VIEW, DIRECTION, ETC. IF DISTRICT, GIVE BUILDING NAME & STREET

PHOTO NO. 10

Facing east along Cemetery Road, Barns (17) in background.



## UNITED STATES DEPARTMENT OF THE FERIOR NATIONAL PARK SERVICE

#### NATIONAL REGISTER OF HISTORIC PLACES PROPERTY PHOTOGRAPH FORM

FOR NPS USE ONLY

RECEIVED

APR 2 1976

DATE ENTERED NOV 1 3 1976

SEE INSTRUCTIONS IN HOW TO COMPLETE NATIONAL REGISTER FORMS

TYPE ALL ENTRIES -- ENCLOSE WITH PHOTOGRAPH

#### 1 NAME

HISTORIC

Jefferson Historic District

AND/OR COMMON

Jefferson Historic District

#### **2 LOCATION**

CITY, TOWN
Jefferson

\_\_VICINITY OF

COUNTY

STATE

Marengo

Alabama

#### **3 PHOTO REFERENCE**

PHOTO CREDIT

Ellen Mertins

DATE OF PHOTO

1975

NEGATIVE FILED AT


Alabama Historical Commission

#### 4 IDENTIFICATION

DESCRIBE VIEW, DIRECTION, ETC. IF DISTRICT, GIVE BUILDING NAME & STREET

PHOTO NO. 11

Facing east along Highway 28, Pace-Rhodes House (11).



#### NATIONAL REGISTER OF HISTORIC PLACES PROPERTY PHOTOGRAPH FORM

FOR NPS USE ONLY

RECEIVED APR 2 1976

MOV 1 3 1976

DATE ENTERED

| SEE INS | TRUCTIONS | IN HOW TO | COMPLETE | NATIONAL   | REGISTER | <b>FORMS</b> |
|---------|-----------|-----------|----------|------------|----------|--------------|
|         | TYPE      | ALL ENTRI | ES FNCLO | SE WITH PE | OTOGRAP  | н            |

#### 1 NAME

HISTORIC

Jefferson Historic District

AND/OR COMMON

Jefferson Historic District

#### **2 LOCATION**

CITY, TOWN

\_\_VICINITY OF

COUNTY

STATE

Jefferson

Marengo

Alabama ...

#### 3 PHOTO REFERENCE

PHOTO CREDIT

Ellen Mertins

DATE OF PHOTO

1975

**NEGATIVE FILED AT** 

Alabama Historical Commission

#### 4 IDENTIFICATION

DESCRIBE VIEW, DIRECTION, ETC. IF DISTRICT, GIVE BUILDING NAME & STREET

PHOTO NO.

12

Facing south toward Hildreth-Simmons House (7), with No. 9 in foreground.