



> UNITED STATES DEPARTMENT OF THE INTERIOR NATIONAL PARK SERVICE

NATIONAL REGISTER OF HISTORIC PLACES PROPERTY PHOTOGRAPH FORM

FOR NPS US	EONLY
RECEIVED	APR 1 5 1976
DATE ENTER	ED JUN 7 1978

	HISTORIC AND/OR COM	Fiddletown				
2	LOCA		THE RELIGINATION DECOR	in Alterney		
	CITY, TOWN	Fiddletown	VICINITY OF	COUNTY Amador	STATE	California
3		O REFERENCE				
	PHOTO CRED	Marie Scofiel	.d	DATE OF PHOTO August	: 4, 19	75
	NEGATIVE FI	LED AT Fiddletown	Preservation Society,	Fiddletown, California		
4	IDENT	IFICATION				
	DESCRIBE VI	EW, DIRECTION, ETC. IF DIST	RICT. GIVE BUILDING NAME & STREET E Chew Kee Store, camer	a facing north-west	PHOTO NO	1 . /



UNITED STATES DEPARTMENT OF THE INTERIOR NATIONAL PARK SERVICE

NATIONAL REGISTER OF HISTORIC PLACES PROPERTY PHOTOGRAPH FORM

RECEIVED APR 1 5 1976	
	i

INT: 2983-75

1	NAME HISTORIC	Fiddletown			
	AND/OR COM	MON	······································		
2	LOCAT	ION Fiddletown	VICINITY OF	COUNTY Amador	STATE California
3	· · · · ·	DREFERENCE Marie Scofield		DATE OF PHOTO Augus	t 4, 1975
	NEGATIVE FIL	EDAT Fiddletown Pr	reservation Society,	Fiddletown, California	
.4	DESCRIBE VIE		T, GIVE BUILDING NAME & STREET	e, camera facing south-	PHOTO NO 2 west



UNITED STATES DEPARTMENT OF THE INTERIOR NATIONAL PARK SERVICE

NATIONAL REGISTER OF HISTORIC PLACES PROPERTY PHOTOGRAPH FORM


FOR NPS U	SE ON	61			
RECEIVED	API	1 5	1976		
DATE ENTE		JUN 7	1 1	378	

SEE INSTRUCTIONS IN HOW TO COMPLETE NATIONAL REGISTER FORMS TYPE ALL ENTRIES -- ENCLOSE WITH PHOTOGRAPH

	AND/OR COMM	ON			
2	LOCAT	ION			
	CITY, TOWN	Fiddletown	VICINITY OF	COUNTY Amador	STATE Californi
3	РНОТО	REFERENCE			
	7	Marie Scofield		DATE OF PHOTO A	ugust 4, 1975
	NEGATIVE FILE	AT Fiddletown P	reservation Society	, Fiddletown, Calif	ornia

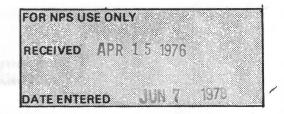
Front and East side of Old Chinese Store, camera facing south-west

INT: 2983-75



> UNITED STATES DEPARTMENT OF THE INTERIOR NATIONAL PARK SERVICE

NATIONAL REGISTER OF HISTORIC PLACES PROPERTY PHOTOGRAPH FORM

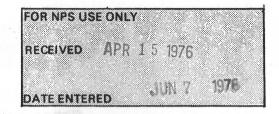


1	NAME				
	HISTORIC	Fiddletown			
	AND/OR COM	MON			
2	LOCAT	ION			
	CITY, TOWN	Fiddletown	VICINITY OF	COUNTY Amador	STATE California
3	РНОТС	REFERENCE			
	PHOTO CREDI	Marie Scofield	L	DATE OF PHOTO Augus	t 4, 1975
	NEGATIVE FIL	ED AT Fiddletown H	reservation Society,	Fiddletown, California	L
.4	IDENT	IFICATION			UN 7 1978
	DESCRIBE VIE	W, DIRECTION, ETC. IF DISTRI	CT. GIVE BUILDING NAME & STREET		PHOTO NO. 4
	Front a	and East side of t	the Forge (Old blacksr	mith shop), camera faci	ing south-west



> UNITED STATES DEPARTMENT OF THE INTERIOR NATIONAL PARK SERVICE

NATIONAL REGISTER OF HISTORIC PLACES PROPERTY PHOTOGRAPH FORM



SEE INSTRUCTIONS IN HOW TO COMPLETE NATIONAL REGISTER FORMS TYPE ALL ENTRIES -- ENCLOSE WITH PHOTOGRAPH

1	NAME	1.1.25 1.3	N3			
	HISTORIC	Fiddletown				
	AND/OR COMM	ON				
2	LOCATI	ON		1		
	CITY, TOWN	Fiddletown	VICINITY OF	COUNTY Ama	ador si	TATE California
3	РНОТО	REFERENCE	<u> </u>	· · · ·		
	PHOTO CREDIT	Marie Scofie	1d	DATE OF PHOT	o August 4	, 1975
	NEGATIVE FILEE	AT Fiddletown	Preservation Society	, Fiddletown, Ca	lifornia	
4	IDENTI	FICATION		· · · ·		
			T, GIVE BUILDING NAME & STREET		РНО	to NO. 5

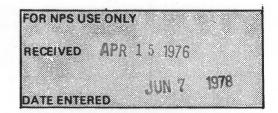
Front and East side of Fiddletown General Store, camera facing south-west

INT: 2983-75



> UNITED STATES DEPARTMENT OF THE INTERIOR NATIONAL PARK SERVICE

NATIONAL REGISTER OF HISTORIC PLACES PROPERTY PHOTOGRAPH FORM




 LOCATION CITY. TOWN Fiddleton	mVICINITY OF	COUNTY Amador	STATE California
PHOTO REFERE PHOTO CREDIT Marie S		DATE OF PHOTO Augus	t 4, 1975
NEGATIVE FILED AT Fid	lletown Preservation Society	7, Fiddletown, Californi	.a



> UNITED STATES DEPARTMENT OF THE INTERIOR NATIONAL PARK SERVICE

NATIONAL REGISTER OF HISTORIC PLACES PROPERTY PHOTOGRAPH FORM




1	NAME HISTORIC Fiddletown			
	AND/OR COMMON			
2	LOCATION CITY, TOWN Fiddletown		COUNTY Amador	STATE California
3	PHOTO REFERENCE PHOTO CREDIT Marie Scofield		DATE OF PHOTO August	4, 1975
	NEGATIVE FILED AT Fiddletown Pres	servation Society,	Fiddletown, California	
.4	IDENTIFICATION DESCRIBE VIEW, DIRECTION, ETC. IF DISTRICT, GIV Fiddletown Schoolhouse, came	VE BUILDING NAME & STREET era facing north-ea		РНОТО NO 7



> UNITED STATES DEPARTMENT OF THE INTERIOR NATIONAL PARK SERVICE

NATIONAL REGISTER OF HISTORIC PLACES PROPERTY PHOTOGRAPH FORM




1	NAME
	HISTORIC Fiddletown
	AND/OR COMMON
2	LOCATION CITY. TOWN FiddletownVICINITY OF COUNTY Amador STATE California
3	PHOTO REFERENCEPHOTO CREDITMarie ScofieldDATE OF PHOTOAugust 4, 1975NEGATIVE FILED ATFiddletown Preservation Society, Fiddletown, California
.4	IDENTIFICATION DESCRIBE VIEW, DIRECTION, ETC. IF DISTRICT, GIVE BUILDING NAME & STREET Front view of Tieslau Residence (James Head House), camera facing north



> UNITED STATES DEPARTMENT OF THE INTERIOR NATIONAL PARK SERVICE

NATIONAL REGISTER OF HISTORIC PLACES PROPERTY PHOTOGRAPH FORM



1	NAME HISTORIC Fidd1	etown			S. 6
	AND/OR COMMON				
2	LOCATION CITY, TOWN Fidd	lletown	VICINITY OF	COUNTY Amador	STATE California
3	PHOTO CREDIT Man			DATE OF PHOTO Aug	ust 4, 1975
	NEGATIVE FILED AT	Fiddletow	n Preservation Society	, Fiddletown, Califo	rnia
.4	IDENTIFIC	ATION	NCT. GIVE BUILDING NAME & STREET	,	РНОТО NO 9



> UNITED STATES DEPARTMENT OF THE INTERIOR NATIONAL PARK SERVICE

NATIONAL REGISTER OF HISTORIC PLACES PROPERTY PHOTOGRAPH FORM

FOR NPS USE ON	LY		
RECEIVED AP	R 1 5 197	21	
Ar	V T 0 101	0	
DATE ENTERED	JUN 7	1978	

1	NAME HISTORIC Fiddletown
	AND/OR COMMON
2	LOCATION CITY, TOWN FiddletownVICINITY OF COUNTY Amador STATE California
3	PHOTO REFERENCE PHOTO CREDIT Marie Scofield DATE OF PHOTO August 4, 1975
	NEGATIVE FILED AT Fiddletown Preservation Society, Fiddletown, California
.4	IDENTIFICATION
	bescribe view, Direction, Etc. IF DISTRICT, GIVE BUILDING NAME & STREET PHOTO NO PHO
	east of town
	INT: 2983-75